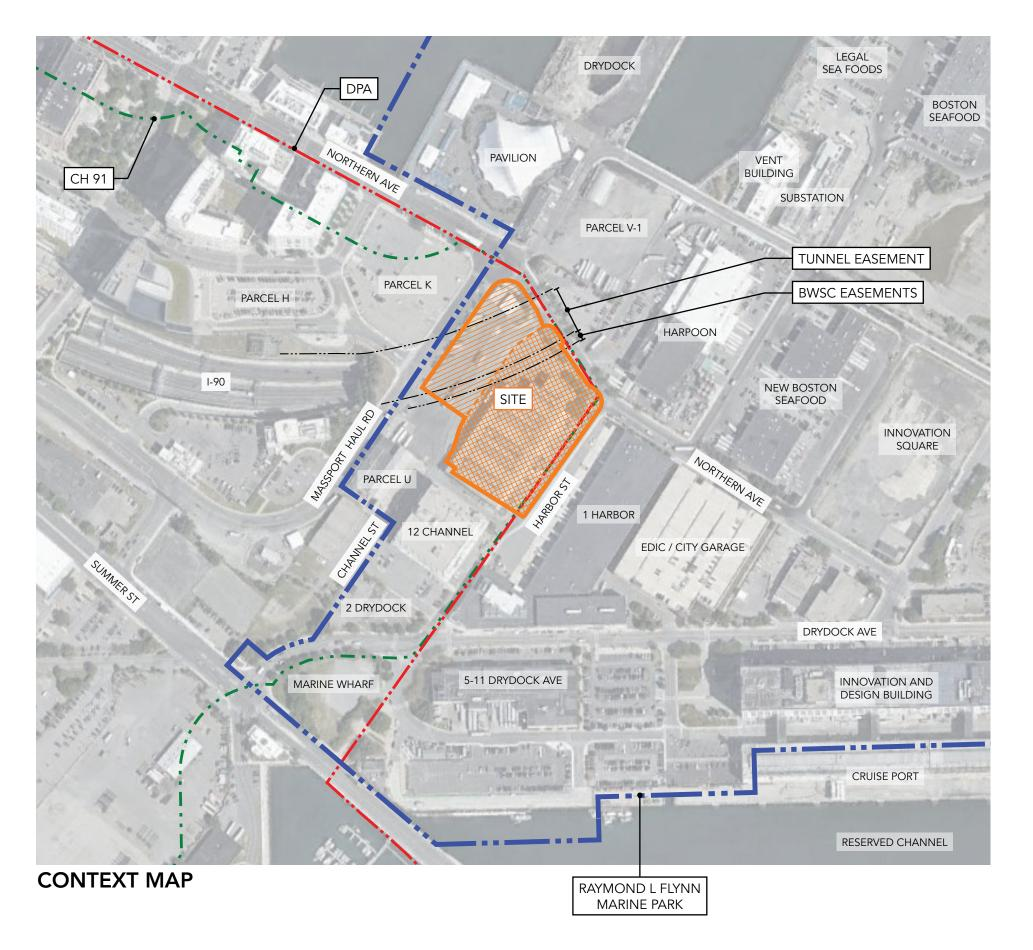
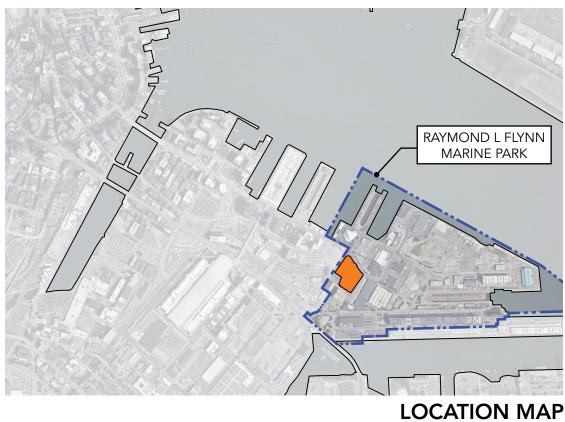
2 HARBOR STREET BCDC MONTHLY MEETING PRESENTATION

JANUARY 14, 2020

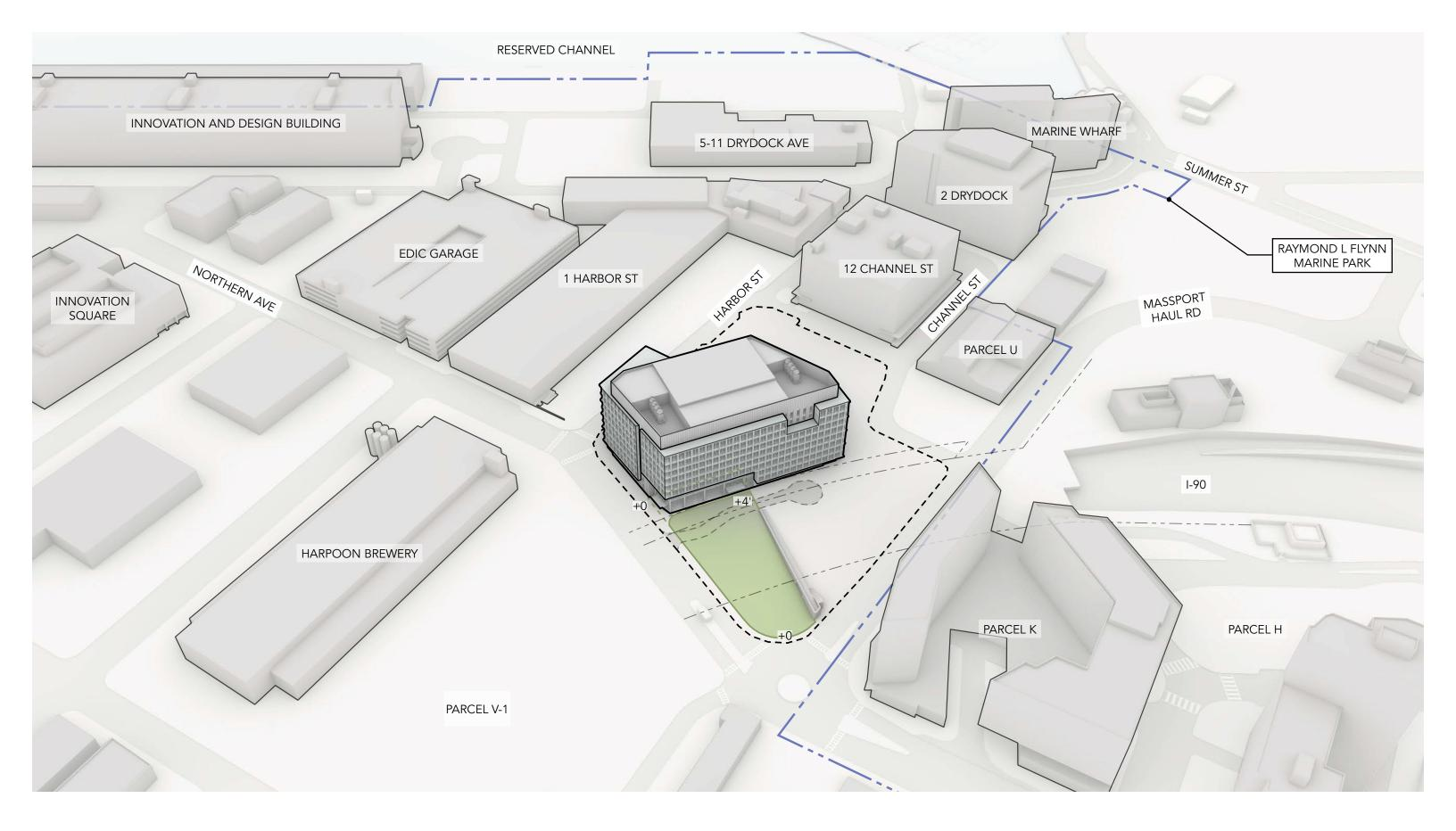




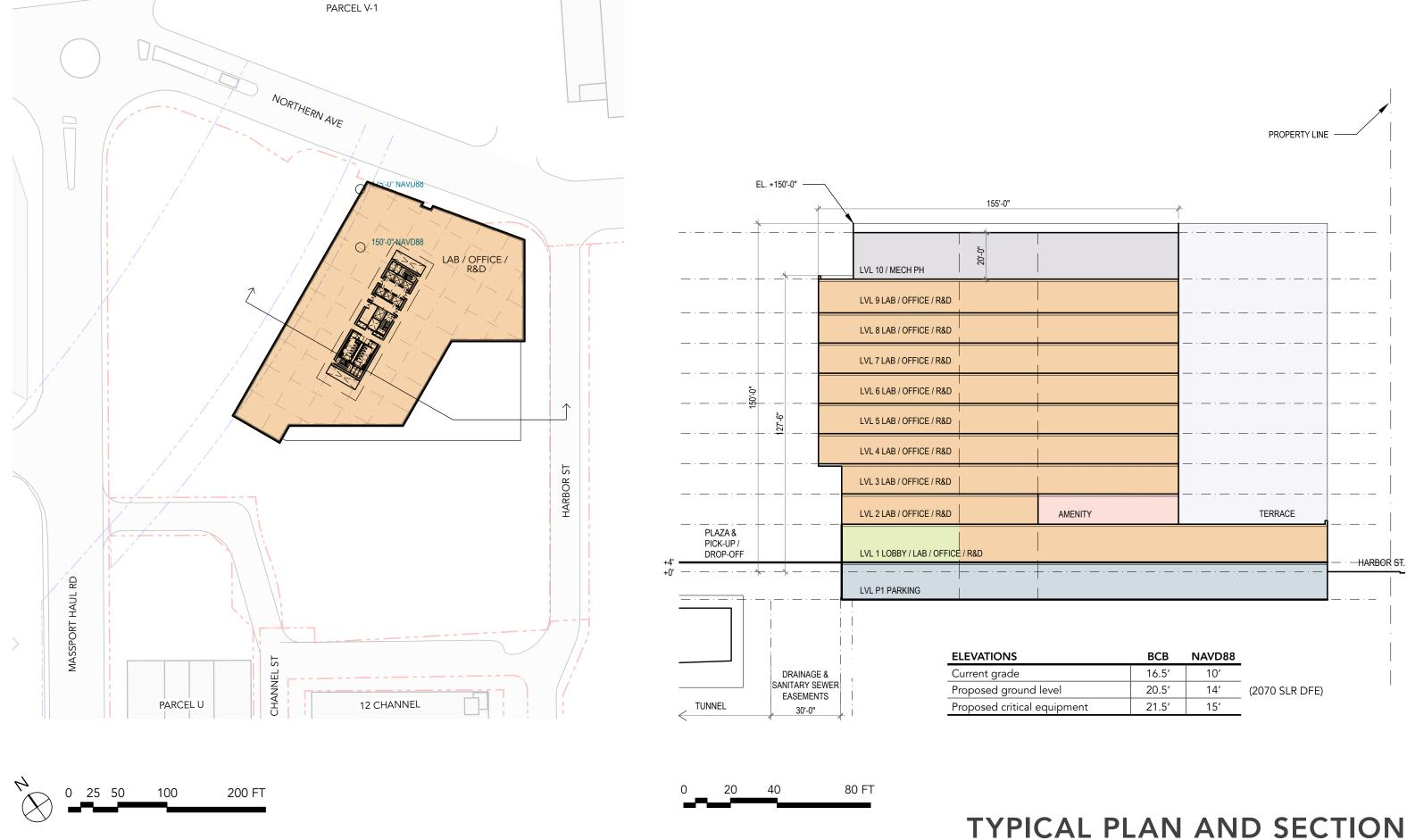


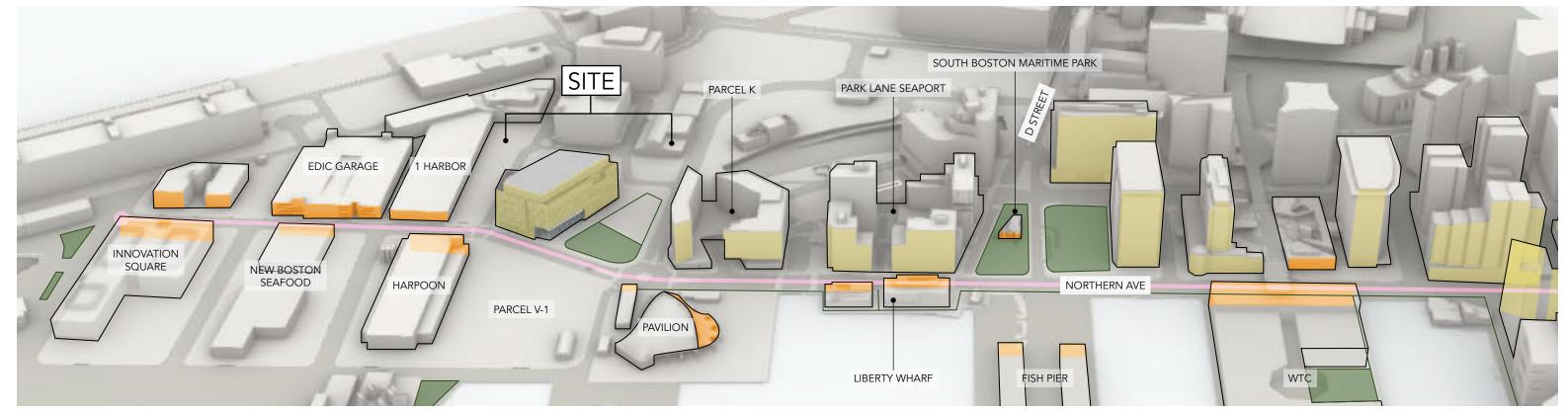
VIEW TOWARDS NORTH

EASTERN SEAPORT & FLYNN MARINE PARK



PROPOSED PROJECT

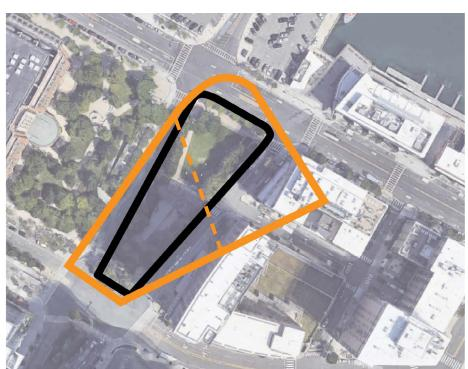




NORTHERN AVENUE SYNCOPATION



2 HARBOR STREET PLAZA APPROX 1.5 AC TOTAL



SOUTH BOSTON MARITIME PARK

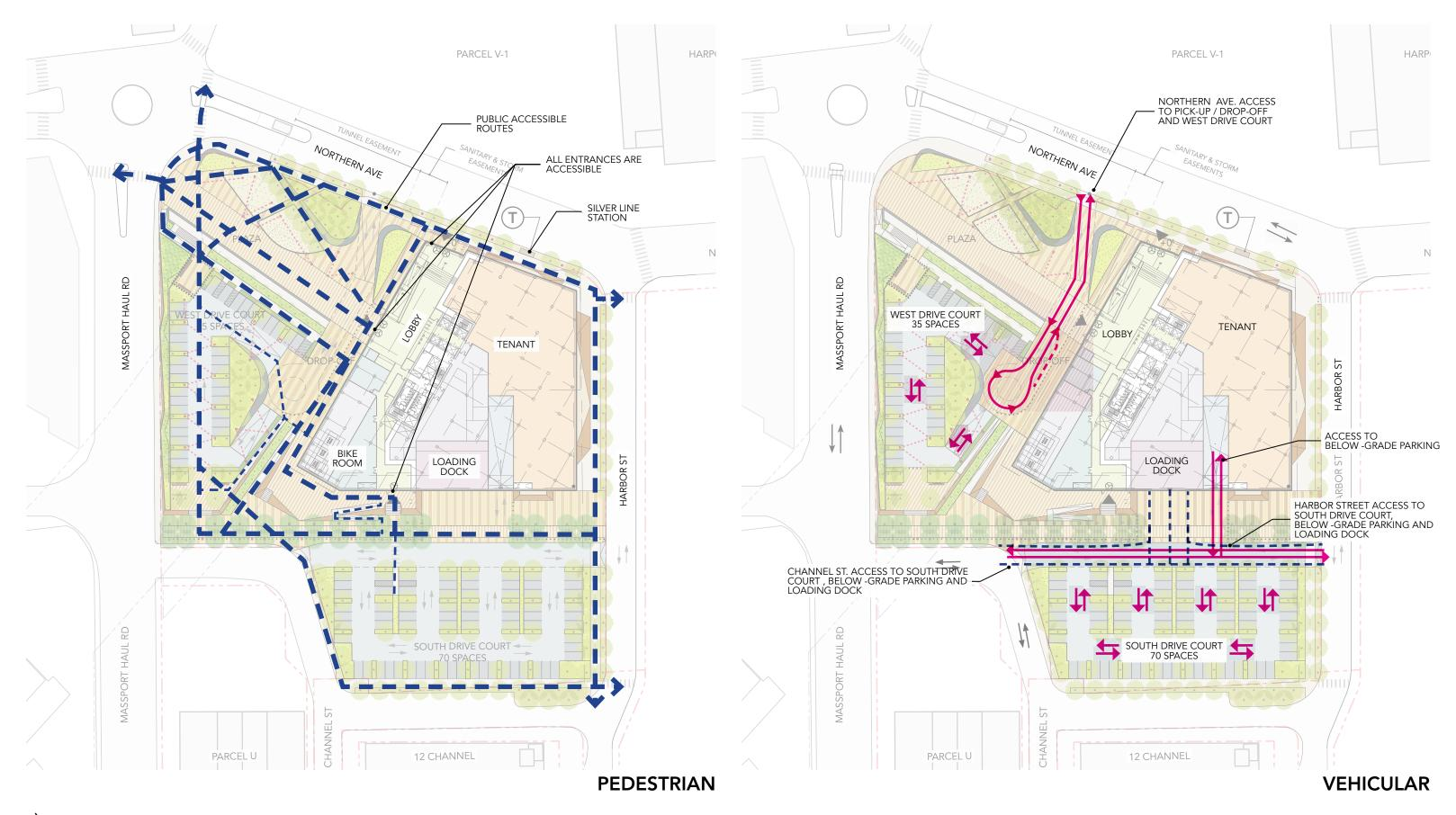


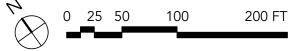
POST OFFICE SQUARE

URBAN CONTEXT & SCALE COMPARISON



SITE PLAN & LANDSCAPE PRECEDENTS





PEDESTRIAN & VEHICULAR CIRCULATION



BIRD'S EYE VIEW FROM ABOVE NORTHERN AVE @ HAUL RD




EYE LEVEL VIEW FROM NORTHERN AVE AT HAUL RD



BIRD'S EYE VIEW TOWARDS BOSTON HARBOR







CURTAIN WALL TYPE 1: ANODIZED ALUMINUM PANEL



CURTAIN WALL TYPE 2 : CORRUGATED METAL





