


July BCDC Full Meeting Comments:

- a. Divide Sub-Committee meetings into review categories:
 - Landscape/Historic Resources
 - Infrastructure/Transportation
 - Building Massing & Character (Design Guidelines)
- b. Site topography & site visit
- c. Diagrams to explain ideas/intentions
- d. Infrastructure 'must haves'.
- Grading & Resiliency Strategies
- Building massing options within parcel envelopes
- Discuss 'commercial' build





Infrastructure/Transportation

A. Street Diagrams

- Ground Floor Plan
- Service/Parking Locations

B. Enlarged Street Plans & Sections

- Perimeter Streets
- Through Streets

C. Transportation

- Trip Generation
- Mitigation/Improvements







Site Context



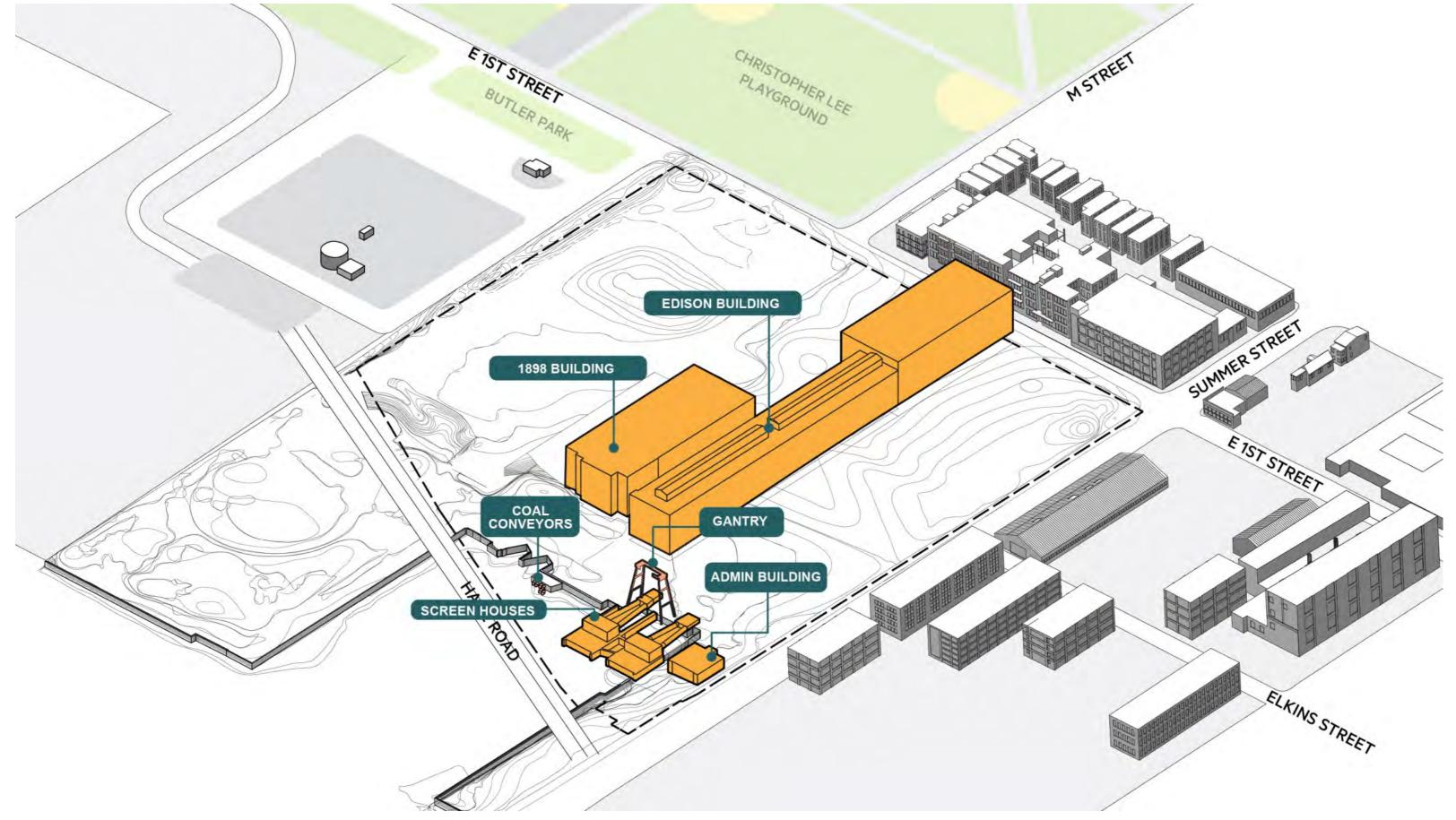


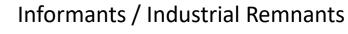




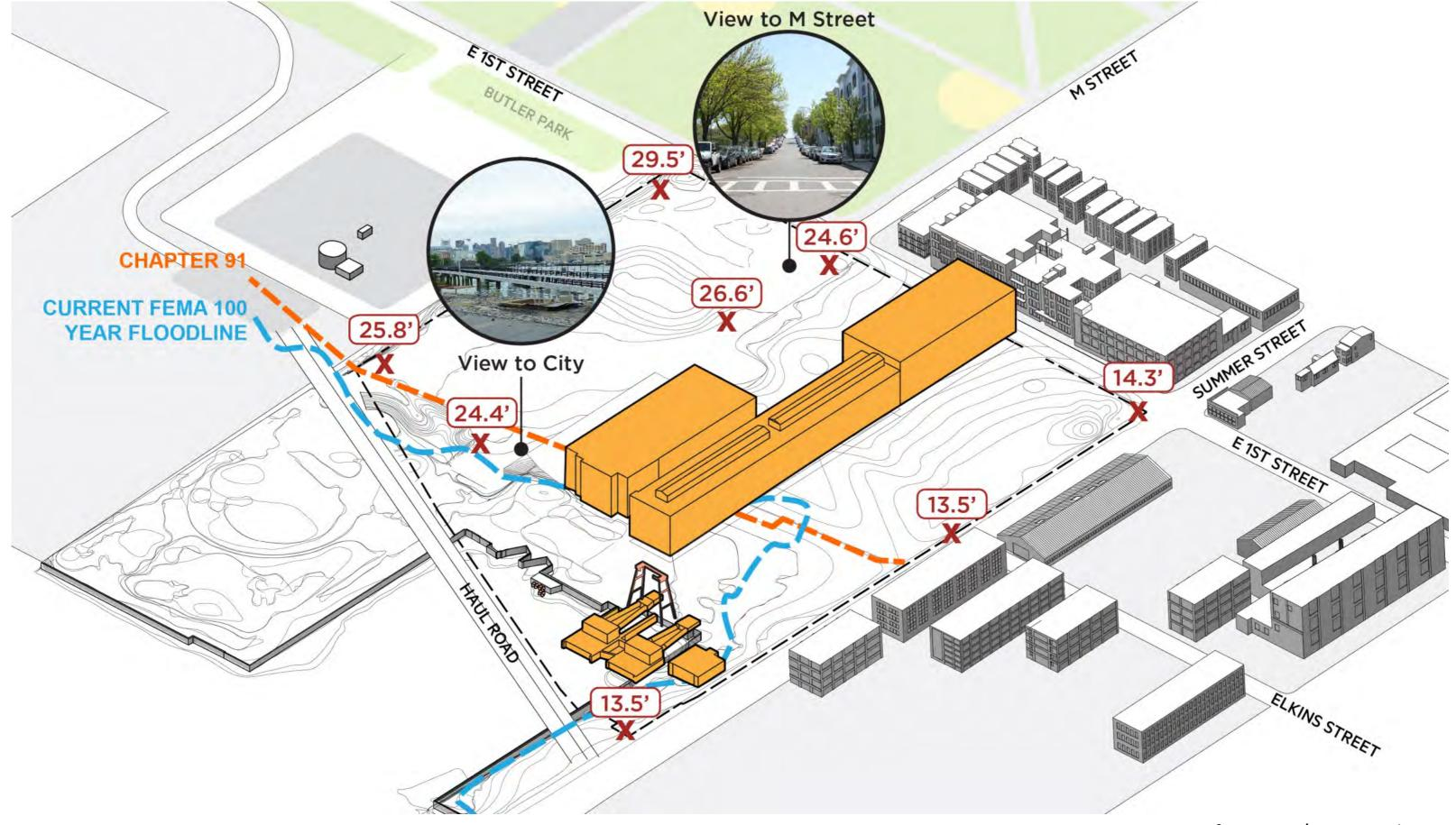




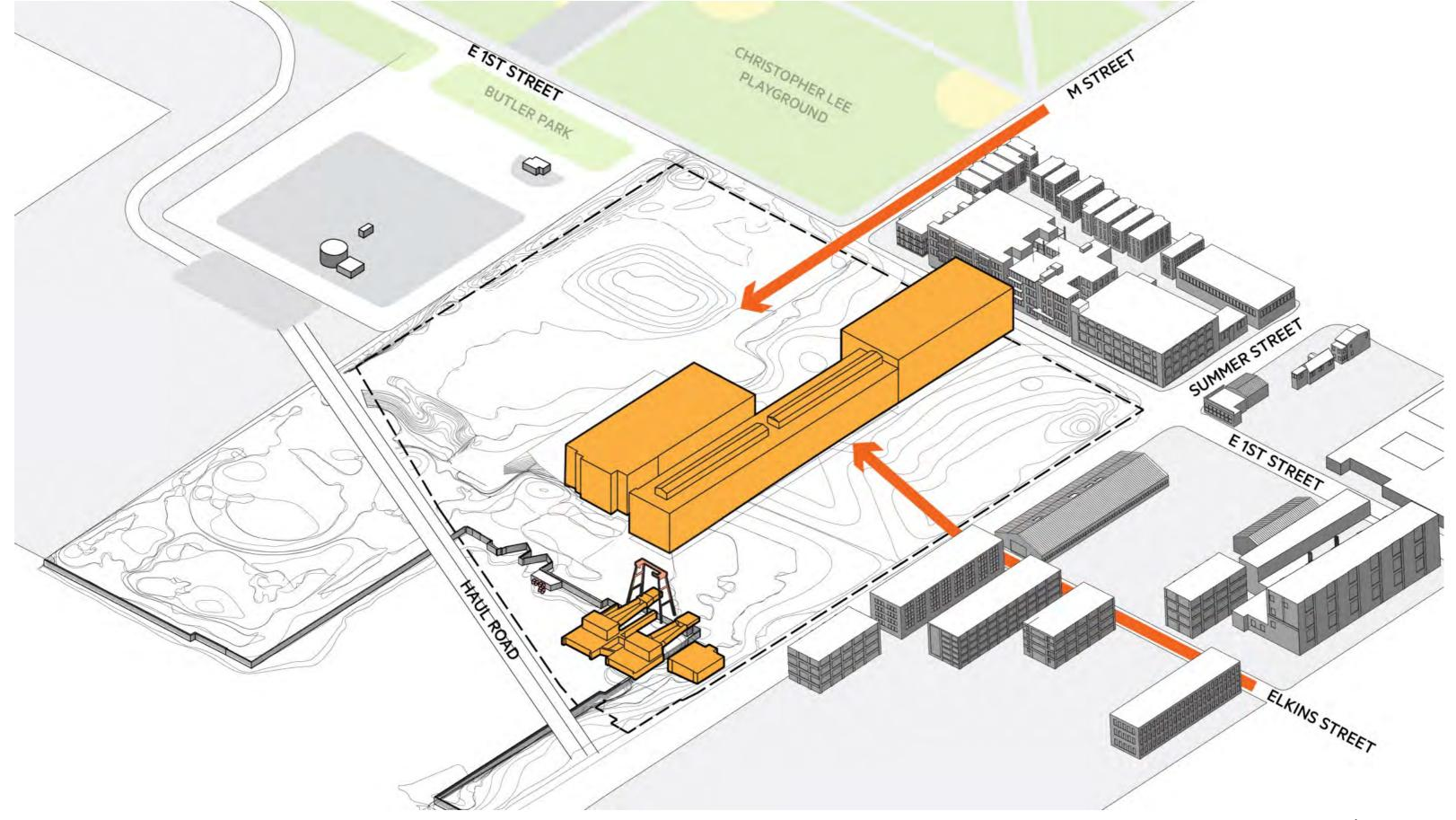






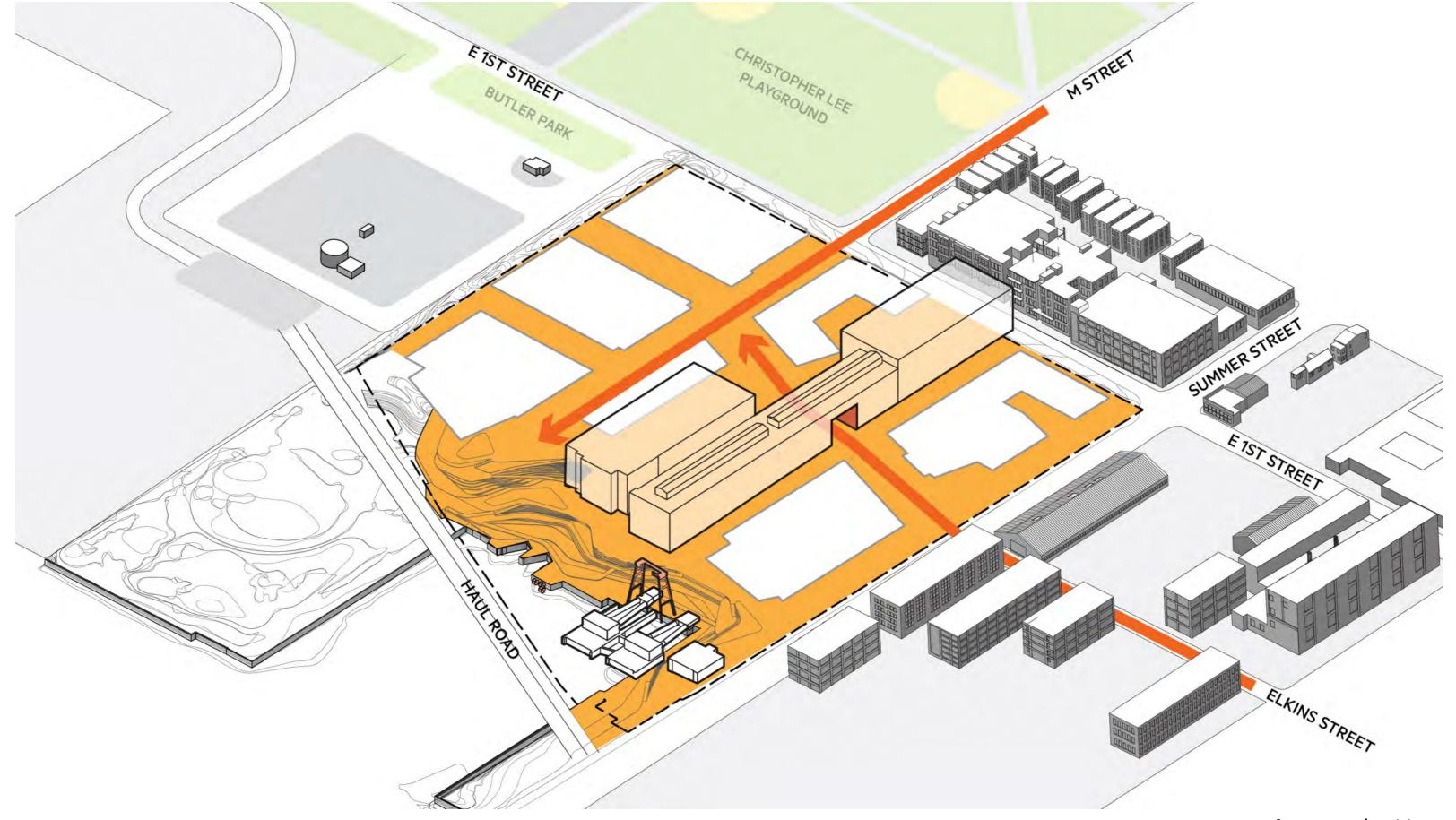






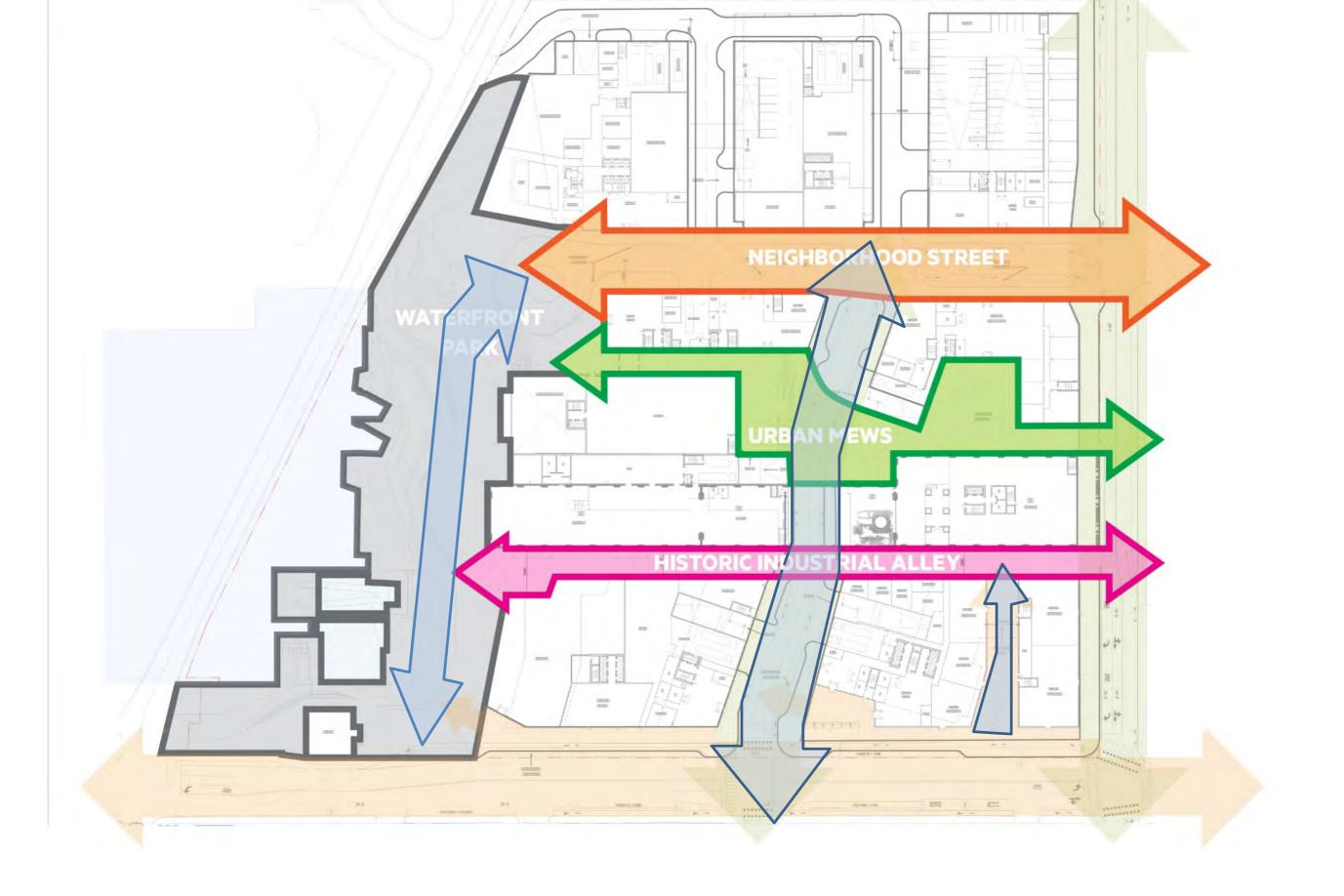
























FULL BUILD SITE PLAN

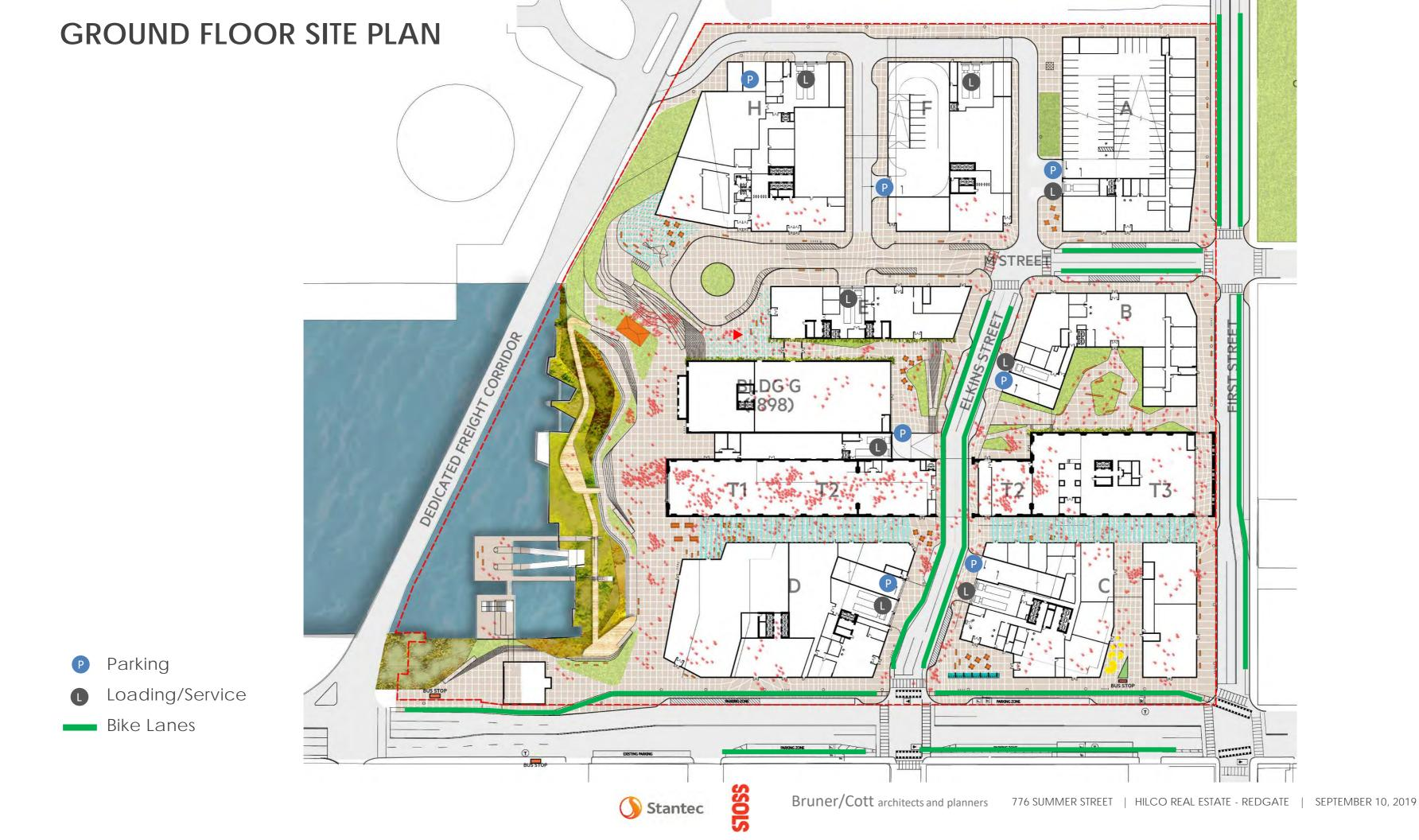


TOTALS:

750 Residential Units
330,090 SF Office
344 Hotel Keys
81,220 SF Retail
469,810 SF Research & Development


1.78M PROJECT GSF







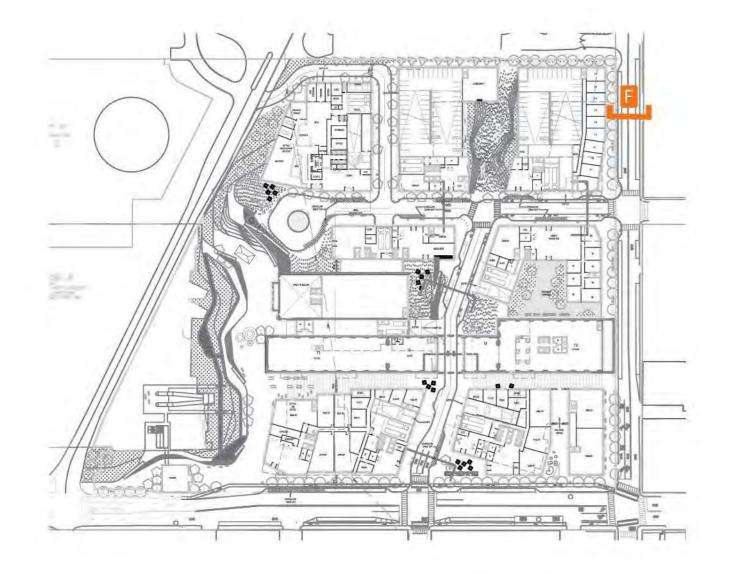


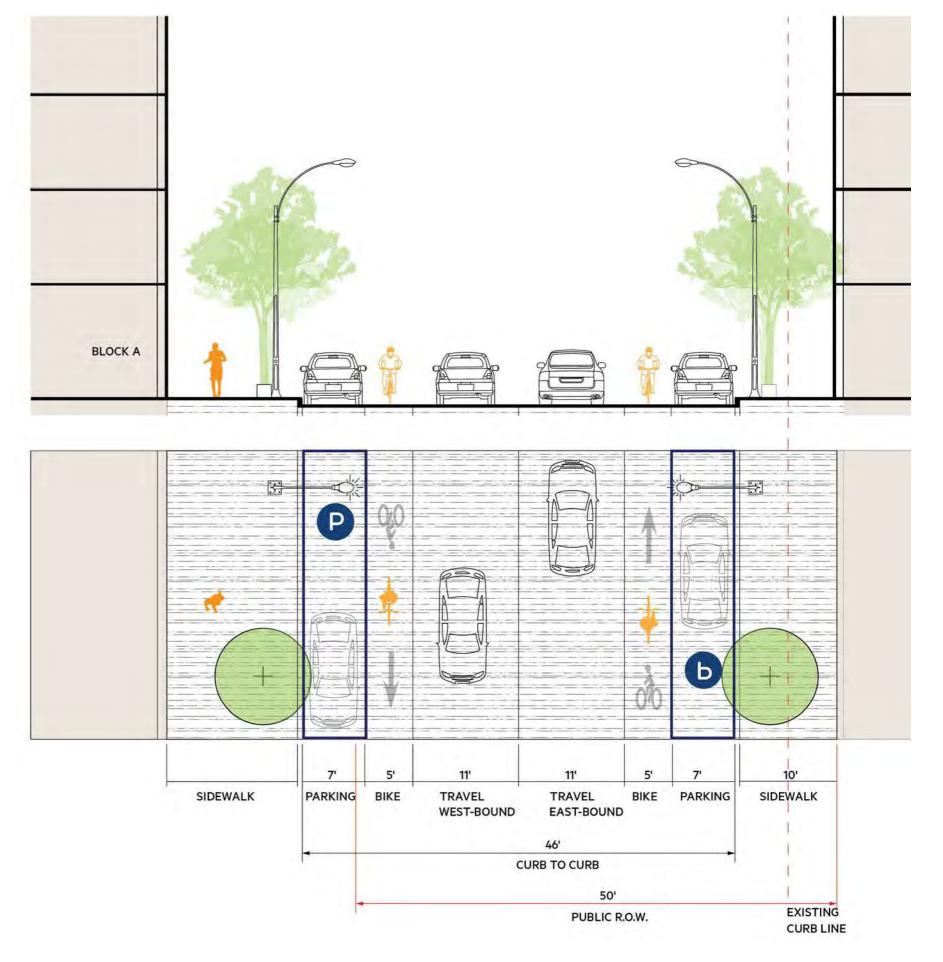









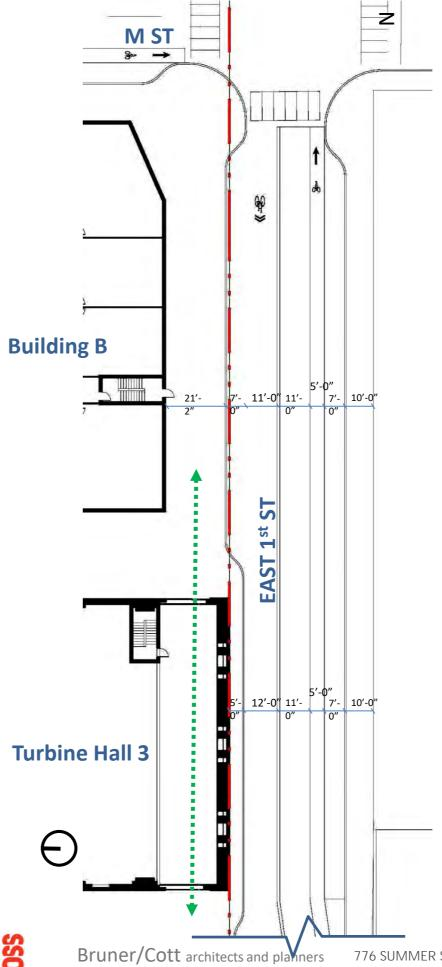




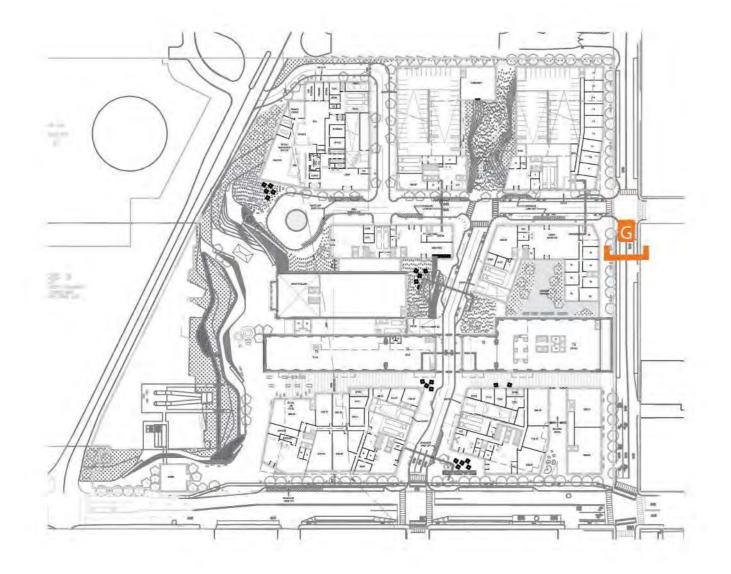


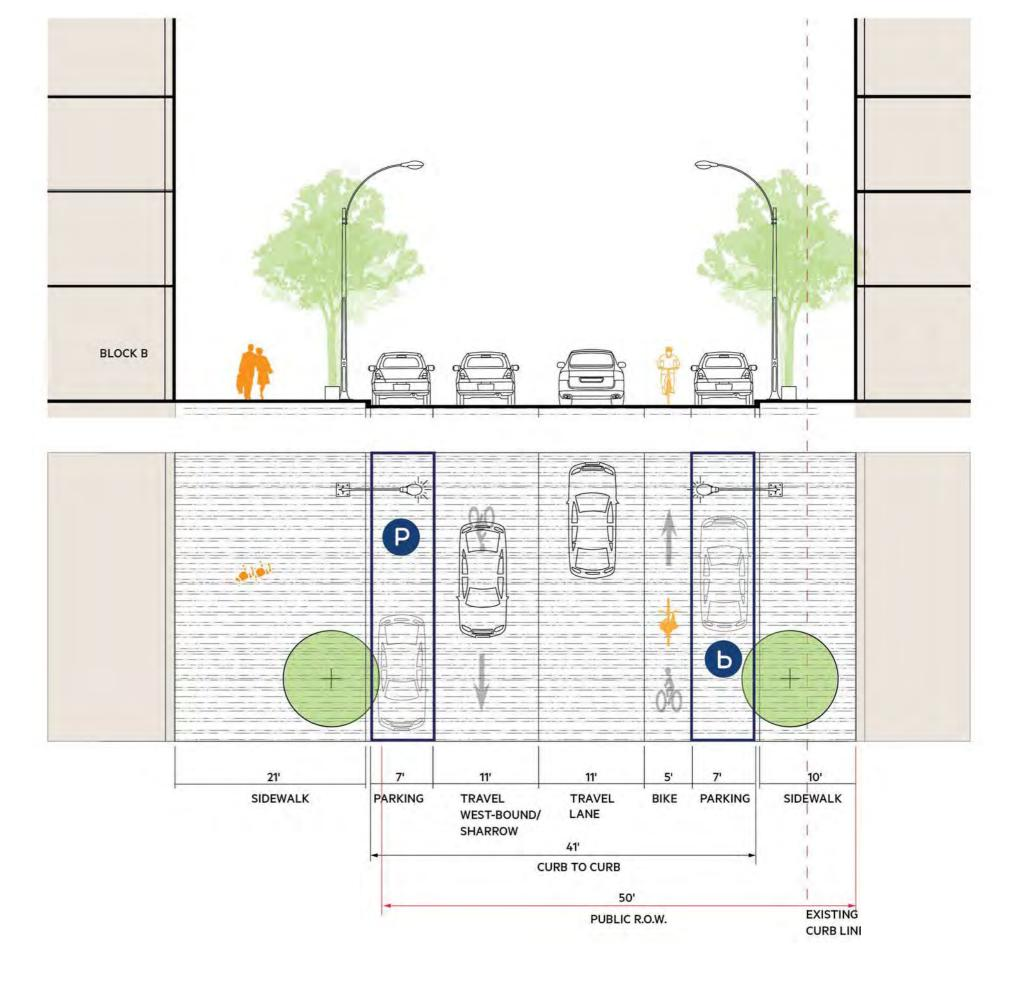






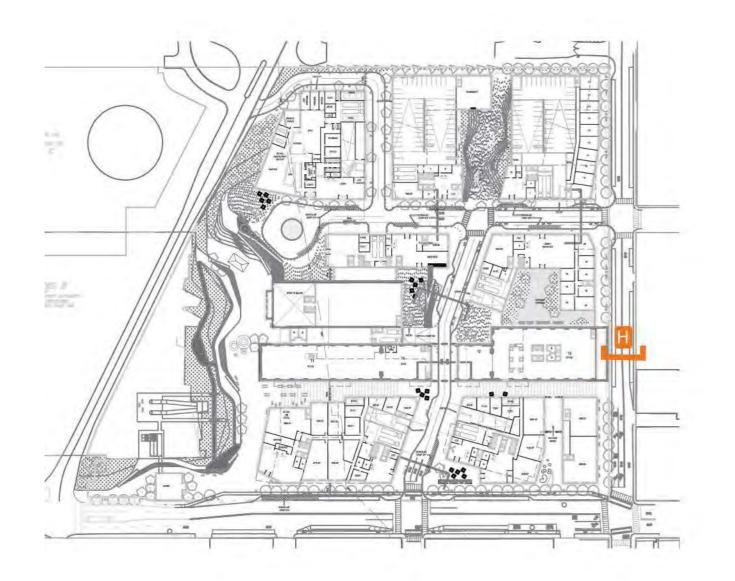


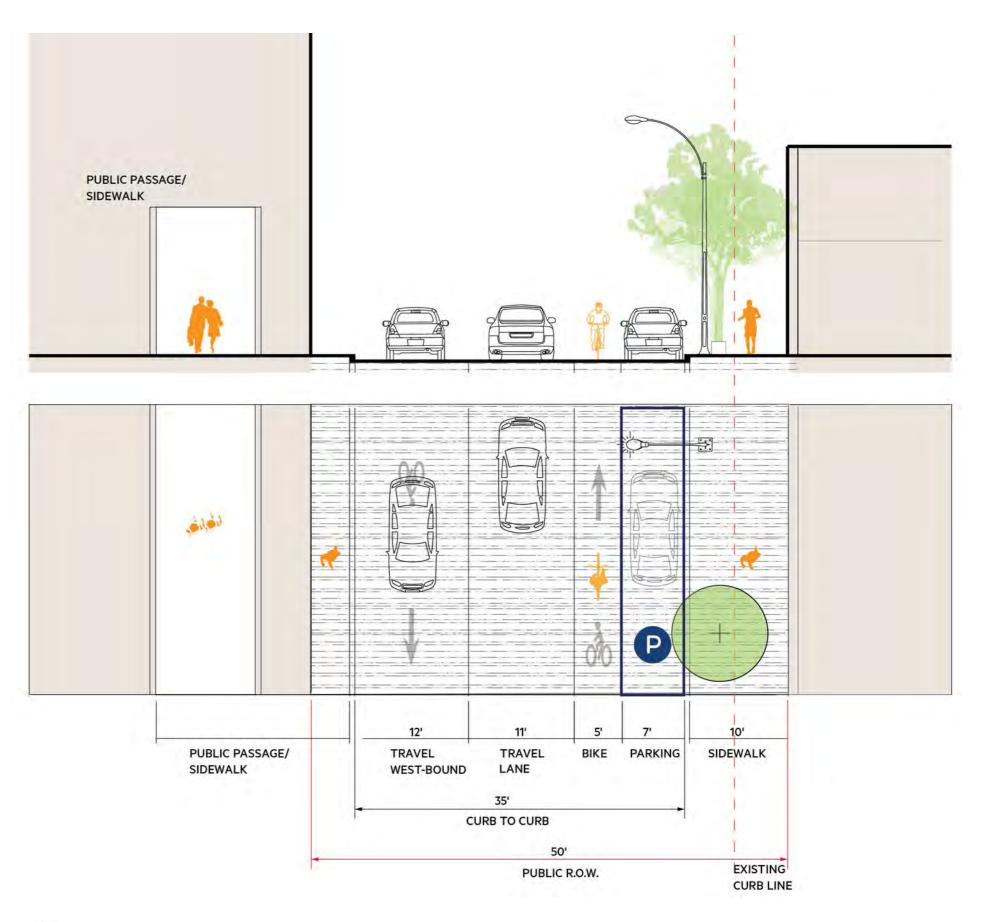




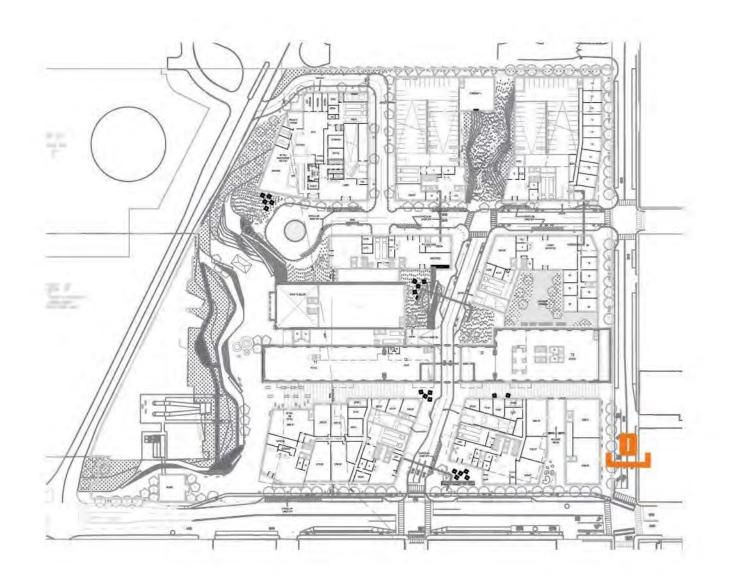


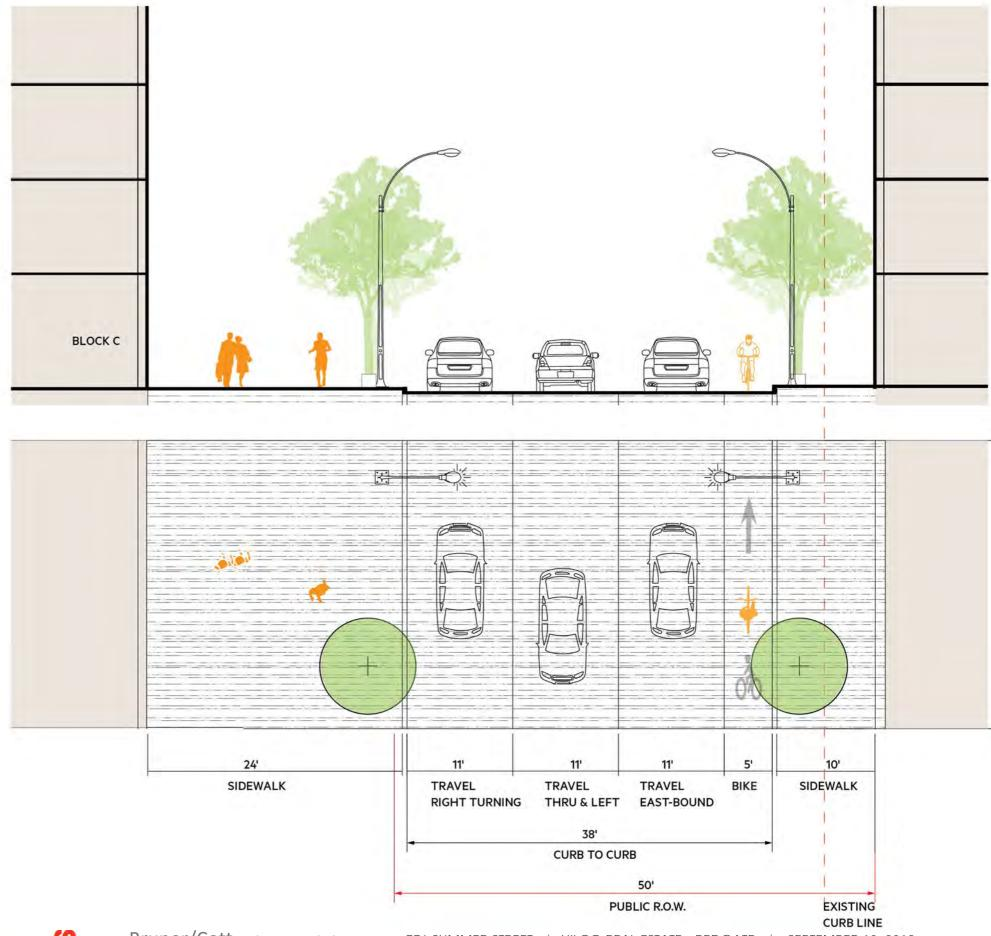













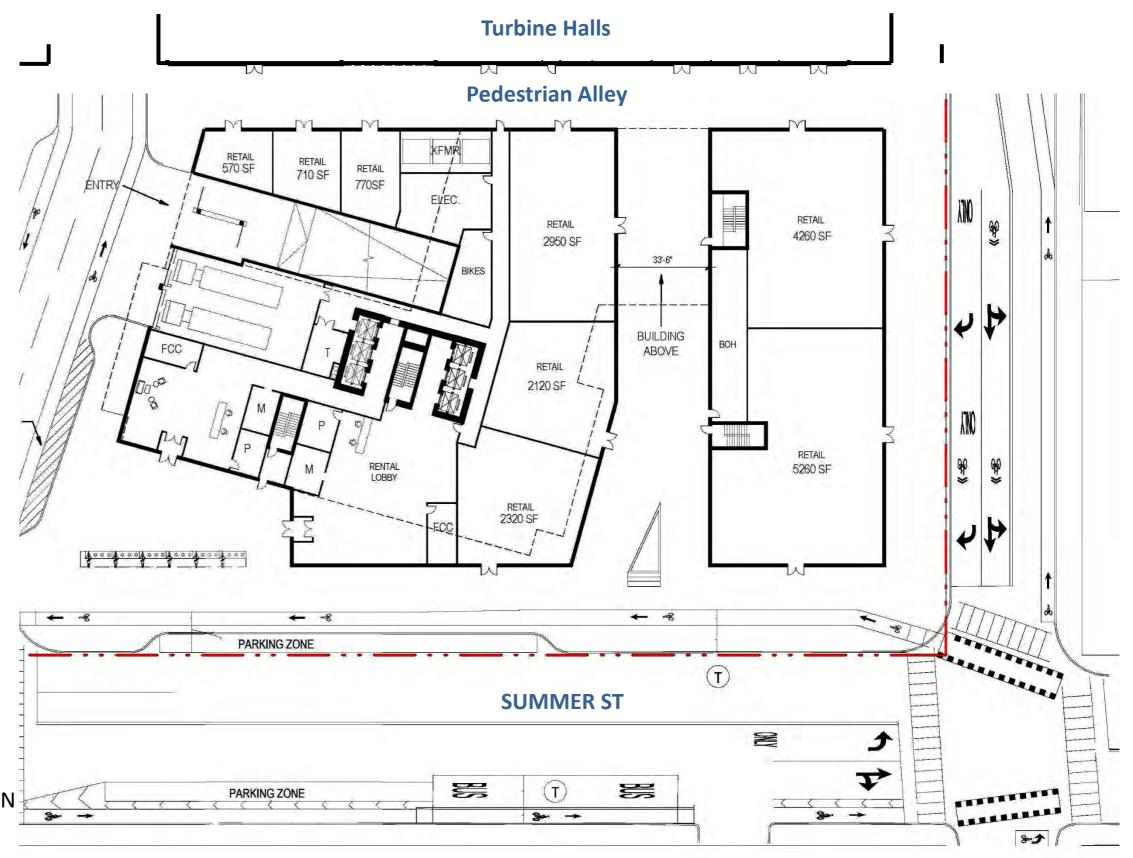




Summer/ East 1st St



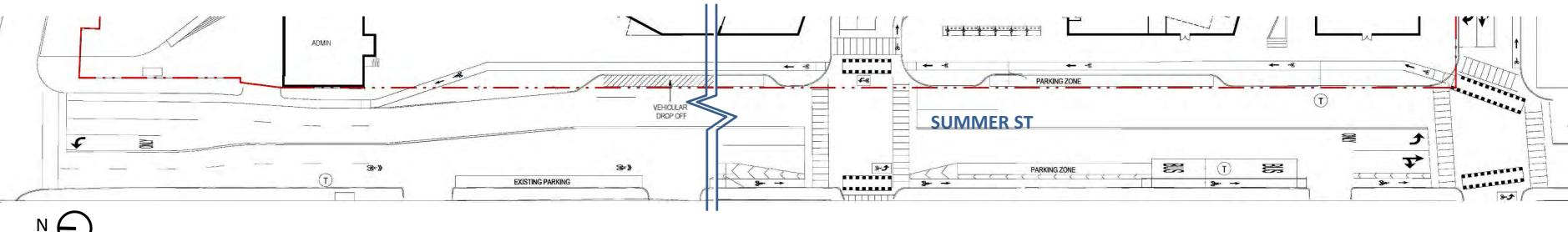








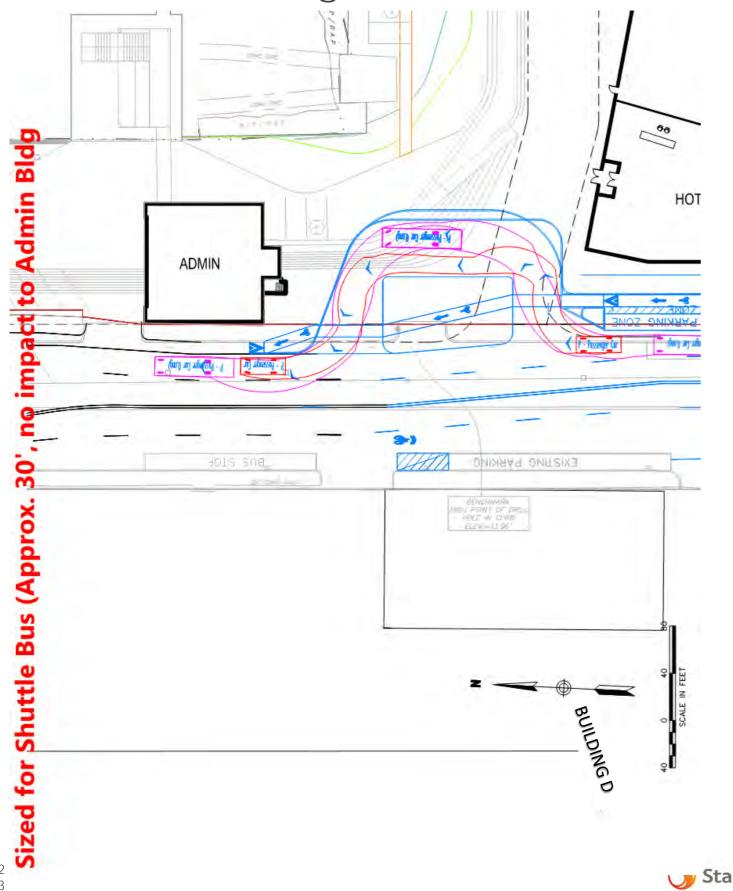
Summer St





Previously Analyzed Summer Street Drop-Off Concept

North of Building D

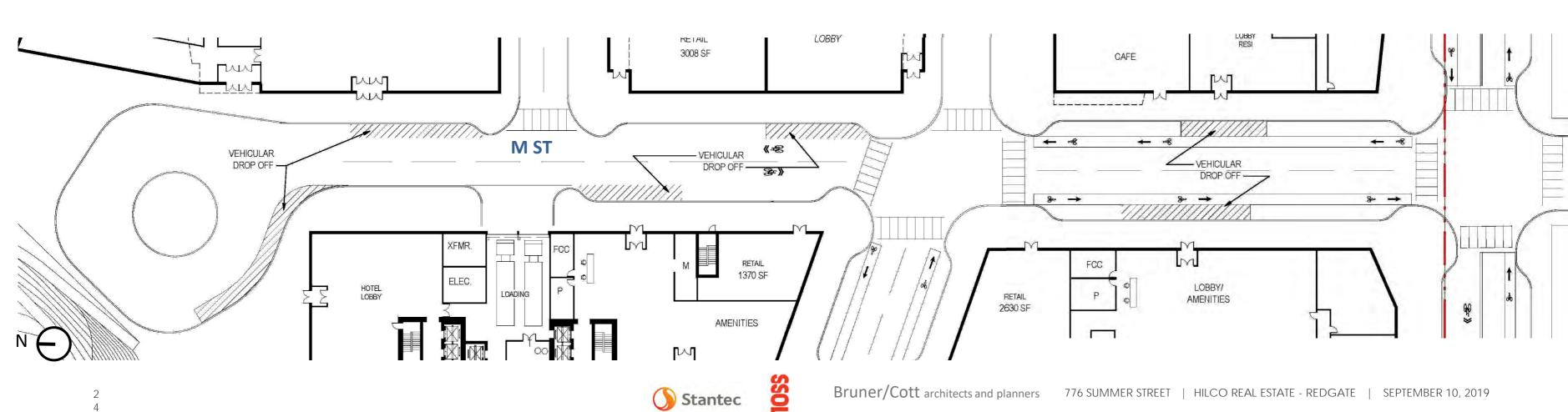




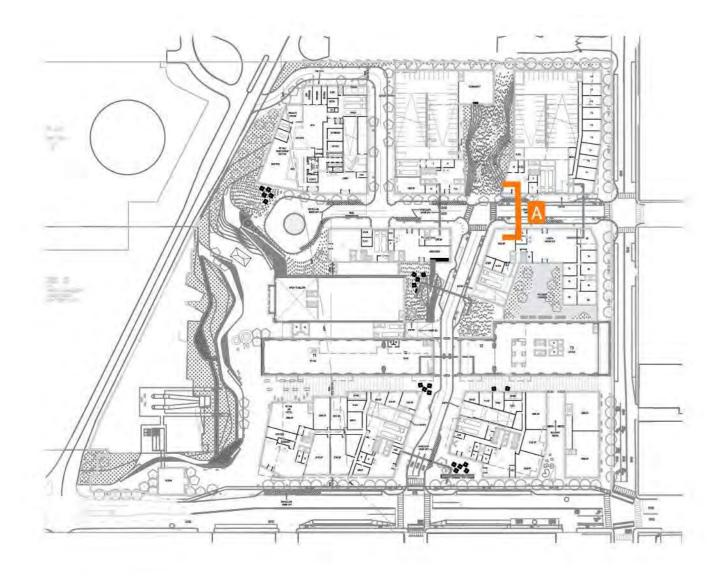
M St

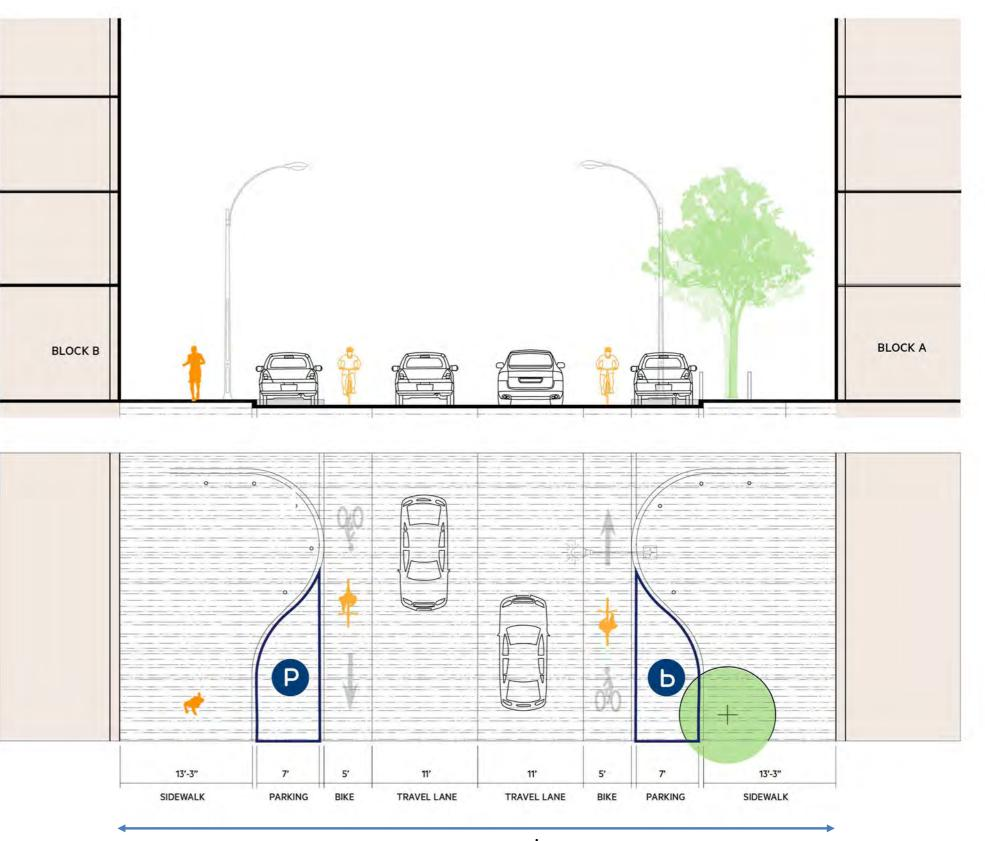






M St

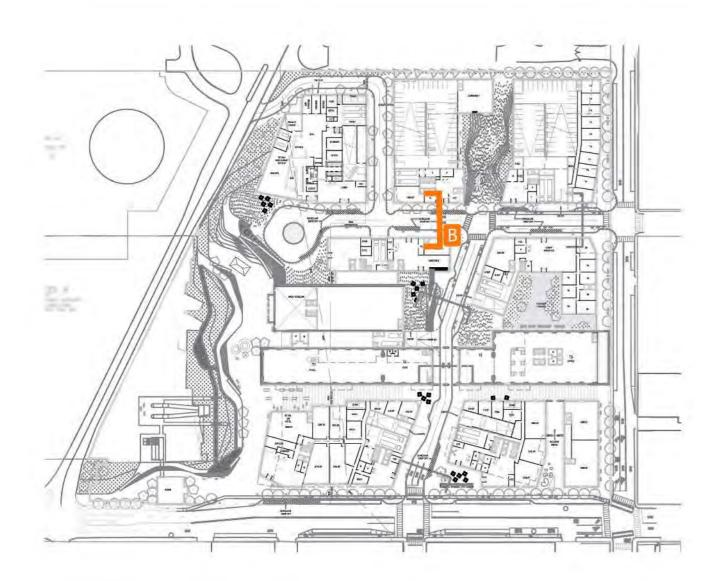


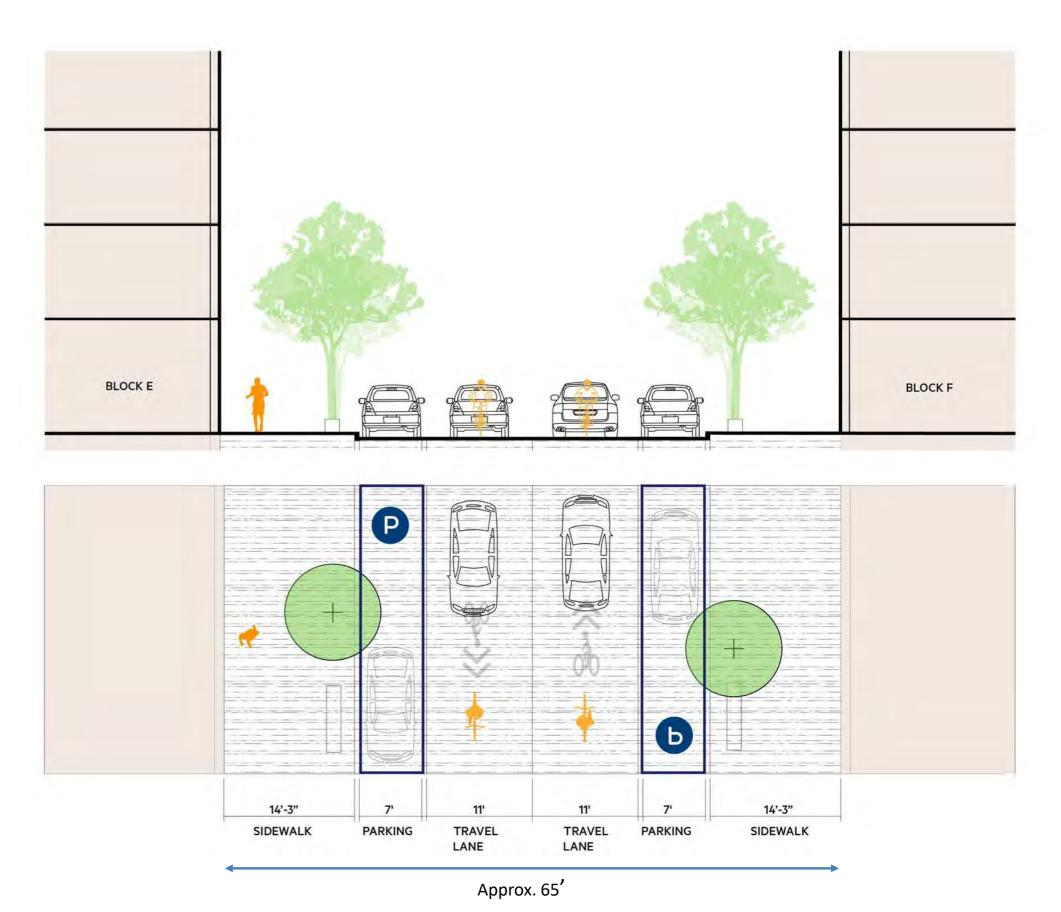


Approx. 72'




M St

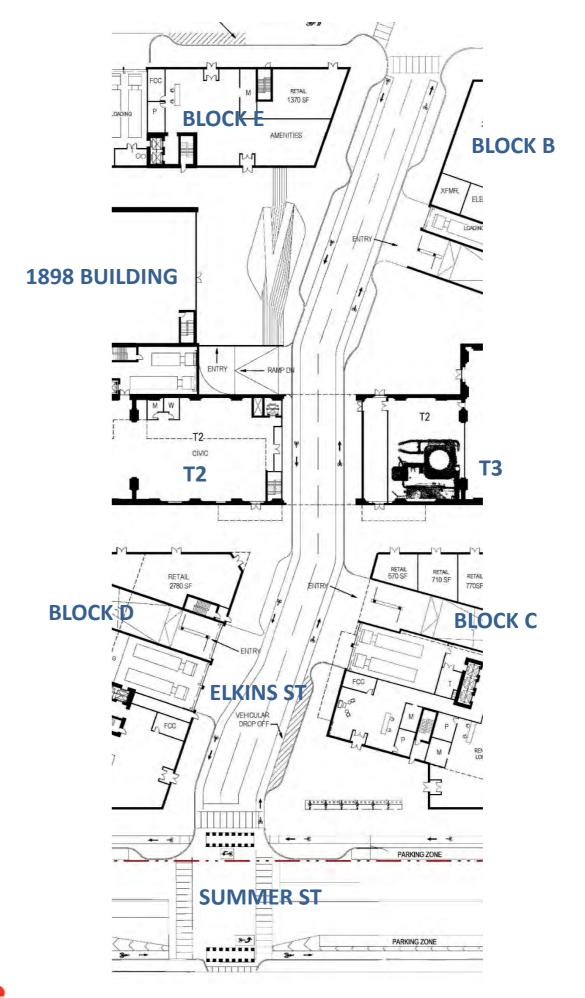








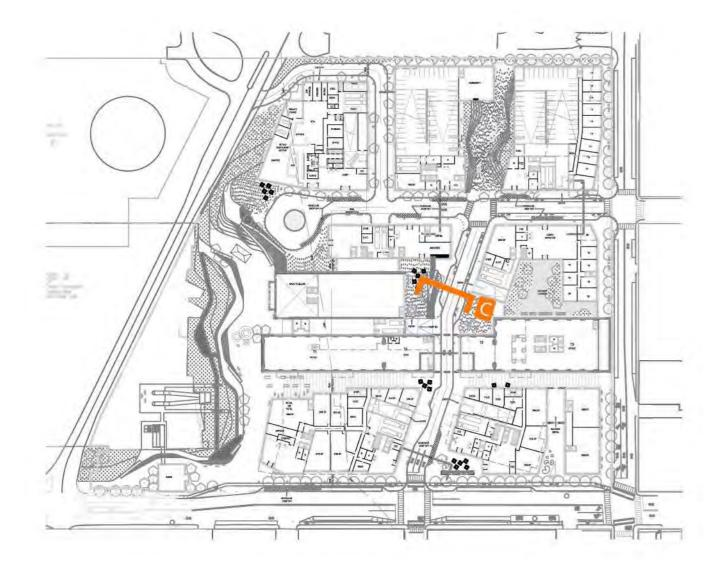


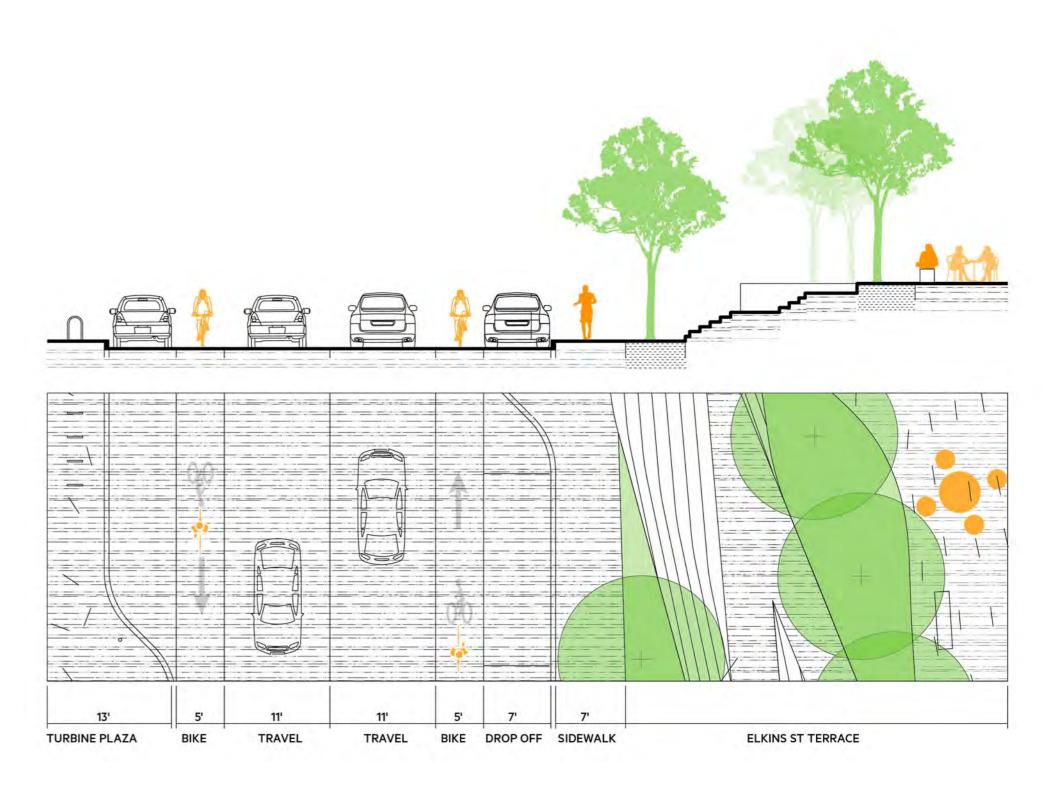






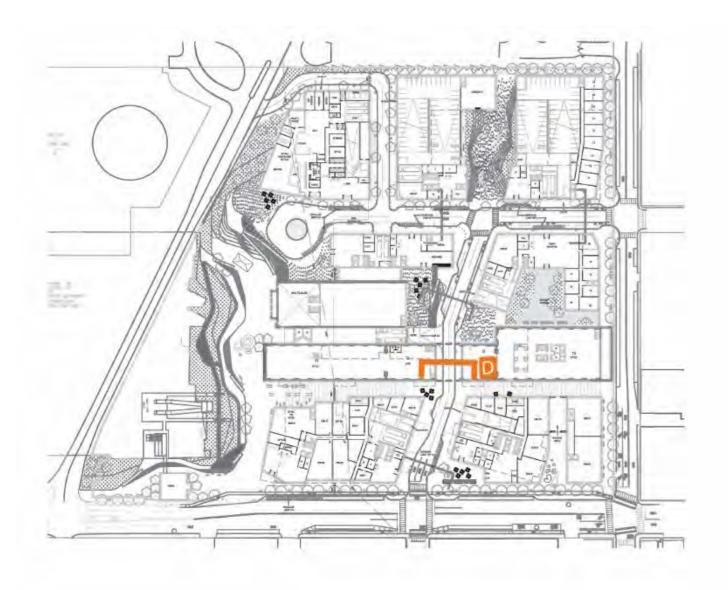


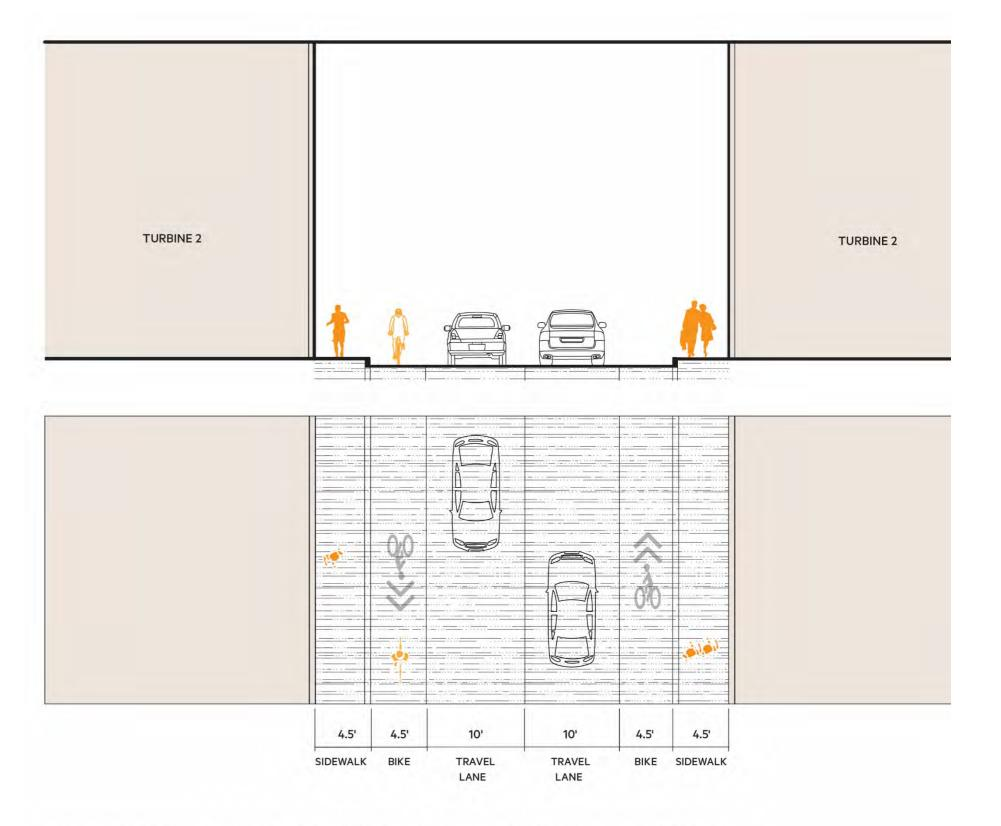






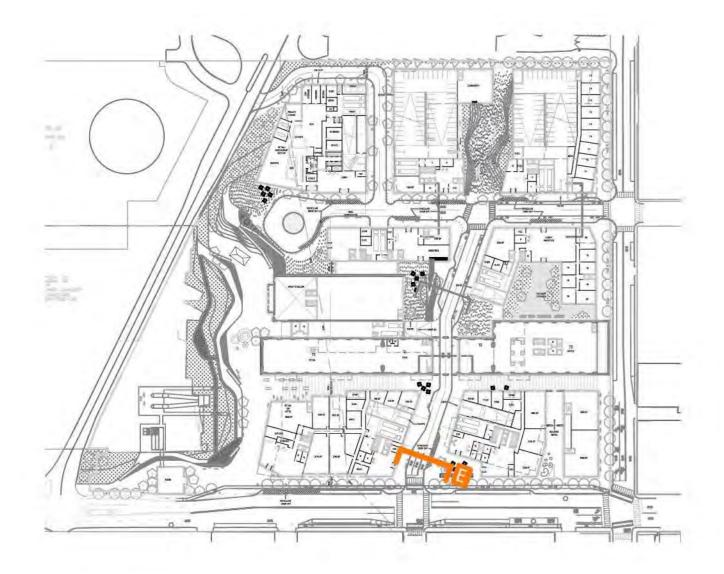


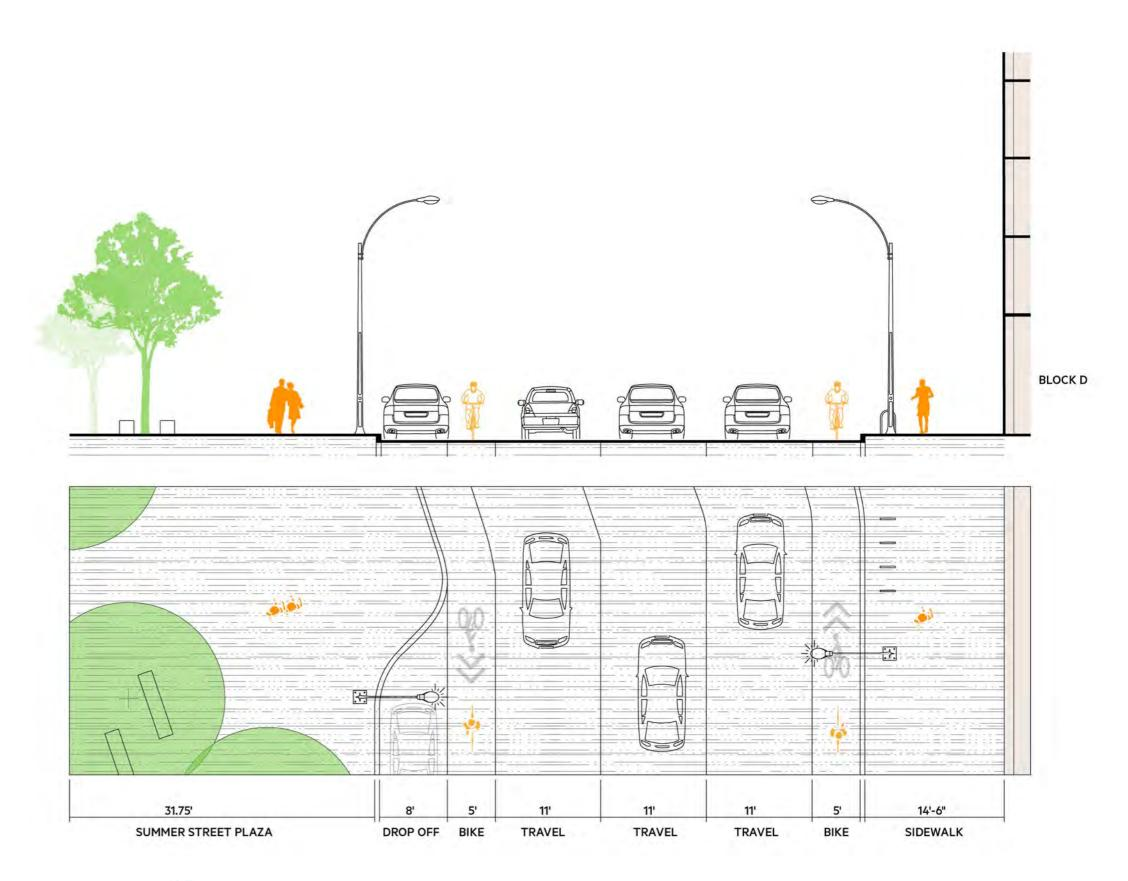




SECTION: TURBINE HALL AT ELKINS STREET







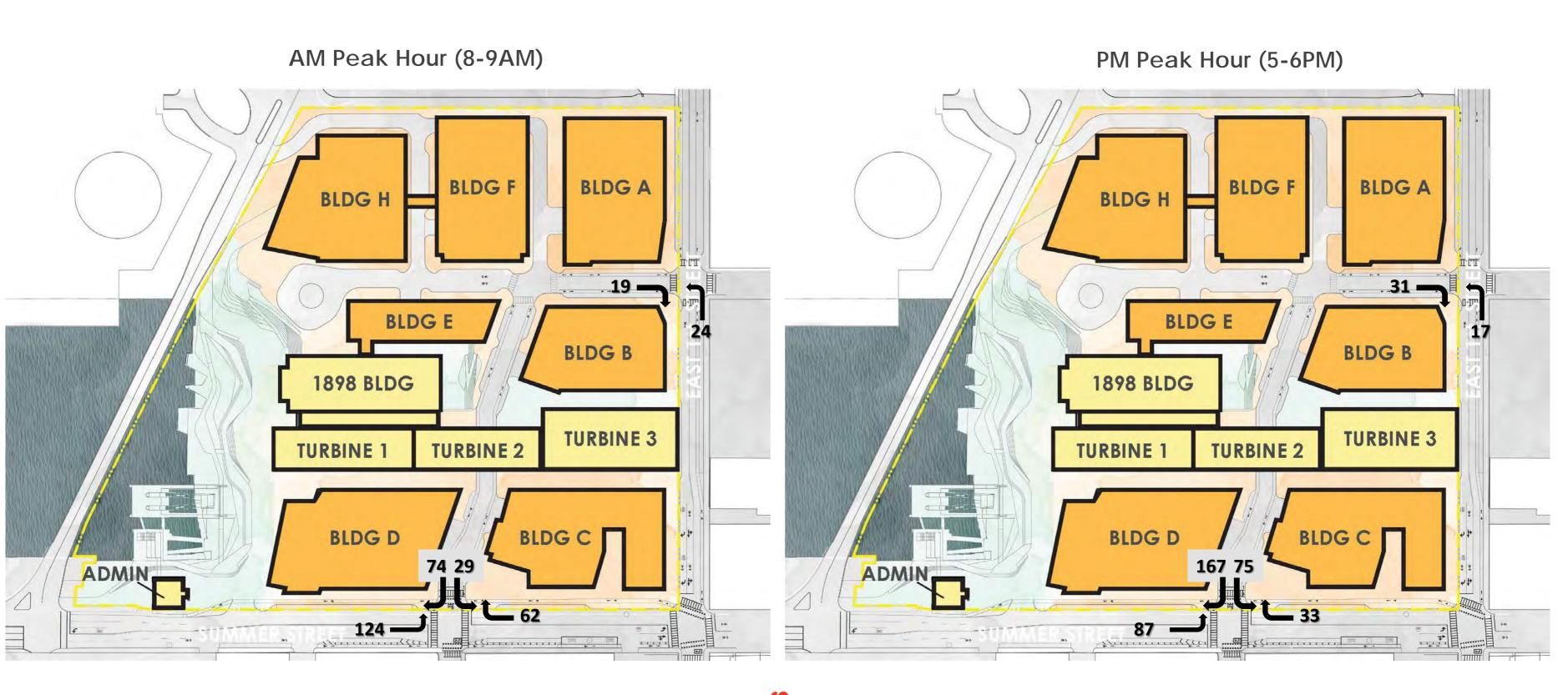








FULL BUILD VEHICLE TRIP GENERATION



PROPOSED MITIGATION & INFRASTRUCTURE IMPROVEMENTS

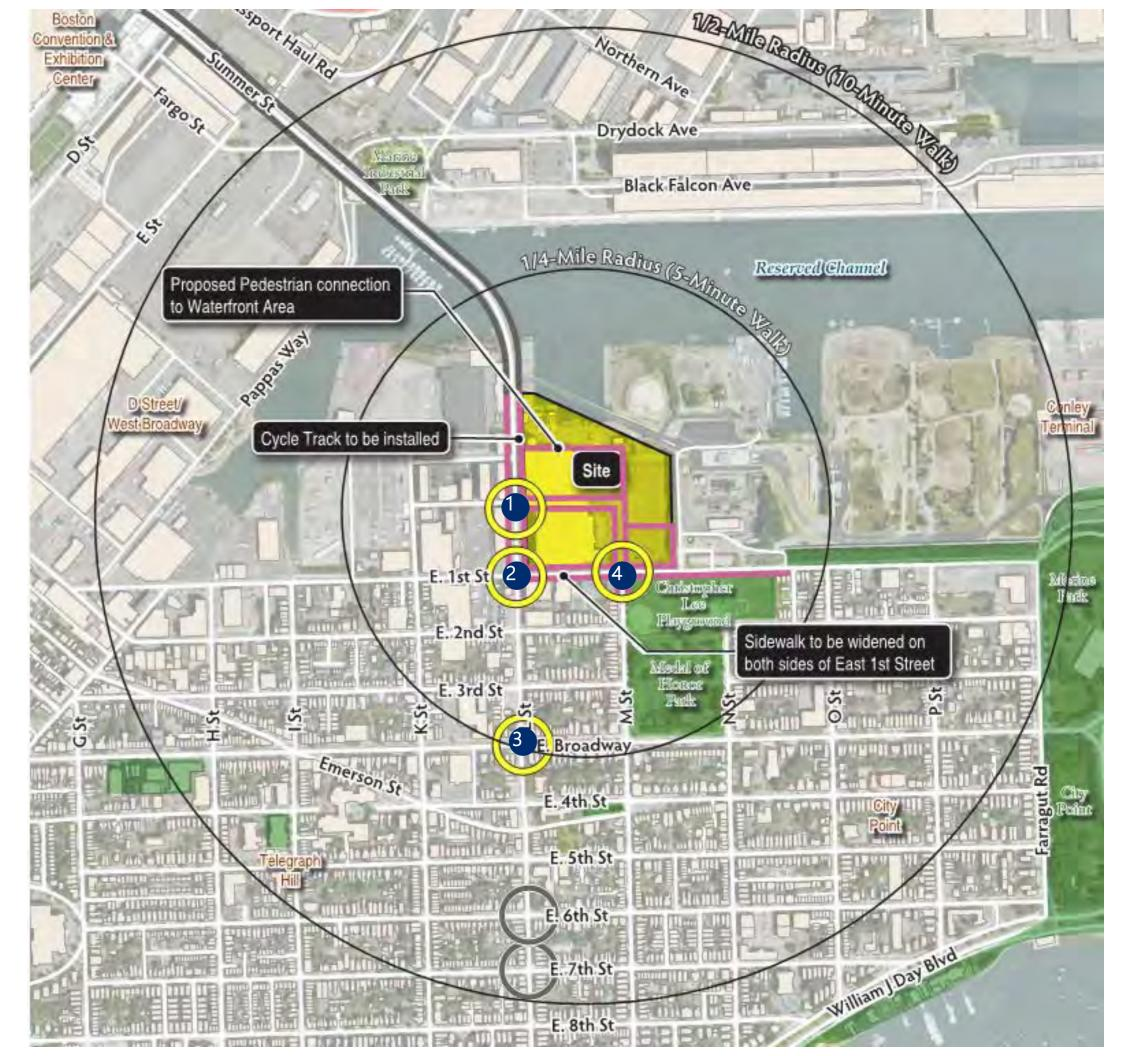
Proposed Intersection Improvements:

- 1. Summer/Elkins Street/Site Driveway
 - Installation of traffic signal at a currently unsignalized intersection
 - Concurrent and exclusive pedestrian phases added
- 2. Summer Street/L Street/East 1st Street
 - Traffic signal timing improvements
- 3. L Street/East Broadway
 - Traffic signal timing improvements
 - Additional pedestrian crossing time
- 4. East 1st Street/M Street
 - Crosswalk enhancements
 - Rectangular Rapid Flashing Beacon (RRFB) to improve pedestrian visibility and reduce vehicle speeds

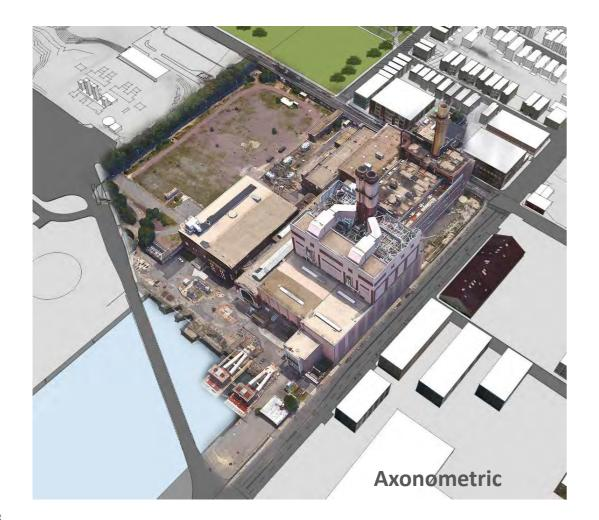


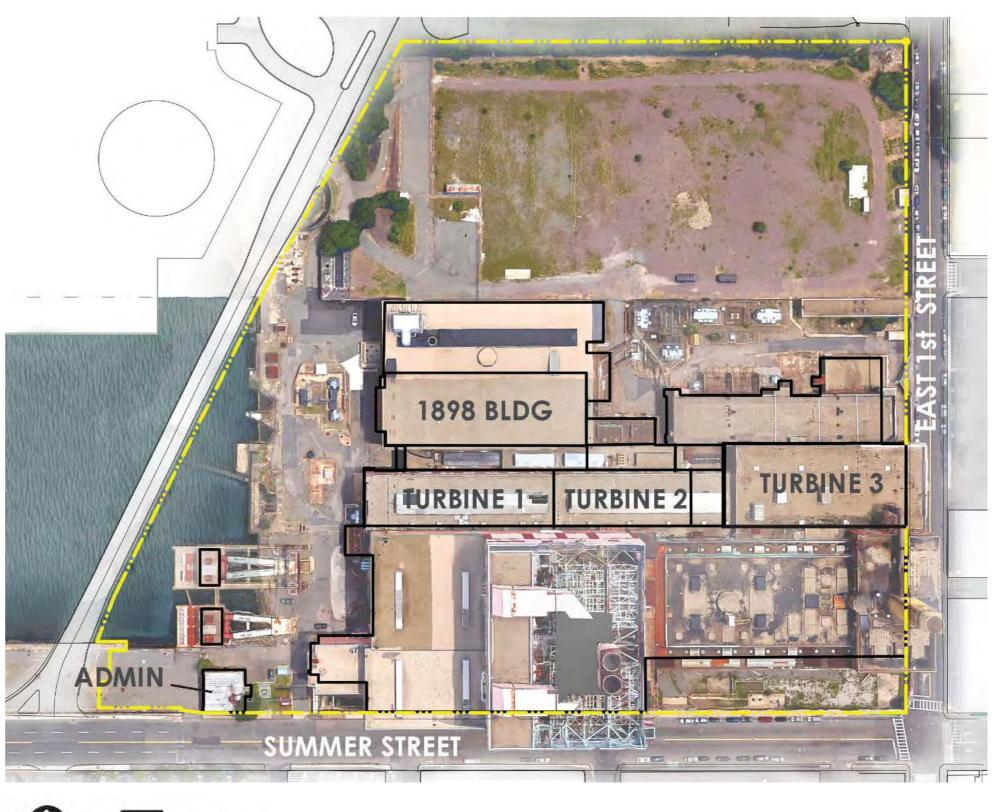


 Bike/Pedestrian Improvements by Others



Project Phasing: **EXISTING CONDITIONS**









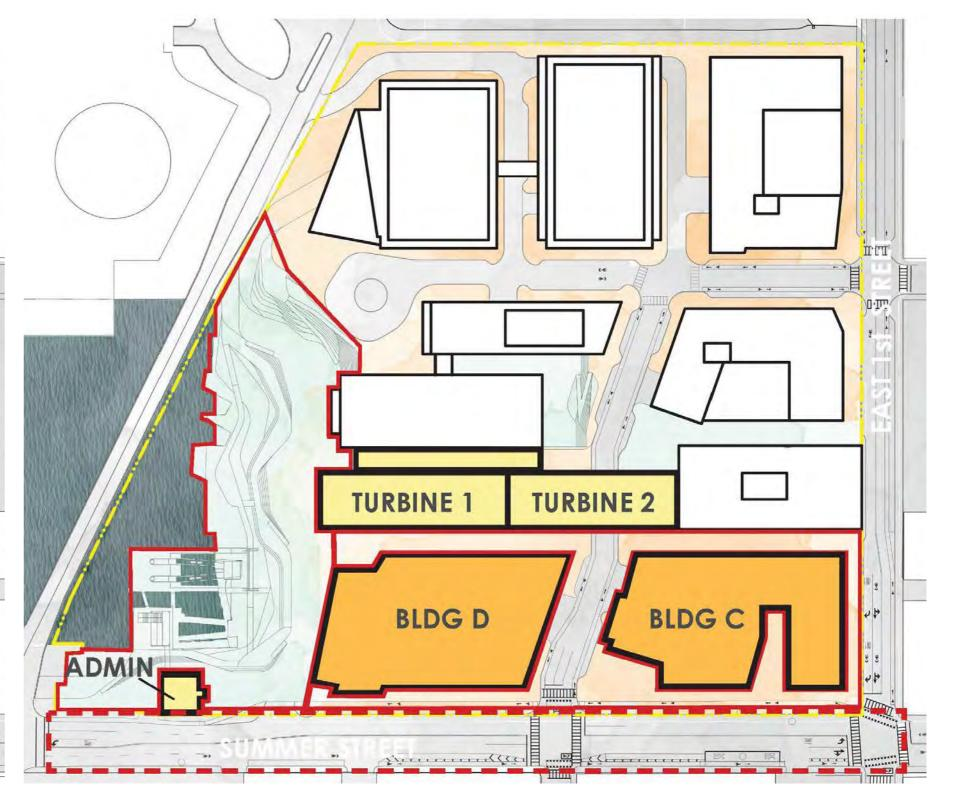
Year: **2020-2030**

Project Phasing: PHASE 1

BLDG F **BLDG** A BLDG H **INTERIM HARBORWALK BLDG E** BLDG B 1898 BLDG **TURBINE 3** INTERIM INTERIM COMMERCIAL/ **EVENT/ ACTIVATION** SPACE COMMUNITY PARKING

Year: 2030-Beyond

Project Phasing: PHASE 2





FULL BUILD SITE PLAN

At full build-out, buildings will cover less than 50% of the site. More Than 50% of the site will be publicly-accessible

