



### 41 LaGrange Street February 5, 2019

tat

# Planning Office *for* Urban Affairs

## Comments from December 4, 2018 BCDC meeting

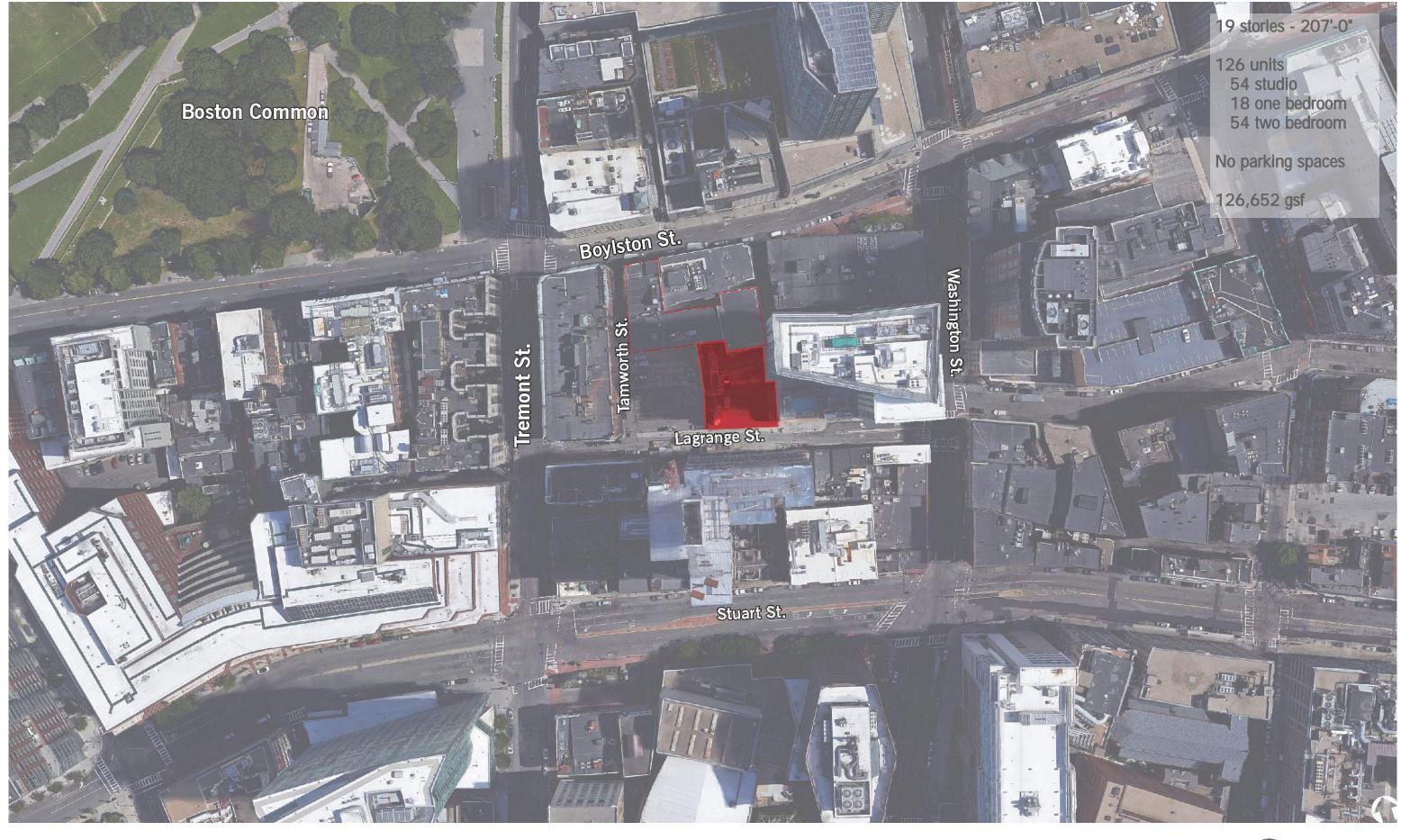
- Provide a physical model
- Need to better understand the pedestrian character of LaGrange Street
- Review relationship of the ground floor facade to the floors above
- Provide sections through LaGrange Street
- Concern for "hiding places" along ground floor facade
- Floor plate is challenging due to maximizing the available area
- Provide materials / textures

Comments from January 16, 2019 BCDC Design Committee meeting

- Concern for recess at ground floor
- Provide more detailed site / sidewalk plan
- Coordinate with 47-55 LaGrange Street design team
- Review color scheme, consider lighter palette
























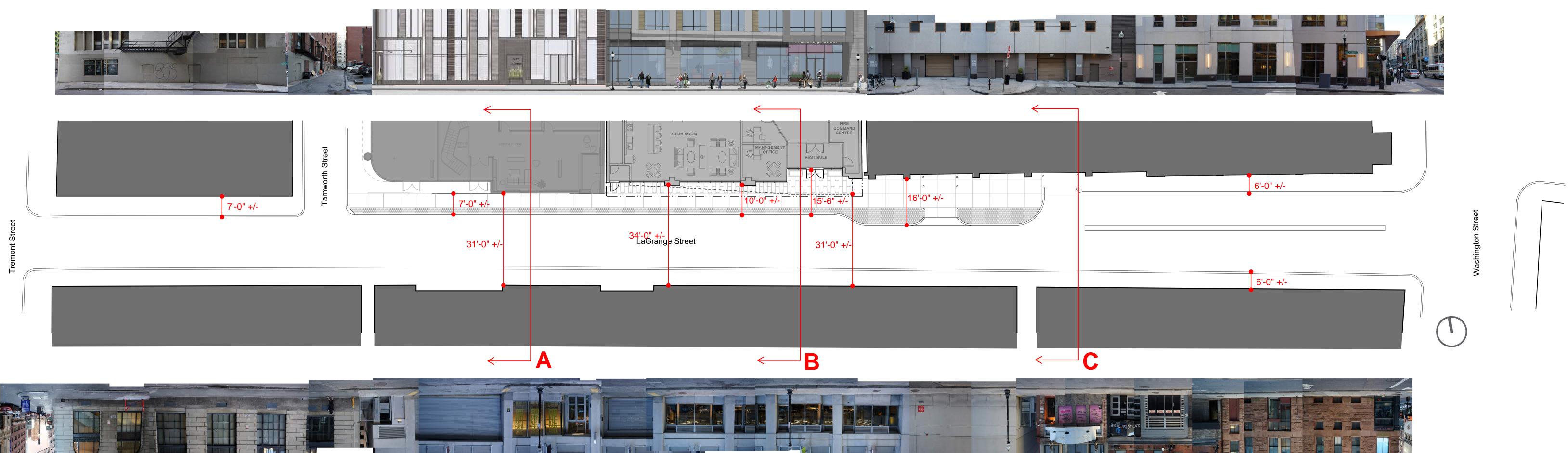





0









## SECTION A


## 41 LaGrange Street


Boston, MA | February 5, 2019 | SFH 48 Boylston Street LLC | 17017 | © The Architectural Team, Inc.


## SECTION B



- - -











## 41 LaGrange Street

Boston, MA | February 5, 2019 | SFH 48 Boylston Street LLC | 17017 | © The Architectural Team, Inc.





Previous Design







### Proposed Design



Previous Design





Proposed Design















South Elevation



Aluminum composite panel







### South Elevation



Precast concrete

East Elevation





Precast concrete



### North Elevation



Precast concrete










## 19 stories - 207'-0"

126 units 54 studio 18 one bedroom 54 two bedroom

No parking spaces

126,652 gsf







### 41 LaGrange Street February 5, 2019

tat

# Planning Office *for* Urban Affairs