## Roslindale Square: Squares + Streets Kick-Off


February 24, 2024





#### Agenda

- 1. What is Squares + Streets?
- 2. Small Area Plans
- 3. Squares + Streets Zoning
- 4. Roslindale Square Context
- 5. Overview of Today's Activities





## What is Squares + Streets?

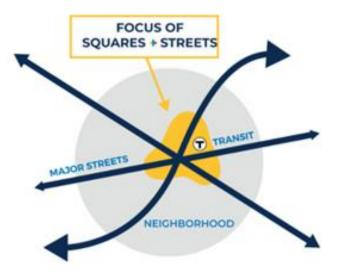


boston planning & development agency

**CITY** of **BOSTON** 

#### What We Think of as "Squares + Streets" Areas

- Transit: T stops, commuter rail stations, key bus routes
- **Commercial activity**: main streets districts, retail along streets, businesses within walking distance of both transit and housing
- **Neighborhood centers**: central locations where neighborhood residents access local services to eat, shop, spend time, and run errands
- **Mixed use**: either directly above or directly adjacent to these businesses is housing, allowing some residents to get around without requiring a car
- **Places for growth**: existing housing and businesses are wellutilized, with context and market conditions that are suited for additional housing and economic growth
- Lack of recent planning: need for analysis of current neighborhood context, investment needs, and how zoning matches built conditions







#### Why Focus on Squares + Streets?

- Ensure every Bostonian has access to neighborhoods with everyday resources and services
- Provide **more housing** to support Boston's current and future residents
- Pair housing growth with areas that supply an abundance of commercial, civic, cultural, and transportation resources to **expand benefits beyond access to housing**
- Focus on developing plans for transit-accessible geographic hubs to deliver zoning reform and coordinated, impactful, and visible investments across City
  Departments that address a range of needs











#### What is a Small Area Plan (SAP)?

Small Area Plans are focused on a small geography that will receive a **6-9 month planning and engagement process**.

These plans are meant to accomplish the following goals:

- **Update zoning** to support mixed-use development and better allow for a diverse range of housing and commercial opportunities
- **Preserve, enhance, and produce affordable housing, retail, and cultural spaces** through policy, design, and funding resources
- **Coordinate local transportation and public space improvements** to increase accessibility and promote active forms of transportation
- Identify capital and program investments across City departments to signal coordinated investment in these geographies
- Identify specific design interventions to expand tree coverage, mitigate heat, prepare for an electric future, and advance climate resilience





### Squares + Streets Engagement Plan

The BPDA is focused on ensuring engagement throughout this process is equitable by **engaging people in more ways than just public meetings**, so that people whose voices are not always heard have a chance to be a part of this process.

A publicly-available <u>Engagement Template</u> - available on the BPDA Squares + Streets webpage - sets a consistent standard of care for all Small Area Plans.

Ongoing and upcoming engagements include:

- Coffee hours @ the Roslindale BPL on Wednesday, February 28th 11 am 1 pm
- Housing Workshop: Wednesday, March 13th, 6 pm 7:30 pm
- Zoning Workshop: Wednesday, March 20th, 6 pm 7:30 pm
- Cultural Assets, Transportation, and Public Realm Walkshop: Saturday, March 23rd, 9 am 12 pm
- Housing, Zoning, Transportation and Small Biz/Arts + Culture Combined Workshop
  - Wednesday, March 27th 6 pm 7:30 pm
  - Wednesday, April 3rd 6 pm 7:30 pm
- **On-site offices** in Roslindale Square located at The Substation
- Survey open through March 29th





#### **6-9 Month Small Area Plans**

Engagement throughout 6-9 months

	Small Area Plans				
	LISTEN & PREPARE	Connect with community to gather ideas for engagement and hear their experiences in Roslindale Square			
	DEVELOP IDEAS	Engage with community to understand goals and needs; collaborate with City departments to generate implementation options in response to feedback			
	REVIEW & REFINE IDEAS	Workshop draft recommendations with stakeholders and City partner departments			
	DRAFT PLAN	Publish the plan for public review			
[	TAKE ACTION	Finalize new plan and start to implement recommendations across City departments			

#### Mapping Zoning Codify zoning recommendations into zoning map and start implementing plan

recommendations



CITY of **BOSTON** 

9

### LISTEN & PREPARE

Engagement:

- Stakeholder groups and one-on-one meetings to introduce Squares + Streets and how it will impact Roslindale Square
- Release **community survey** (open until March 29th)
- Direct-to-door mailers
- Public kick-off open house

Deliverables:

- Plan Primer (available on the <u>Roslindale Squares +</u> <u>Streets website</u>)
- Analyze **existing conditions data** about the study area
- Collect **field data** on small businesses, public art, and historic structures
- Summary of what we've heard about the character, culture, and community of Rozzie Square as well as what contributes to the resident's sense of connection and belonging



Engagement:

- Educational workshops (housing, small businesses/arts and culture, zoning)
- Topic-specific idea visioning sessions
- Community walkshops
- **Field office** in Roslindale Square to hold office hours, etc.

Deliverables:

- Hold recommendations development meetings with City partner departments based on community feedback
- **Transportation existing conditions** analysis (pedestrian environment, bus service quality, transit capacity analysis, key intersection capacity analysis)
- Open Space Preservation and Expansion
- Arts & Culture Preservation and Development





Engagement:

 Review draft recommendations with community via workshops, a drop-in reception, and office hours at field office

Deliverables:

- Engagement summary of feedback received todate
- Continue to produce **draft recommendations** (including draft zoning and urban design guidelines) with City partner departments including
  - Housing
  - Transportation/Public Realm
  - Small Business/Arts and Culture
  - Resiliency



Engagement:

- **Comment period** for final plan and draft zoning map amendment

Deliverables:

- Draft plan and zoning map amendment published for public review







Engagement:

- Close-out public meeting(s) before Plan is approved by the BPDA Board
- Boston Zoning Commission approval of zoning map amendment
- Begin to develop RFPs for public land development, if applicable
- Work with Planning Advisory Council (PAC) to track implementation for public consumption

**Deliverables:** 

- Final Plan and zoning map amendment (approved by BPDA Board)





## **Squares + Streets Zoning**





#### **Citywide Zoning Reform**

Zoning reform is one of the primary ways that we are seeking to make **planning and development more predictable, transparent, and aligned with community needs** in Boston.

You can watch our video here about why we need zoning reform.

Mayor Wu is committed to **ending the City's over-reliance on the ZBA** so that all Bostonians, regardless of influence or money, are playing by the same set of rules.

 Squares + Streets is only one part of larger zoning reform over a period of several years. Squares +
Streets zoning districts will not be applied to the entire city, or even to entire neighborhoods.





#### **New Squares + Streets Zoning Districts**

These zoning districts will be a **set of options** that can be assembled to update zoning rules in these areas.



Rezoning for each neighborhood square and main street will be **determined through conversations with the public** and **an analysis of the context of each place**.









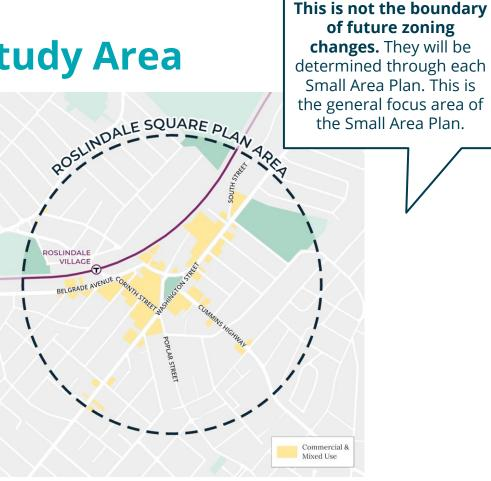
6

boston planning & development agency



#### **Roslindale Square Study Area**

- The Roslindale plan area will be <sup>1</sup>/<sub>3</sub> of a mile around the main intersecting streets of South Street and Poplar Street.
- Proposed zoning map amendments - to be determined with the community - will not include this entire area.



CITY of BOSTC



#### **Roslindale Square Characteristics**

Squares + Streets Selection Criteria	Existing transit and active transportation options?	Opportunity for density near transit?	Existing commercial and civic resources?
Roslindale Square Details	Several local bus lines, connection to Forest Hills Orange Line station, Roslindale Village commuter station	Relatively low population density compared to neighborhoods with less transit service	Existing Main Streets District, approx. 35% of planning area is a commercial use, many civic spaces, zoning that does not support commercial mixed use
Opportunity for Squares + Streets Planning and Zoning	Take advantage of transit-oriented development to encourage transit use and implement service improvements	Bring more people closer to existing transit service, which relies on a minimum level of ridership to function efficiently	Introduce more housing and mixed-use development through updated zoning to support local small business economy and civic resources



#### **Roslindale Square Characteristics**

Squares + Streets Selection Criteria	Housing cost burden?	Lack of recent planning?	Racial/ethnic diversity?
Roslindale Square Details	34% of residents are housing cost-burdened, only half of residents can afford median rent	Most recent neighborhood planning initiative in 2007 (Roslindale Neighborhood Strategic Plan)	Roslindale is >50% non- white (primarily African American and Hispanic/Latino)
Opportunity for Squares + Streets Planning and Zoning	Need for more income- restricted housing and housing cost assistance to keep people in their homes	Signifies need for evaluation of current neighborhood context and how previous planning recommendations can be built upon	Benefits of planning should be spread across the city equitably



#### Agenda for Today's Open House

- Several interactive stations to interact with the themes that will be explored in the Small Area planning process, including:
  - Storytelling corner
  - Main streets visioning drawing activity
  - 'Mad Libs' style personal narratives
  - Interactive posters, including a link to our survey
- How to keep up-to-date:
  - Visit the Roslindale Squares + Streets <u>webpage</u> for upcoming events, published documents, and more
  - Email <u>squaresandstreets@boston.gov</u> or Project Manager, Eileen Michaud, at <u>eileen.michaud@boston.gov</u>



# ESQUARE Thank you for listening - we hope you enjoy the day!



