

Harvard Allston Task Force

Organizational meeting | November 10th, 2020



Agenda

- BPDA opening remarks (5 mins)
- Task Force background and role as an IAG (5 mins)
- Task Force structure and business (discussion 30 mins)
- Development and planning overview (20 mins)
- Public Q&A (20 mins)
- Next steps (10 mins)



BPDA's COVID-19 Response

- When Mayor Walsh declared a public health emergency in mid-March, the BPDA paused the public review process for all development projects and planning initiatives. The BPDA has postponed all BPDA-hosted in-person public meetings regarding Article 80 development projects and planning studies until further notice.
- After months of work by an interagency working group and with support from local community groups and elected officials, the BPDA has begun resuming public meetings virtually for Article 80 development projects. The interagency working group consisted of City and BPDA employees across departments, and it met regularly to develop best practices and test appropriate digital tools to host wideranging, engaging, and inclusive conversations with communities.



Meeting Format

- **During the presentation, all microphones will be muted.** However, if you have a clarifying question about something in the presentation, please submit your question through the "Q&A" tab. We will do our best to answer it while the presentation is in progress.
- Once the presentation is over, we will begin the discussion with the Task Force.
 During this time, we request that members of the public remain muted.



Virtual Meeting Etiquette

- We want to be respectful of everyone's time and end promptly at 7:00 PM.
- We want to ensure that this conversation is a pleasant experience for all.
- The host will mute all participants during the presentation to avoid background noise. However the Q&A feature will remain available.
- Please be respectful of each other's time.
- We ask that Task Force members limit their remarks and wait until members have spoken before making their second comment.



Meeting Recording

At the request of community members, the BPDA will be recording this meeting and posting it on BPDA's webpage for those who are unable to attend the Zoom meeting live.

The recording will include the presentation, Q&A, and public comments afterwards. It is also possible that participants may be recording the meeting with their phone cameras or other devices.

If you do not wish to be recorded during the meeting, please turn off your microphone and camera.



Task Force background and role as an IAG

Harvard Allston Task Force Background

This body serves as an advisory board to the BPDA. Its members are appointed by the Director in consultation with the Mayor's office.

BPDA staff will coordinate the functioning of the Task Force and play an integral role in organizing and running meetings and setting agendas, in collaboration with the membership and any selected leaders.

BPDA staff will work with Chair to keep meetings on track, create an atmosphere conducive to respectful and tolerant dialogue, resolve differences, and help Task Force move beyond disagreements.

Source: Harvard Task Force Background and Protocols, 2016



Harvard Allston Task Force Mission

The primary function of the Task Force is to provide feedback to the BPDA on matters related to Harvard's planning and development in North Allston and North Brighton. This includes proposed development undergoing review and implementation of associated community benefits.

Because Harvard has a large presence in the neighborhood beyond its purely institutional buildings, feedback from the Task Force on broader planning issues related to Harvard's impacts or landholdings will at times be appropriate. Task Force input will be actively sought and considered. However, the Task Force is not intended to be an advisory body on all issues relating to planning and development, nor does it have a formal role in determining the future uses of Harvard's properties.

Source: Harvard Task Force Background and Protocols, 2016



Harvard Allston Task Force's role as an IAG

IAG's were first created through a Mayoral Executive Order in October of 2000, amended in April of 2001. These Orders, adopted by the BRA (now BPDA), created a comprehensive framework to clarify the role of the BPDA, the City of Boston, the developer, and the community in the **determination and mitigation of the impacts of development.**

IAG members are asked to convey local concerns, needs, and opportunities to project proponents and BPDA/City staff in order to minimize any potential negative impacts, mitigate the negative impacts if they are expected to occur, and maximize positive impacts.

IAG's are an overlay to the existing Article 80 process. They do not replace the role of the greater community in the development review process.



Examples of mitigation / community benefits

Physical changes to the project design

- Greater setbacks and cornices to lessen the impact on height
- Alternative massing design to minimize shadow impacts

Physical infrastructure improvements

- Signalization of intersections for better traffic flow
- Sidewalk improvements

Physical improvements to neighborhood amenities

Provision and/or maintenance of open space, parks

Assistance for program enhancements targeting neighborhood residents

Support for cultural and youth opportunities

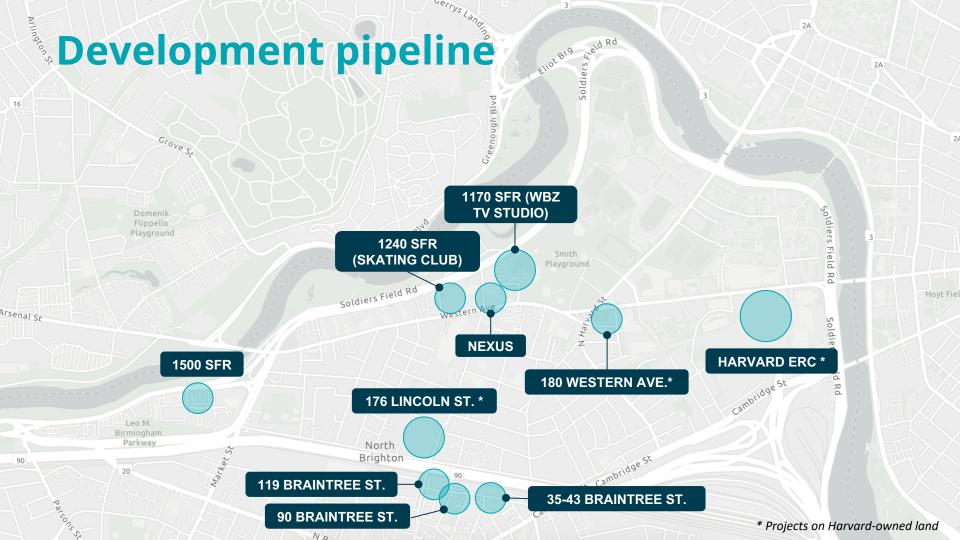


Task Force structure and business

Discussion



Development and planning overview



Development Project	Developer	Gross Floor Area	Uses	Status
1170 Soldiers Field Road (WBZ TV studio)	National Development	63,000 SF	Commercial office space / TV studio	PNF filed
1240 Soldiers Field Road (Skating Club)	The Davis Companies	723,000 SF	535 rental units, 120 condos, 255 hotel rooms, 14,500 SF retail	PNF filed
180 Western Ave.*	Samuels & Associates	213,550 SF	Mixed use residential, 270 compact units	LOI filed
Harvard ERC *	Tishman Speyer	900,000 SF permitted	Hotel, residential, lab/office	Prefile
176 Lincoln St.*	Berkeley Investments	808,000 SF	Lab/office, mixed-use residential	PNF filed
119 Braintree St.	Bracken Development	400,000 SF + 95 housing units	Commercial, mixed-use residential	LOI filed
90 Braintree St.	Anchor Line Partners	84,000 SF	120 residential units	LOI filed
35-43 Braintree St.	Jones Street Residential/ JSIP Braintree Street, LLC	112,000 SF	147 residential units	PNF filed
1500 Soldiers Field Road	The Ballas Group, LLC	99,660 SF	106 residential units	Prefile
<u>Nexus</u>	King Street Properties	577,700 SF	Office/lab, 40 residential units, retail, civic space	PNF filed



* Projects on Harvard-owned land

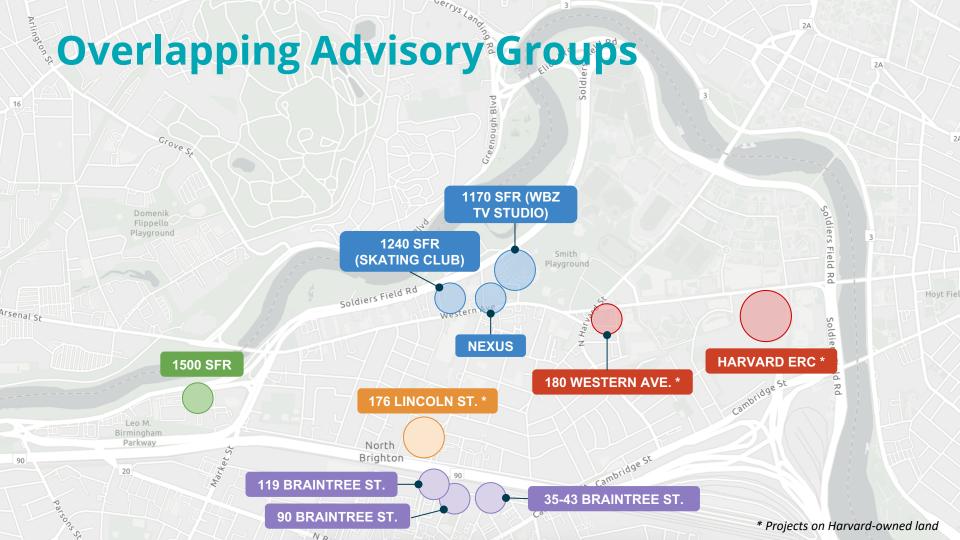
Overlapping Advisory Groups

Goal: Encourage shared oversight and continuity in the advisory structure.

Approach:

- Projects are assigned to one of five groups based on their location and shared characteristics. Each color on the following map (slide #17) on represents a different group.
- To the extent possible, each project within a group will be reviewed by the same IAG. Wherever this is not feasible, we have tried to ensure that there is some overlap in IAG membership.
- Member who serve on more than one IAG are identified in **bold** on the following slides (#18-19.)





Overlapping Advisory Groups

Member who serve on more than one IAG are identified in bold.

GROUP 1			
WBZ TV Studio	Skating Club	Nexus	
Anthony D'Isidoro	Aaron Ellison	Cindy Marchando	
Barbara Moss	Andrew Giannino-Curtis	Jan Saragoni	
Elizabeth McGuire	Anna Leslie	Jeff Jones	
John Quatrale	Anthony D'Isidoro	Jo-Ann Barbour	
Karen Smith	Cindy Marchando	John Bruno	
Melissa Sullivan	Holden Lewis	John Jenkins	
Patrick Horan	Jan Saragoni	Kevin McLaughlin	
	Jeff Jones	Nick Grieco	
	Jo-Ann Barbour	Richard McGee	
	John Bruno	Roy Goldschmitt	
	John Quatrale	Tim McHale	
	Karen Smith	Tom Lally	
	Phoebe Cusak	Troy Brogan	
Will Luzier		Will Luzier	

GROUP 2			
Harvard ERC	180 Western Ave		
Anthony D'Isidoro	Anthony D'Isidoro		
Barbara Parmenter	Barbara Parmenter		
Brent Whelan	Brent Whelan		
Bruce Houghton	Bruce Houghton		
Christine Varriale	Christine Varriale		
Cindy Marchando	Cindy Marchando		
Dan Daly	Dan Daly		
Ed Kotomori	Ed Kotomori		
John Cusak	John Cusak		
Lea Beaulieu	Lea Beaulieu		
Max Rome	Max Rome		
Michael Hanlon	Michael Hanlon		
Millie McLaughlin	Millie McLaughlin		
Rita DiGesse	Rita DiGesse		
Tim McHale	Tim McHale		
Troy Brogan	Troy Brogan		



Overlapping Advisory Groups

Member who serve on more than one IAG are identified in bold.

GROUP 3	GROUP 4			GROUP 5
176 Lincoln St.	35-43 Braintree St	90 Braintree St	119 Braintree St	1500 Soldiers Field Rd.
Chandler Rosenberger	Anabela Gomes	Anabela Gomes	Anabela Gomes	Kelly McGrath
Greg Marquis	Daniel Daly	Andrew Howard	Andrew Howard	Ben Tocchi
Jo-Ann Barbour	Erika Johnson	Bernadette Moran Lally	Bernadette Moran Lally	Christine Varriale
Kevin Cleary	Justin Brown	Bill Coen	Bill Coen	Jo-Ann Barbour
Kirsten Ryan	Katie Burnett	Daniel Daly	Daniel Daly	Adriene Galindo
Patricia Centola	Louisa Gag	Jenna Connolly	Jenna Connolly	John Miner
Roy Goldschmitt	Michele Brooks	Jim Long	Jim Long	
	Rick Heil	John Bligh	John Bligh	
	Sarah Iwany	Phoebe Cusack	Phoebe Cusack	
		Dexter Van Zile	Dexter Van Zile	

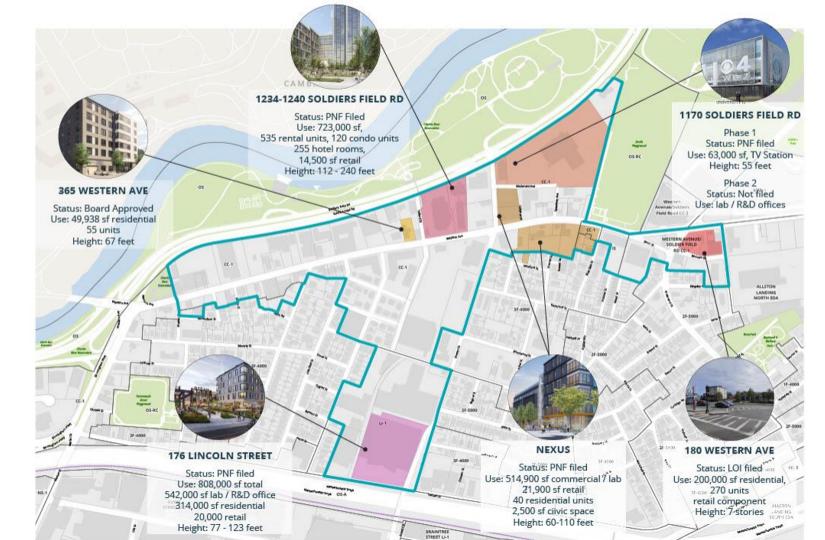


Ongoing Planning

- Western Ave. Corridor Study (bit.ly/WesternCorridor)
 - Virtual Community Meeting, November 17, 2020, 6PM–8PM
 Discussion of the city's existing policies relating to sustainability / resilience and arts and culture.
 - Virtual Chat with a Planner in Spanish, November 24, 12PM-1PM.

- Allston-Brighton Mobility Study (bit.ly/ABMobility)
 - Upcoming meetings to discuss the Draft Plan in November/December.





Thank you!