

Welcome

Technology & Tips

Jason Ruggiero, Community Engagement Manager Kelly Sherman, Planner I



Format

- **Informal** opportunity to talk with the staff team for an hour, and get comfortable with the technology.
- Help staff design and prepare for upcoming planning workshops.
- Process update followed by general discussion.
- If you are unable to speak at office hours and have a follow up item, please reach out to Jason Ruggiero (Jason.Ruggiero@boston.gov) and we will be in touch as soon as possible.



Meeting Process

- Attendees may participate via the chat feature, as well as by using the "Raise Hand" function of Zoom. When you hit the "Raise Hand" button a staff moderator will know to unmute your computer. Please be mindful of background noise.
- During the presentation attendees will be able to submit comments and questions to the hosts (Kelly or Taylor) via the chat that will be addressed after the presentation.
- During the discussion section, members will be able to chat with BPDA staff and other attendees.



Zoom Tips

Welcome! Here are some tips on using Zoom for first-time users.

Your controls are at the bottom of the screen



Use the chat to type a comment or ask a question at any time – Members of the PLAN: Charlestown team will moderate the chat



To raise your hand, click on "Participants" at the bottom of your screen, and then choose the "Raise Hand" option in the participant box



Mute/unmute – Participants will be muted during the presentation – the host will unmute you during discussion if you raise your hand and it is your turn to talk



Turns your video on/off



Meeting Recording

At the request of community members, this event will be recorded posted on the PLAN: Charlestown project webpage at

http://bostonplans.org/PlanCharlestown

for those who are unable to attend the Zoom event live.

Also, it is possible that participants may be recording the meeting with their phone cameras or other devices. If you do not wish to be recorded during the meeting, please turn off your microphone and camera.

If your camera and microphone are off, you can still participate through the text chat feature.



COVID-19 Resources

Stay up-to-date with COVID-19 related announcements, City of Boston reopening plans, and resources for you and your community at:

boston.gov/coronavirus



Content available in 16 languages.



2020 Census Update and Reminder

Key Dates:

- August 11 Doorknocking begins.
- September 30 Last day to respond.

Quick Facts:

- As of 7/7, 52.2% (about 175,800) of Boston's households have responded.
- In 2010, the final response rate was 64.4%.

The Census has never been more accessible. You can respond:

- Online (<u>my2020census.gov</u>)
- Over the phone, or by mail.
- 13 different languages available.

Boston depends on your household to respond. For every person not counted, **nearly \$2,400** per year for the next ten
years is **lost** in federal funding.



Staff

The Planning Team



Staff Team

- Jason Ruggiero, Community Engagement Manager
- Kelly Sherman, Planner I
- Ted Schwartzberg, AICP, Senior Planner II
- Meghan Richard, Preservation Planner & Urban Designer II
- Chris Breen, Urban Renewal Manager
- Quinlan Locke, Mayor's Office of Neighborhood Services
- Reay Pannesi, Senior Real Estate Development Officer
- Ocean Luo, Senior Planner for Imagine Boston 2030
- Raul Duverge, Senior Project Manager
- Taylor Herman, Planning Intern



Update

Picking up from where we left off...

Ted Schwartzberg, AICP Senior Planner



Today's Event


- Informal opportunity to talk with the staff team
- Get comfortable with the technology
- Help staff design and prepare for upcoming planning workshops
- Process update followed by general discussion



What is Imagine Boston 2030?

Begun in 2015 and completed in 2017, Imagine Boston 2030 (IB2030) is the first citywide plan in 50 years.

It created the guiding principles and framework to guide all growth in the City of Boston. In partnership with the BPDA, the City of Boston can ensure that priorities are carried out through creative and thoughtful land use regulations and guiding principles.







- January 31st: Process Kick-Off Open House (all planning topics)
- 2. Tonight: Open Office Hours
- 3. Next: Monthly Public Workshops (focused planning topics)

Stay Involved: visit website to sign up for Planning, and Development Review meeting announcements



PLAN: Charlestown

Kick-off Open House

Date

Thursday, January 30

When

6:30 PM - 8:00 PM

Where

Warren-Prescott School Cafeteria, Playground Entrance of Pearl Street, Charlestown, MA 02129 Please join us for an open house community meeting about the PLAN: Charlestown neighborhood planning initiative. Meet members of the City and the Boston Planning and Development Agency's planning team, share your ideas, and learn about the planning process and how you can get involved.

Light refreshments will be provided.

*In the event of inclement weather, the meeting will be rescheduled to Thursday, February 6.

Social Media

@bostonplans #bostonplans #plancharlestown

Contact:

Ted Schwartzberg Senior Planner 617.918.4230 ted.schwartzberg@boston.gov





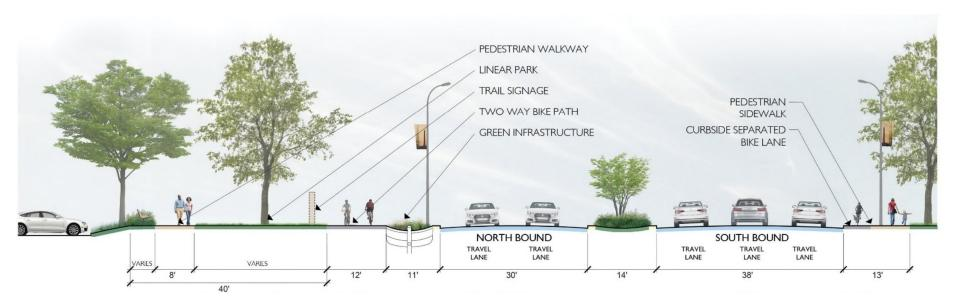
PLAN: Charlestown

January Open House



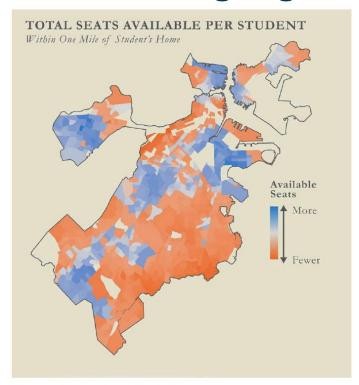


Open House Highlights: Transportation

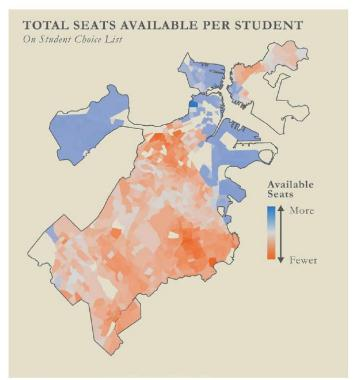




Open House Highlights: Schools



Source: Boston Public Schools



Source: Boston Public Schools





The core of Charlestown is historic in nature: we must preserve this existing fabric.


BPDA staff members attend a meeting hosted by the Charlestown Preservation Society, one of 14 engagement events held in late 2019 in preparation for today's launch of PLAN: Charlestown



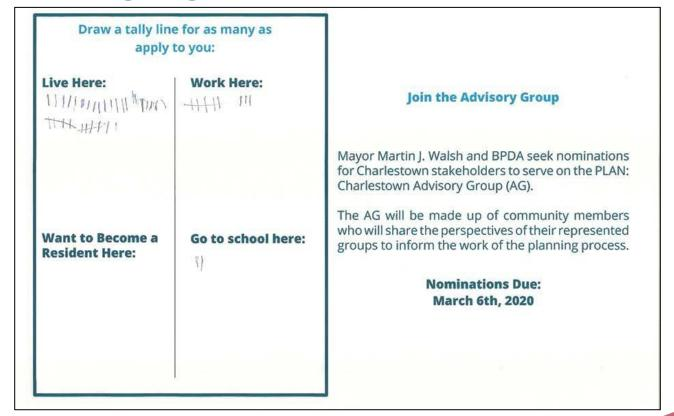




Who else should be invited to participate in this process? What is the best way to reach out to these groups/people? · Residents - Pately, Grecharlistown on ale Knock and ours (exchange isn't online) · ALL AGENCIES, CITY, STATE, FOOGENE THAT HAVE AN INTERESTICIN THE AREA - MONTHLY PRESENTING · CMA Busiess Olmers Chamber mul 1.34









Open House Highlights: History







Main Street, 1900. Source: Boston Public Library

Open House Highlights: History



Site of Gardens for Charlestown, 1960's. Source: City of Boston Archives



Vacant lots adjacent to Tobin Bridge approach, 1960's. Source: City of Boston Archives

Upcoming

Meghan Richard
Preservation Planner & Urban Designer



What's Next



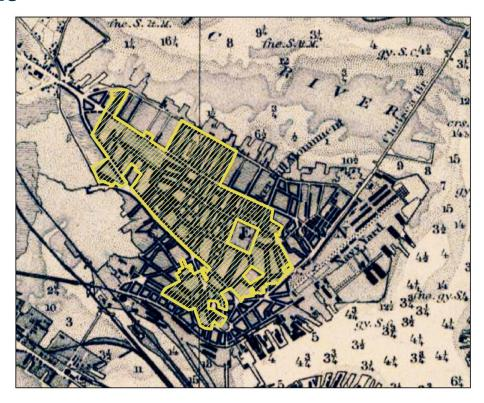
View south from Sullivan Square, 1901. Note historic core to the east (left) and industrial uses to the west (right). Source: City of Boston Archives



View north from Austin Street, 1928. Note prison in foreground, historic core to the east (right) and industrial uses to the west (left).

Source: Boston Public Library

What's Next



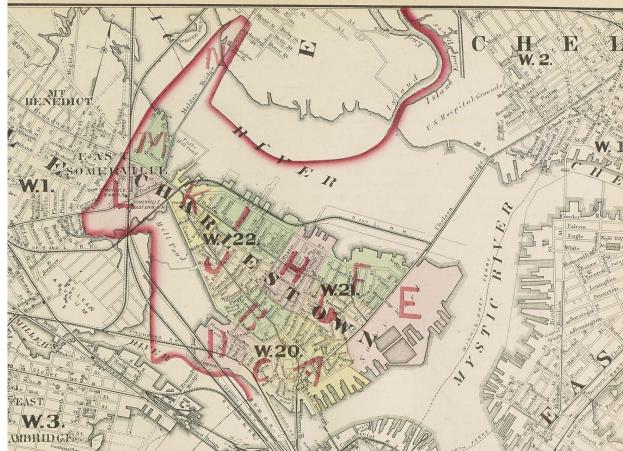


This map depicts the Charlestown Neighborhood Design Overlay District in yellow, over the National Oceanic and Atmospheric Administration's 1878 Boston Harbor Chart

Discussion









Thank you!

For more information about this planning process visit: http://bostonplans.org/PlanCharlestown

02129 Neighborhood Alliance Charlestown Patriot Bridge January 30, 2020

This time we have invited the BPDA (BRA) in to help us create an implementable and enforceable plan for the entirety of Charlestown that will prioritize our unique community needs.

We hope that you will join us in the PLAN: Charlestown process and planning for our collective future.

