

Welcome

Jason Ruggiero, Community Engagement Manager



boston planning & development agency

Meeting Recording

At the request of community members, this event will be recorded and posted on the PLAN: Charlestown project webpage at **http://bostonplans.org/PlanCharlestown** for those who are unable to attend the Zoom event live.

It is possible that participants may be recording the meeting with their phone cameras or other devices. If you do not wish to be recorded during the meeting, please turn off your microphone and camera.

If your camera and microphone are off, you can still participate through the text chat feature at the end of the presentation.



Zoom Tips

Welcome! Here are some tips on using Zoom for first-time users. Your controls are at the bottom of the screen



Use the chat to type a comment or ask a question at any time – Members of the PLAN: Charlestown team will enable the chat at the end.



To raise your hand, click on "Participants" at the bottom of your screen, and then choose the "Raise Hand" option in the participant box



Mute/unmute – Participants will be muted during the presentation – the host will unmute you during discussion if you raise your hand and it is your turn to talk



Turns your video on/off

boston planning & development agency

Zoom Etiquette

- Please remain muted until called on. If you'd like to speak during this time please use the "Raise Hand" function in Zoom.
- The chat function will be enabled during the discussion agenda item. (In keeping with convention from in-person meetings.)
- Please be respectful of each other's time.
- We ask that participants limit their questions so that others may participate in the discussion. If you have more questions, please wait until all others attending have an opportunity to ask questions.
- If we are unable to get to your question at this meeting please put them in the Chat at the end or email **Jason.Ruggiero@boston.gov**

Advisory Group Code of Conduct

- AG members should:
 - Act as ambassadors to the larger community
 - Treat all participants with respect
 - Listen actively; speak thoughtfully
 - Support all voices, so that all viewpoints may be heard
 - Actively participate in all PLAN: Charlestown events and encourage others to join
- The process encourages respectful dialogue among those with differing opinions
- Always be open to seeing the world from someone else's perspective



For all meeting content:

http://www.bostonplans.org/plancharlestown



Agenda

- Welcome
- Engagement Report Back
- Planning Progress
- Next Steps
- Sneak Peek: Imagining the Future Workshop

If you have a follow up item, please reach out to Jason Ruggiero (Jason.Ruggiero@boston.gov) and we will be in touch as soon as possible.



Where We Are / Where We've Been

Spring Public Engagement & Feedback

- Planning Places Workshop Series:
 - May Rutherford Ave and Sullivan Square
 - June Original Peninsula and Lost Village
- Launched map.social Virtual Engagement Tool

Planning Progress

- Updated Subarea map based on Advisory Group feedback
- 7/12 Released a Request for Proposals for Consultant Services
- Contextual analysis to aid selected consultant work



PLAN: Charlestown Virtual Chat with a Planner

Thursday, July 1, 2021 | 6:00 PM - 7:00PM

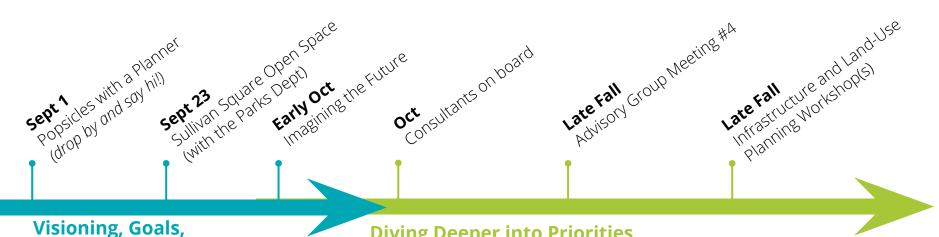
Please join the PLAN: Charlestown team for a Virtual Chat with a Planner on July 1st from 6-7pm, to review Map Social. At this meeting planners will explain how to use Map Social and answer questions related to this new tool.

Register by visiting: bit.ly/PLANCharlestownVCWAPJuly

To learn more about the planning initiative, or to get more information about this event, please email Jason Ruggiero at Jason.Ruggiero@boston.gov



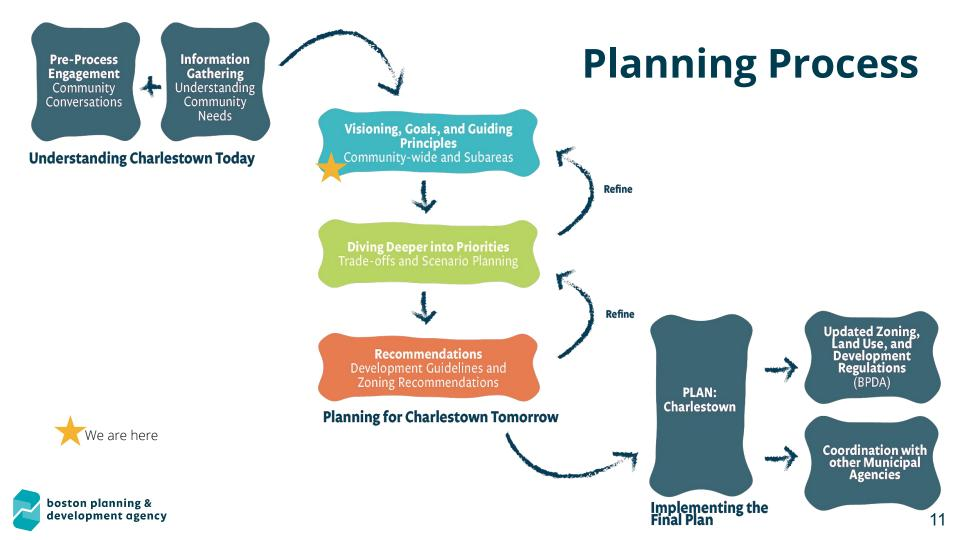
Where We're Going



Guiding Principles

Diving Deeper into Priorities





Engagement Report Back

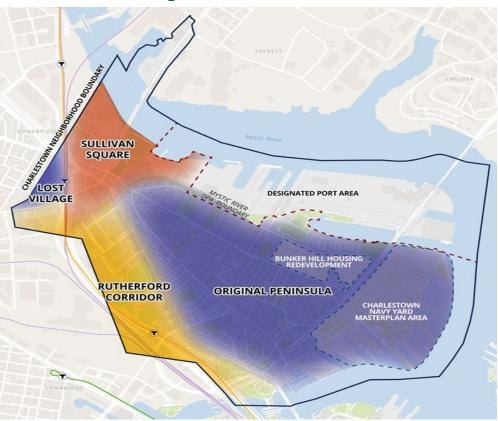
Kelly Sherman, Planner I



ooston planning & development agency

Planning Places Workshops

- Why Plan?
- Mapping Priorities
- Parsing the Built Environment





Planning Places Workshop: Rutherford Ave and Sullivan Square

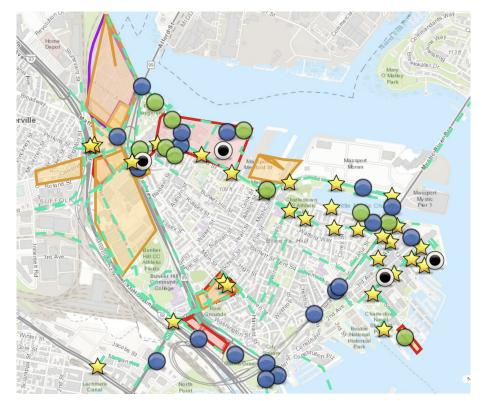


Housing & Business Locations



We Heard from You [on map.social]

- New and improved mobility options and connections are needed throughout Charlestown, especially around Sullivan Square
 - Desire for more green space throughout Charlestown, specifically community gardens, dog parks, and active recreation fields.
 - Desire for mixed-uses along Rutherford Ave and in Sullivan Square to help activate those areas





Planning Places Workshop: Original Peninsula and Lost Village

We heard that the planning tools in Charlestown's residential areas (Original Peninsula and Lost Village) should focus on:

- Preservation
- Contextual infill

Next Steps:

Explore and discuss further potential new preservation tools, such as design guidelines for the Lost Village, in follow up workshops.





Spread the Word!

Map.social is the interactive mapping tool that extends the conversation beyond AG meetings workshops.

Share the tool and your input through September to help inform our *Imagining the Future* workshop!

http://bit.ly/mapcharlestown





Planning Progress

Ted Schwartzberg, Senior Planner II



boston planning & development agency

Updated Draft Sub-areas

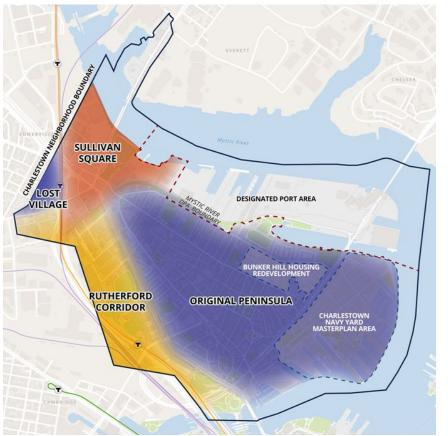
What changed?

- Shifted sub-area boundaries to better represent a continued focus on connections and impacts between sub-areas.
- Added Lost Village as distinct sub-area from Original Peninsula

How will this be used moving forward?

Used by the PLAN: Charlestown consultant team to frame their analyses

- Sub-Area 1: The "Original Peninsula" and "Lost Village"
- Sub-Area 2: Rutherford Avenue Corridor
- Sub-Area 3: Sullivan Square



Consultant Timeline

August 6th: Proposals due

• **Two responses received** that include team members with expertise in preservation, urban design, planning, transportation, sustainability, and real estate market feasibility.

August 17th: Interviews completed

August/September: Scope review and contract negotiations

October: Consultants on board

Request for Proposal PLAN: Charlest Teresa Executiv Brian Miller Member Chair Member Vice Chair



Building on Past Planning

Planning Goal

Guided by Imagine Boston 2030, Boston's first citywide plan in 50 years, and community stakeholders, PLAN: Charlestown seeks to determine how to accommodate new contextually appropriate growth while preserving the character of its older residential districts.

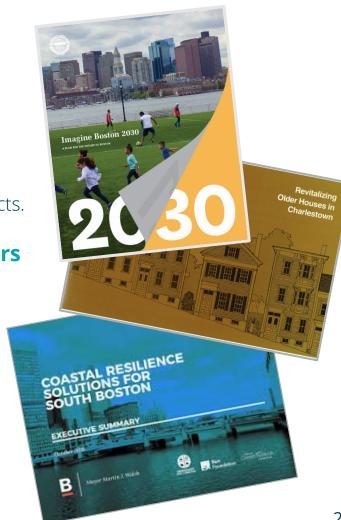
The selected consultant will work with BPDA Planners to build on past planning efforts, such as:

- Imagine Boston 2030 (2017)
- Coastal Resilience Solutions for Charlestown Phase I (2017)
- Sullivan Square Disposition Plan (2013)
- Lower Mystic Regional Working Group report (2019)
- Revitalizing Older Houses in Charlestown (1973)

And continue to coordinate with ongoing plans:

- Coastal Resilience Solutions for Charlestown Phase II
- Boston Urban Forest Plan

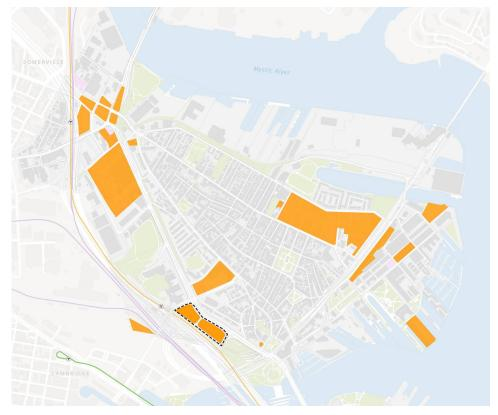




Building on Past Planning

Lower Mystic Working Group

New development planned for in the 2019 Lower Mystic Working Group report: **8.4 million square feet**





PLAN: Charlestown & Development Review

Planning Process Considerations in Scoping Determination Process

- Ongoing public input from the PLAN: Charlestown process
- Preliminary transportation and urban design guidelines from PLAN: Charlestown process
- Imagine Boston 2030 (2017)
- Rutherford Redesign (ongoing, Boston Transportation Department)
- Coastal Resilience Solutions for Charlestown Phase I (2017)
- Coastal Resilience Solutions for Charlestown Phase II (ongoing)
- Boston Urban Forest Plan (ongoing, Boston Parks & Recreation)
- Regional-scale planning organizations and reports, including:
 - Metropolitan Area Planning Council
 - Lower Mystic Regional Working Group
 - o MBTA
 - Adjacent municipalities including Somerville, Everett, Cambridge, and Chelsea



Consultant Scope: Neighborhood-Wide

Equity Impact:

- How can the neighborhood plan address existing inequalities?
- In what areas might planning work result in unintended negative outcomes?

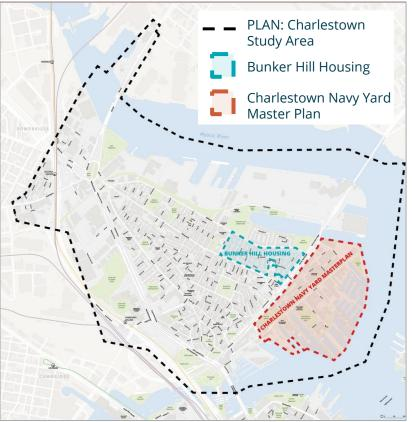
Capacity Analysis Assistance

• How would new development impact transportation capacity?

Recommendations to Improve Mobility:

- In Rutherford/Sullivan areas.
- Between the Original Peninsula, Lost Village and Rutherford/Sullivan-adjacent areas.
- Between Charlestown, as a whole, and the surrounding City and region.





Consultant Scope: Sub-area Specific

Original Peninsula

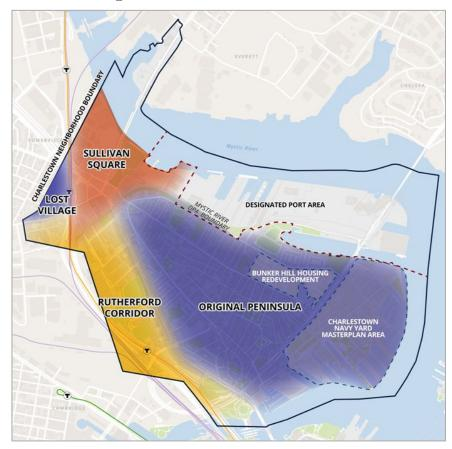
- Enhance and reinforce preservation standards; update *Revitalizing Older Houses in Charlestown* (1973) design regulations Recommend updates to zoning
- Ο

Lost Village

- 0
- Review preservation guidelines Recommend connectivity improvements Ο

Rutherford and Sullivan Areas

- Review urban design scenarios, that include Ο new street connections, public open space,
- mobility improvements Analyze impacts and benefits the scenarios with members of the public 0
- Create urban design guidelines
 Help determine the appropriate amount of public goods tied to new development





Next Steps

Jason Ruggiero, Community Engagement Manager Anna Callahan, Planner II



Come say hello!

Date: Wednesday, September 1, 2021

Time: 3:00 - 5:00 PM

Location:

Charlestown High School Track and Field Athletic Field at the corner of Medford St. and Polk St.



PLAN: Charlestown

Popsicle with a Planner

Wednesday, September 1, 2021 3:00 PM - 5:00 PM

Charlestown High School Track and Field Medford St. at the corner of Polk St.

Stop by Charlestown High School Track and Field on Medford St. at the corner of Polk St. for some delicious popsicles and chat with the PLAN: Charlestown team to learn more about the planning process. Children welcome!

If you have questions about this event, or want to learn more about the PLAN: Charlestown process, please email Jay Ruggiero at jason.ruggiero@boston.gov

bit.ly/PLANCharlestown | @bostonplans #PlanCharlestown

Save the Date for Future Workshops

Next Advisory Group Meeting: Late Fall

Next Workshops: September 23rd: Sullivan Square Open Space (in collaboration with the Parks Dept)

October - Imagining the Future

- What is our vision for the future of Charlestown?
- What goals help us achieve that vision?
- Should some goals be prioritized over others?

Late Fall - Infrastructure and Land Use Planning



Q&A and Discussion

Advisory Group Members



boston planning & development agency

Sneak Preview: Imagining the Future

Anna Callahan, Planner II



oston planning & evelopment agency Remember: PLAN: Charlestown will look over a 15-20 year horizon.

We have to know where we want to go before we discuss the best way to get there.

Image: www.needpix.com/photo/1665423/wallpaper-spacedesktop-universe-dark-star-cosmos-spaceship-sky

What is a Vision?

An *aspirational view* of what residents hope the community will be like in the future, at its very best. *A meaningful plan must include what future it is aiming for.* The vision statement becomes the driving force behind the plan.

Think: In 2040, Charlestown is....



In 2040, Charlestown is....

Type your answer in the Chat



What are Goals?

Goals are *measurable conditions to aim for* that help the community achieve its vision over time. Some goals may be higher priorities than others.

Examples:

- Design active public spaces for all ages.
- Guide neighborhood growth that is predictable and contextual.
- Advance climate preparedness and promote a healthy environment.
- Expand access to a variety of affordable housing options that are able to meet households needs as they change over time.



Strategies

Strategies are *actionable ways* that the City and neighborhood will work to achieve one or more of the goals. They involve funding, regulations, programs, and use of other resources, such as staff and time.

Examples:

- Updating Design Guidelines
- Zoning and Policy Changes





Join at slido.com #477601

(i) Start presenting to display the joining instructions on this slide.





I am most concerned about ______ for my family and I over the next 20 years.

(i) Start presenting to display the poll results on this slide.

slido



As a Charlestown resident, I am most concerned about _____ in my community over the next 20 years.

(i) Start presenting to display the poll results on this slide.

slido



As a City of Boston resident, I am most concerned about _____ in the region over the next 20 years.

(i) Start presenting to display the poll results on this slide.





boston planning & development agency

Example Workshop Discussion: *Transportation Capacity*

Existing Streets

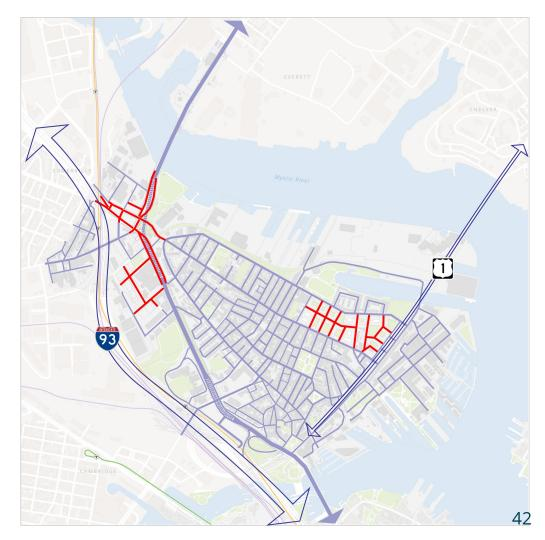




Example Workshop Discussion: *Transportation Capacity*

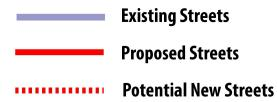
Existing Streets

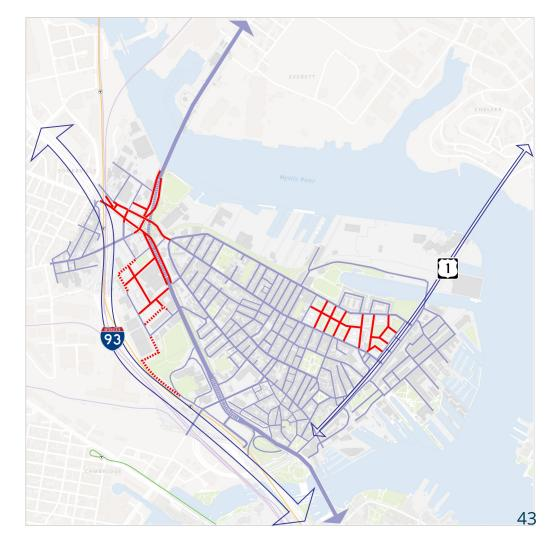
Proposed Streets





Example Workshop Discussion: *Transportation Capacity*







Advisory Group Members

Ex-officio Members

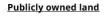
Representative Dan Ryan Senator Sal DiDomenico Councilor Lydia Edwards Councilor Annissa Essaibi George Councilor Julia Mejia Councilor Michelle Wu



Melissa Brennan Brian Callahan Mary Chippa Amber Christofferson Sarah Coughlin Elaine Donovan James Donovan Karie Everett Shannon Fitzgerald Anda French Tina Goodnow Julie Hall Intiya Isaza-Figueroa

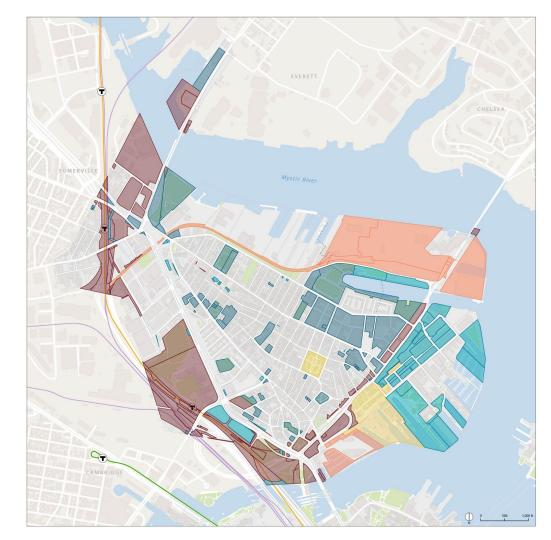
Nancy Johnsen Chris Kuschel Joanne Massaro Mary McCarthy Ryan McCarthy Lisa McGoff-Collins **Zaire Richardson** Niko Skiadas Phil Smith Paul Sullivan Karson Tager Stephanie Ward Amanda Zettel

Charlestown





Parcels undergoing/planned for development

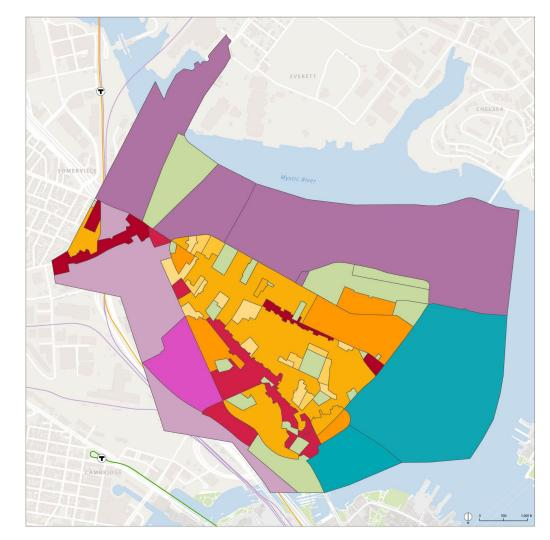




Charlestown







PLAN: Charlestown Team

Planning



Ted Schwartzberg Senior Planner II



Anna Callahan Planner II

Engagement




Jason Ruggiero Community Engagement Manager

Urban Design



Meghan Richard Preservation Planner and Urban Designer II



Kelly Sherman *Planner I*



Chris Breen Urban Renewal Manager