CHARLESVIEW REDEVELOPMENT 29 JUNE 09

Charlesview, Inc.



The Community Builders, Inc.

cbt





PNF Review Comments

Response







PNF Review Comments

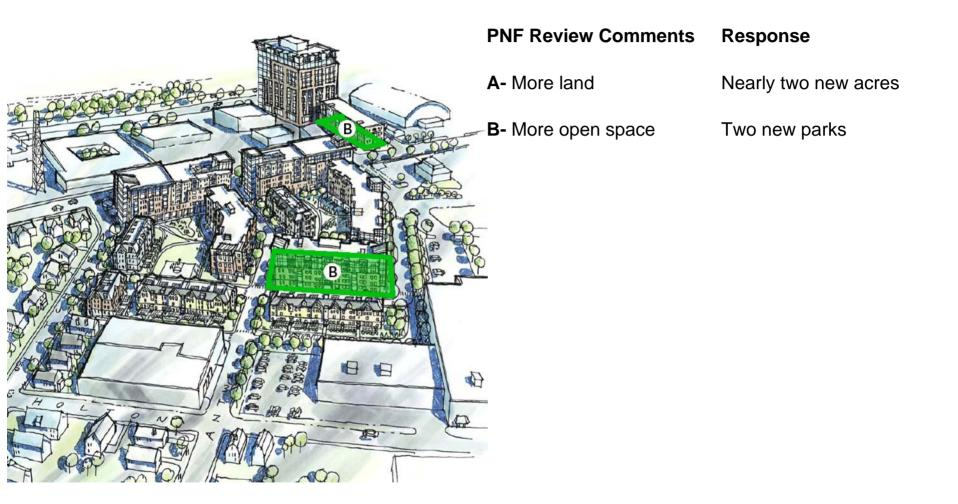
Response

A- More land

Nearly two new acres

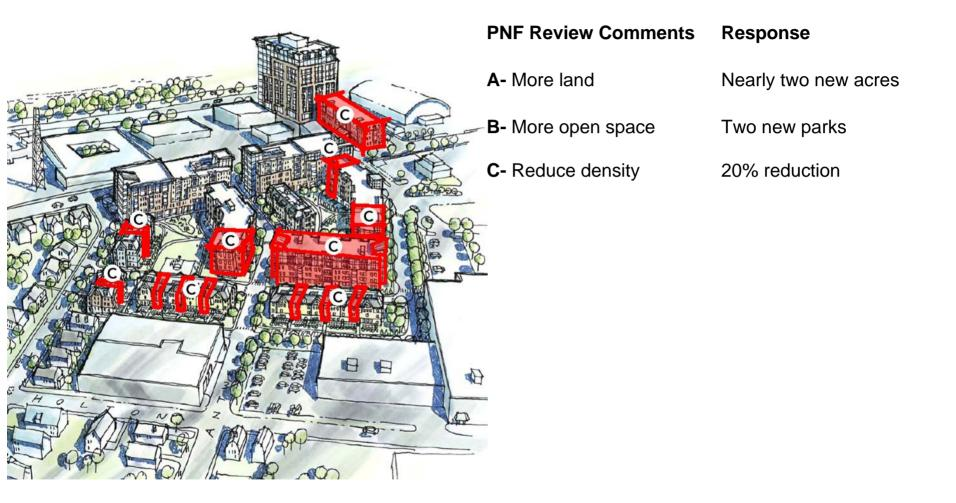




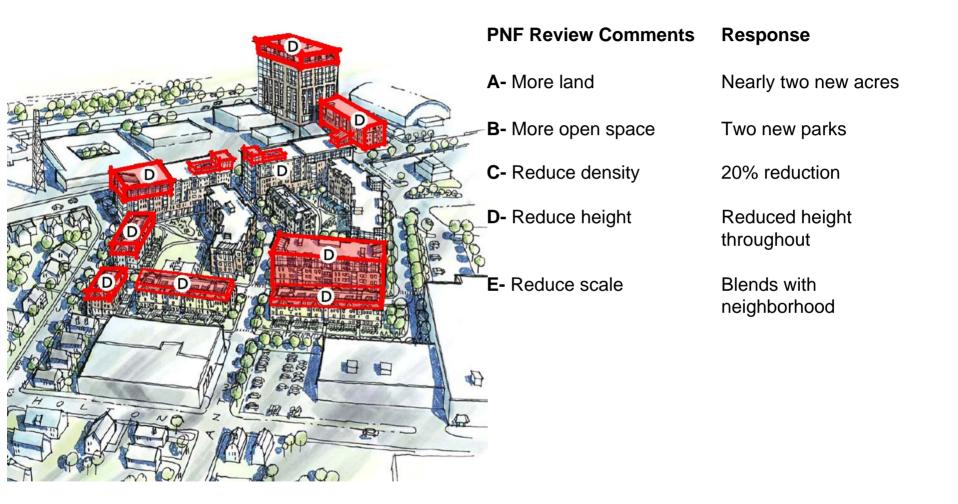




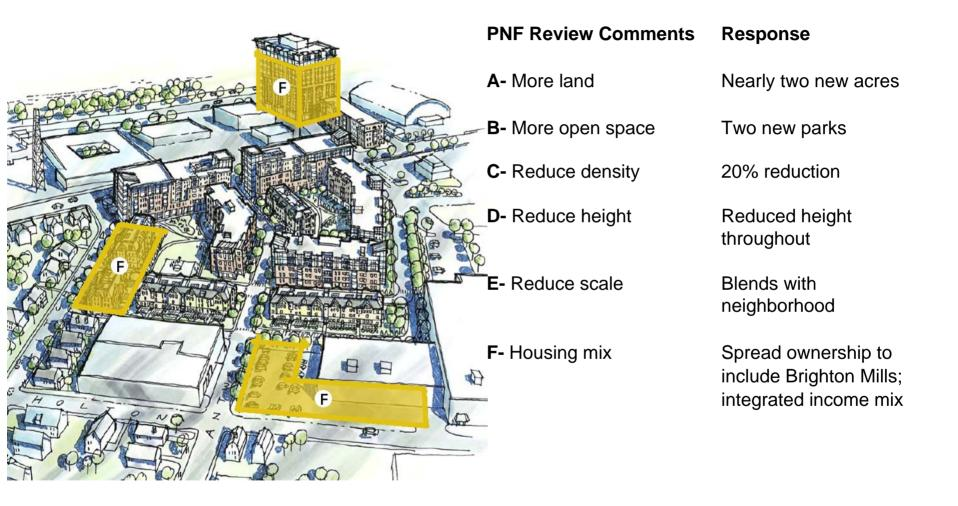
















CONTEXT NABCWP HOLTON STREET CORRIDOR







CONTEXT NABCWP HOLTON STREET CORRIDOR







CHARLESVIEW SITE Aerial view



Plan view





ADDITIONAL LAND FOR CHARLESVIEW Aerial view



Plan view



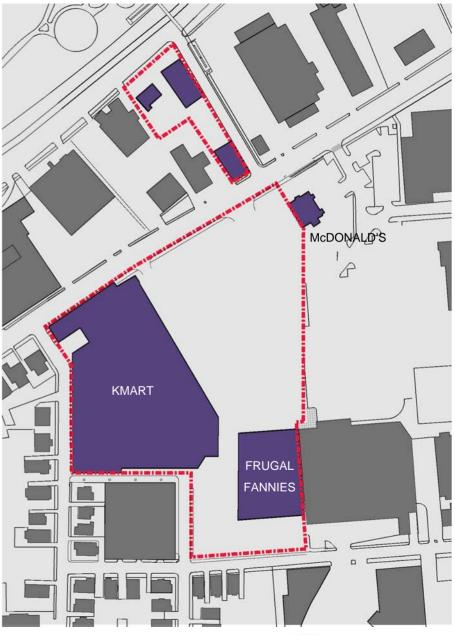




SITE PREPARATION EXISTING BUILDINGS TO BE DEMOLISHED



Plan view

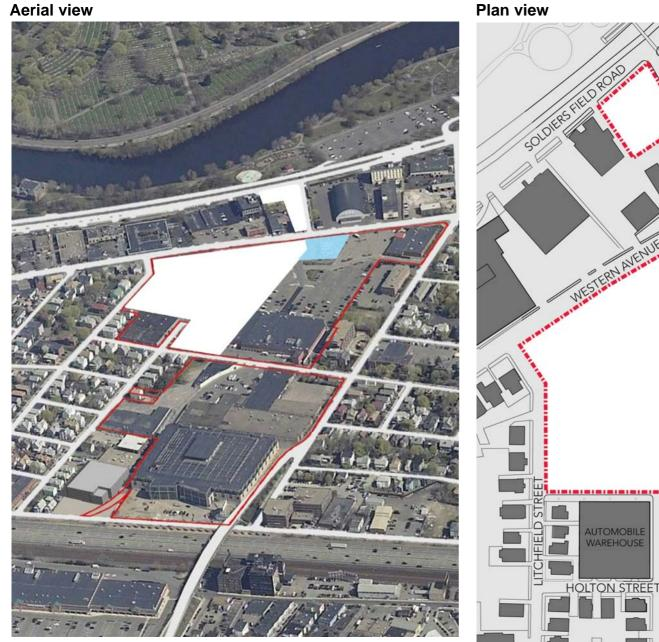


Charlesview, Inc.



The Community Builders, Inc.

SITE BOUNDARIES Aerial view



Charlesview, Inc.





SKATING RINK

N AVENUE

McDONALD'S RELOCATION AREA

SHAW'S

D

PETCO

HOLTON STREET CORRIDOR BRA NABCWP



CWP Planning Priorities

A- Street Grid

Telford Street extensionHolton Street corridorNeighborhood Streets

B- Land Use

C- Public Open Space

D- Height

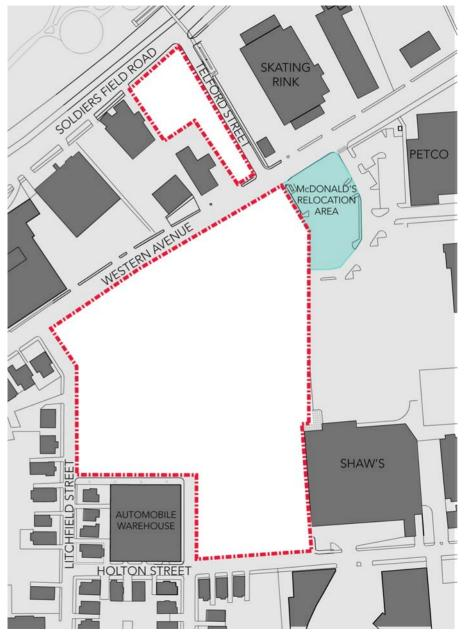
E- Massing



HOLTON STREET CORRIDOR BRA NABCWP



Plan view



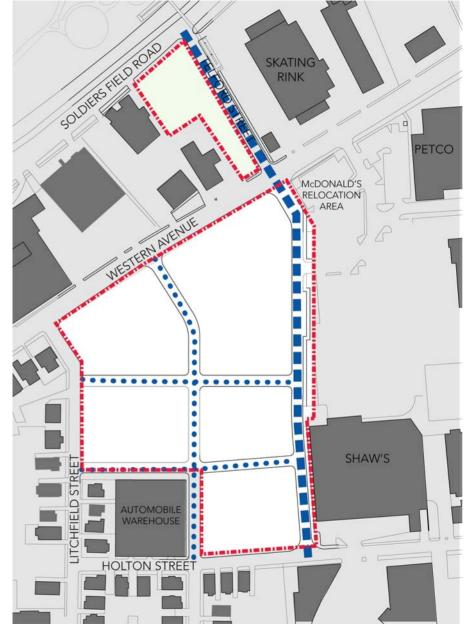




STREET DEVELOPMENT BRA NABCWP



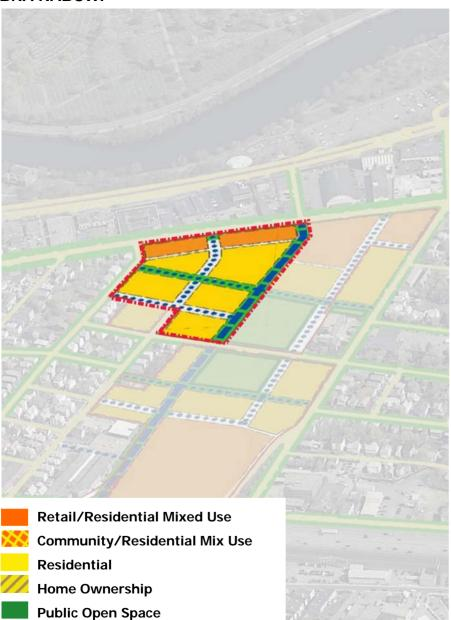
CHARLESVIEW ESTABLISHES NEW STREET GRID

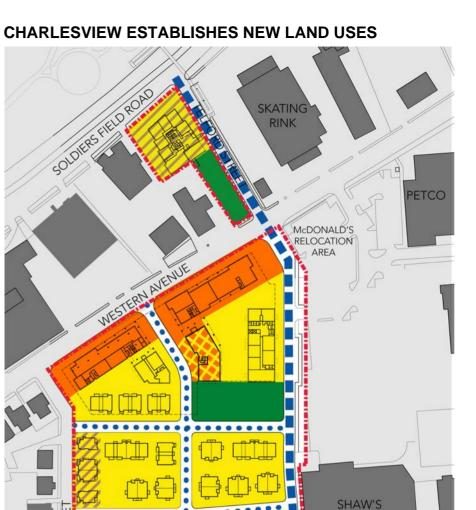






LAND USE BRA NABCWP





Charlesview, Inc.



STREE

0

CHFIEL

AUTOMOBILE WAREHOUSE

HOLTON STREET

.



The Community Builders, Inc.

OPEN SPACE and PUBLIC REALM BRA NABCWP



Community Center

Charlesview, Inc.

CHARLESVIEW CREATES NEW PUBLIC SPACE



cbt



BUILDING HEIGHT BRA NABCWP



HEIGHT EXAMPLES



2.5 - 3 Stories



Low rise 3 - 4 Stories



4 - 6 Stories









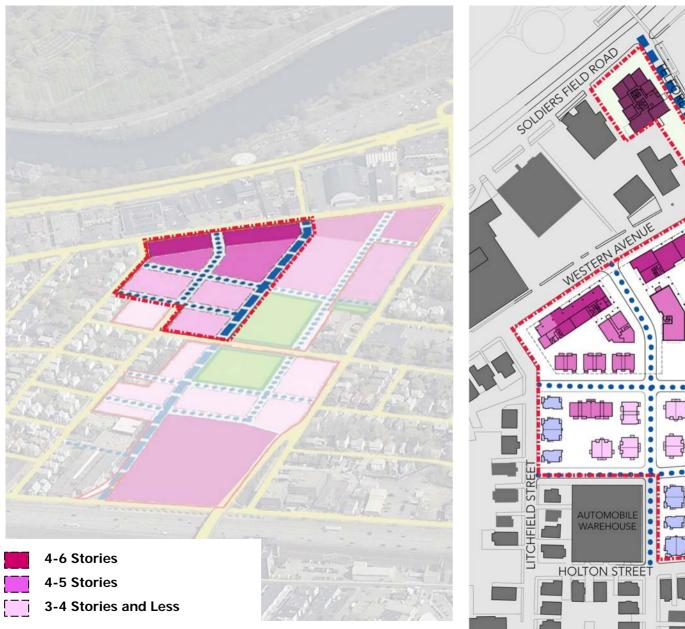
Charlesview, Inc.

[___

3-4 Stories and Less



BUILDING HEIGHT BRA NABCWP



Charlesview, Inc.



CHARLESVIEW HEIGHT PROGRESSION





BUILDING HEIGHT BRA NABCWP



HEIGHT EXAMPLES



2.5 - 3 Stories



Low rise 3 - 4 Stories



4 - 6 Stories









Charlesview, Inc.

[___

3-4 Stories and Less



DENSITIES

	PNF	CURRENT PLAN	DIFFERENCE
CHARLESVIEW DEVELOPMENT	400 units 6.9 acres 58.0 du/acre	360 units 8.6 acres 41.9 du/acre	10% fewer units 24% more area 27% less dense
TELFORD STREET	118 units 0.72 acres 164 du/acre	74 units 0.72 acres 103 du/acre	37% fewer units same site area 37% less dense
BRIGHTON MILLS Parcel	282 units 6.2 acres 45.5 du/acre	286 units 7.9 acres 36.2 du/acre	2% more units 27% more area 20% less dense
BRIGHTON MILLS Blocks D and E (Western Ave. to New 3	St.)	208 units 4.2 acres 49.1 du/acre	within BRA range of 37-64 du/acre
BRIGHTON MILLS Blocks A,B and C (New St. to Holton St.)		78 units 3.7 acres 21.1 du/acre	within BRA range of 18-36 du/acre



SITE PLAN COMPARISON PNF: LARGE BUILDINGS and LIMITED SITE



NOW: SMALLER BUILDINGS and MORE LAND





SITE PLAN COMPARISON PNF: LARGE BUILDINGS and LIMITED SITE



NOW: SMALLER BUILDINGS and MORE LAND





SITE PLAN COMPARISON PNF MASSING

PROPOSED MASSING DIAGRAM



Charlesview, Inc.



The Community Builders, Inc.

CHARLESVIEW RESIDENCES BY THE NUMBERS

Housing

- 260 rental units (mix of low, moderate, market)
- 100 homeownership units (mix of moderate and market flats and duplexes)

Parking

• 532 new spaces (410 in two underground garages; the rest on new streets)

New Land

- Nearly 2 acres added to site
- Includes new parkland

New Retail/Community Space

- more than 10,000 square feet retail
- 9,800-square-foot community center

Income

• Aligns with \$47,725 Median Household Income



NEW CHARLESVIEW



View looking west from Telford Street extension



