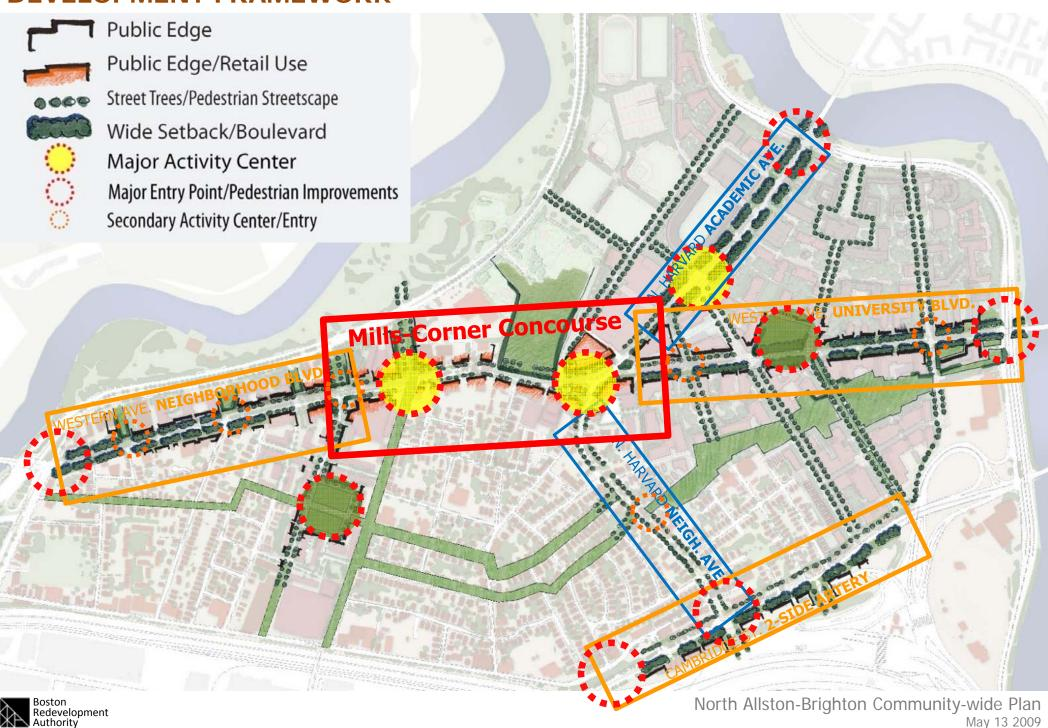


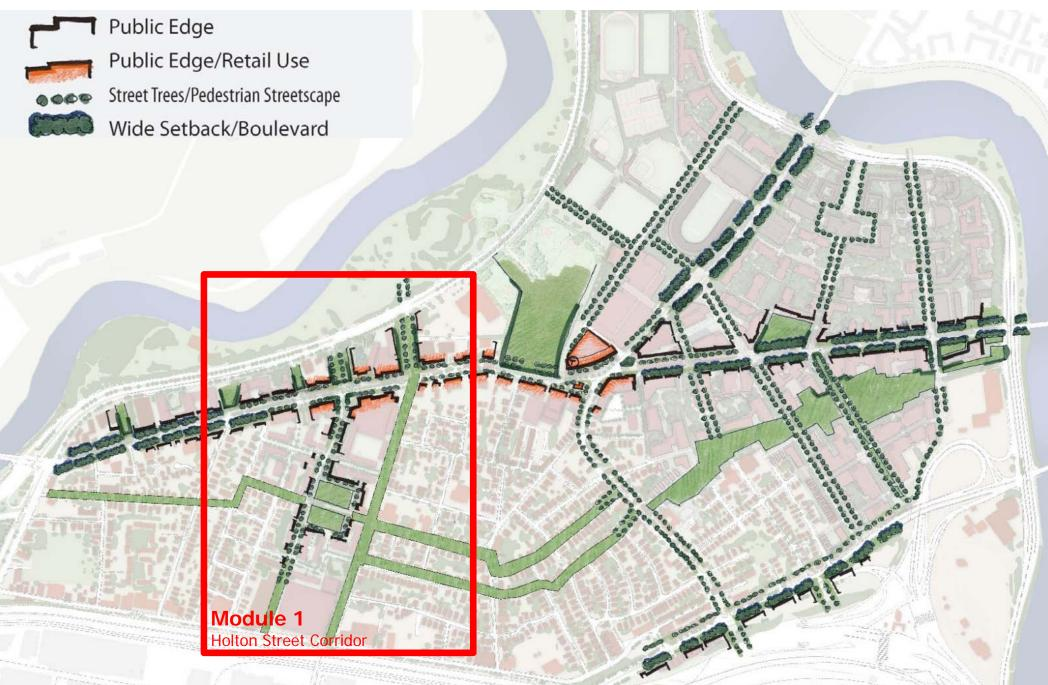
Review of First Meeting

DEVELOPMENT FRAMEWORK

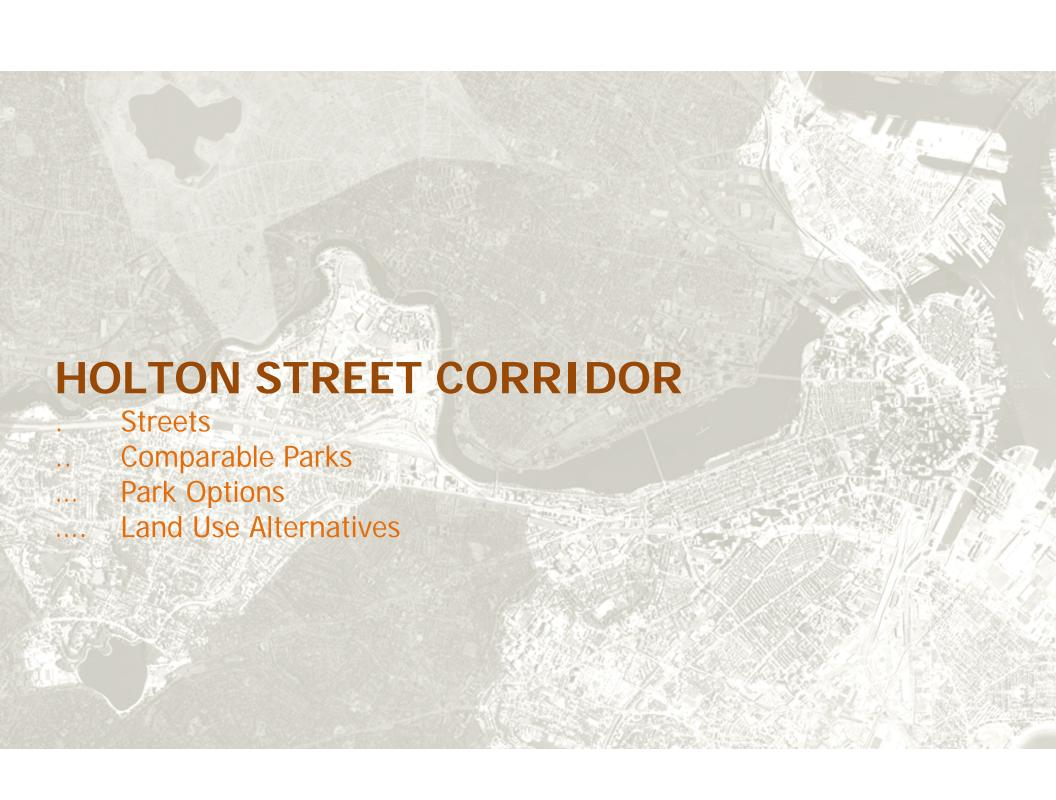


Review of First Meeting

DEVELOPMENT FRAMEWORK










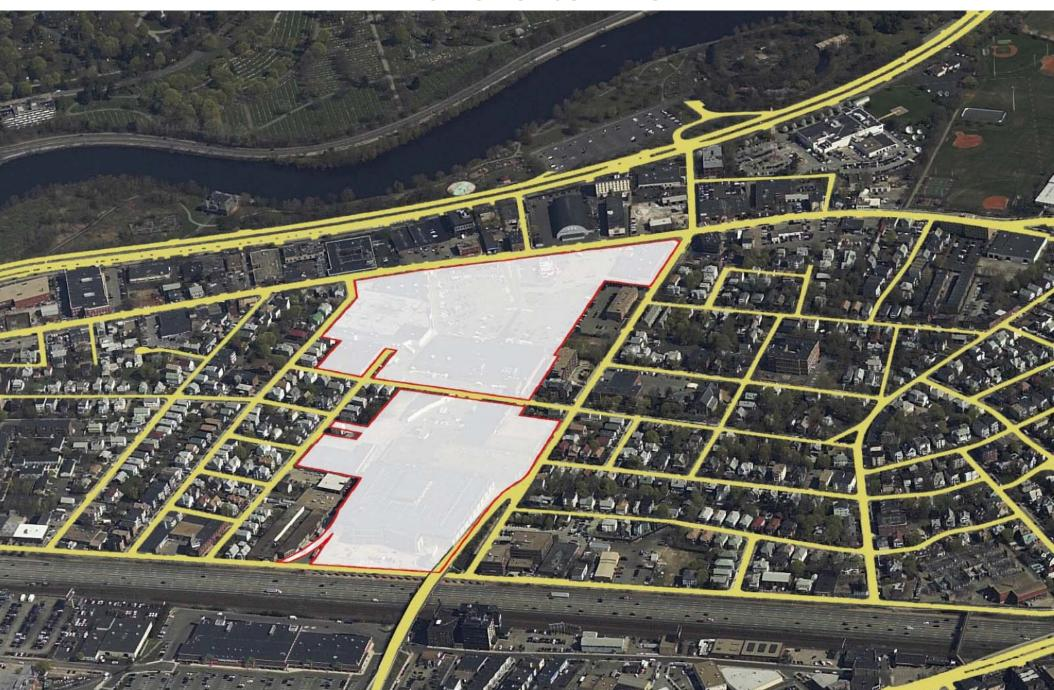
Street Layouts

EXISTNG CONTEXT





HARVARD-OWNED PROPERTY in HOLTON ST CORRIDOR





MAIN N-S CONNECTIONS – NEW TELFORD ST, EVERETT ST and LITCHFIELD ST





MAIN E-W CONNECTIONS - WESTERN AVE





MAIN E-W CONNECTIONS - LINCOLN ST





MAIN E-W CONNECTIONS – HOLTON ST, ALDIE ST and WAVERLEY ST





NEW SECONDARY N-S CONNECTIONS





NEW SECONDARY E-W CONNECTIONS





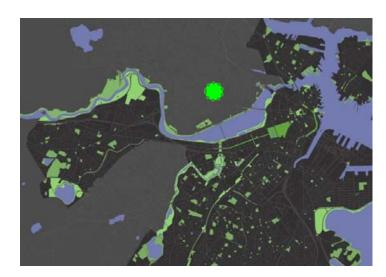
NEW SECONDARY E-W CONNECTIONS







QUIET URBAN PARK – UNIVERSITY PARK, CAMBRIDGE



Area: **1.5 ac**

Dimensions: 152' x 440'

Program: Passive (privately owned/publicly accessible)

Context: Office/Housing Complex

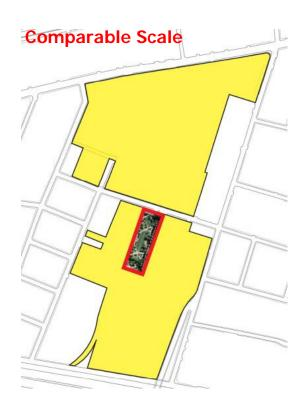


QUIET URBAN PARK – UNIVERSITY PARK, CAMBRIDGE





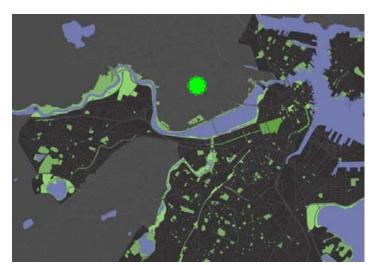








AGGREGATED ACTIVE FIELD – **SENNOTT PARK, CAMBRIDGE**



Area: **2.5 ac**

Dimensions: 240' x 456'

Program: Basketball, Tot Lot, Open Multi-purpose Field

Context: Mixed-use Neighborhood

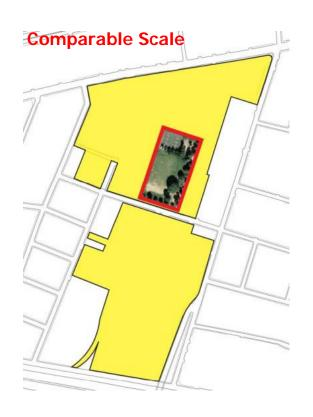


AGGREGATED ACTIVE FIELD – **SENNOTT PARK, CAMBRIDGE**





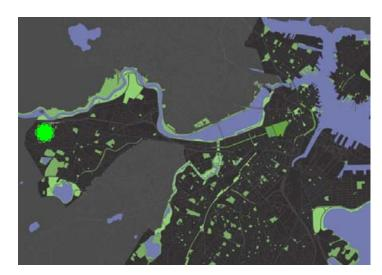








SEPERATED PASSIVE+ACTIVE - OAK SQUARE PLAYGROUND, BRIGHTON



Area: **2.4 ac**

Dimensions: 125' (to 284') x 284'

Program: Basketball, Little League Baseball, Tot Lot

Context: Neighborhood Center

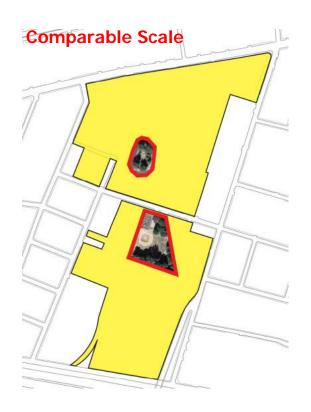


SEPERATED PASSIVE+ACTIVE – OAK SQUARE PLAYGROUND, BRIGHTON



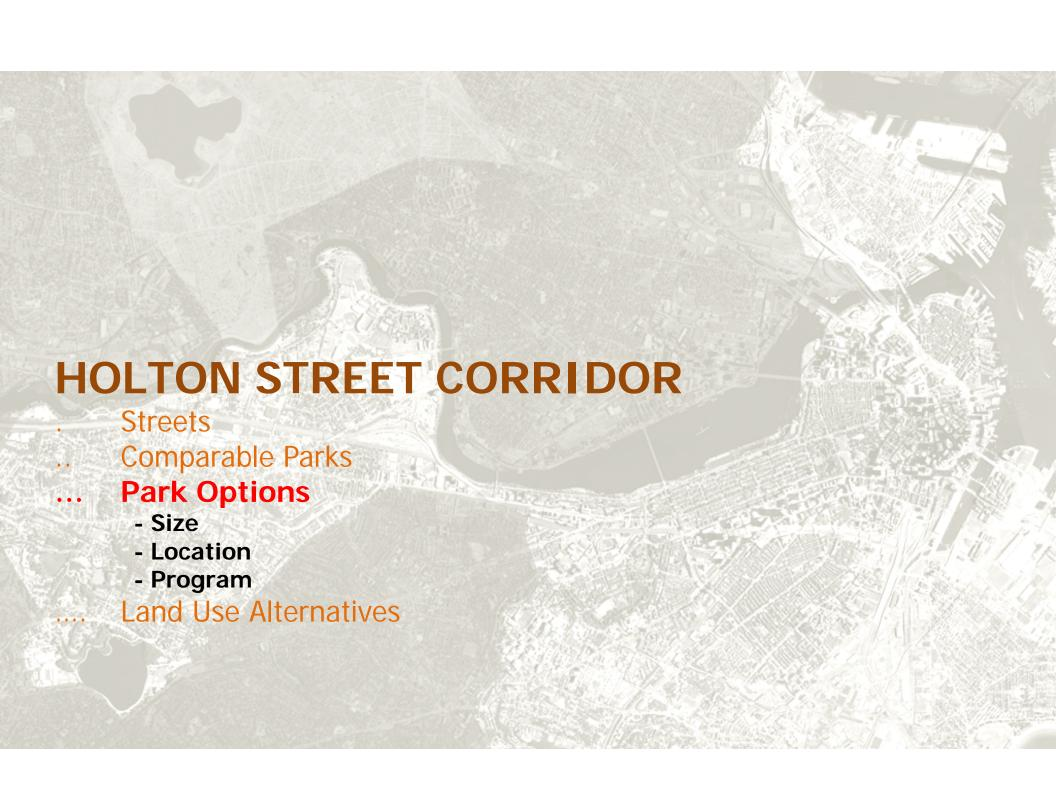












QUIET URBAN PARK – Phase 1





QUIET URBAN PARK





AGGREGATED ACTIVE FIELD



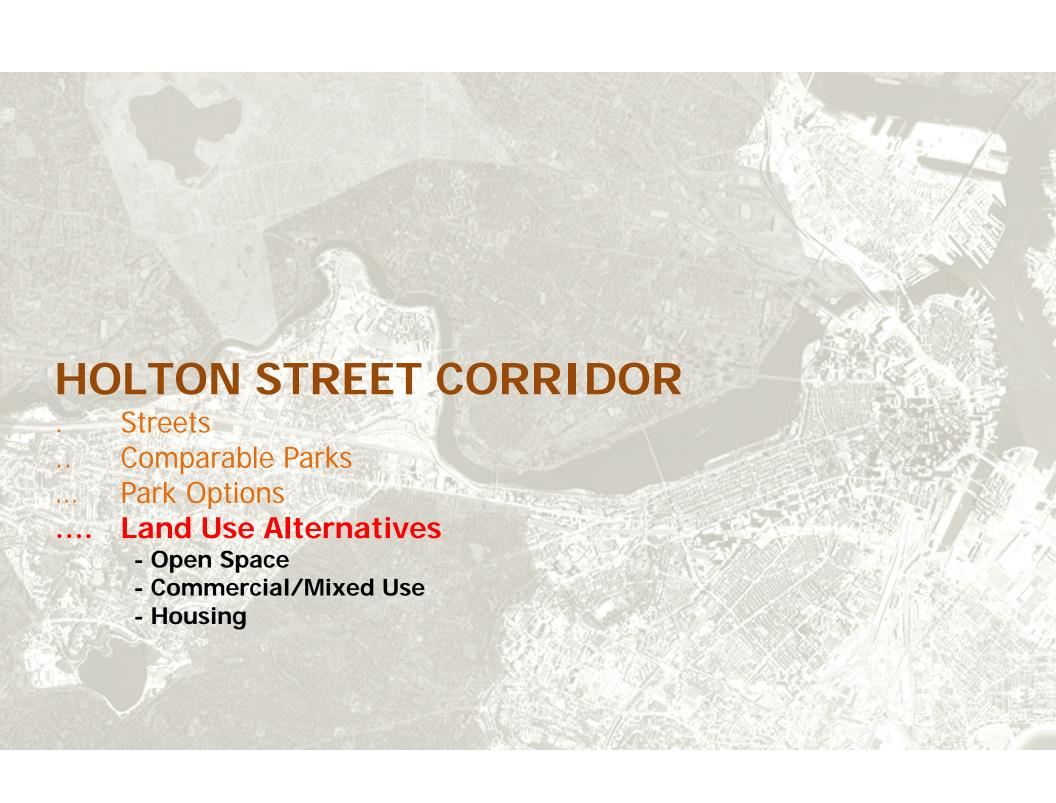


North Allston-Brighton Community-wide Plan May 13 2009

SEPERATED PASSIVE+ACTIVE OPEN SPACE







Alternative 1

QUIET URBAN PARK





COMMERCIAL/MIXED USE





Alternative 1

HOUSING



Alternative 2

AGGREGATED ACTIVE FIELD





COMMERCIAL/MIXED USE





Alternative 2

HOUSING



SEPERATED PASSIVE+ACTIVE OPEN SPACE





COMMERCIAL/MIXED USE





Alternative 3

HOUSING



