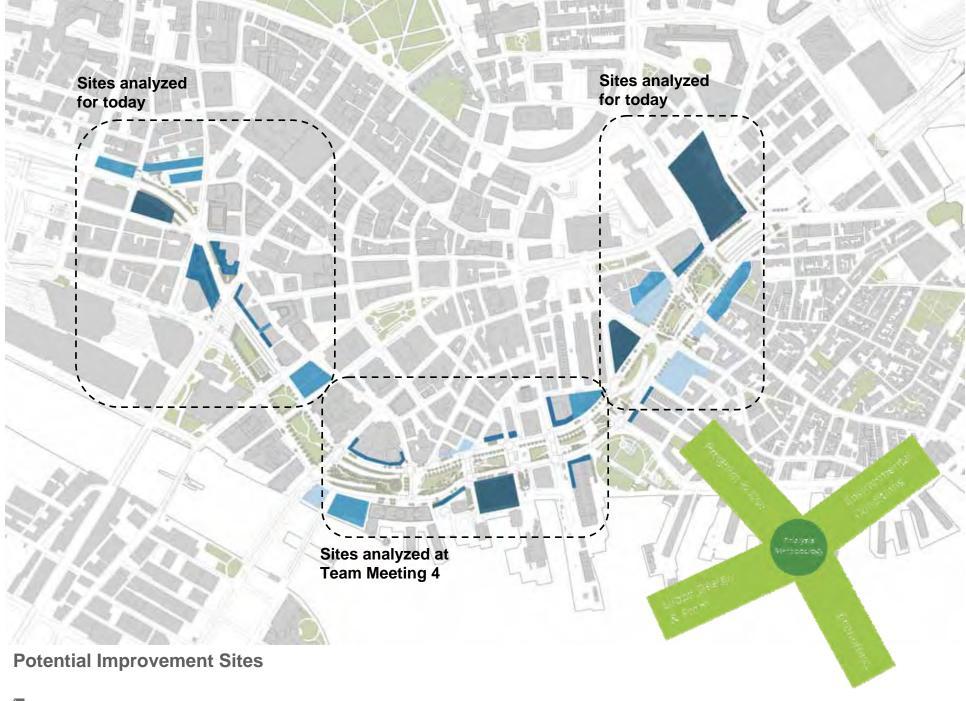
Public Meeting 5 Greenway District Planning Study



Greenway District Planning Study


Public Meeting 5

- 01 Vision and Methodology
- **02 Development Scenarios**
- 03 Overall Impacts: Environmental Conditions
- 04 Overall Impacts: Program & Use
- **05 Next Steps**

Greenway District Planning Study

Public Meeting 5

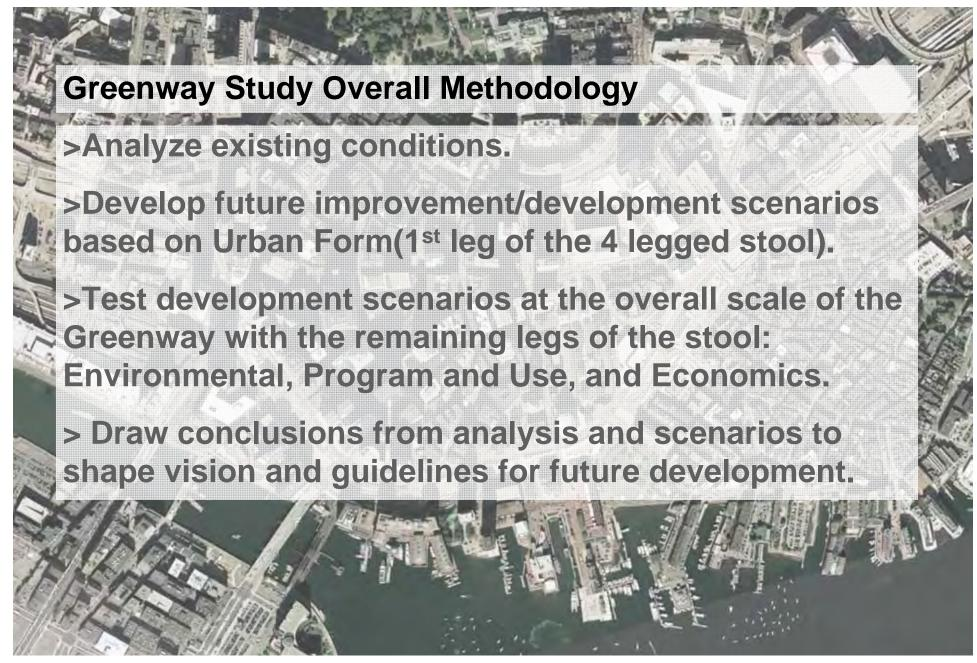
- 01 Vision and Methodology
- **02 Development Scenarios**
- 03 Overall Impacts: Environmental Conditions
- 04 Overall Impacts: Program & Use
- **05 Next Steps**



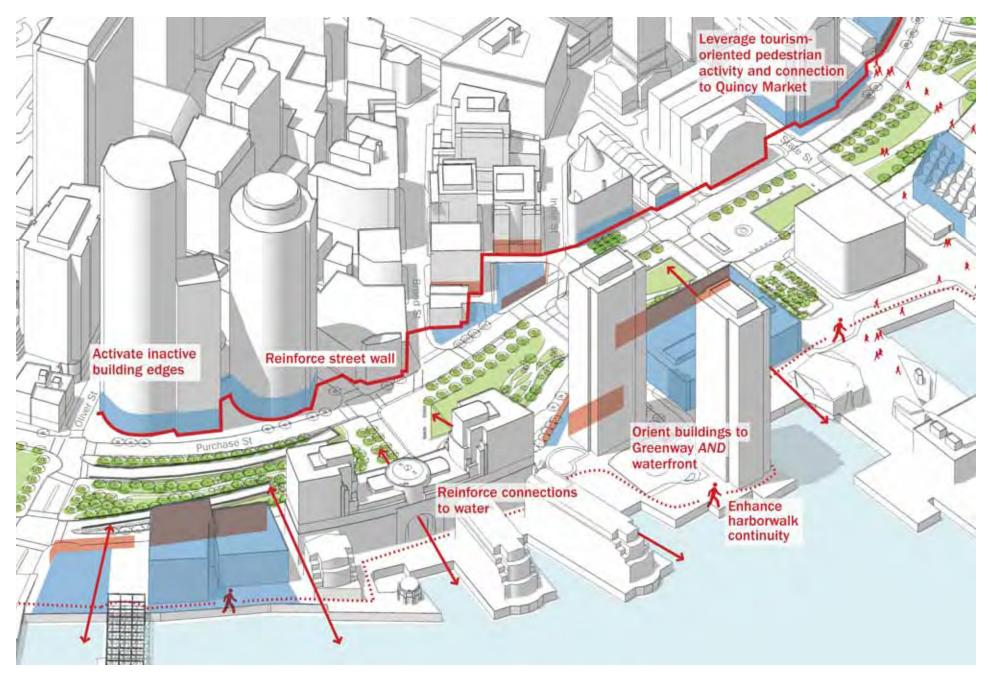
Rose Kennedy Greenway Environs



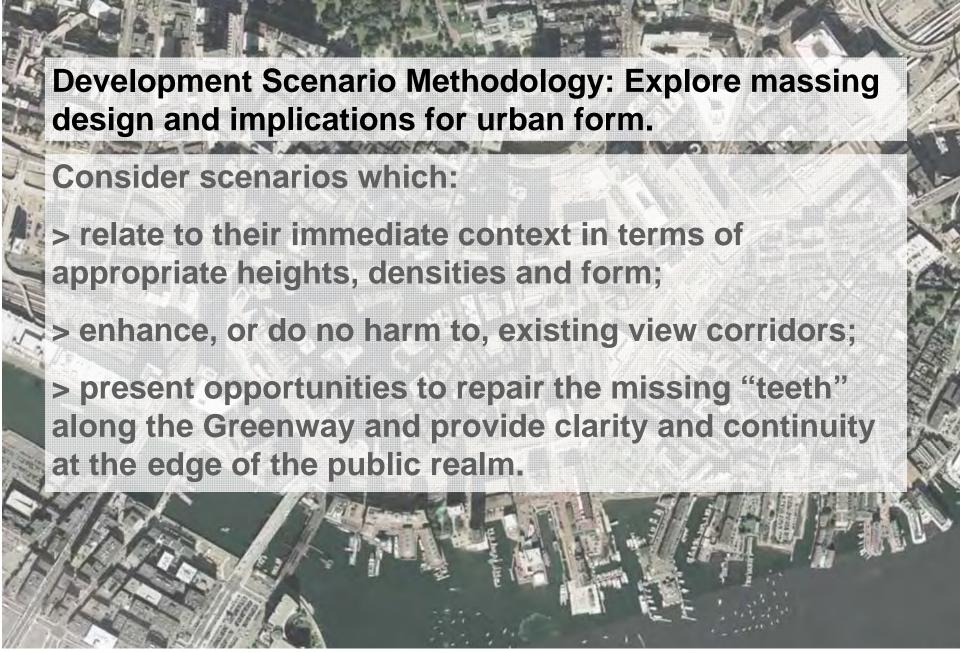
Rose Kennedy Greenway



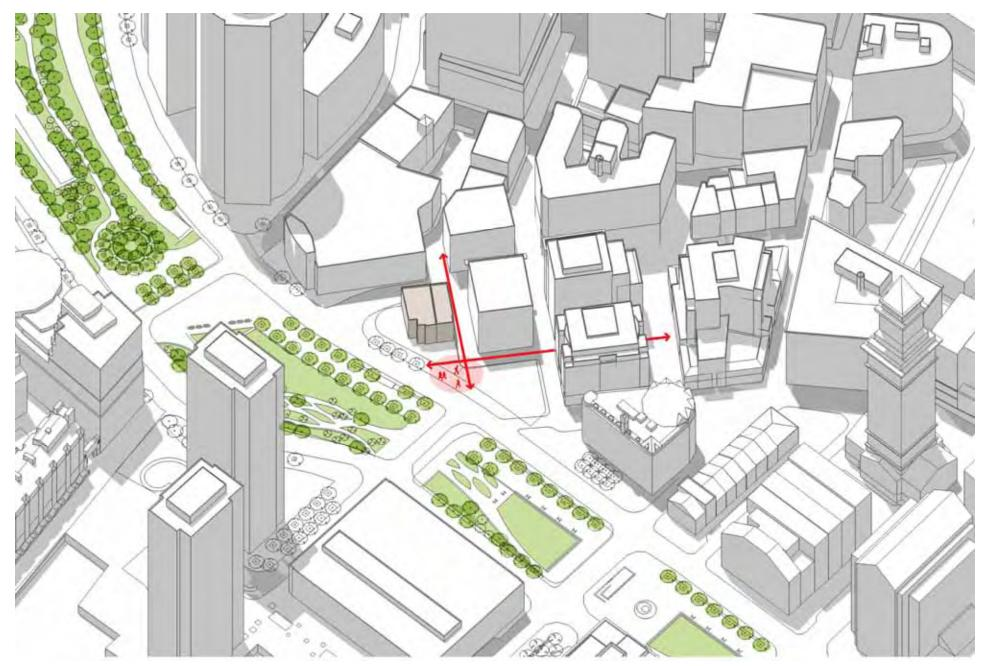
Methodology



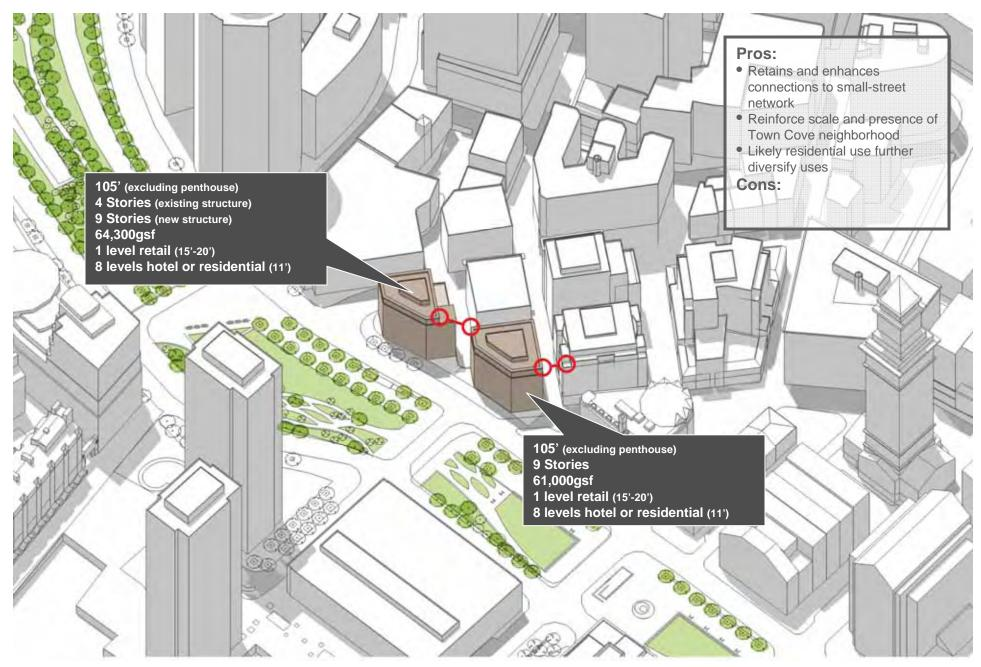
Opportunities Wharf District & Town Cove



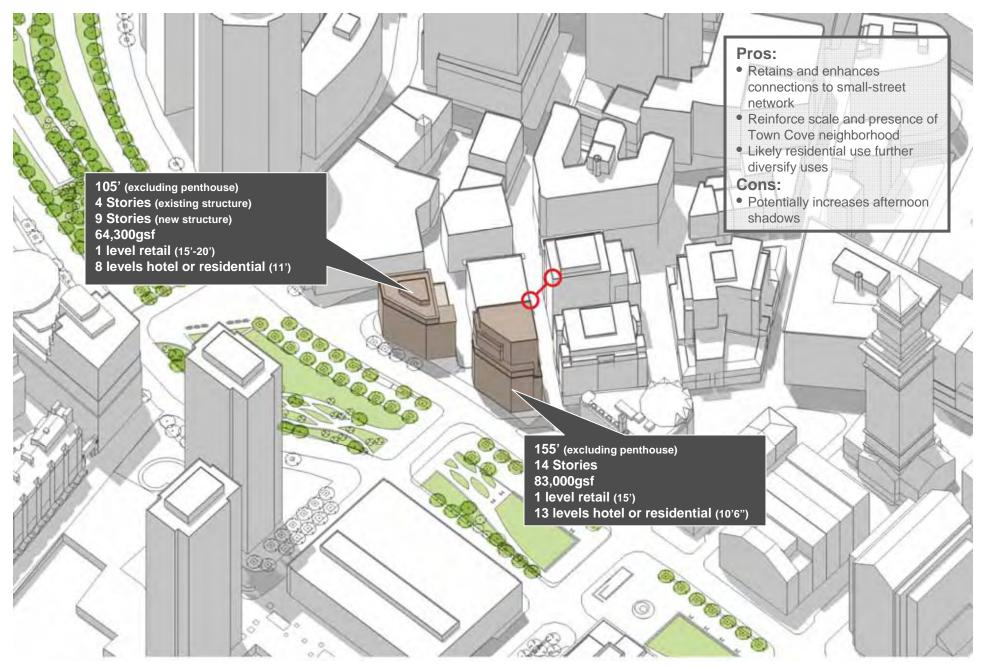
Methodology



Wharf Street Sites Axes and Public Realm



Wharf Street Sites Scenario 1



Wharf Street Sites Scenario 2

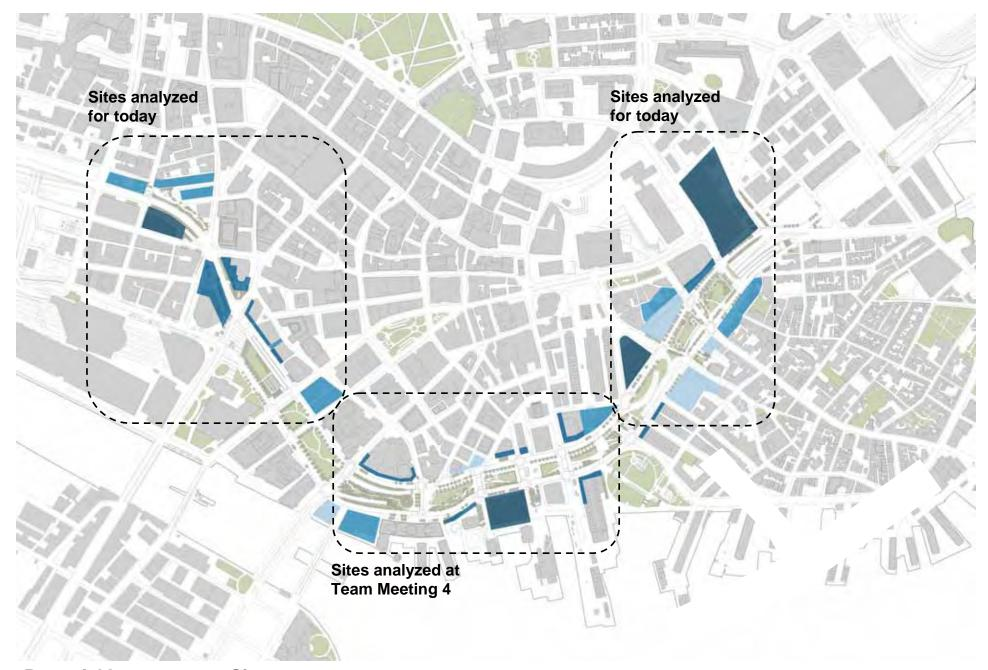
Greenway District Planning Study

Public Meeting 5

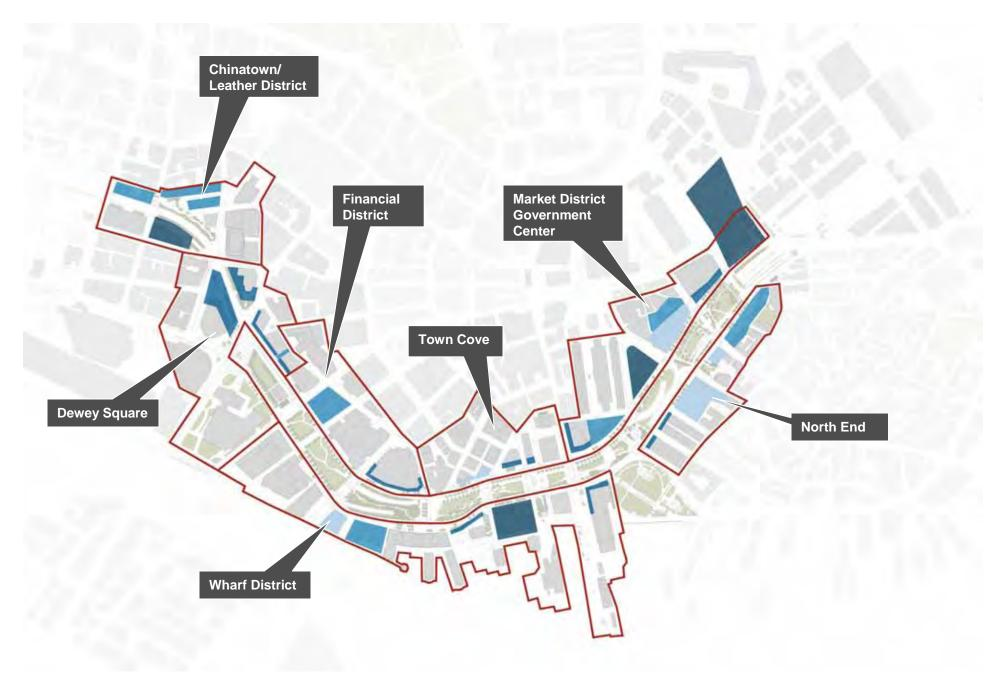
- 01 Vision and Methodology
- **02 Development Scenarios**
- 03 Overall Impacts: Environmental Conditions
- 04 Overall Impacts: Program & Use
- **05 Next Steps**



Revised Study Area Districts Greenway District Study Area



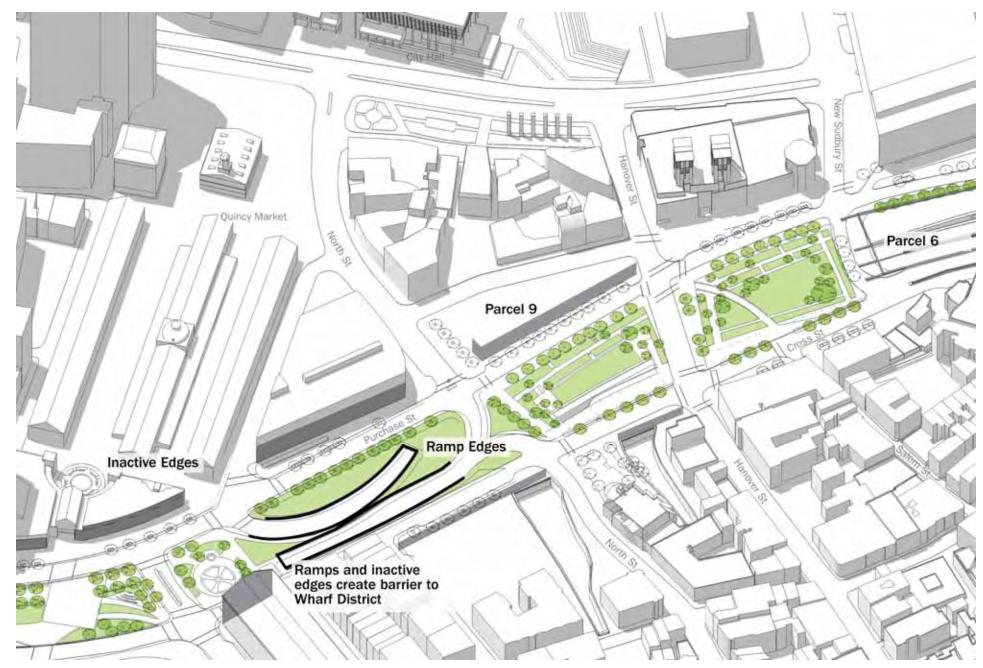
Potential Improvement Sites



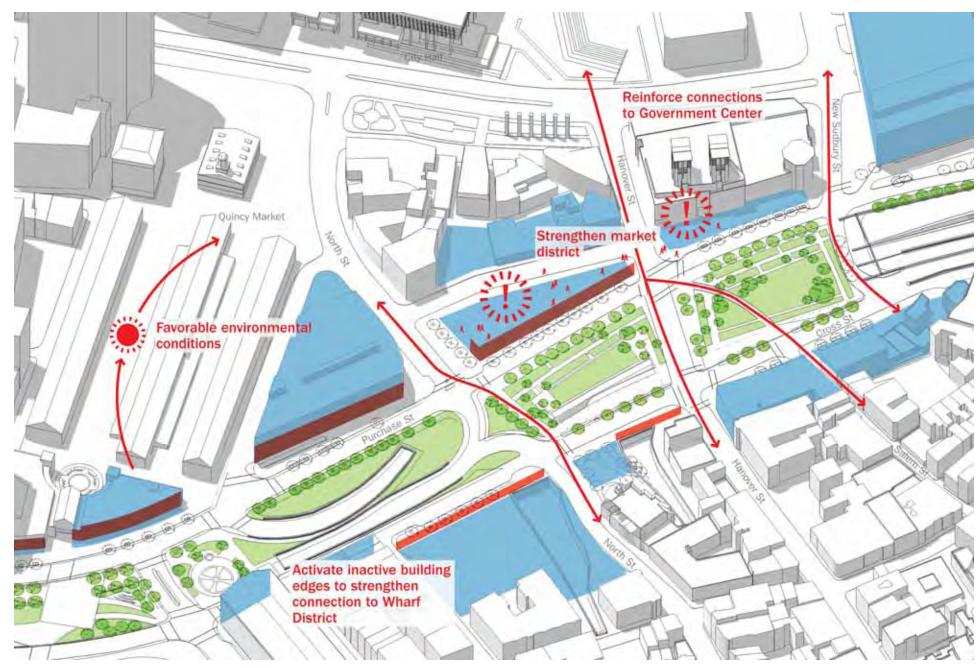
Revised Study Area Districts Greenway District Study Area



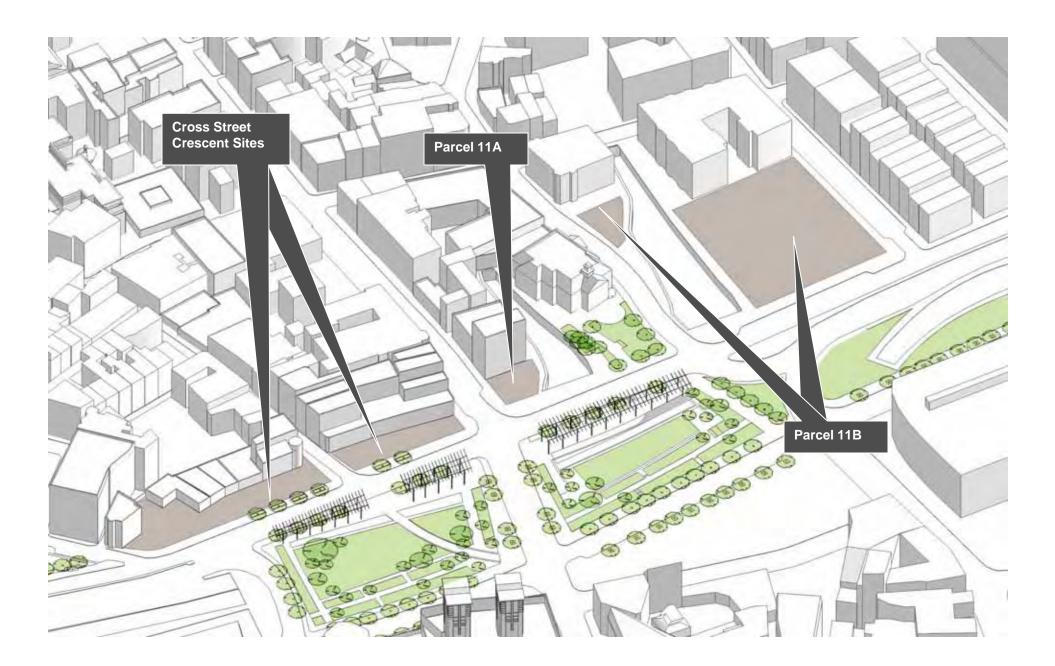
Revised Study Area Districts Greenway District Study Area



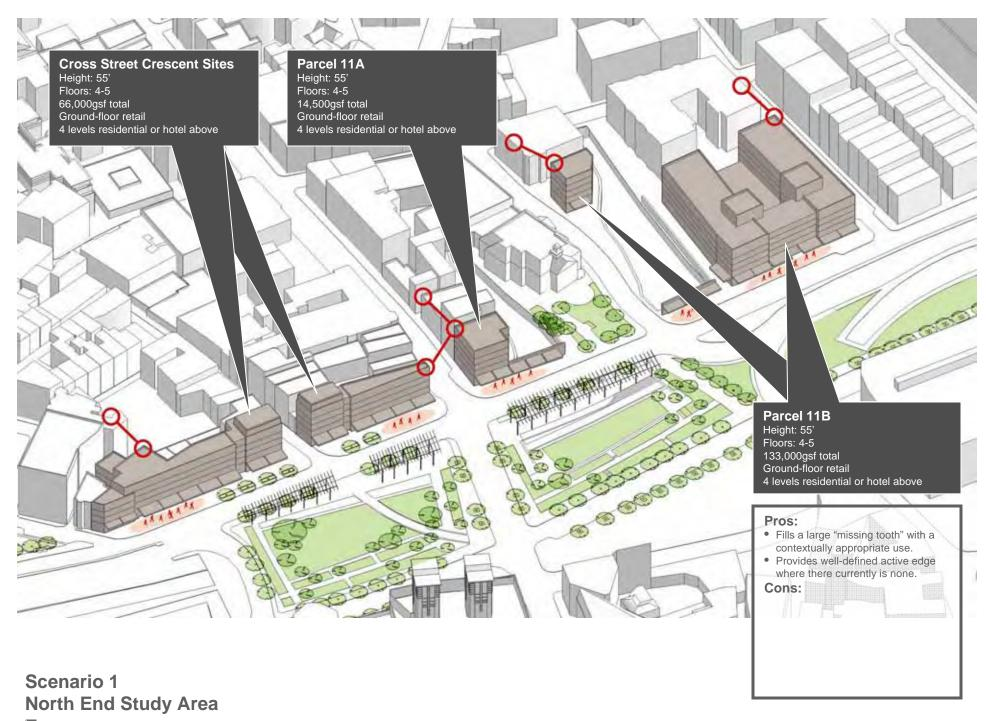
Challenges North End & Markets Districts

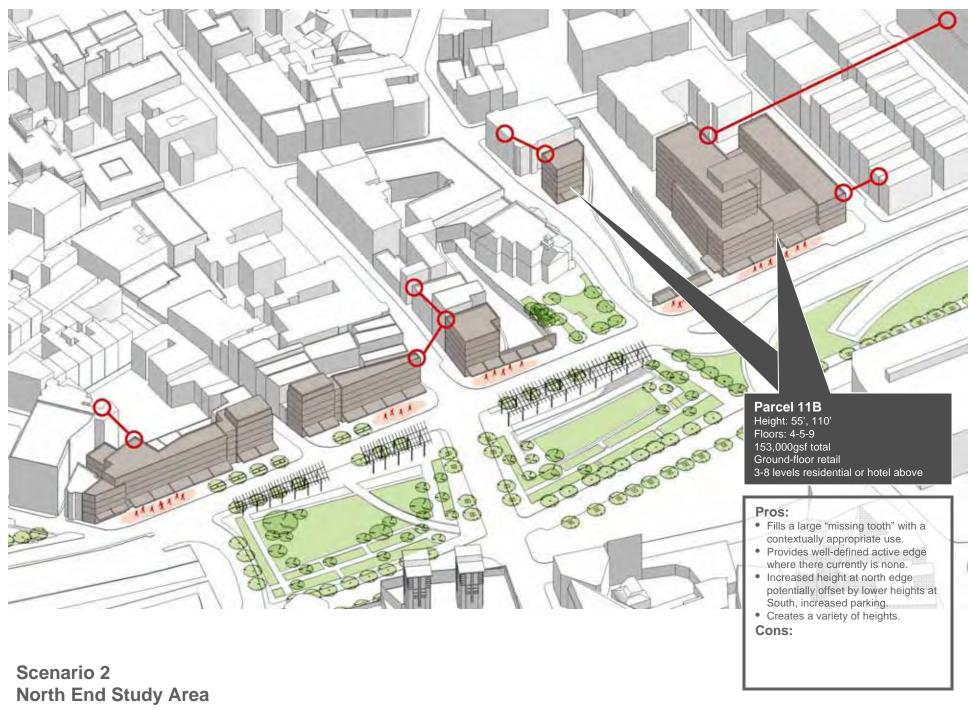


Opportunities North End & Markets Districts



Existing Conditions North End Study Area








Existing Conditions View down Hanover Street



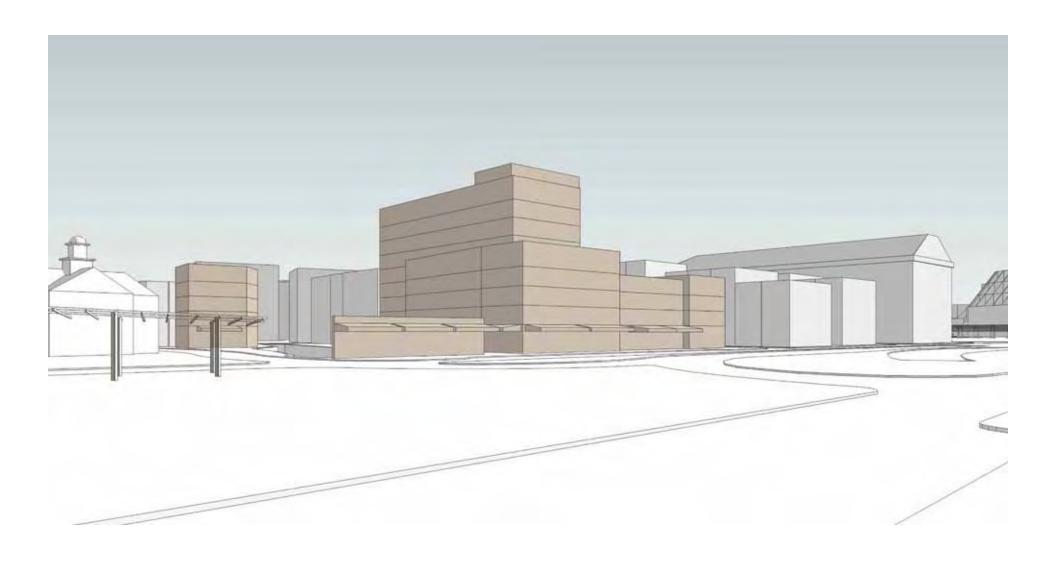
Scenario 1 View down Hanover Street



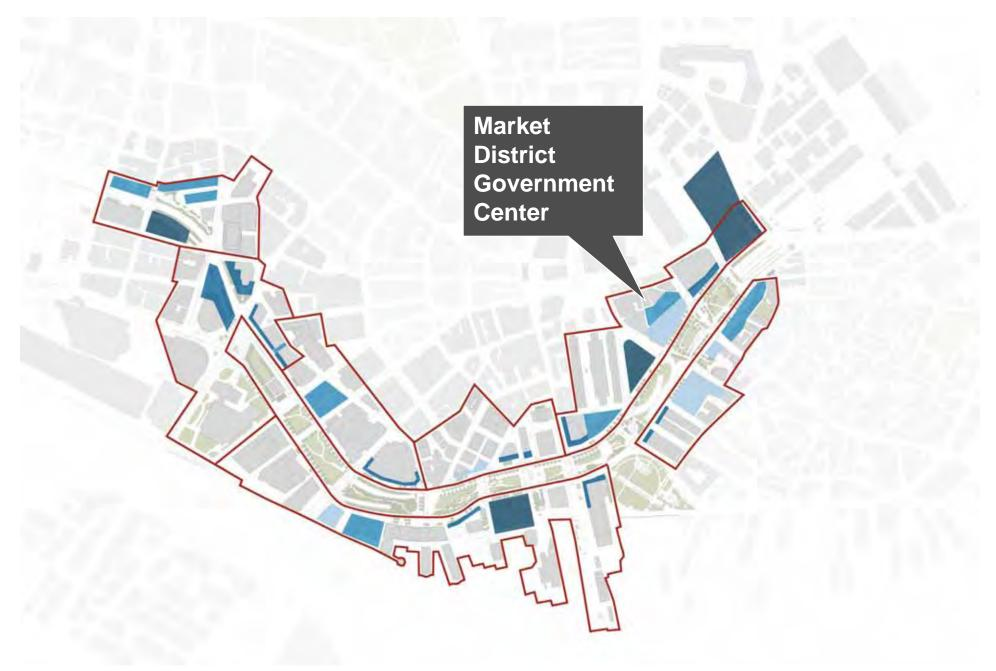
Existing Conditions View from North End Parks looking South




Scenario 1 View from North End Parks looking South



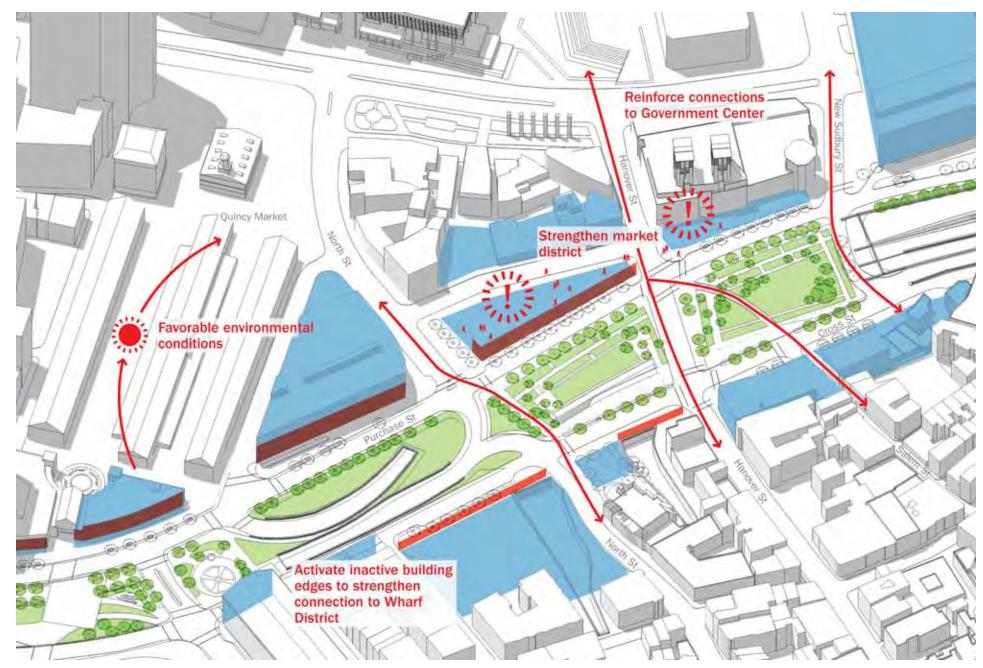
Scenario 2 View from North End Parks looking South



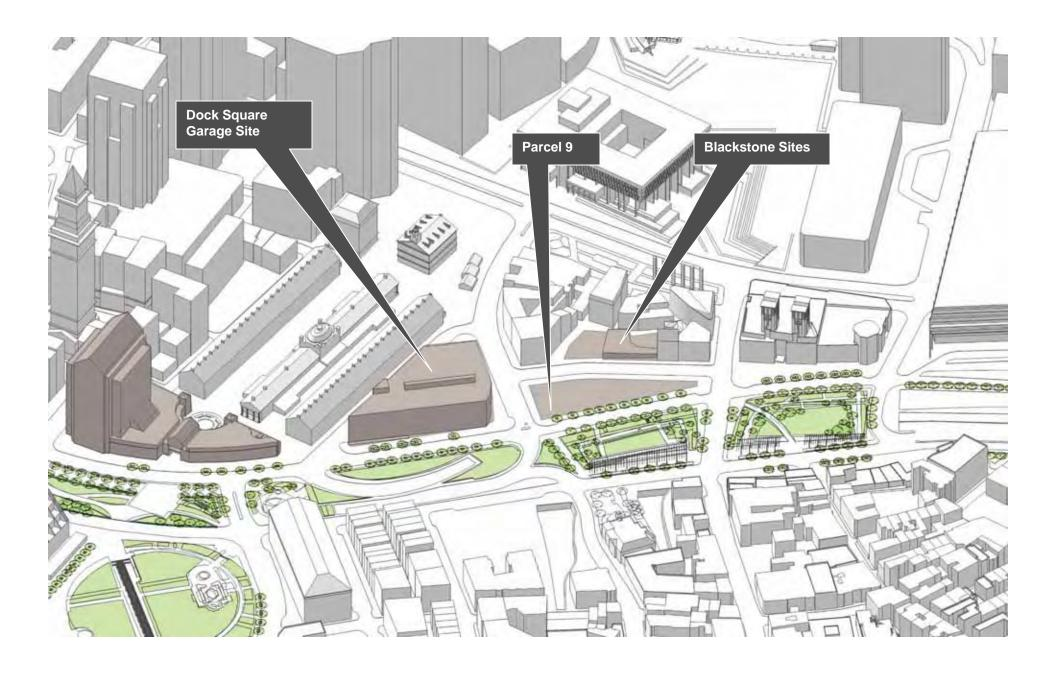
Revised Study Area Districts Greenway District Study Area



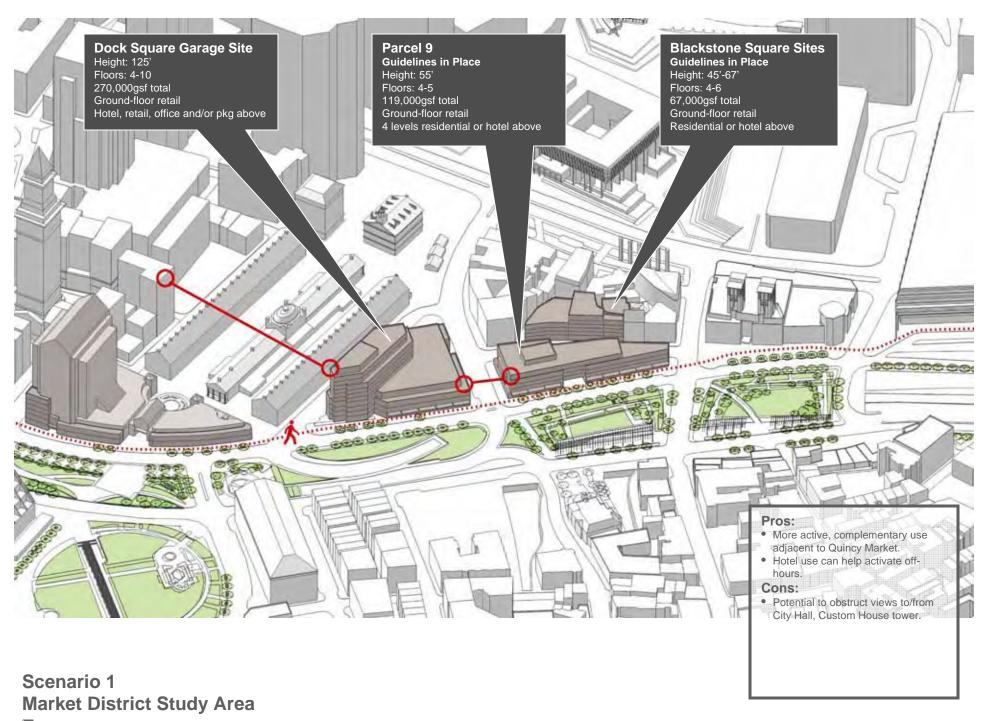
Challenges North End & Markets Districts




Opportunities North End & Markets Districts

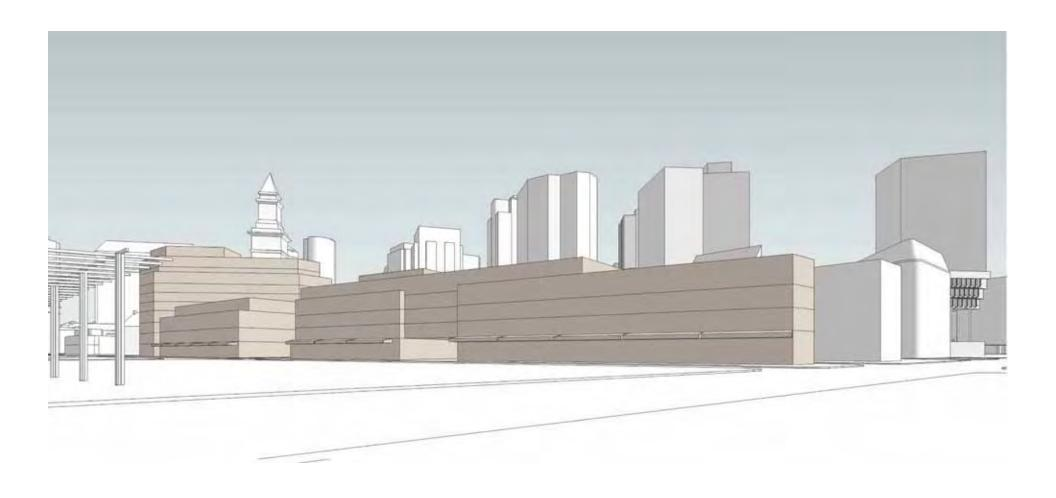


Existing Conditions Market District Study Area

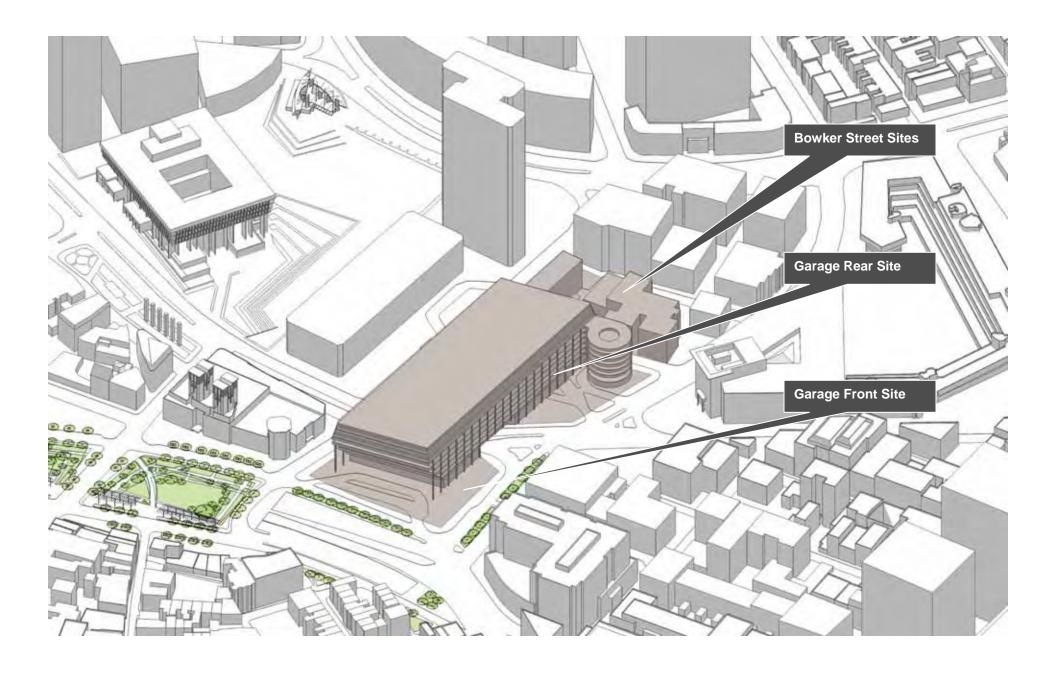




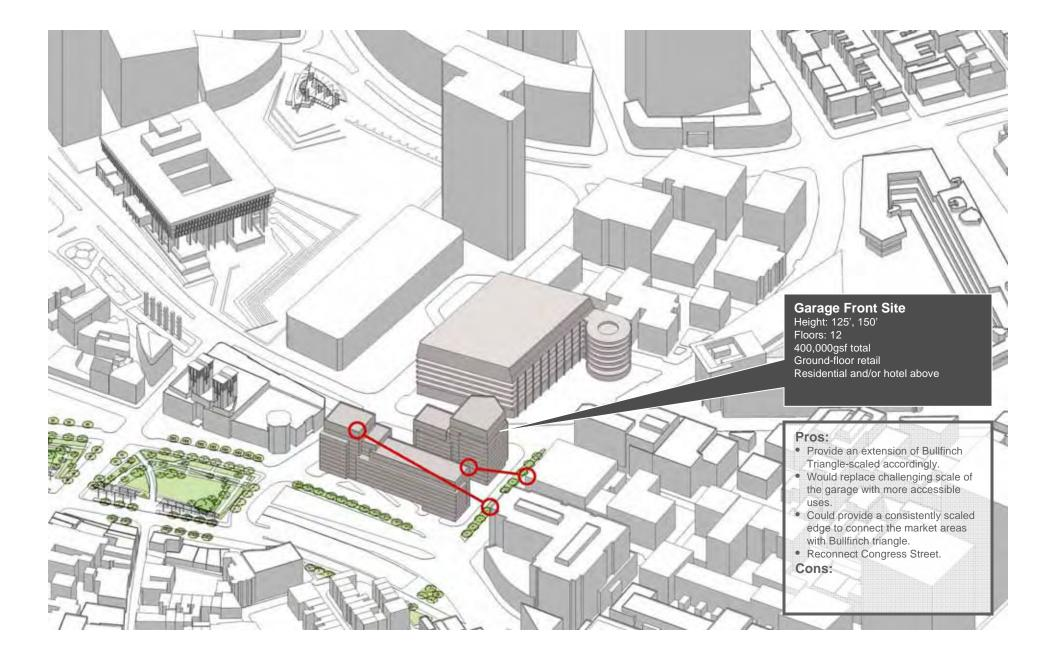
Existing Conditions View from North End Parks



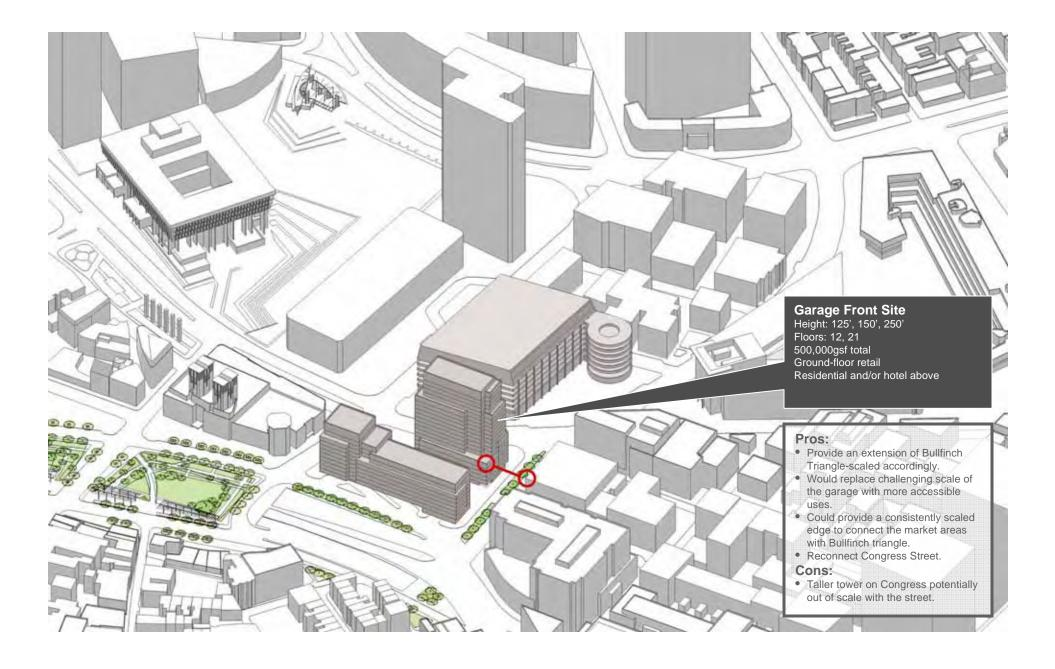
Scenario 1 View from North End Parks



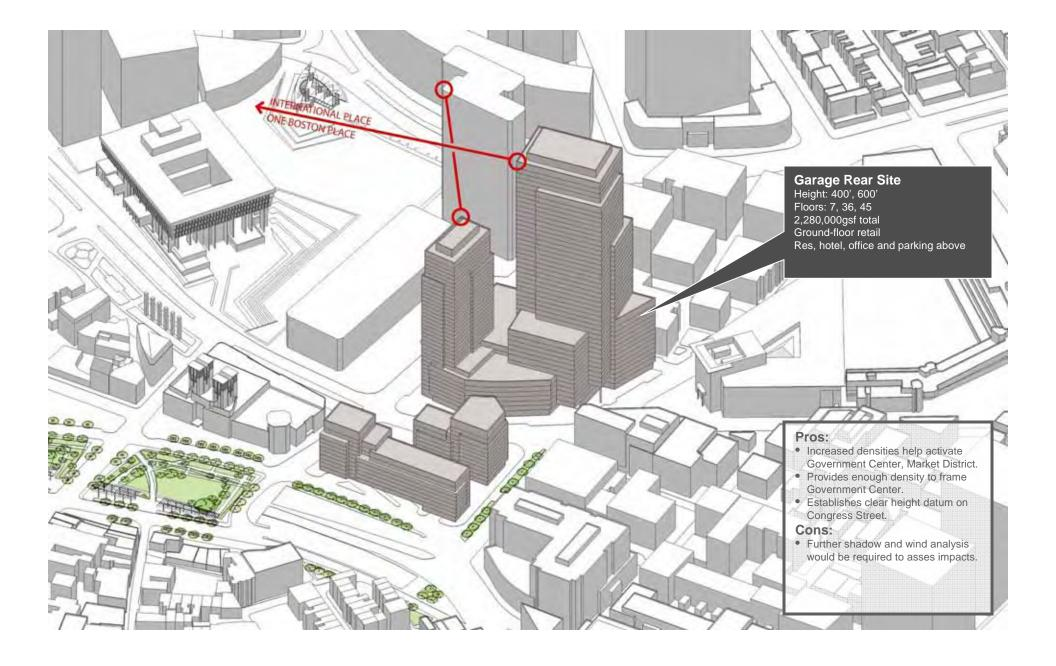
Existing Conditions Government Center Study Area



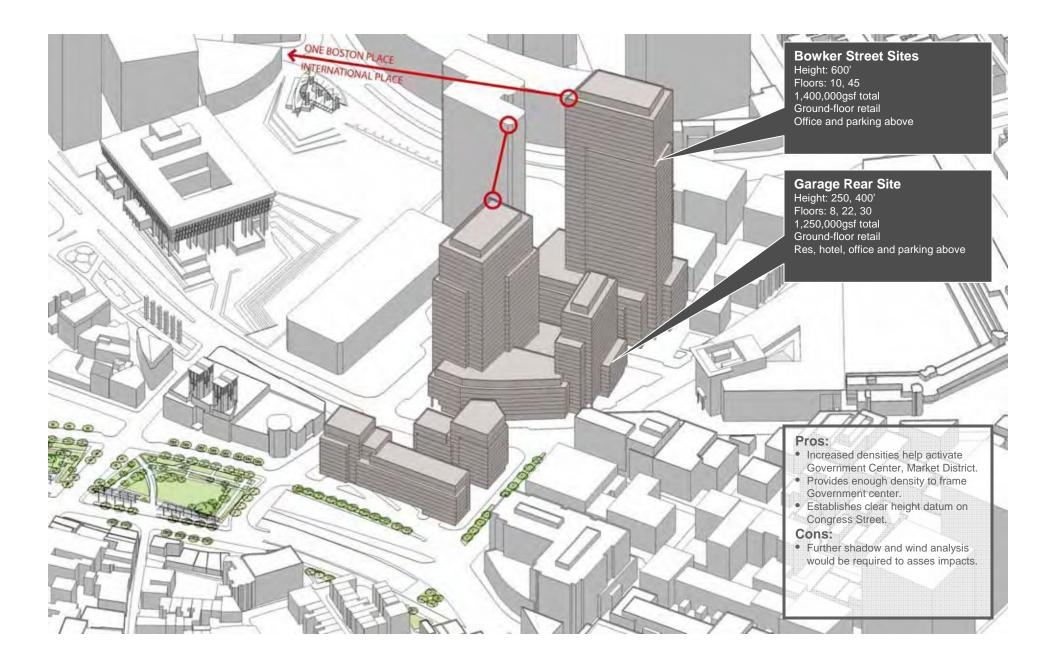
Front Parcel: Scenario 1
Government Center Study Area




Front Parcel: Scenario 2
Government Center Study Area




Rear Parcel: Scenario1
Government Center Study Area




Rear Parcel: Scenario 2
Government Center Study Area




Existing Conditions View from North End Parks looking North




Front Parcel: Scenario 1
View from North End Parks looking North



Front Parcel: Scenario 2 View from North End Parks looking North



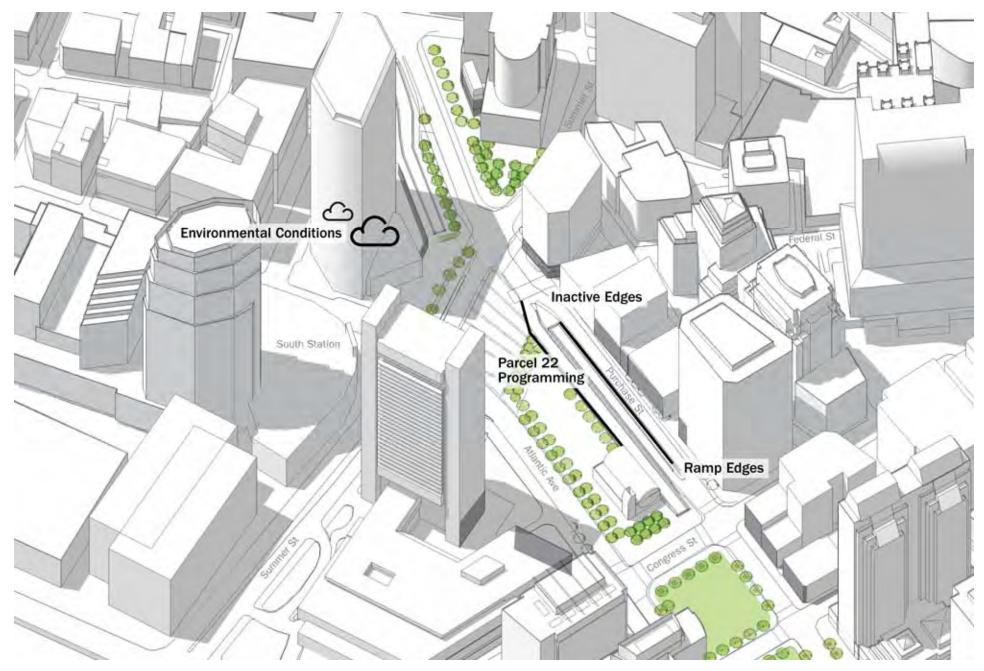
Rear Parcel: Scenario 1 View from North End Parks looking North



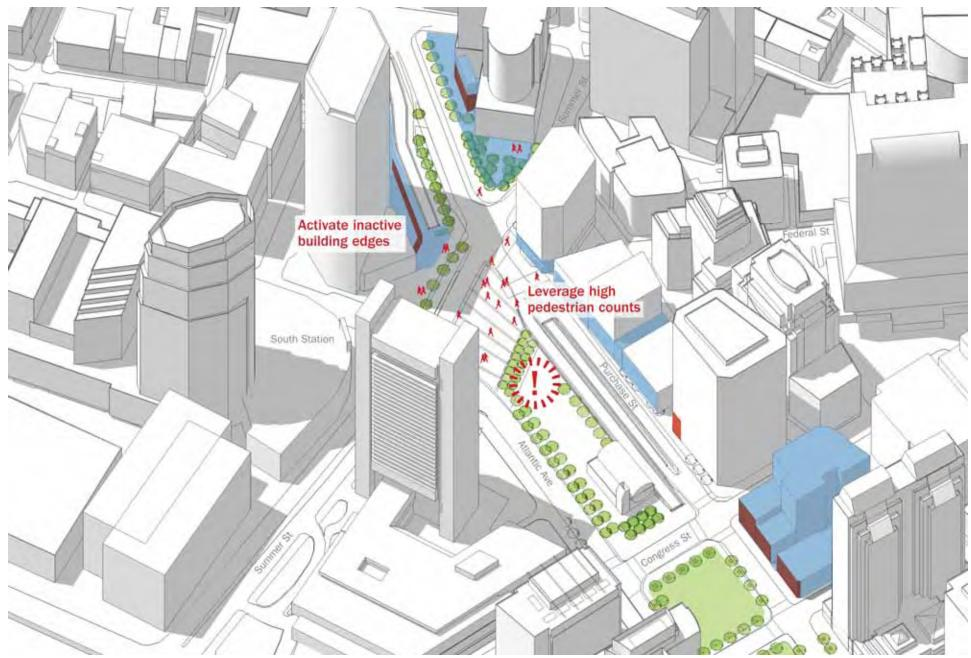
Rear Parcel: Scenario 2 View from North End Parks looking North



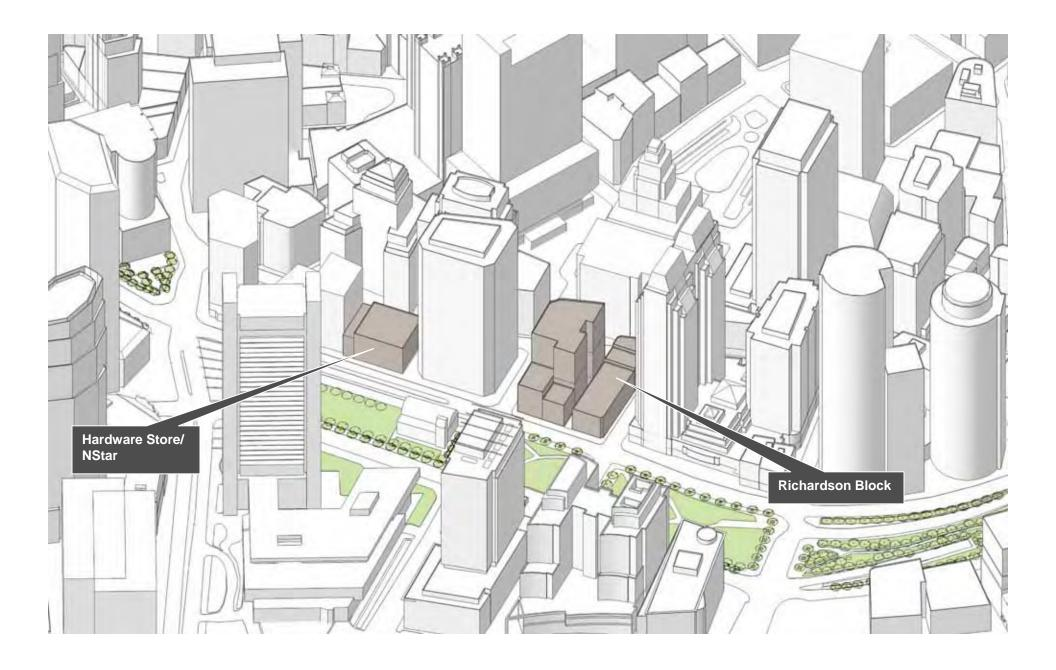
Revised Study Area Districts Greenway District Study Area



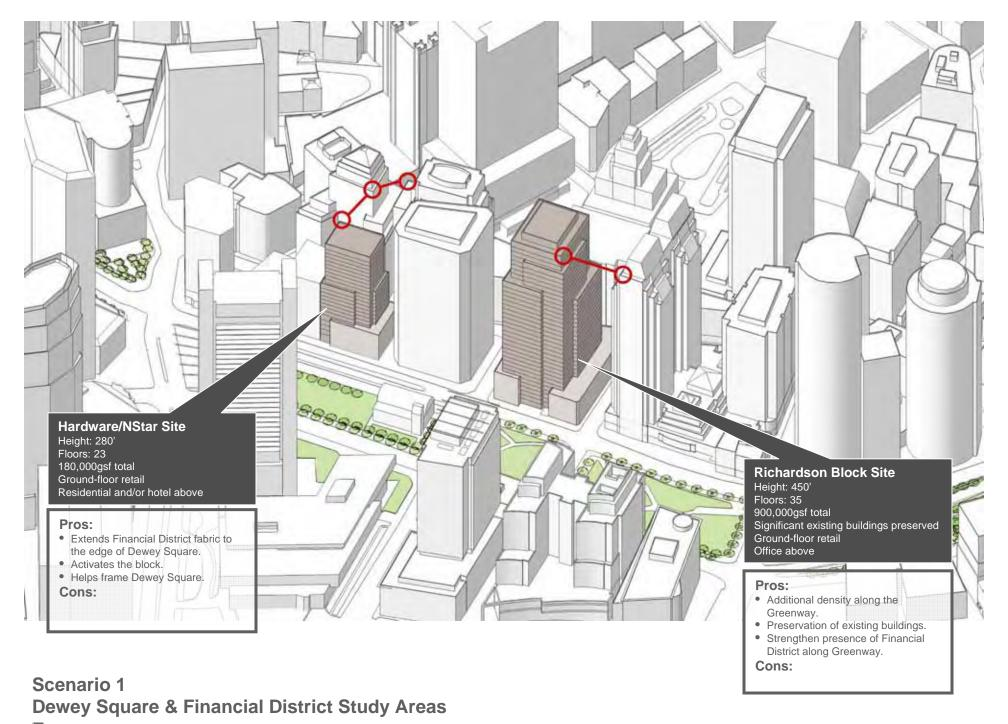
Challenges Dewey Square & Financial District Study Areas

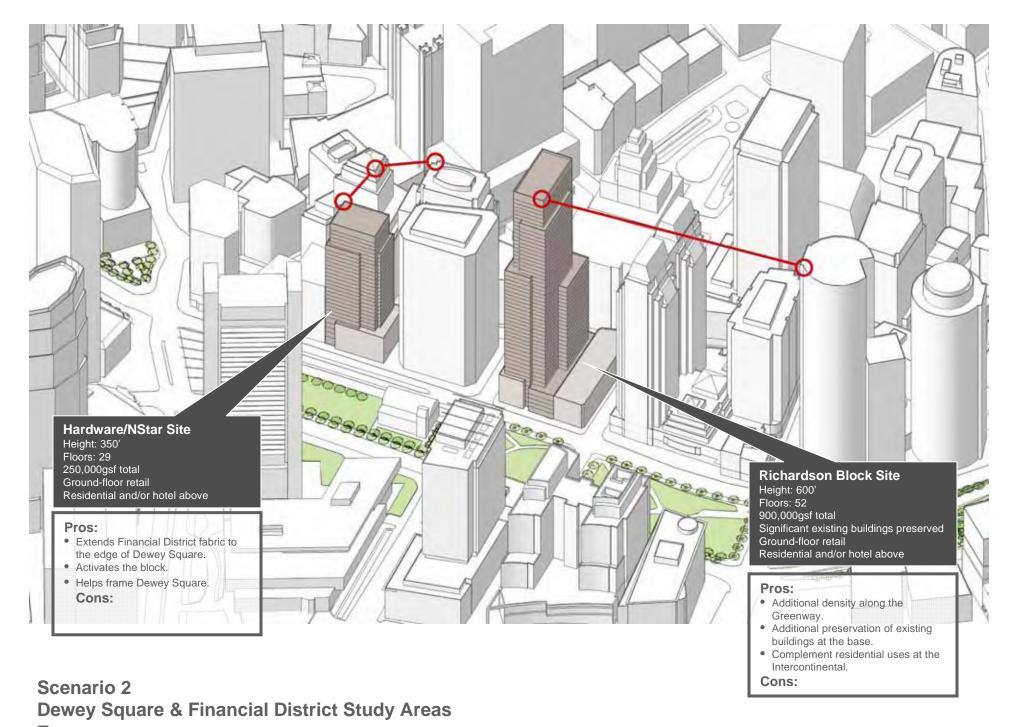



Opportunities
Dewey Square & Financial District Study Ares




Existing Conditions Dewey Square & Financial District Study Areas








View from South Station Existing Conditions



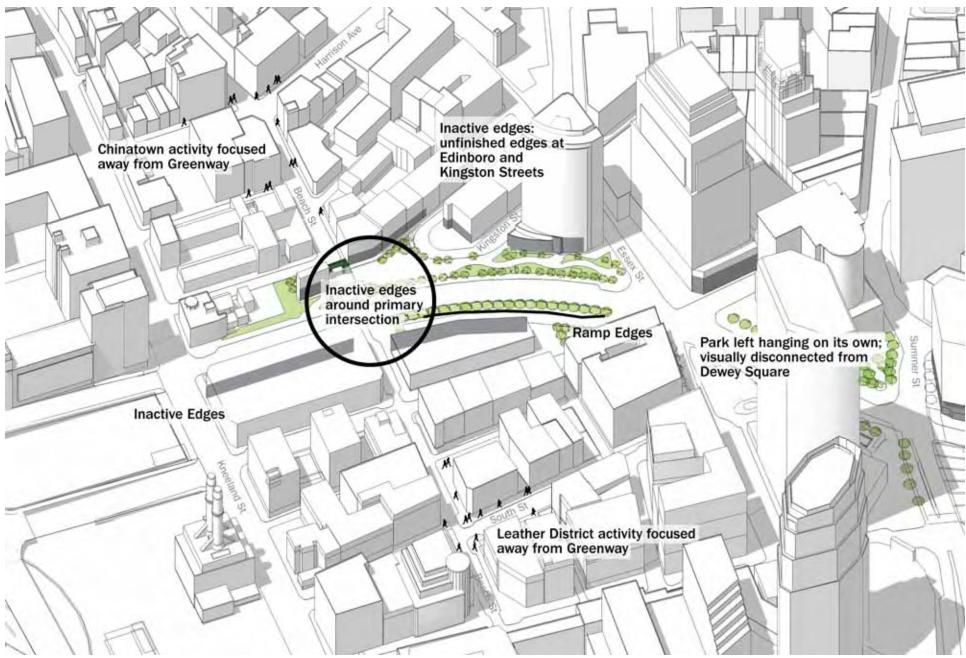
View from South Station Scenario 1



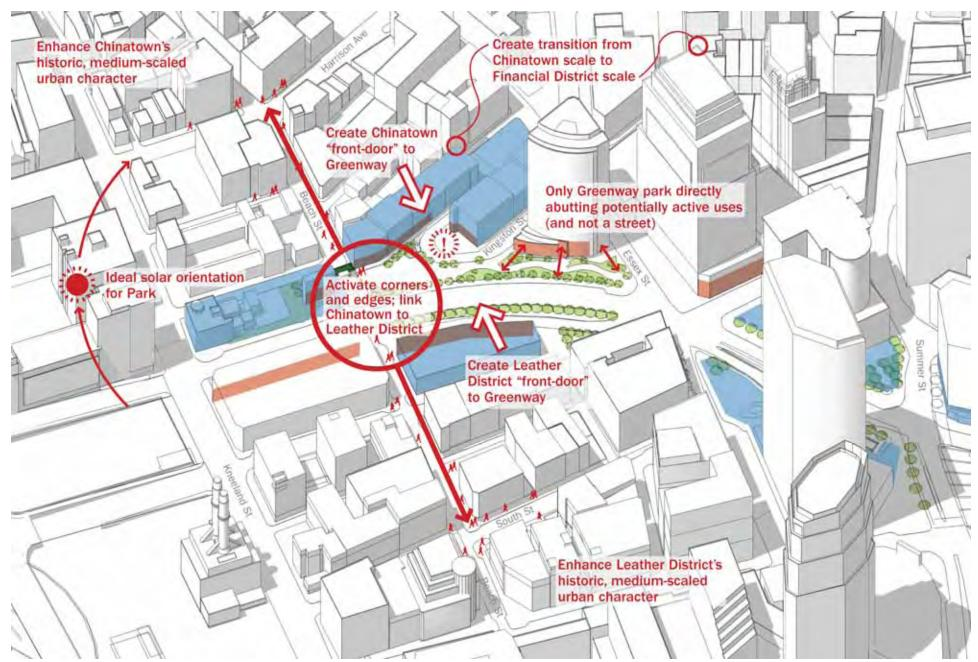
View from South Station Scenario 2



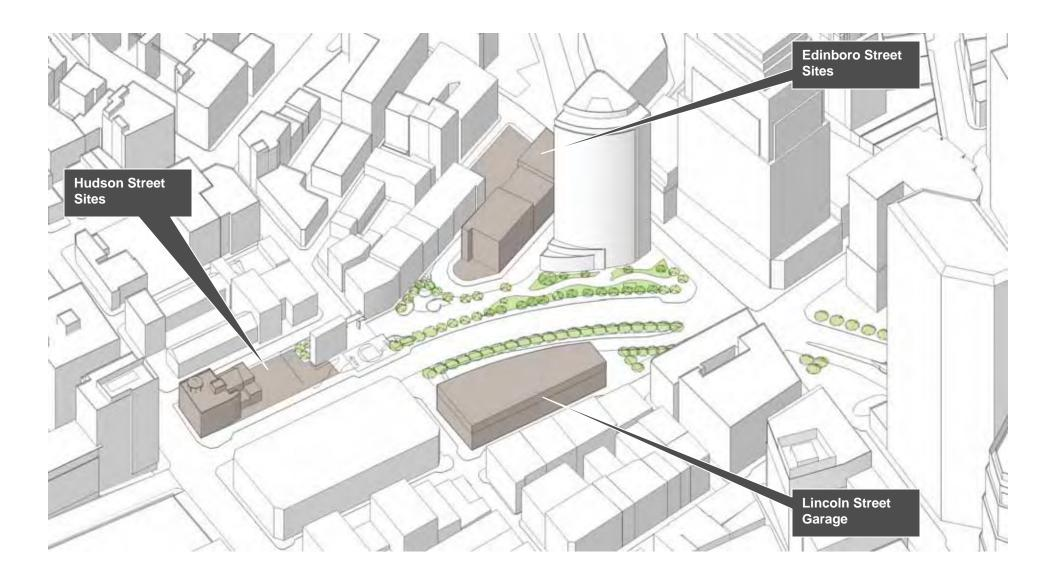
Revised Study Area Districts Greenway District Study Area



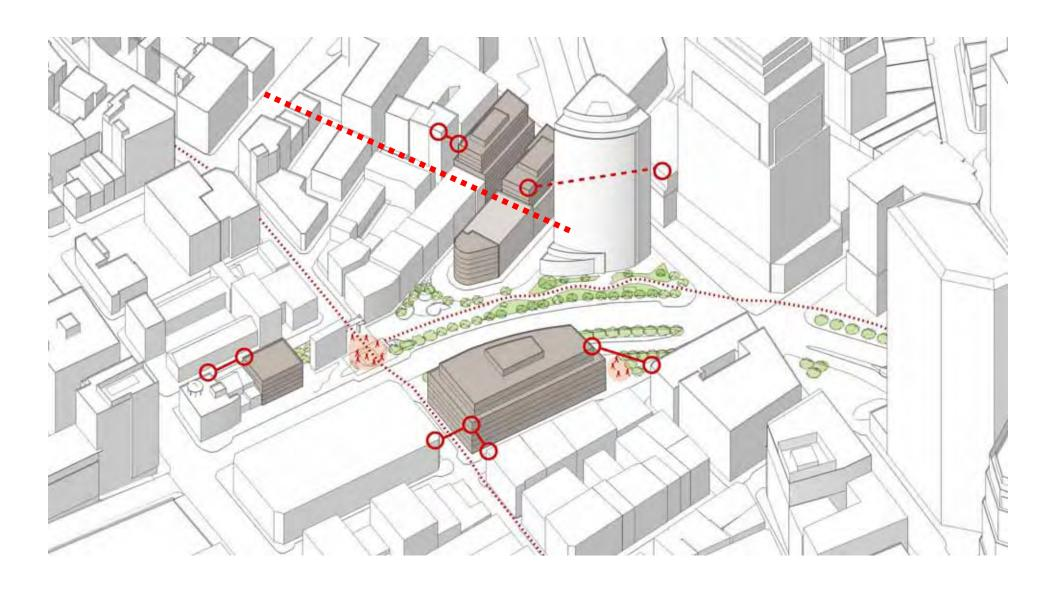
Challenges
Chinatown/Leather District Study Area



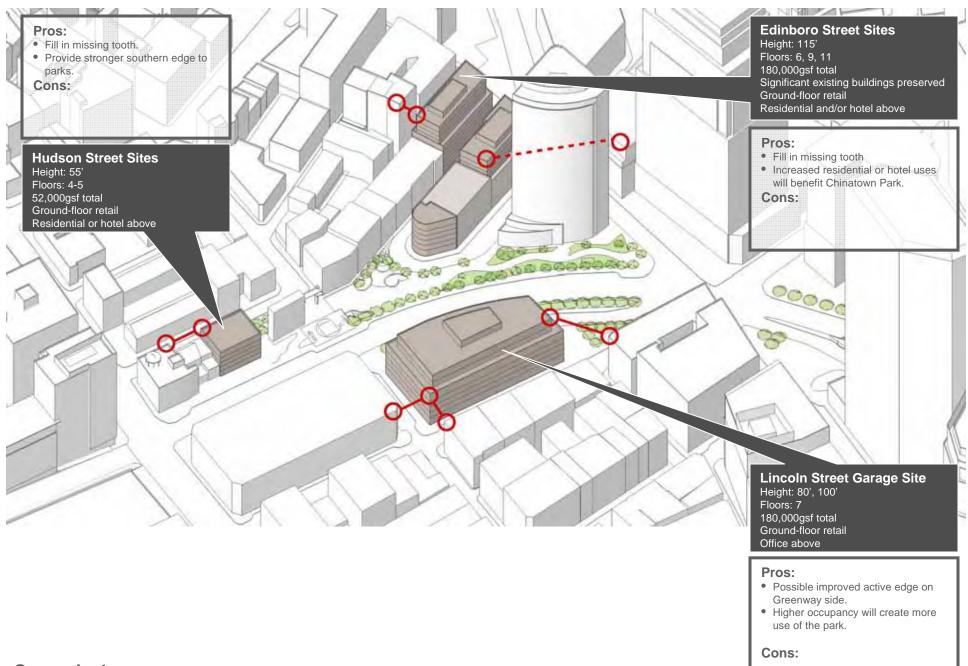
Opportunities
Chinatown/Leather District Study Area



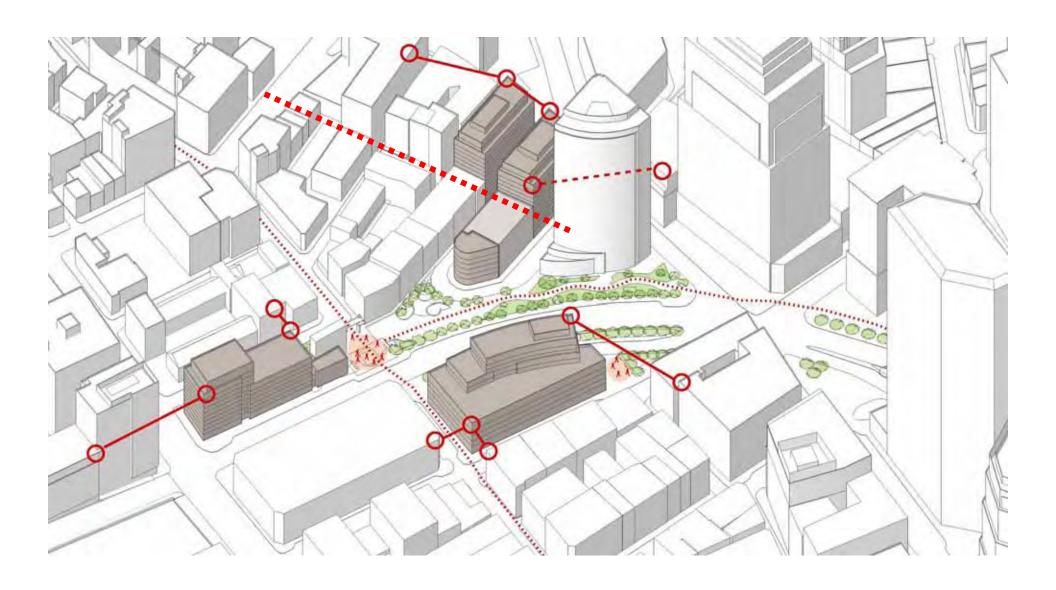
Existing Conditions Chinatown/Leather District Study Area



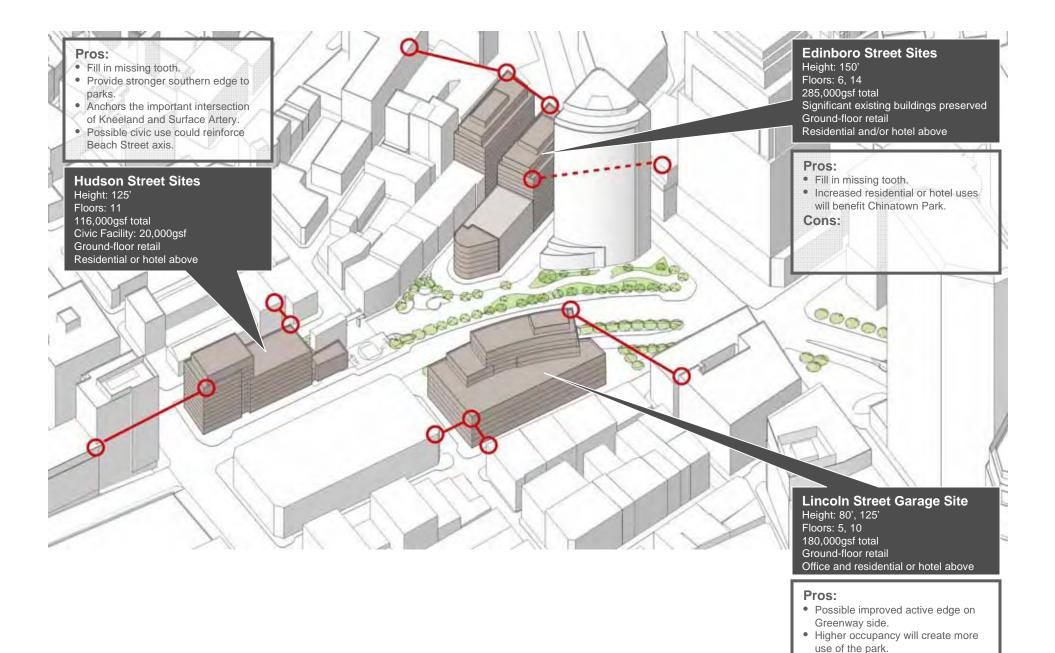
Scenario 1 Chinatown/Leather District Study Area



Scenario 1 Chinatown/Leather District Study Area



Scenario 2 Chinatown/Leather District Study Area

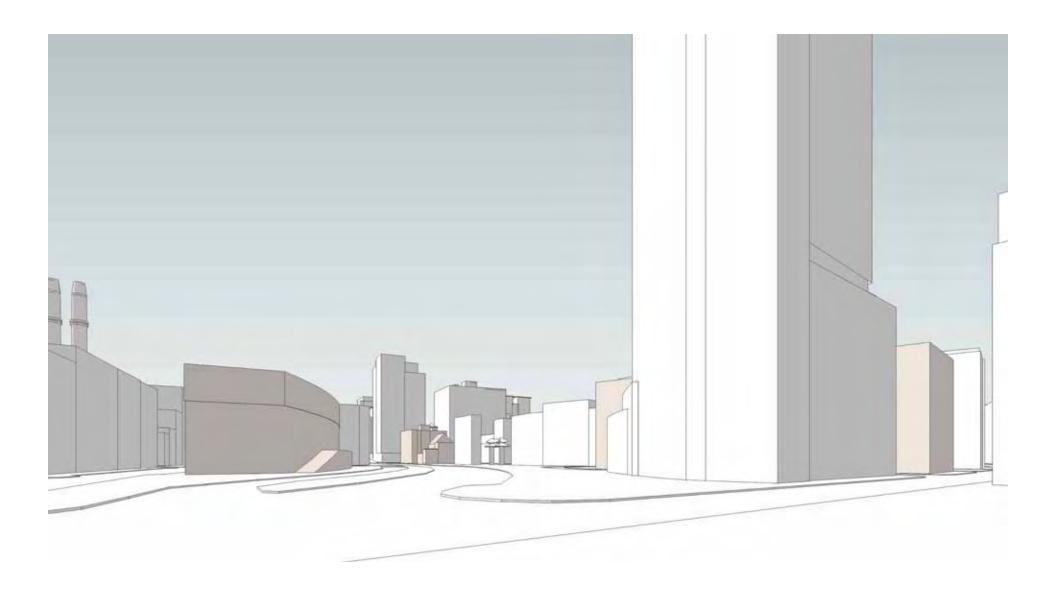


Scenario 2 **Chinatown/Leather District Study Area**

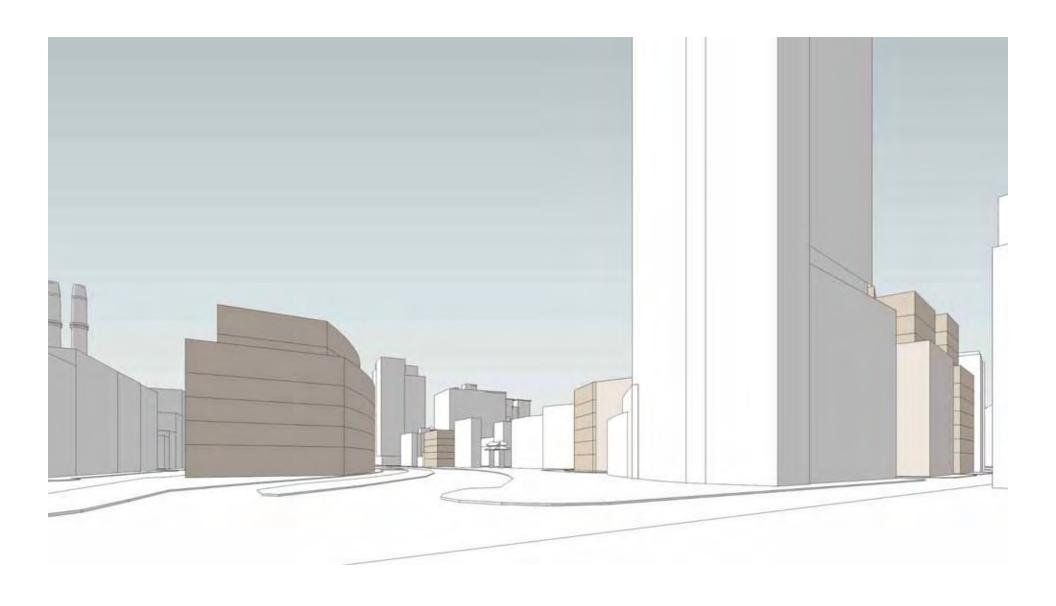
at peak times.

Possible additional shadow on park

Cons:



Existing Conditions View of Chinatown Park towards Kneeland Street



Scenario 1 View of Chinatown Park towards Kneeland Street

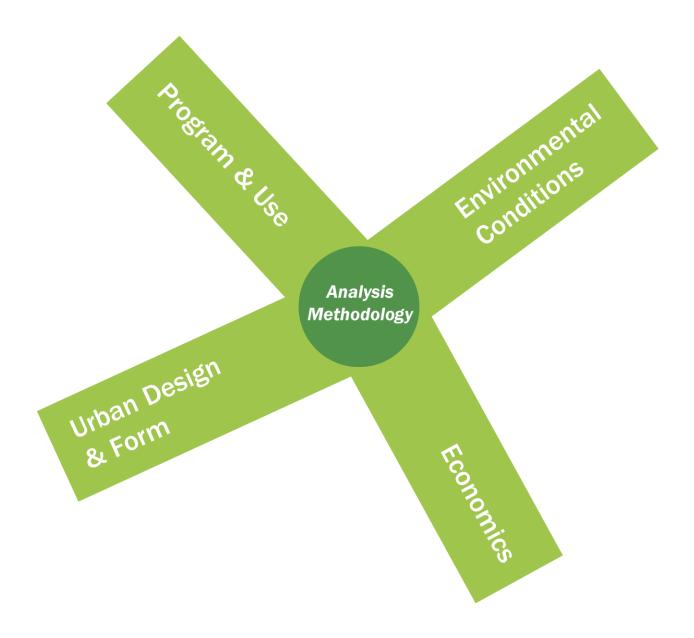


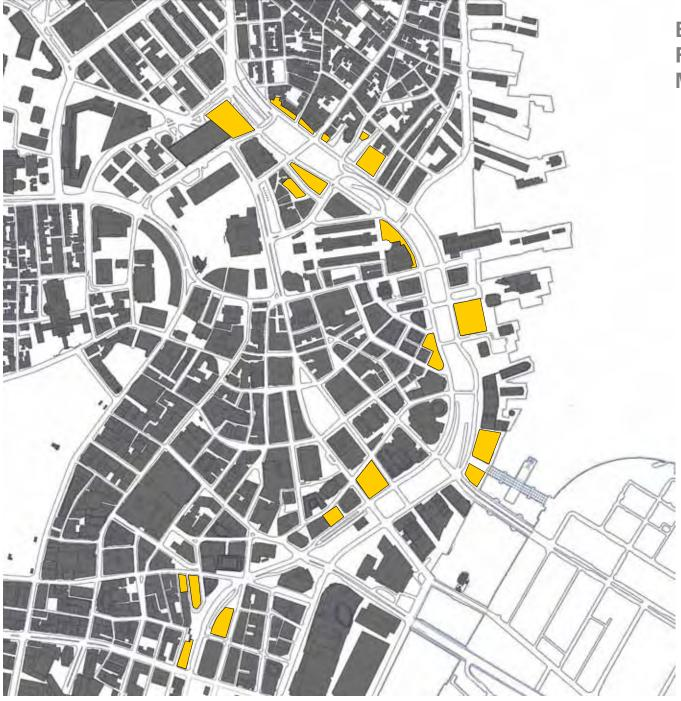
Scenario 2 View of Chinatown Park towards Kneeland Street

Greenway District Planning Study

Public Meeting 5

- 01 Vision and Methodology
- **02 Development Scenarios**
- 03 Overall Impacts: Environmental Conditions
- 04 Overall Impacts: Program & Use
- **05 Next Steps**





Existing Building Footprints & Massing Scenario Sites



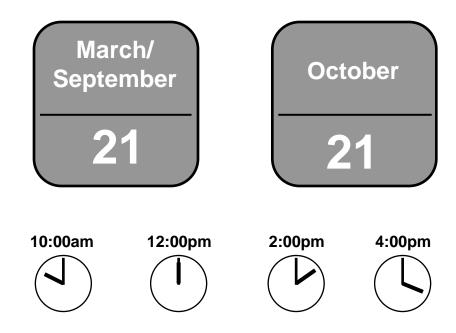
Building Footprints Existing



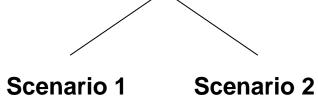
Scenario 1



Scenario 2

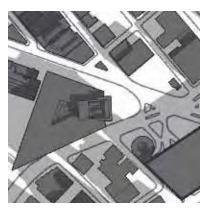


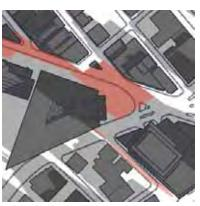




Shadow Analysis Methodology

Existing Conditions






Scenario 1



Scenario 2



Net New Shadow

(for a particular moment in time)

Shadow Analysis Methodology

Shadow Impact Considerations

>Timing (of day)

>Timing (of year)

>Speed

>Size

>What's receiving the shadow?

Shadow Analysis Methodology



Shadow Studies Existing Conditions



shadow on ramp parcel

Net New Shadows Scenario 1



shadow on park parcel shadow on ramp parcel shadow on park parcel

Net New Shadows Scenario 2





Shadow Studies Existing Conditions





Net New Shadows Scenario 1





Net New Shadows Scenario 2

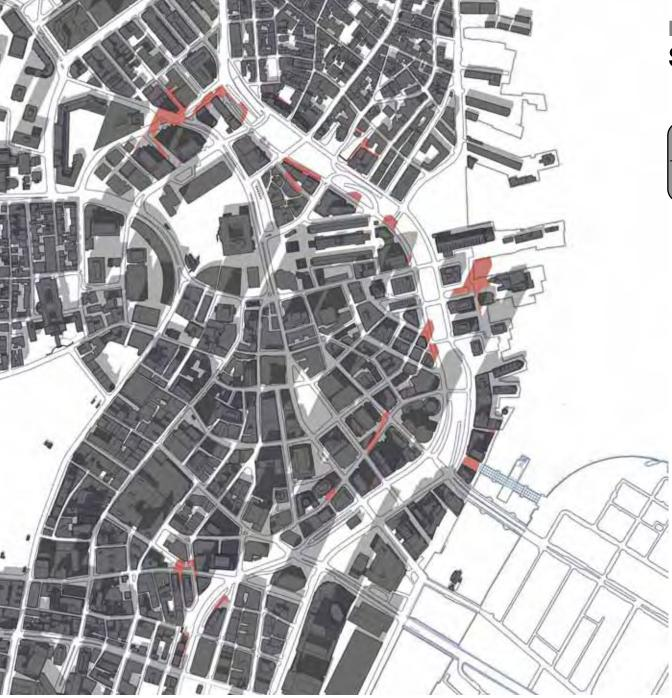








Net New Shadows Scenario 1



Net New Shadows Scenario 2

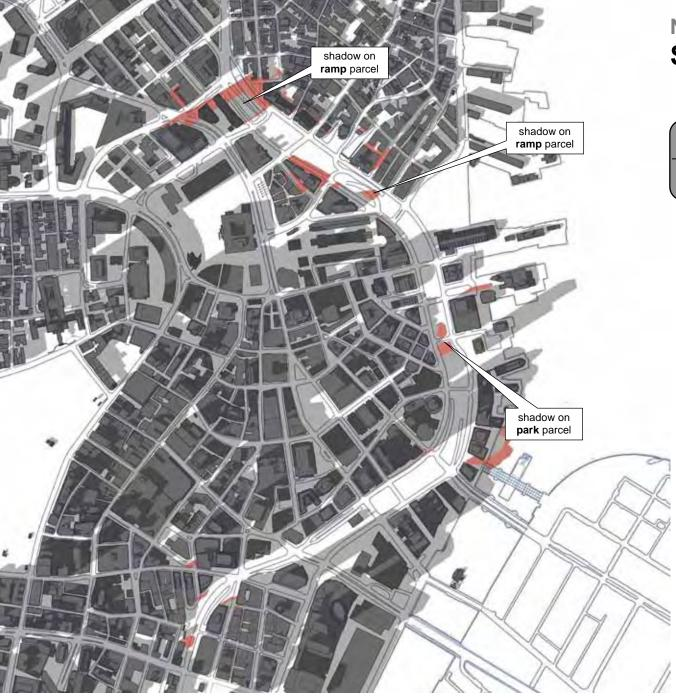






Shadow Studies Existing Conditions

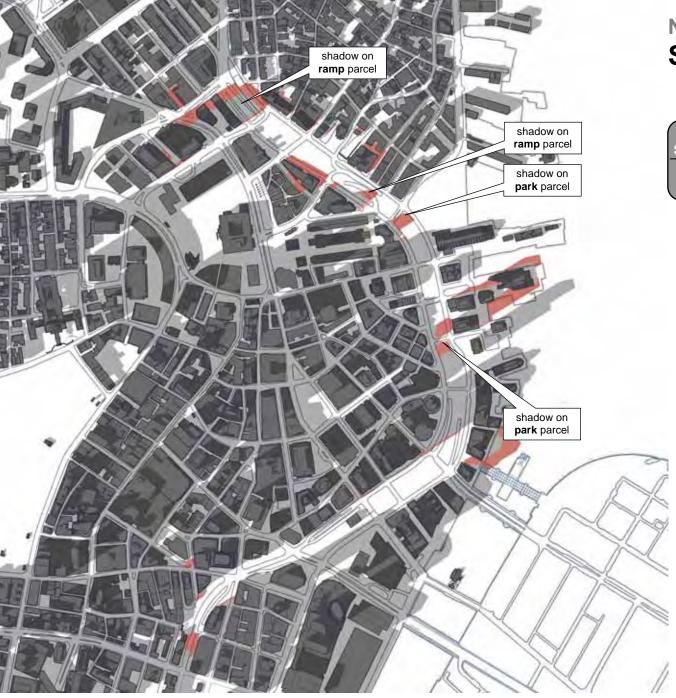




Net New Shadows Scenario 1



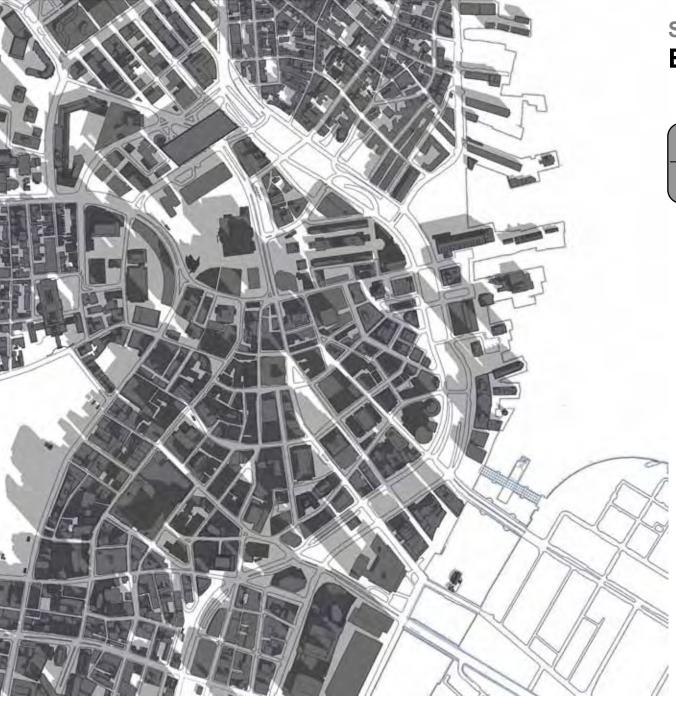




Net New Shadows Scenario 2







Shadow Studies Existing Conditions

October

10:00am

shadow on ramp parcel shadow on park parcel

Net New Shadows Scenario 1

October 21

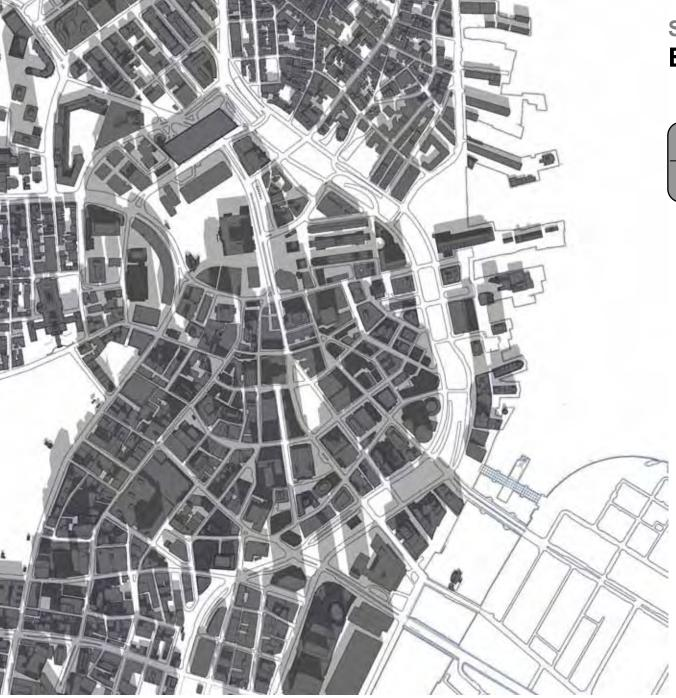
10:00am

shadow on park parcel shadow on ramp parcel shadow on park parcel

Net New Shadows Scenario 2

October 21

10:00am

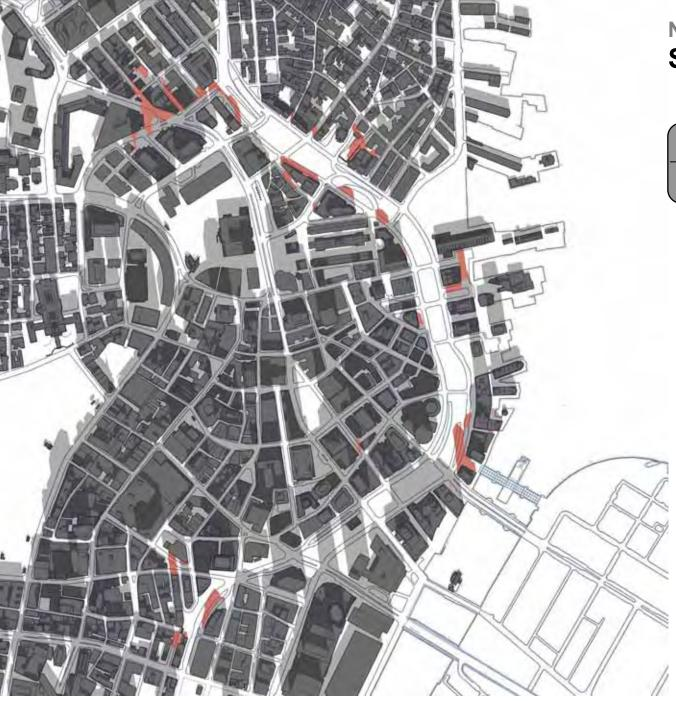


Shadow Studies Existing Conditions



Net New Shadows Scenario 1





Net New Shadows Scenario 2







shadow on park parcel

Net New Shadows Scenario 1



shadow on ramp parcel shadow on park parcel shadow on park parcel

Net New Shadows Scenario 2



Shadow Studies Existing Conditions

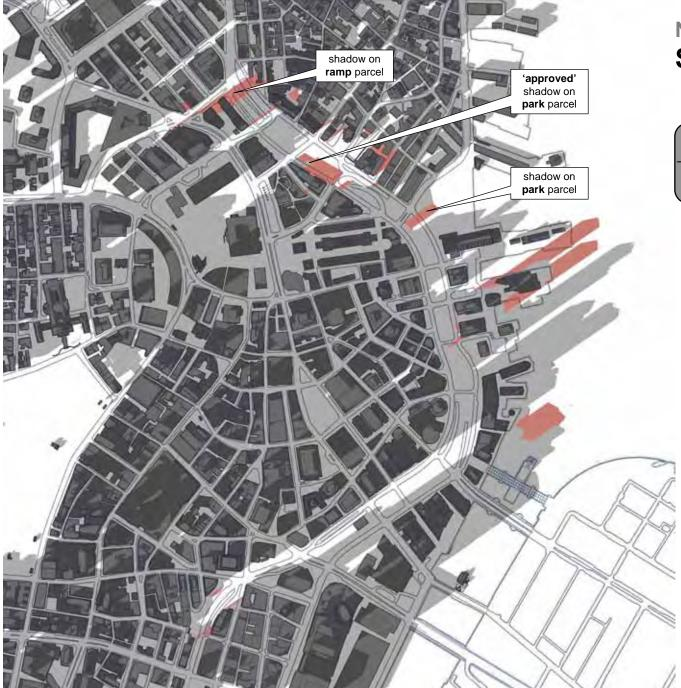
October 21

4:00pm

shadow on ramp parcel 'approved' shadow on park parcel

Net New Shadows Scenario 1



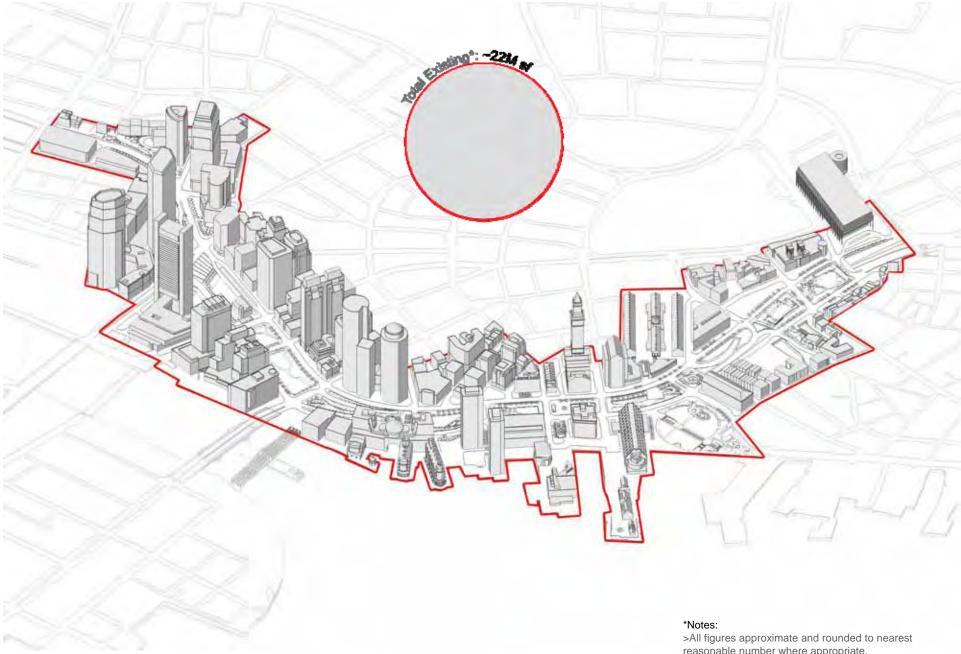




Greenway District Planning Study

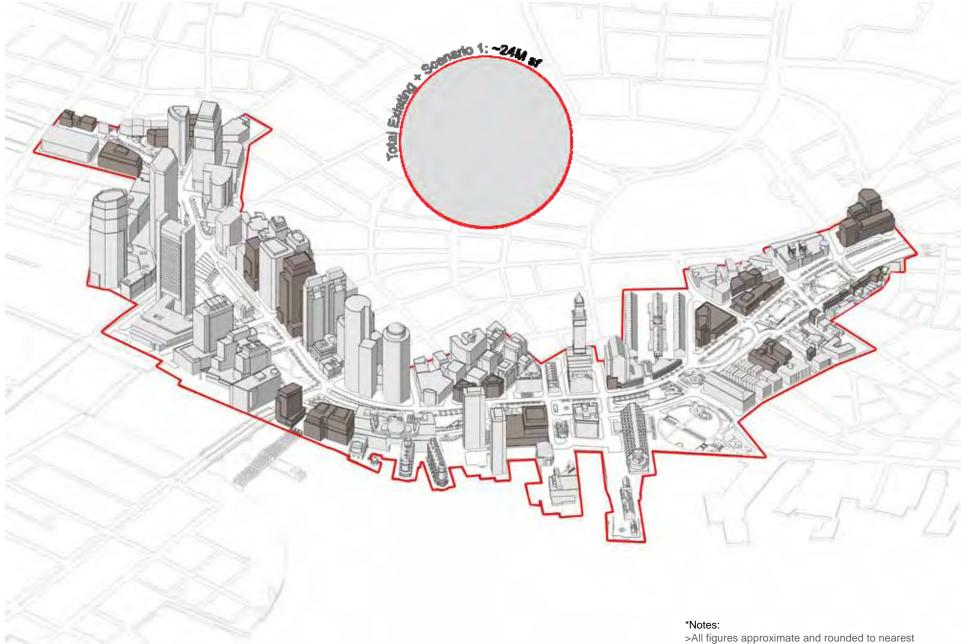
Public Meeting 5

- 01 Vision and Methodology
- **02 Development Scenarios**
- 03 Overall Impacts: Environmental Conditions
- 04 Overall Impacts: Program & Use
- **05 Next Steps**



Existing Built Program Greenway District Study Area

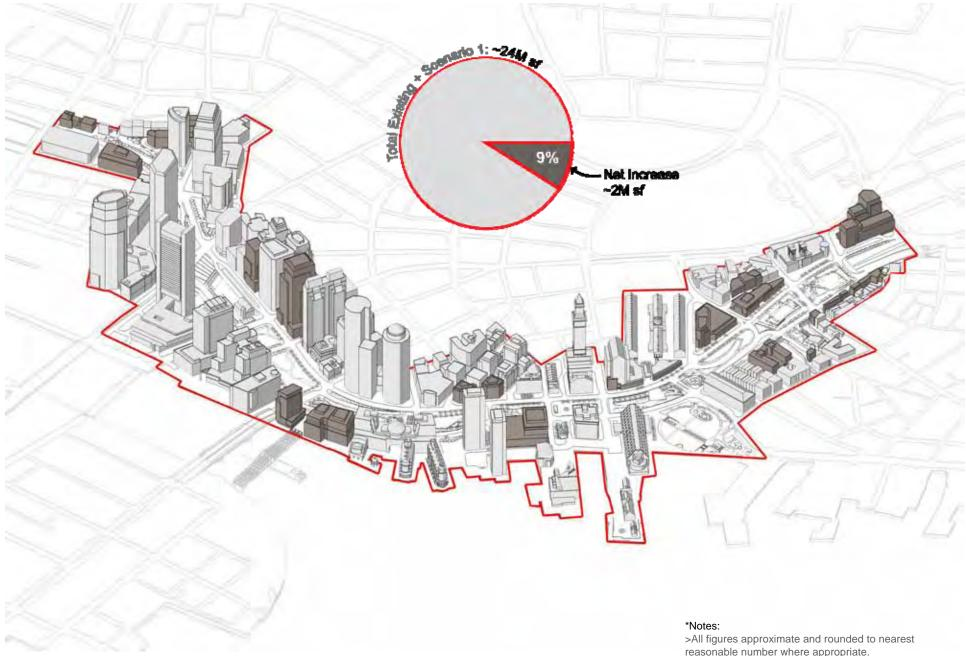
- reasonable number where appropriate.
- >'Existing Program' calculations include permitted and under construction projects.
- > Calculations exclude below-grade parking.



Scenario 1 **Greenway District Study Area**

Boston Redevelopment Authority | utile | Greenberg


- reasonable number where appropriate.
- >'Existing Program' calculations include permitted and under construction projects.
 > Calculations exclude below-grade parking.



Scenario 1 **Greenway District Study Area**

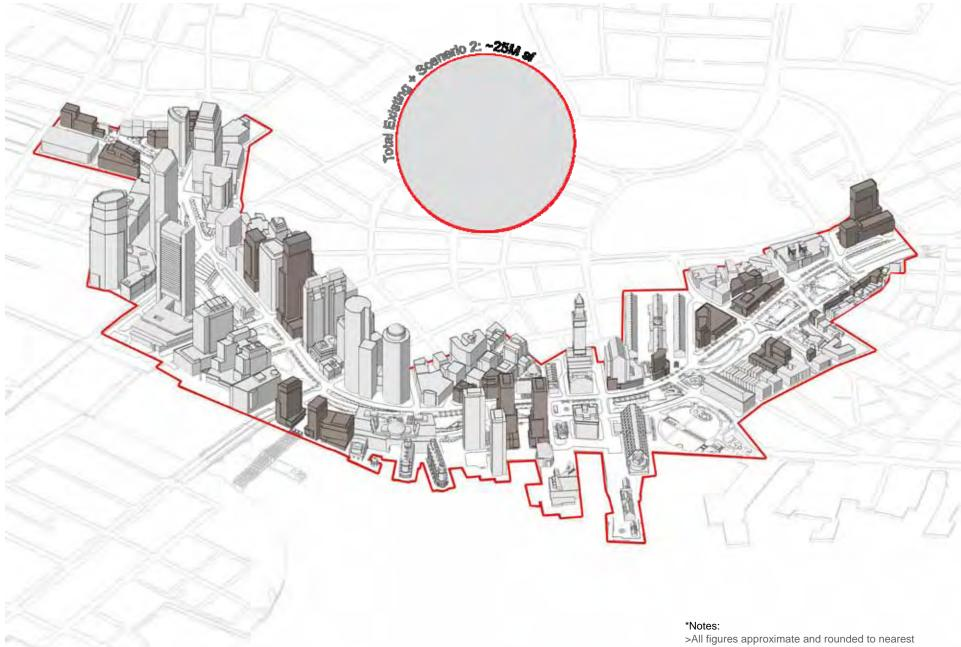
Boston Redevelopment Authority | utile | Greenberg

- reasonable number where appropriate.
- >'Existing Program' calculations include permitted and under construction projects.
- > Calculations exclude below-grade parking.



Existing Built Program Greenway District Study Area

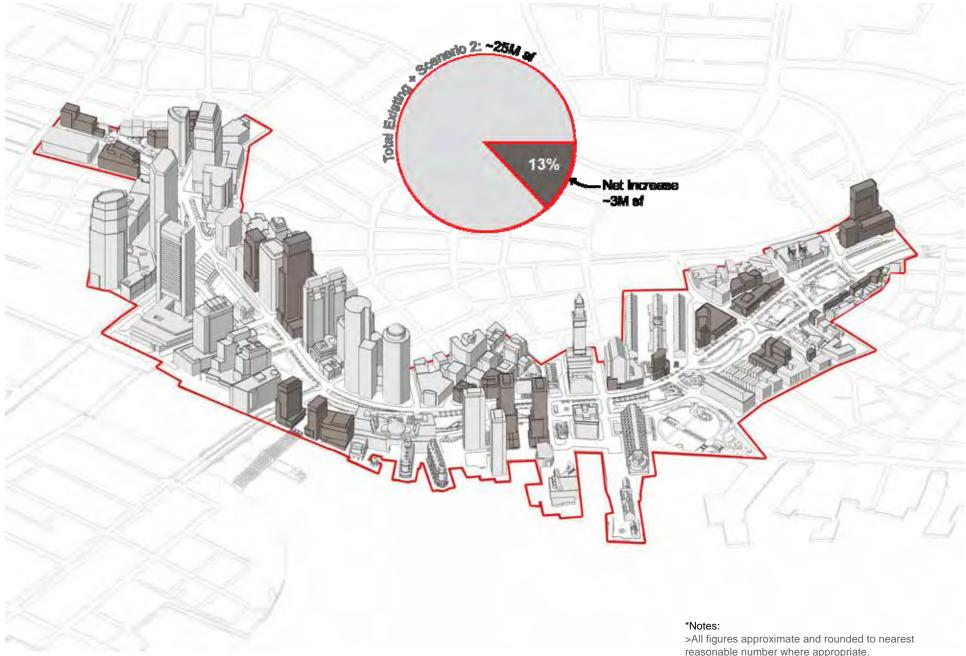
- reasonable number where appropriate.
- >'Existing Program' calculations include permitted and under construction projects.
- > Calculations exclude below-grade parking.



Scenario 2 **Greenway District Study Area**

Boston Redevelopment Authority | utile | Greenberg


- reasonable number where appropriate.
- >'Existing Program' calculations include permitted and under construction projects.
 > Calculations exclude below-grade parking.



Scenario 2 **Greenway District Study Area**

Boston Redevelopment Authority | utile | Greenberg

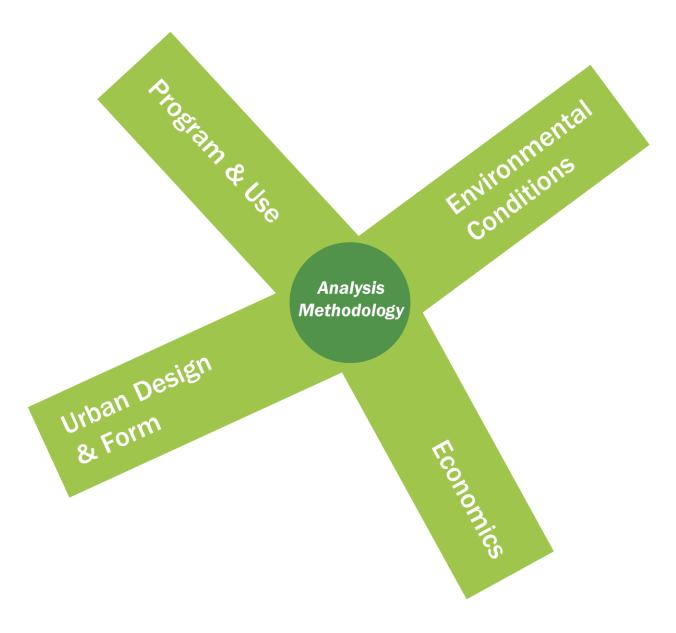
- reasonable number where appropriate.
- >'Existing Program' calculations include permitted and under construction projects.
- > Calculations exclude below-grade parking.



Scenario 1 **Greenway District Study Area**

Boston Redevelopment Authority | utile | Greenberg

- reasonable number where appropriate.
- >'Existing Program' calculations include permitted and under construction projects.
- > Calculations exclude below-grade parking.



Methodology

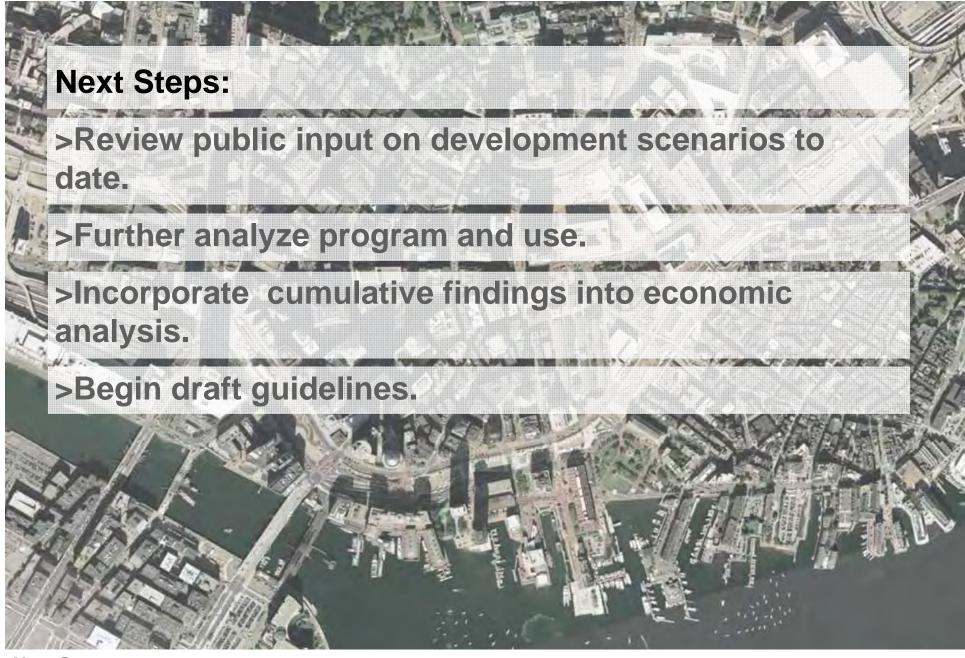


Methodology

Greenway District Planning Study

Public Meeting 5

- 01 Vision and Methodology
- **02 Development Scenarios**
- 03 Overall Impacts: Environmental Conditions
- 04 Overall Impacts: Program & Use
- 05 Next Steps



Next Steps