





WEST ELEVATION - FROM TREMONT ST.



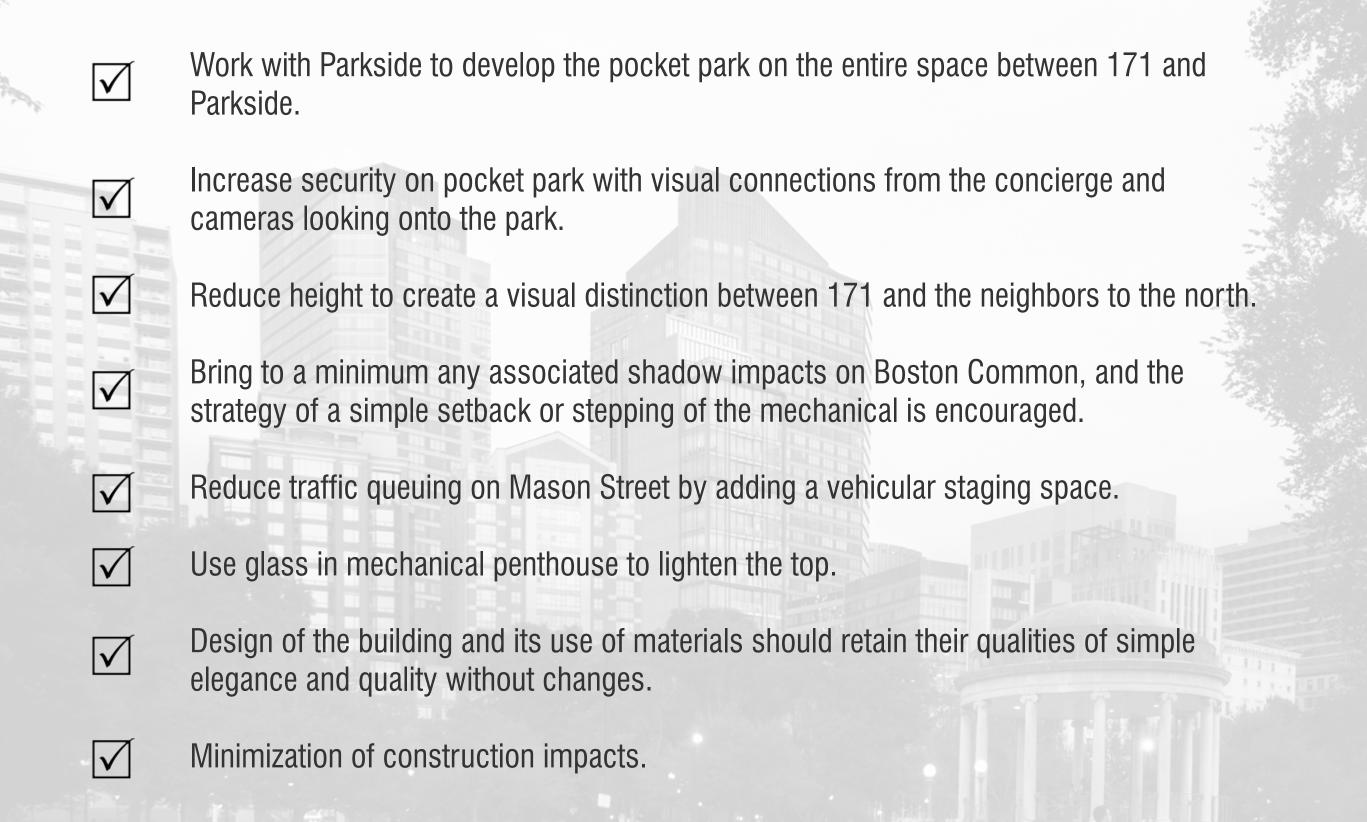
NORTH + WEST ELEVATIONS

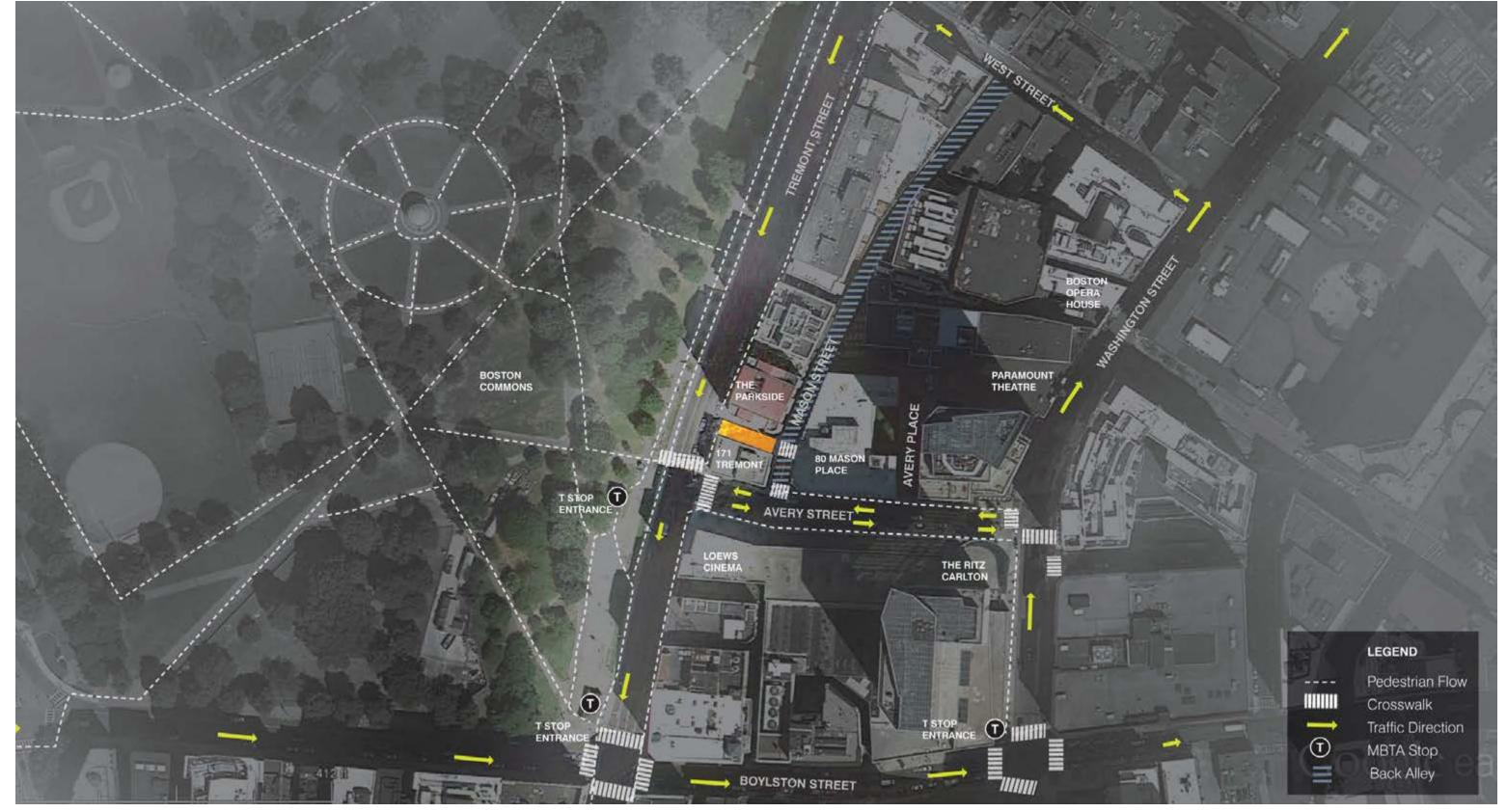


WEST + SOUTH ELEVATIONS




SOUTH + EAST ELEVATIONS - FROM AVERY STREET





mikyoung kim design

ELKUS MANFREDI ARCHITECTS



mıkyoung kım design



mikyoung kim design

171 TREMONT

PLAZA PLAN DESIGN

ELKUS MANFREDI ARCHITECTS



mıkyoung kım design

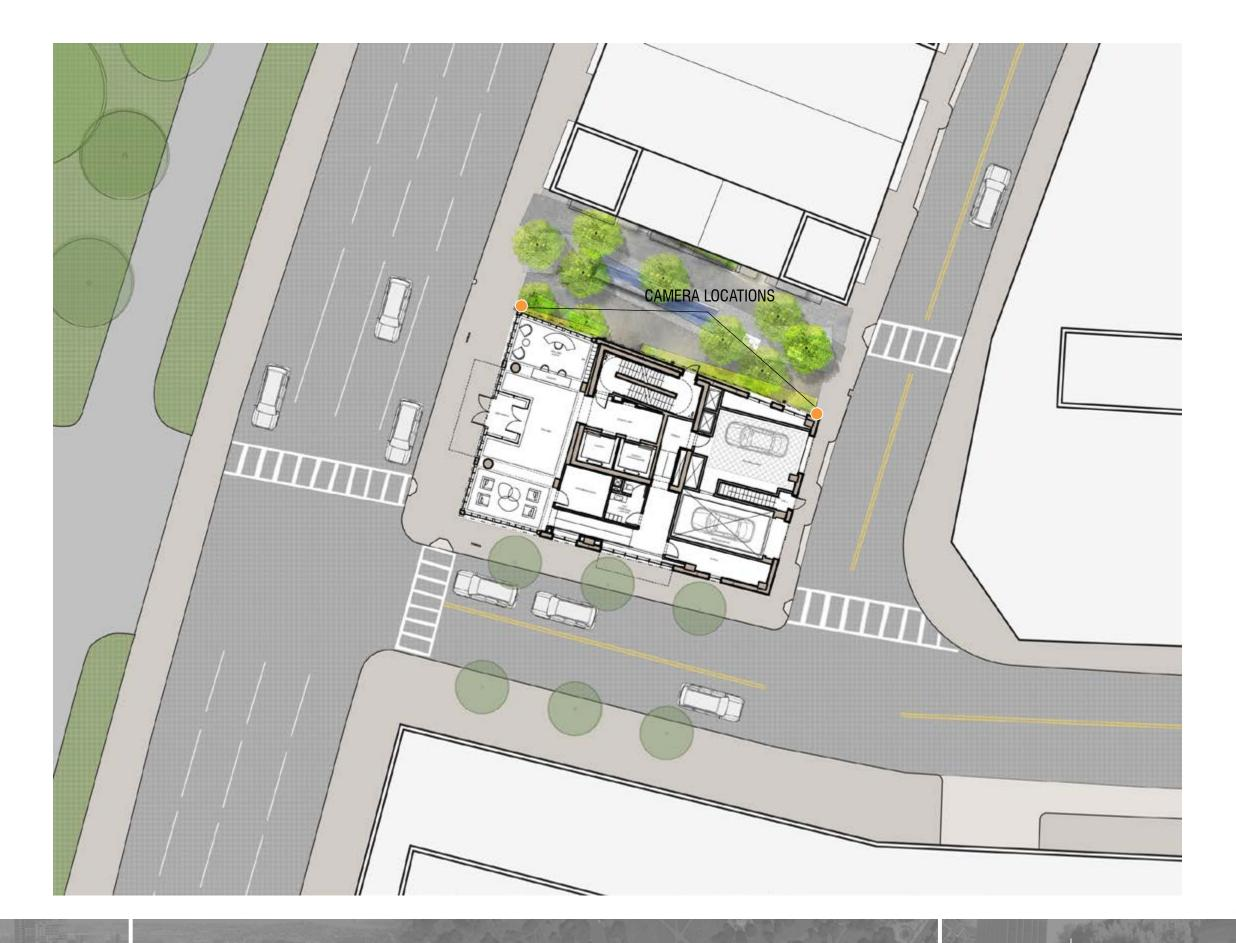
ELKUS MANFREDI ARCHITECTS




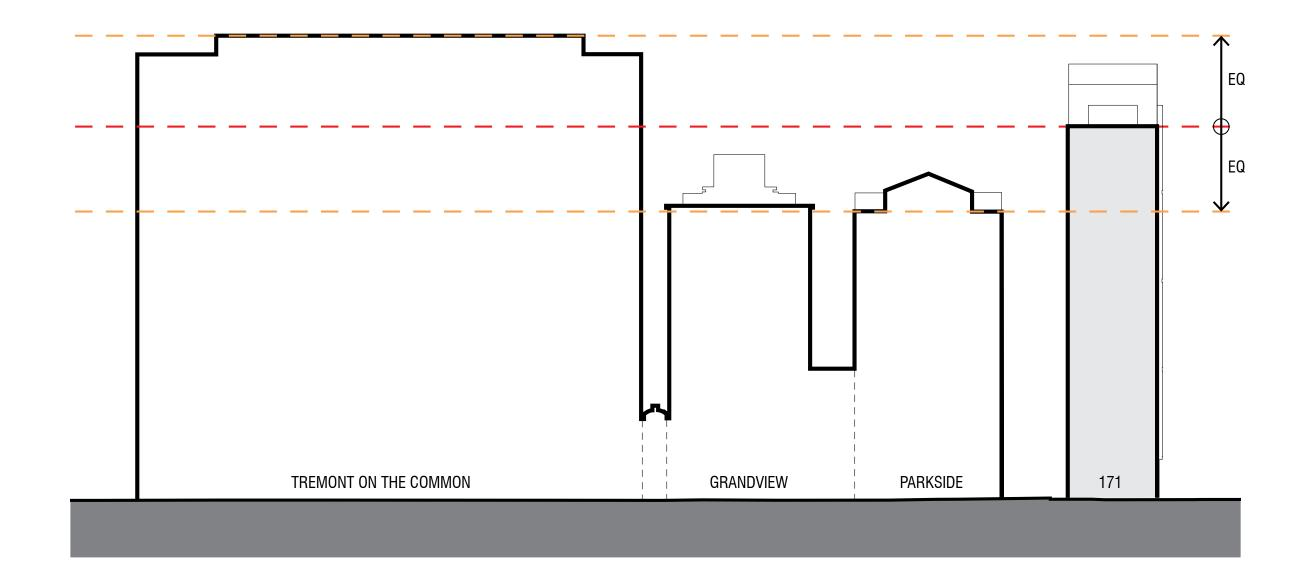
mikyoung kim design



mikyoung kim design

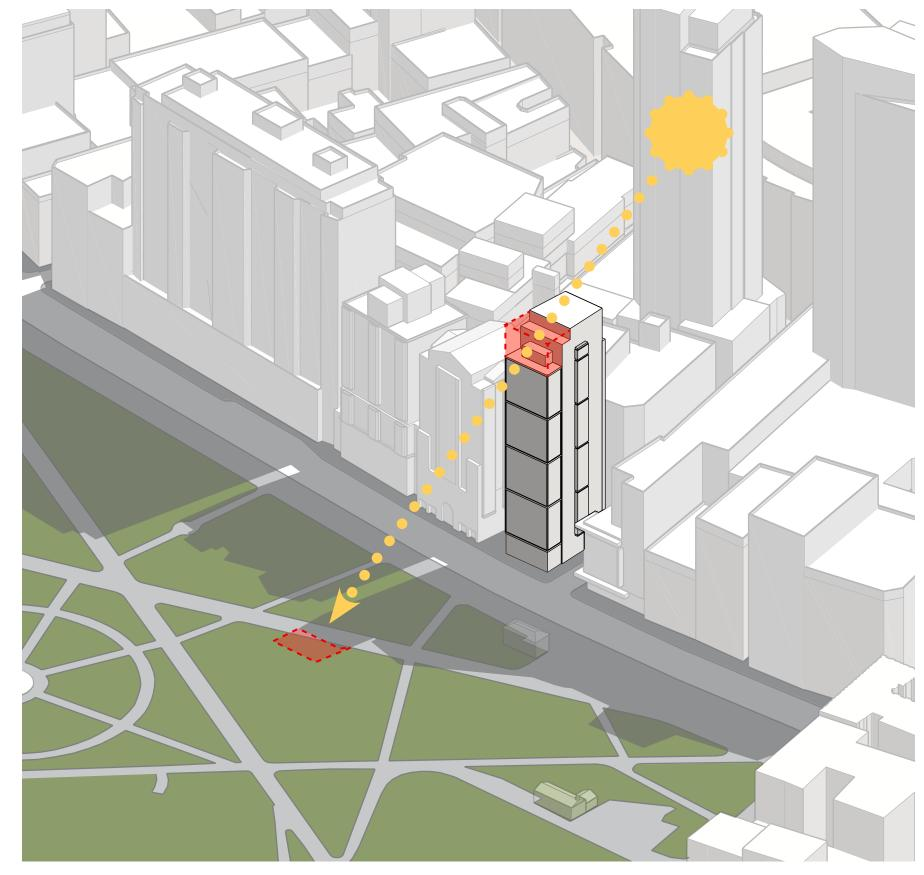


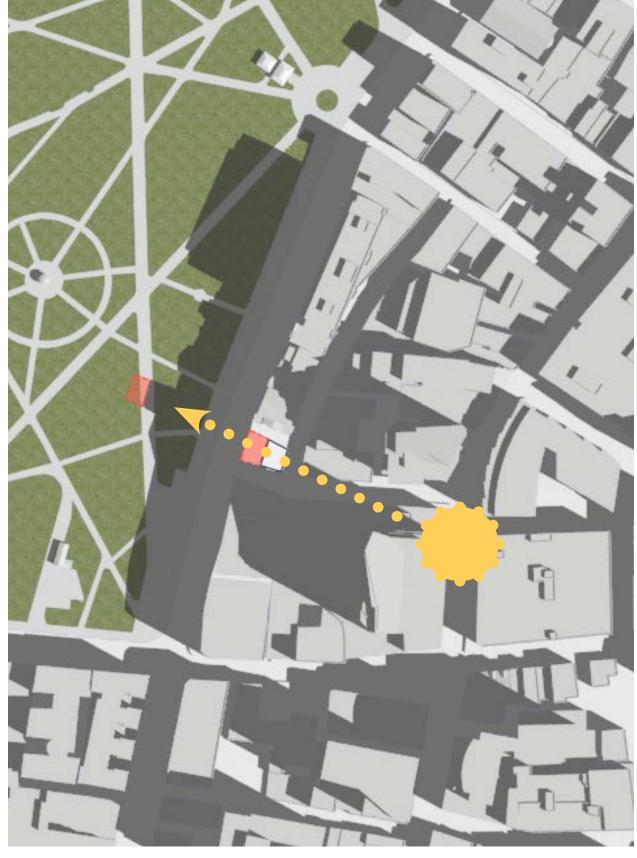


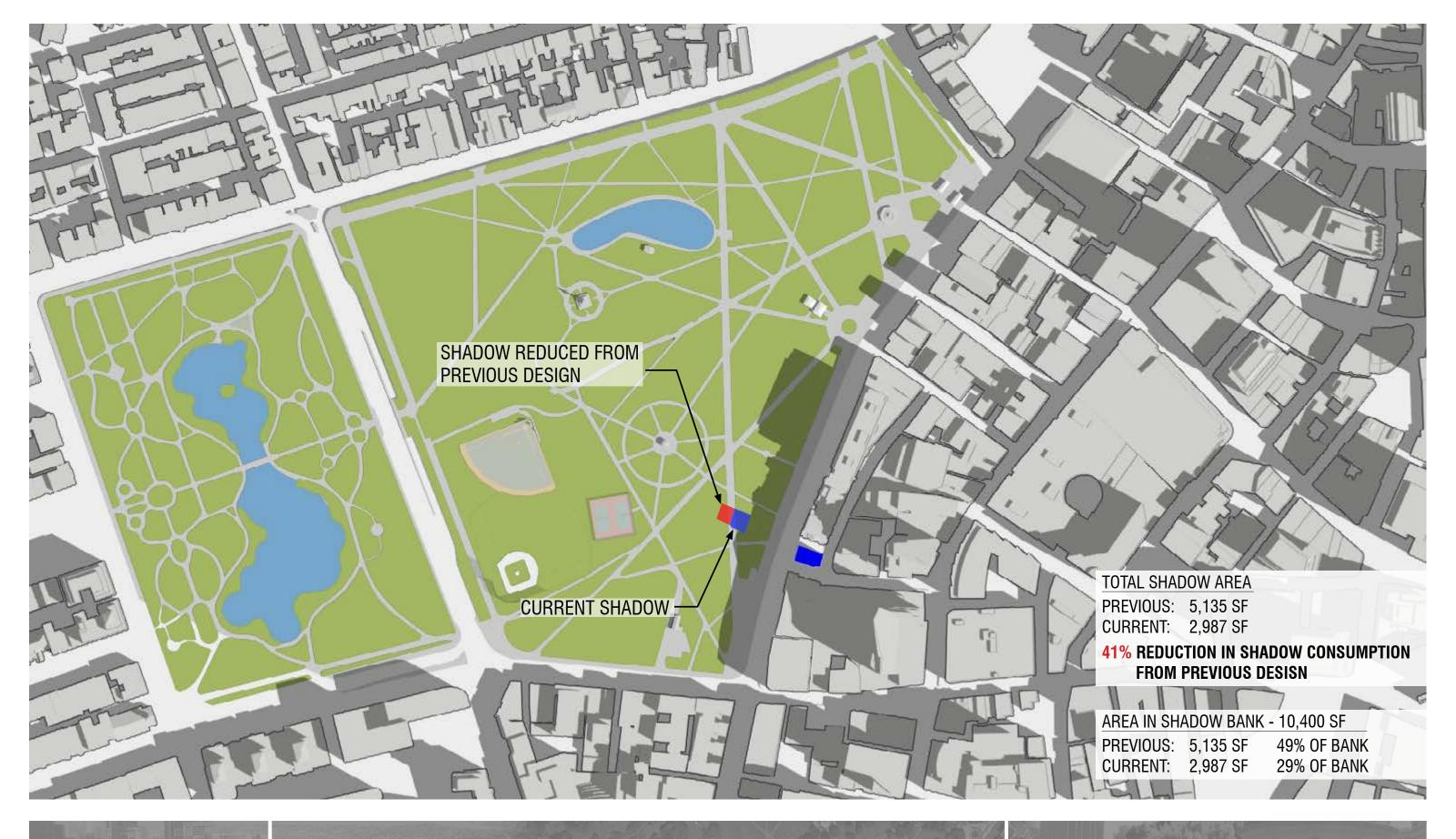


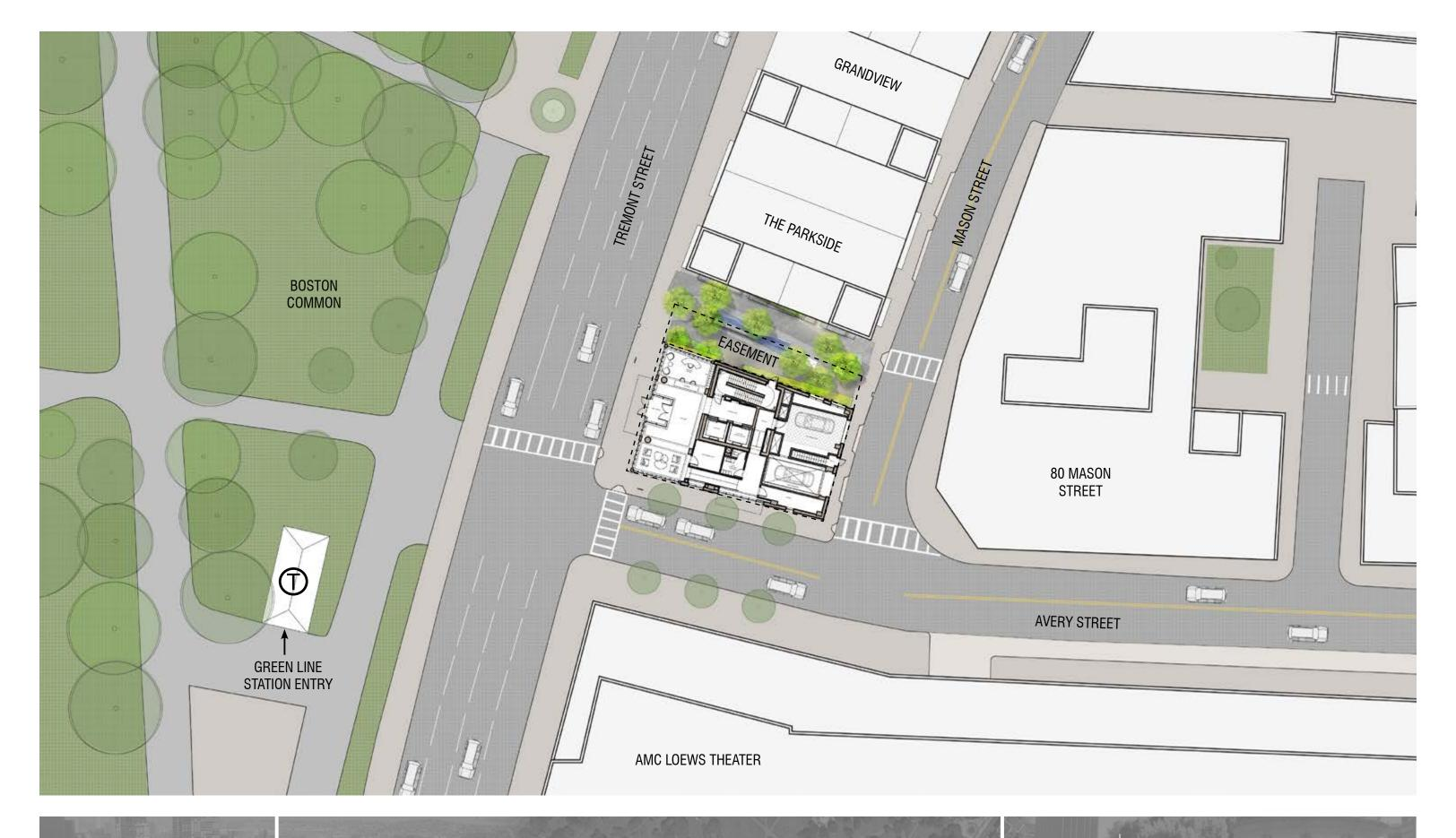












171 TREMONT

SITE PLAN

ELKUS MANFREDI ARCHITECTS

## **Project Mode Split**

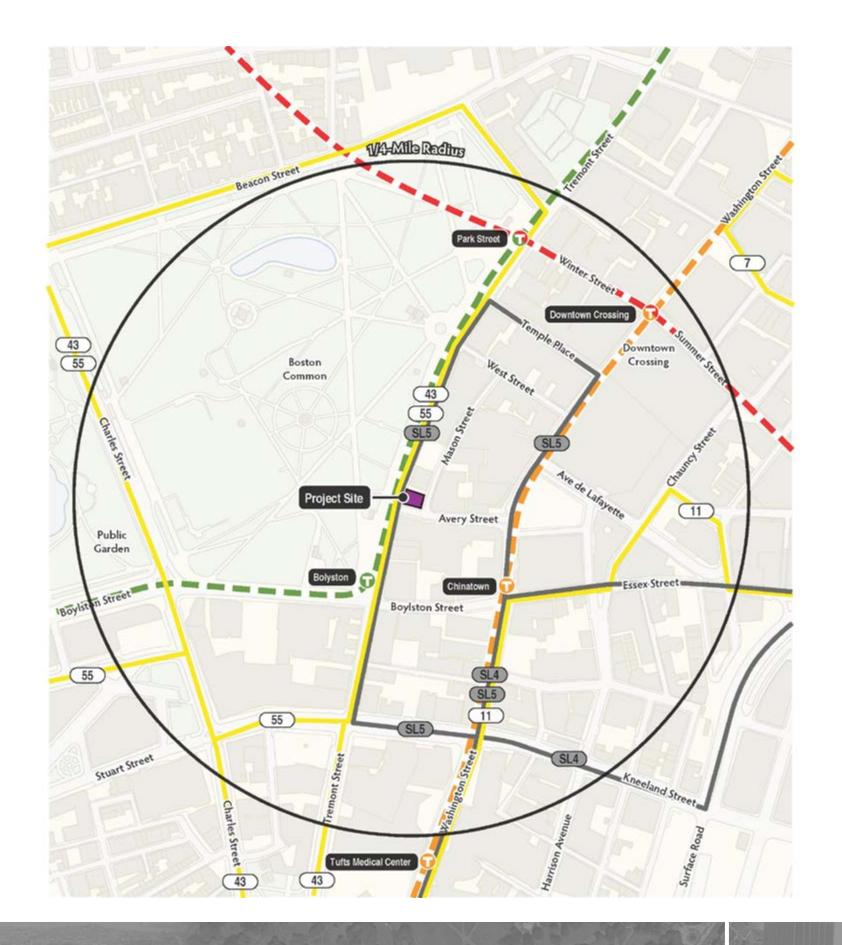
## Mode

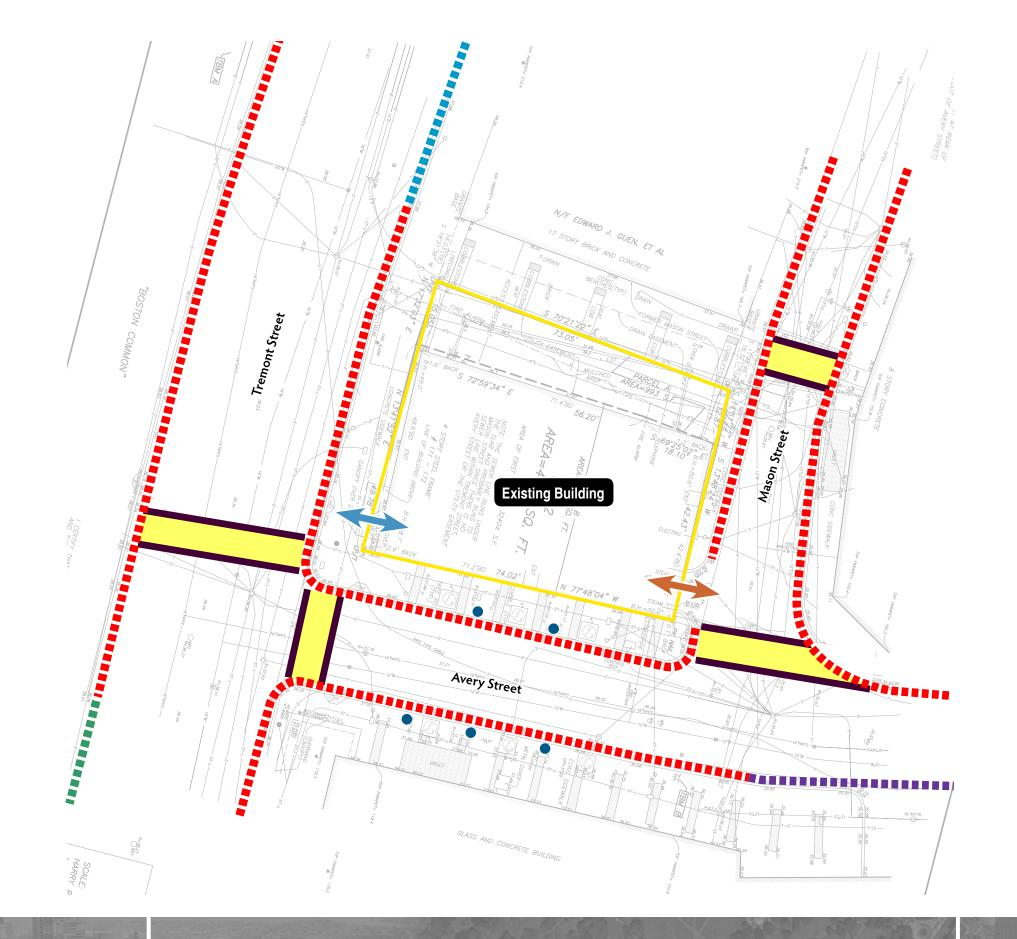
Automobile	28%
Transit	30%
Walk/Bike/Other	42%

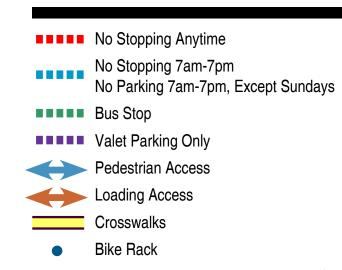
Source: BTD Area 2 Daily Mode Share Data

## **Project Trip Generation by Mode**

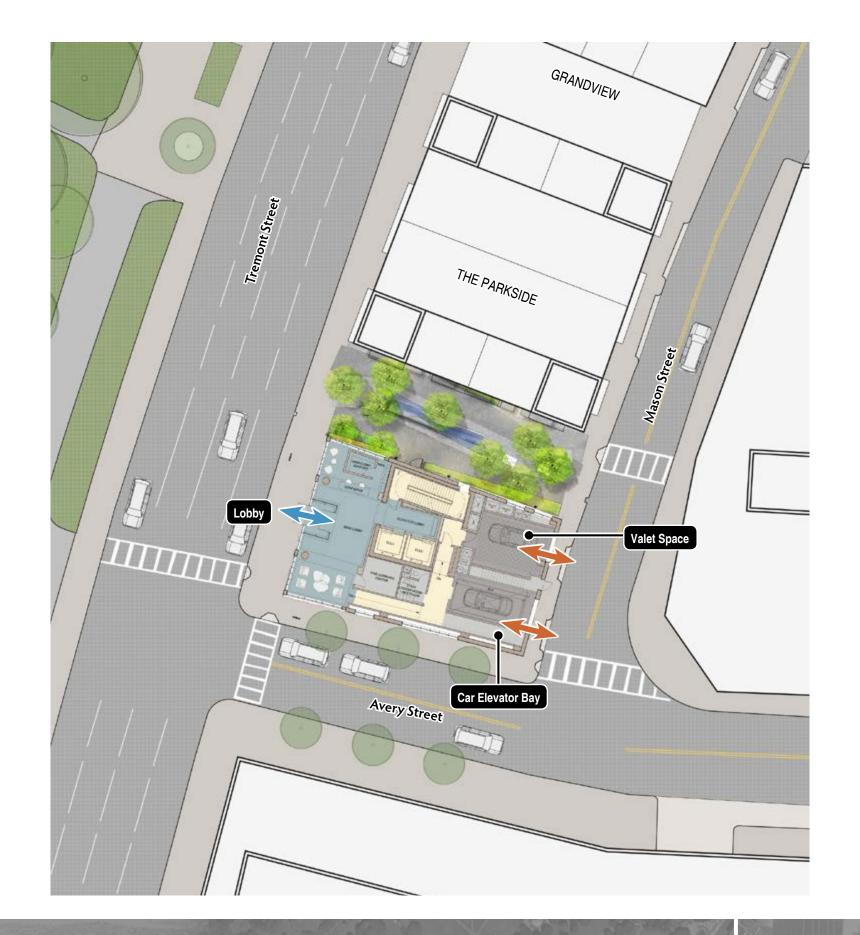
	Walk/					
	Person	Transit	Bicycle/	Trips by		Vehicle
	Trips	Trips	Other Trips	Vehicle	AVO	Trips
Morning Peak Hour						
In	3	1	1	1	1.09	1
Out	9	3	4	3	1.09	2
Total	12	4	5	4		3
Evening Peak Hour						
In	8	2	3	2	1.09	2
Out	5	1	2	1	1.09	1
Total	13	3	5	3		3
Weekday Daily						
In	60	18	25	17	1.09	15
Out	60	18	25	17	1.09	15
Total	120	36	50	34		30







**171 TREMONT** 

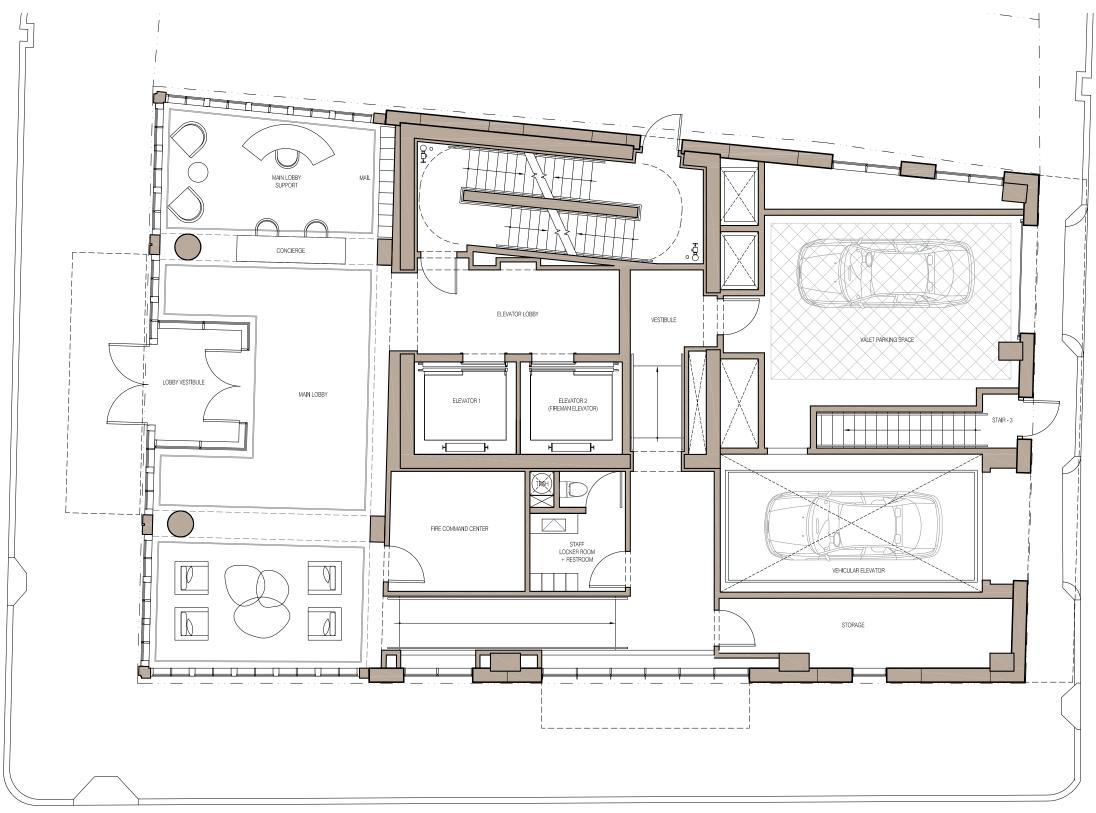




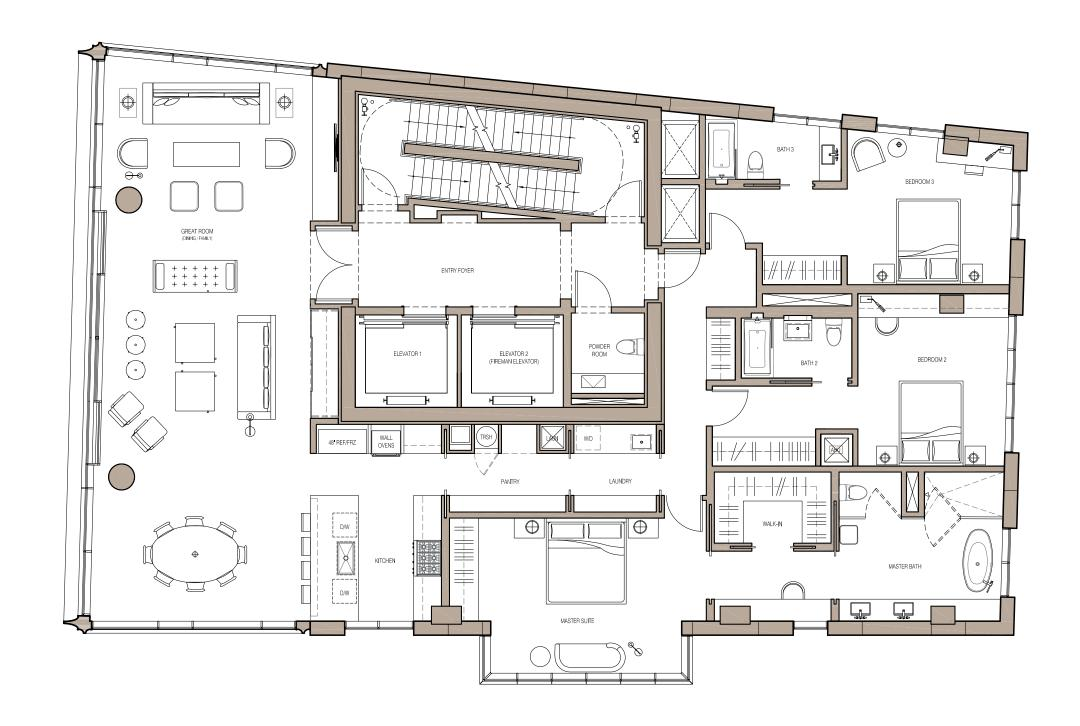


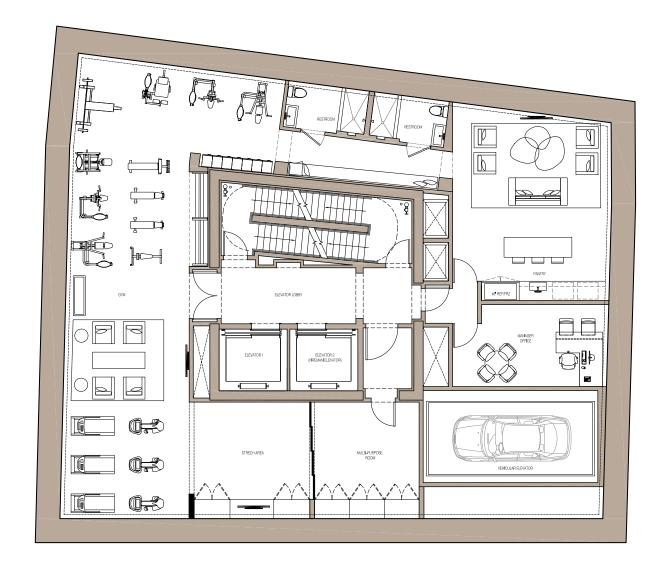
LOADING PLAN

ELKUS MANFREDI ARCHITECTS



**AVERY STREET** 





TYPICAL AMENITY LEVEL

TYPICAL PARKING LEVEL

