#### **KPMB** ARCHITECTS

### **PROJECT REVIEW**



**KPMB Architects, Inc.** 

Bruce Kuwabara
Partner



Marianne McKenna Partner



Luigi LaRocca Principal-in-Charge



Paulo Rocha Principal



**Greenberg Consultants, Inc.** 

**Ken Greenberg**Principal
Urban Designer

### **BU Team Meeting Attendees**

#### **Owner's Project Team**

Walt Meissner

Project Executive & Associate VP Operations

Paul Rinaldi

Assistant VP Planning & Design

#### **BU Government & Community Affairs**

Jake Sullivan

Vice President, Government & Community Affairs

Ken Ryan

Director of City Relations

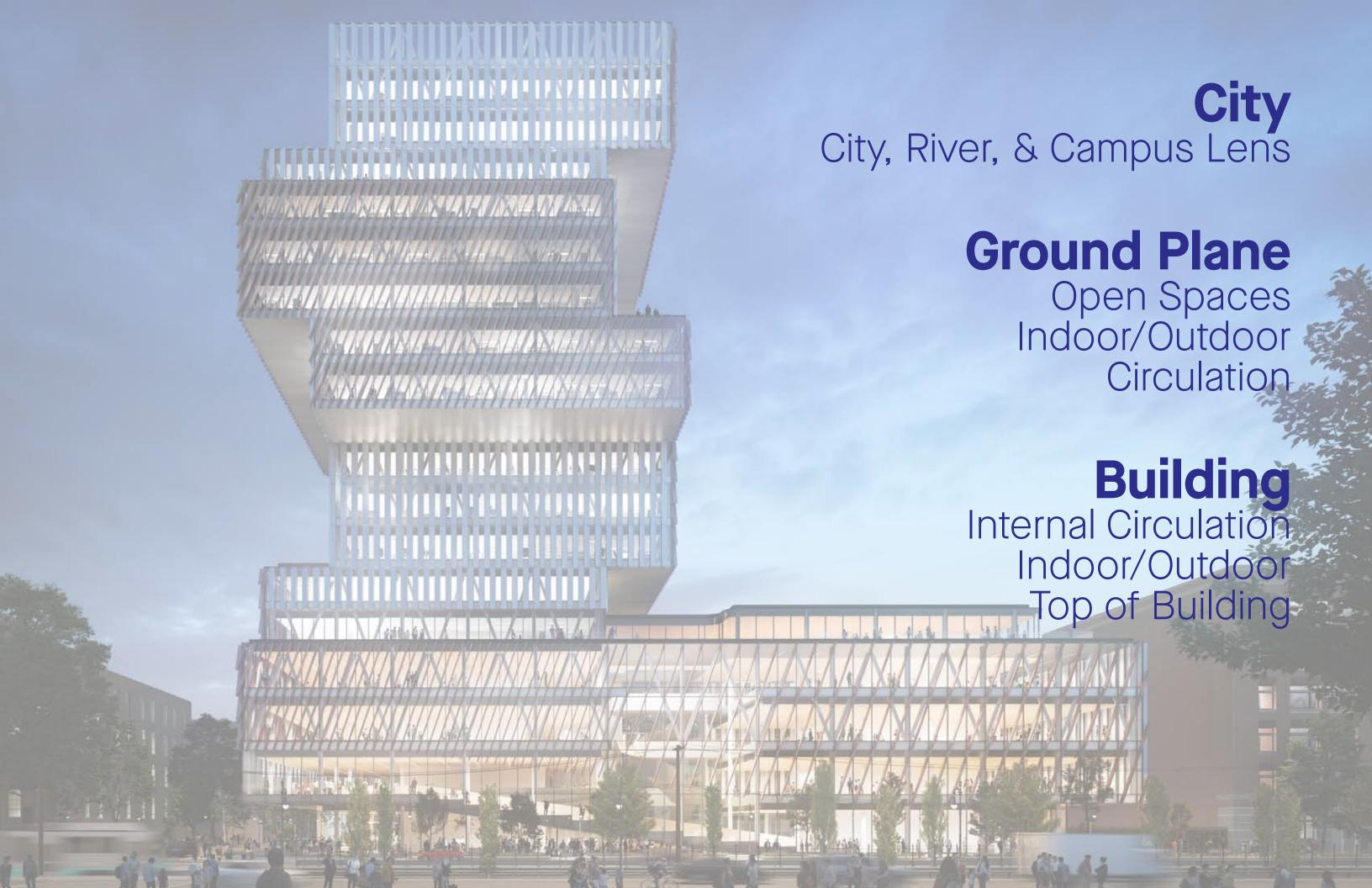
#### Fort Point Associates, Inc. (Permit Consultants)

Jamie Fay


President

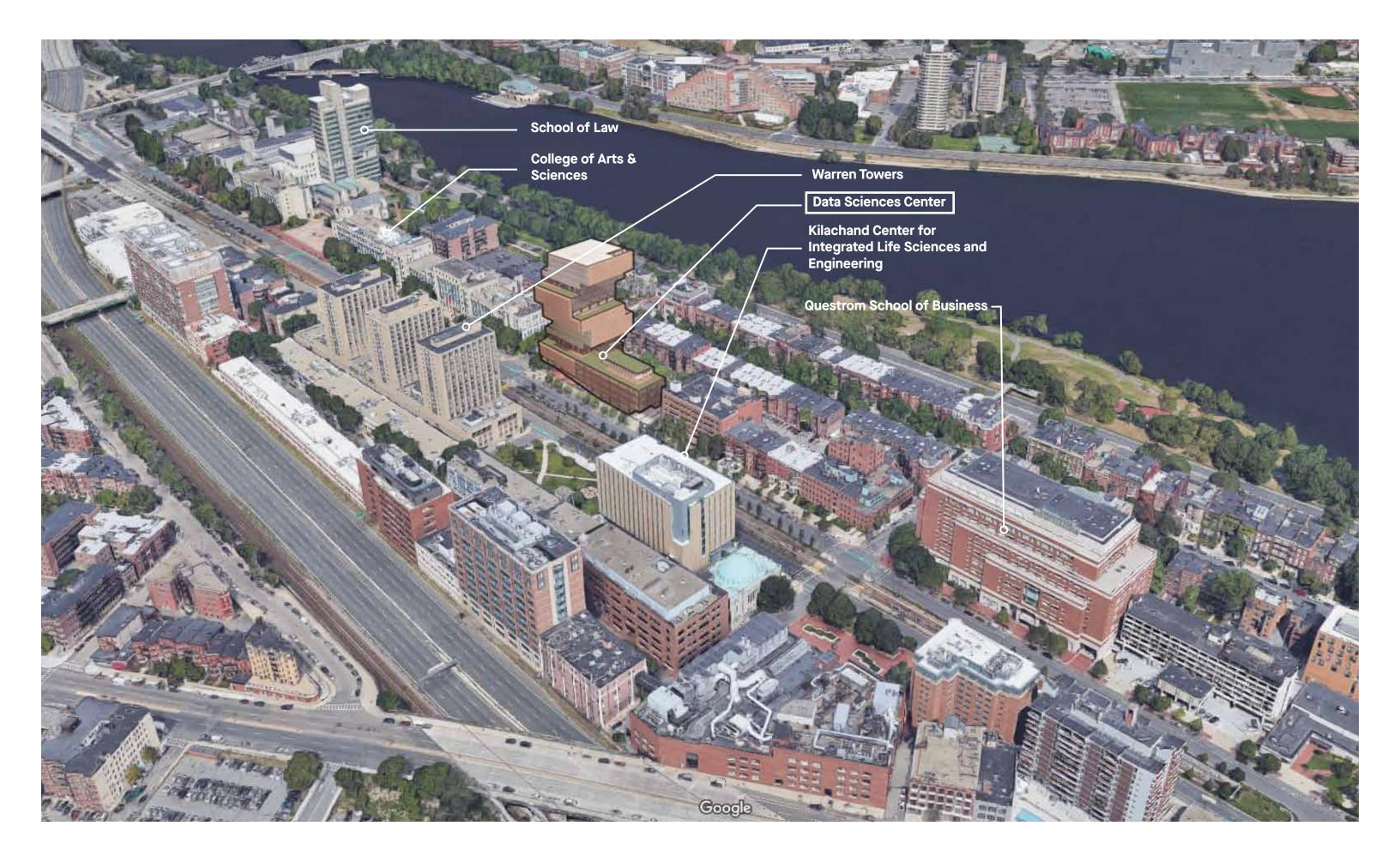
Judith Kohn

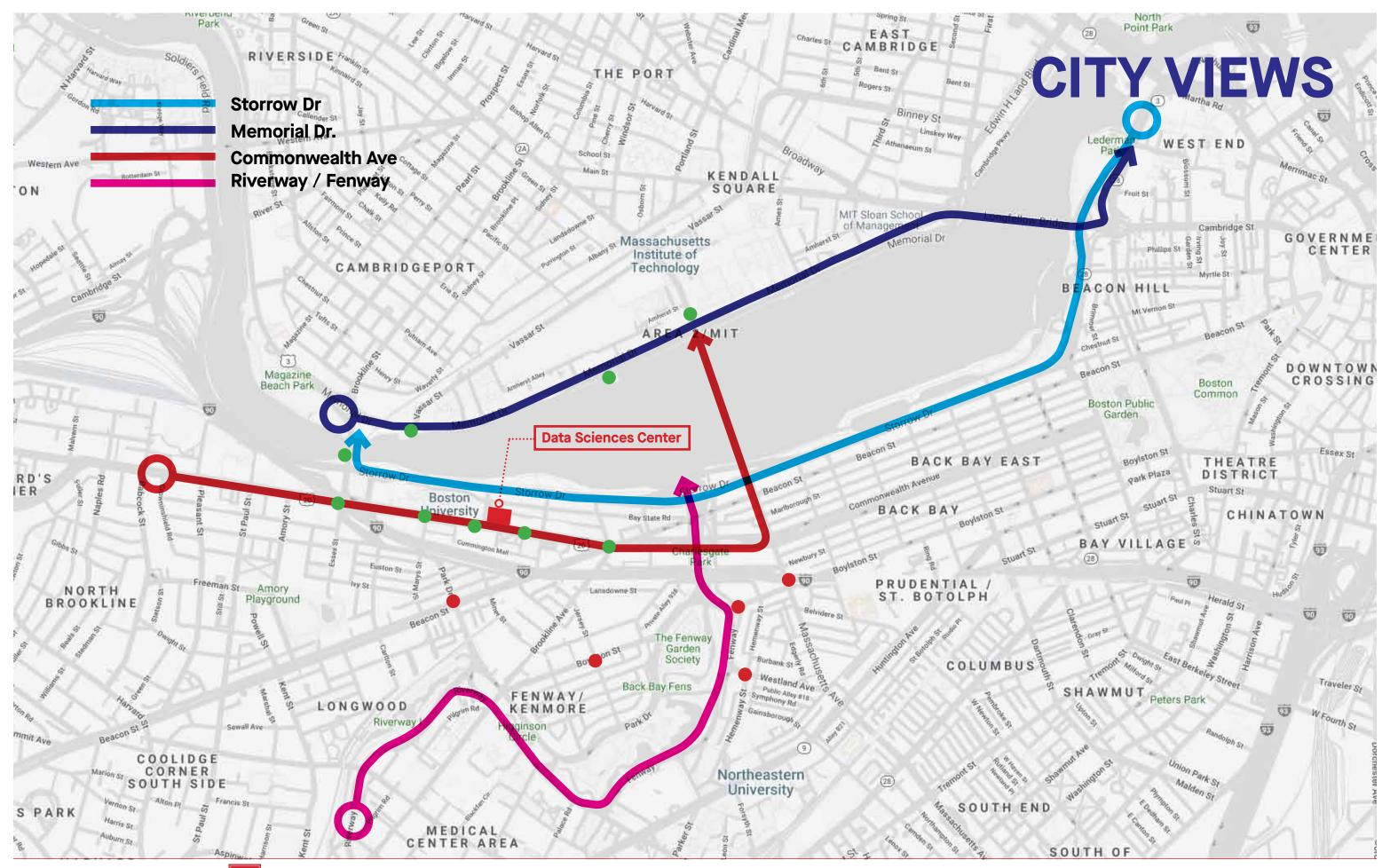
Vice President




# City City, River, & Campus Lens




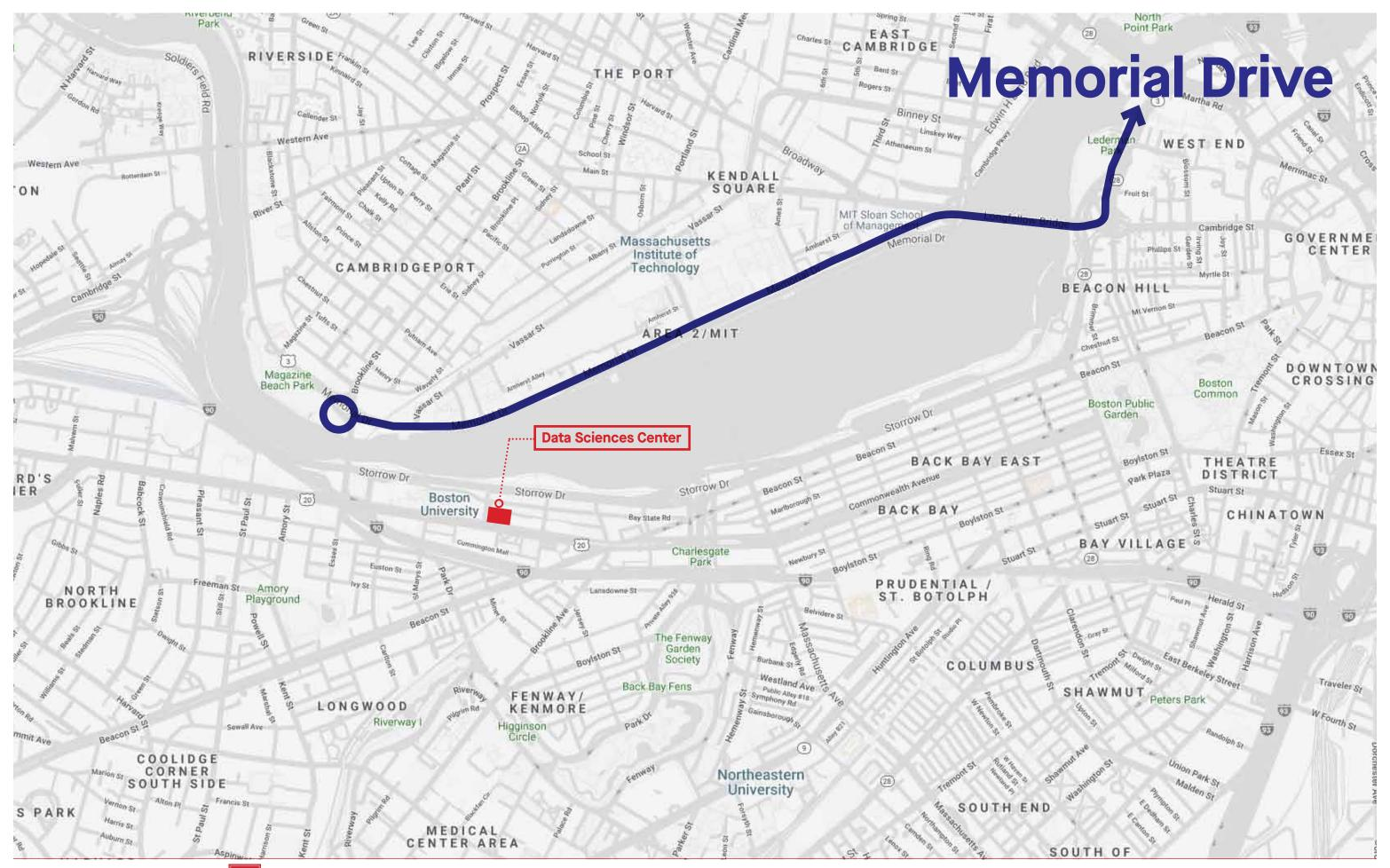








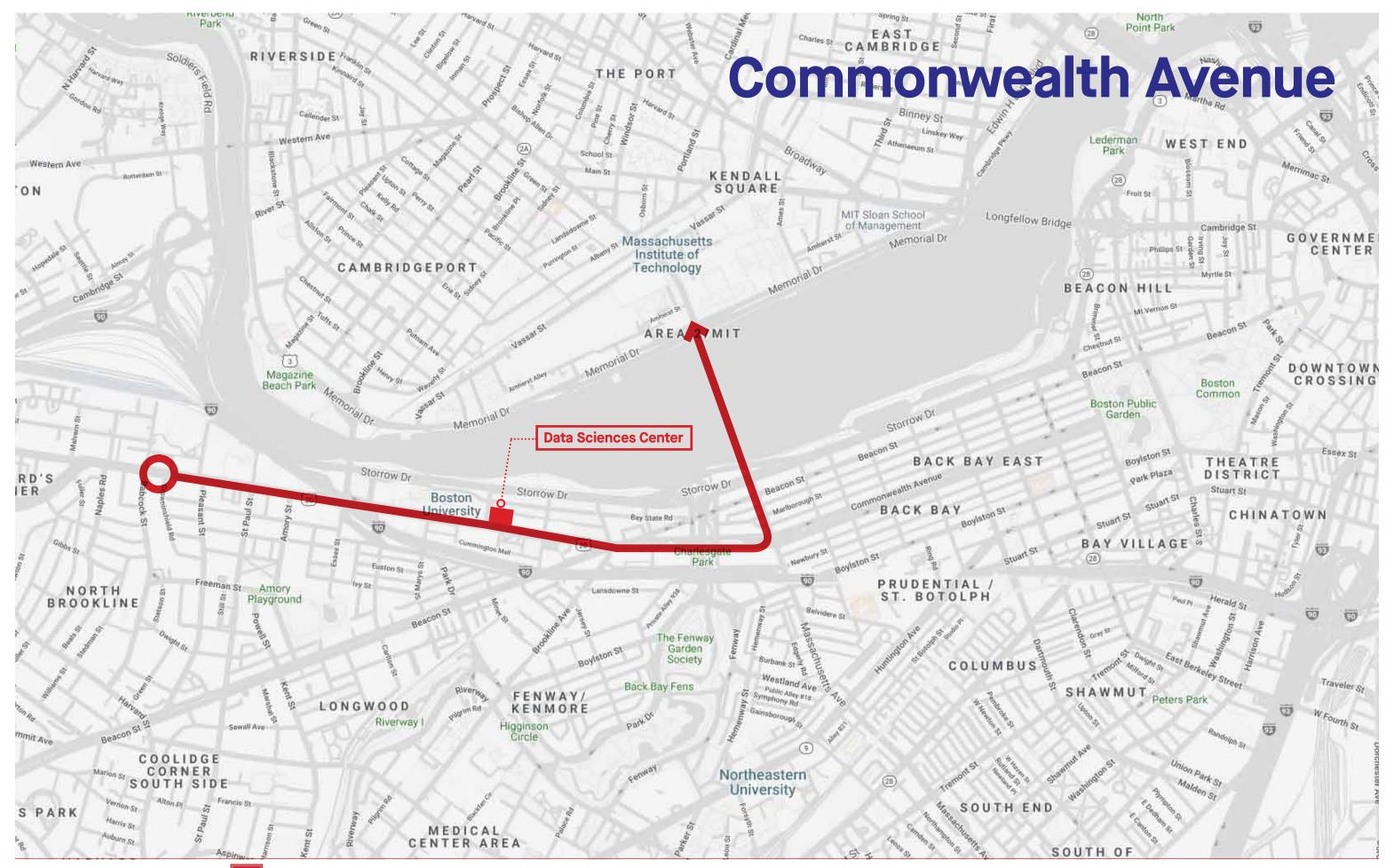


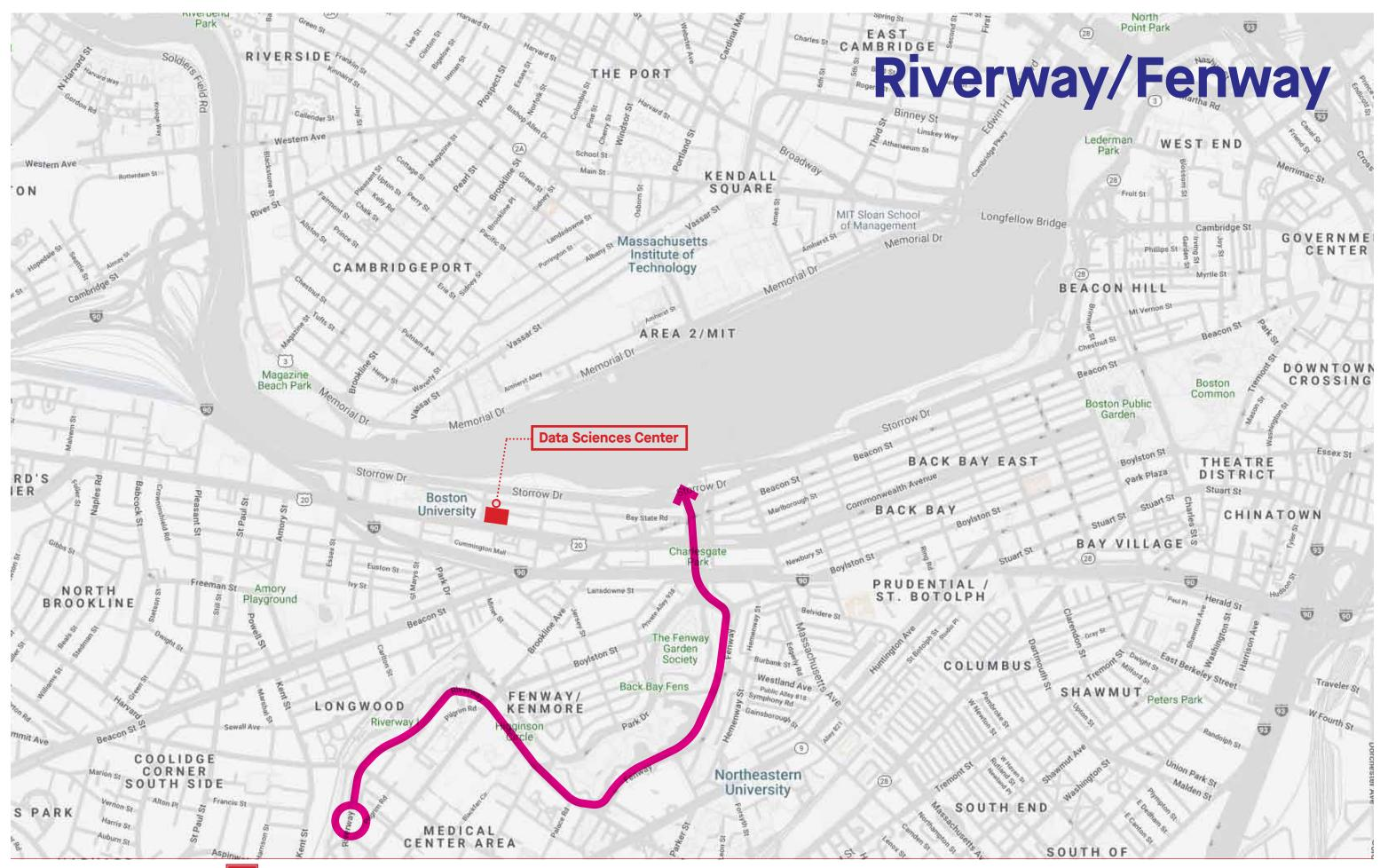


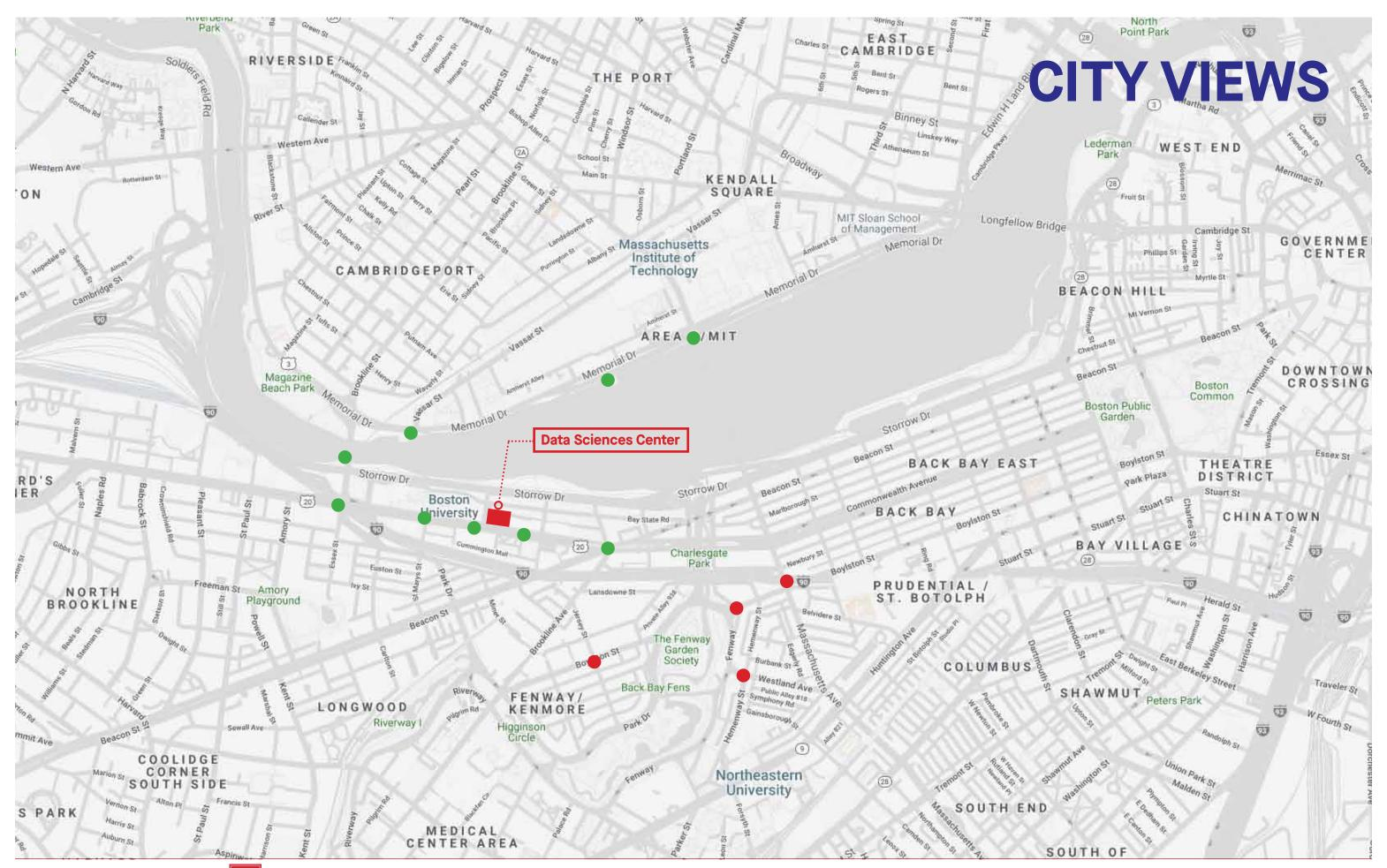













## Data Sciences Center City Views



View from Westland Avenue and Hemenway Street



View from Park Drive and Beacon Street




View from Massachusetts Avenue and Boylston Street

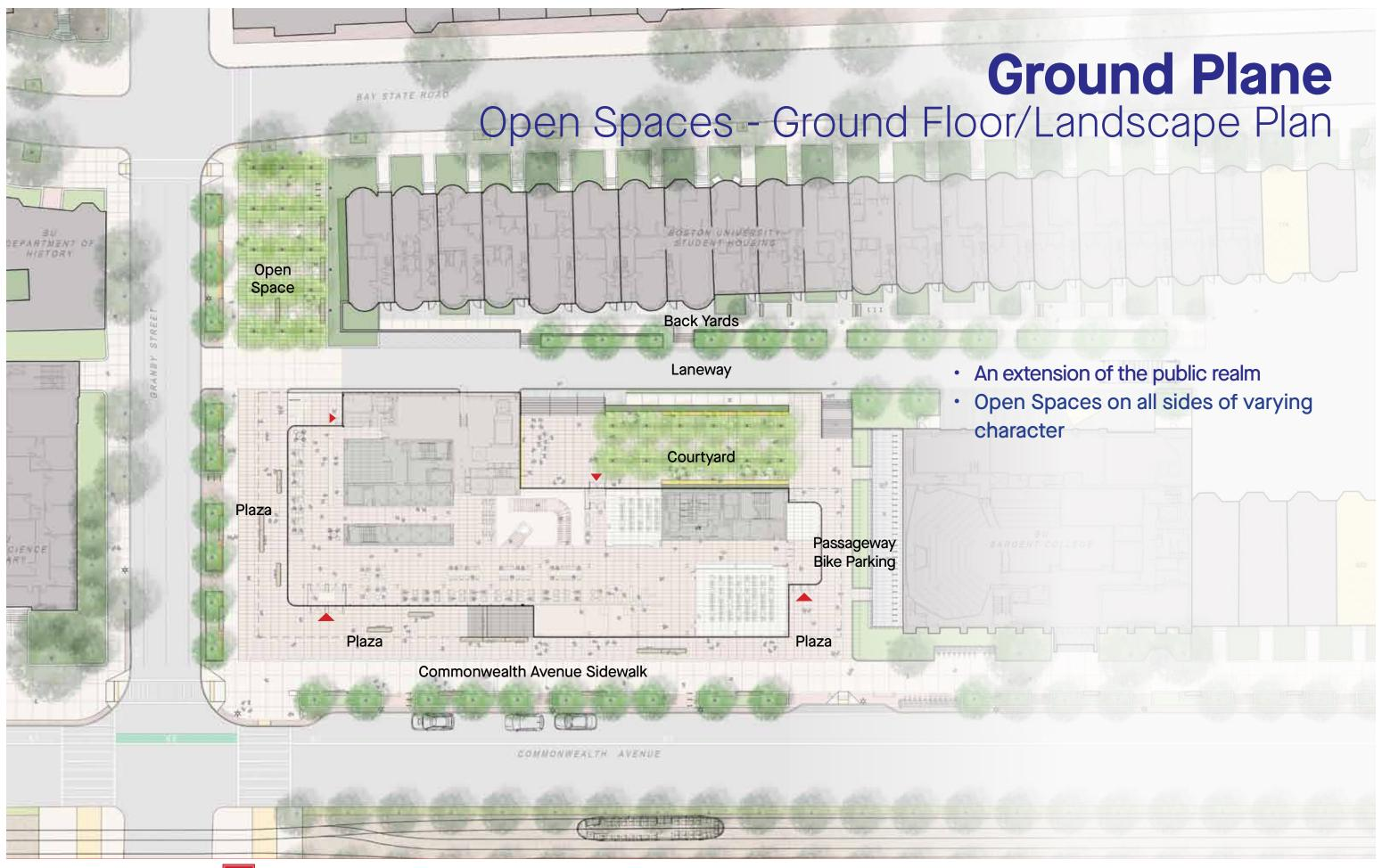


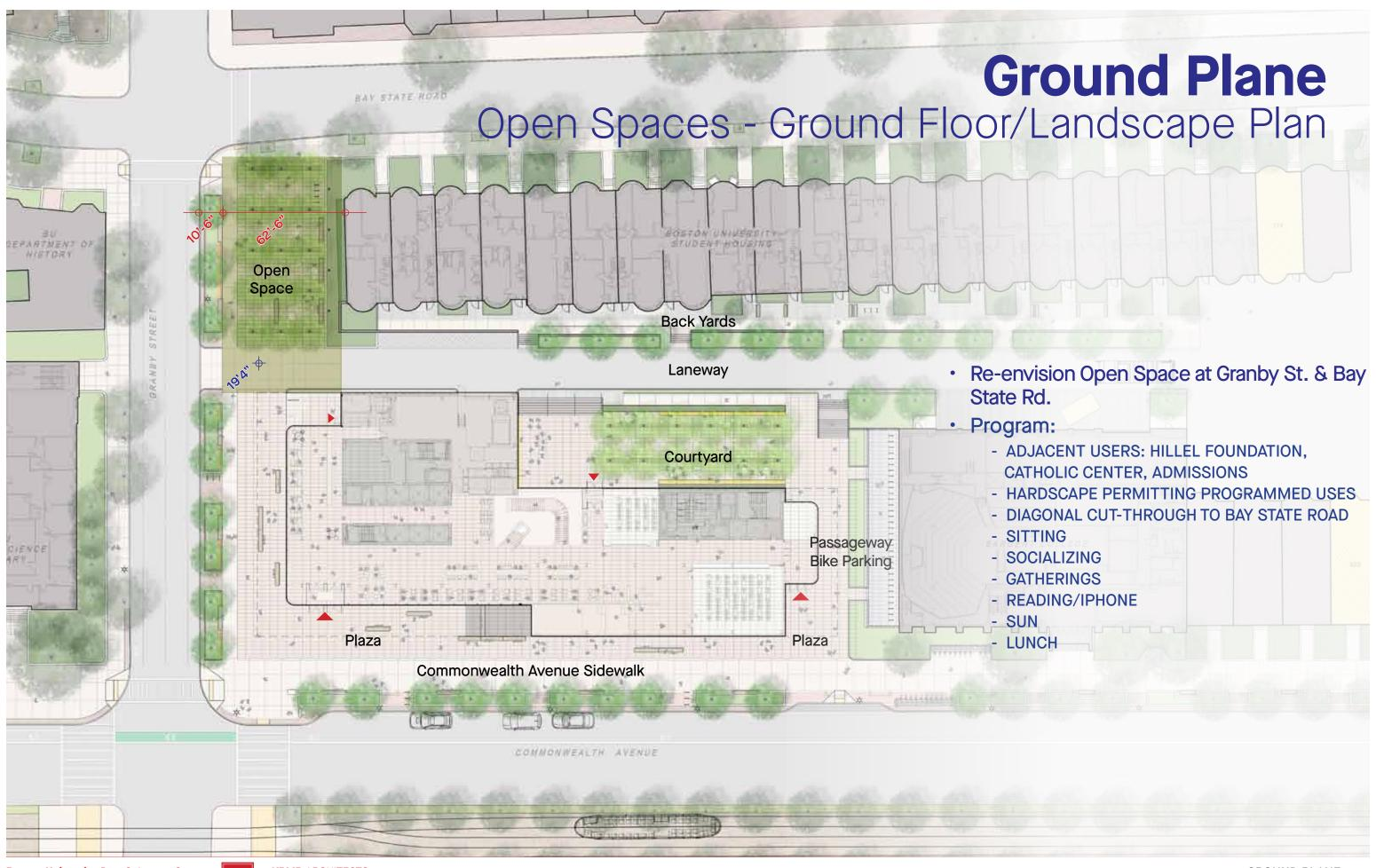
View Boylston Street and Fenway

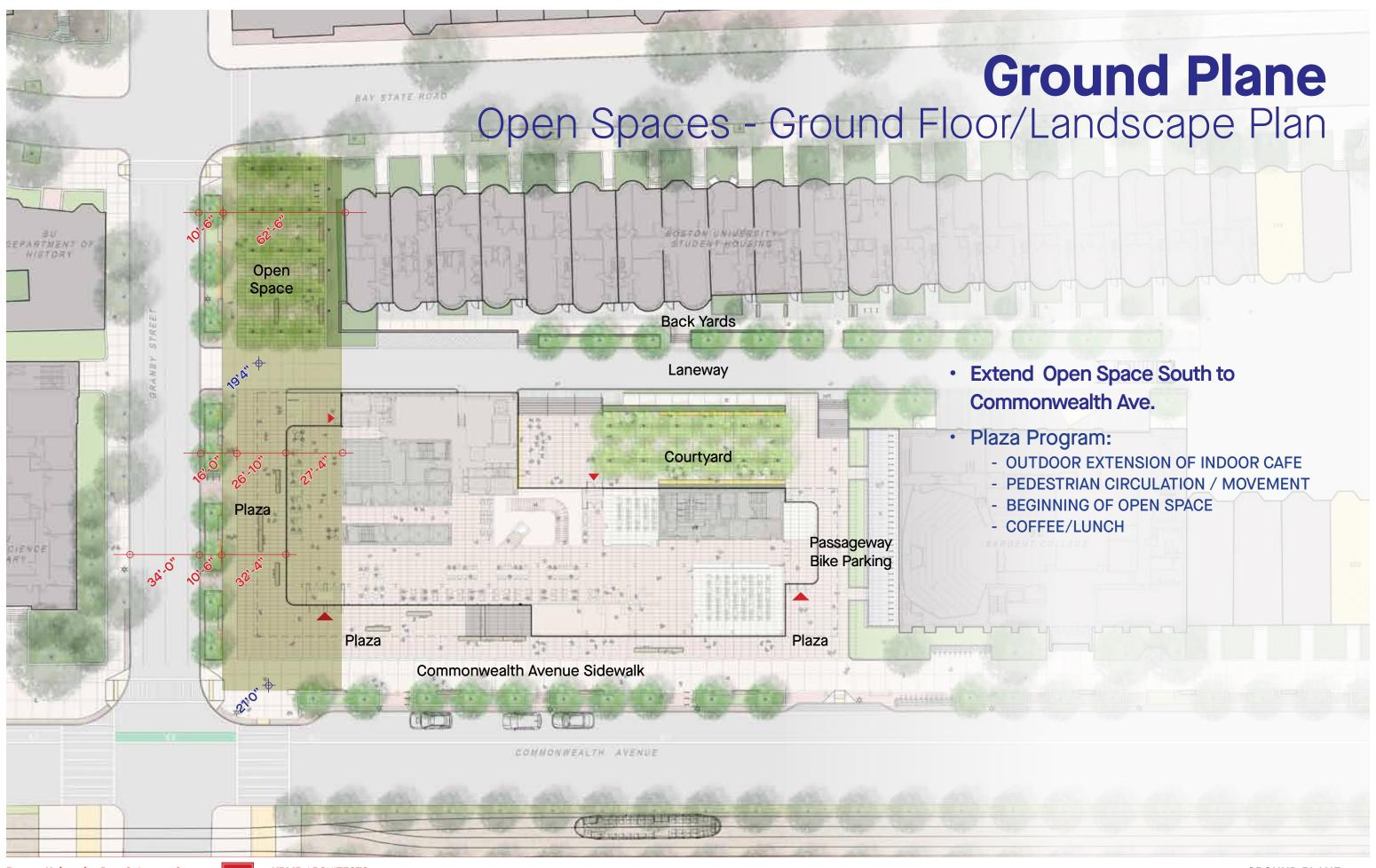
## **Ground Plane**

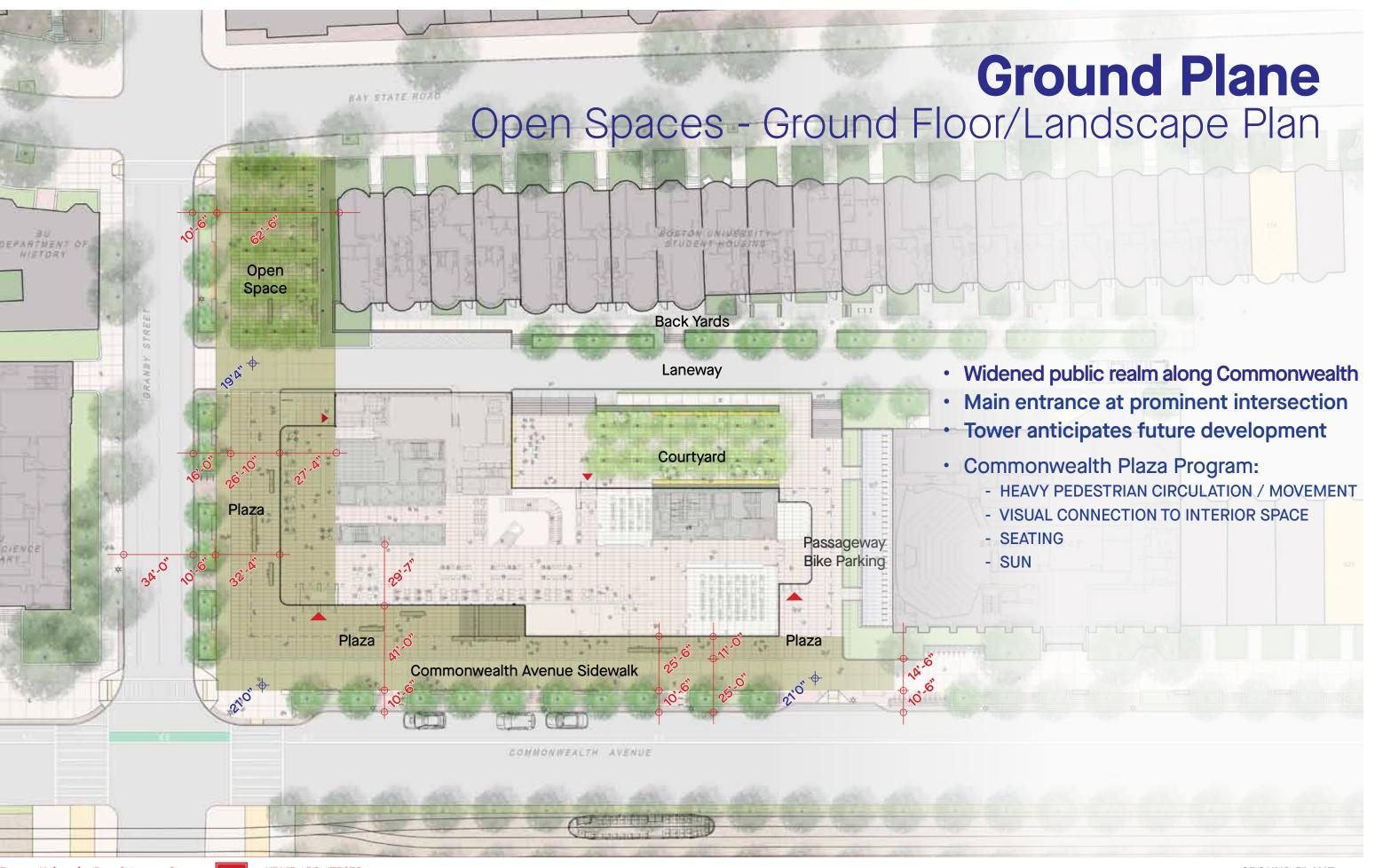
Open Spaces Indoor/Outdoor Circulation

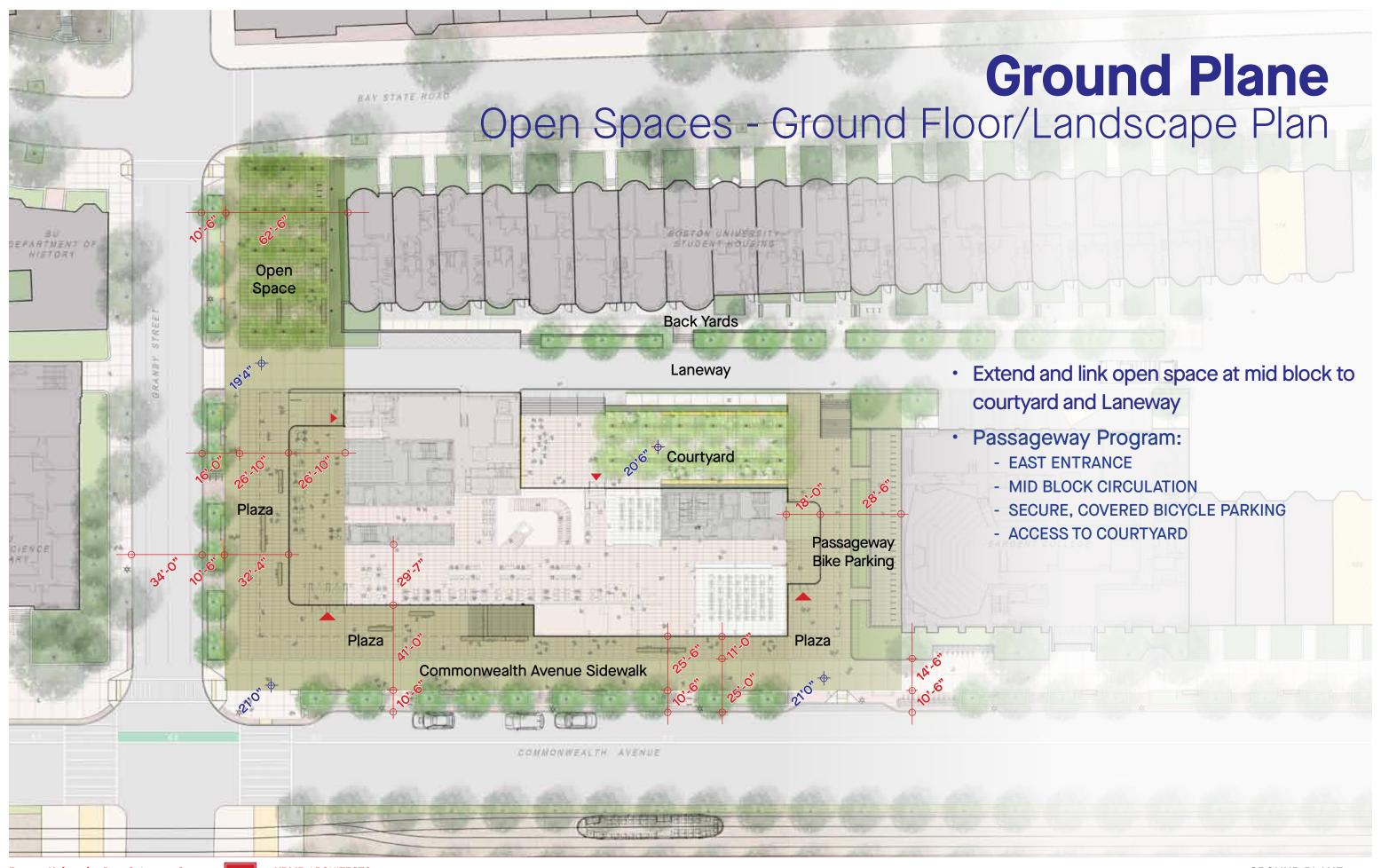


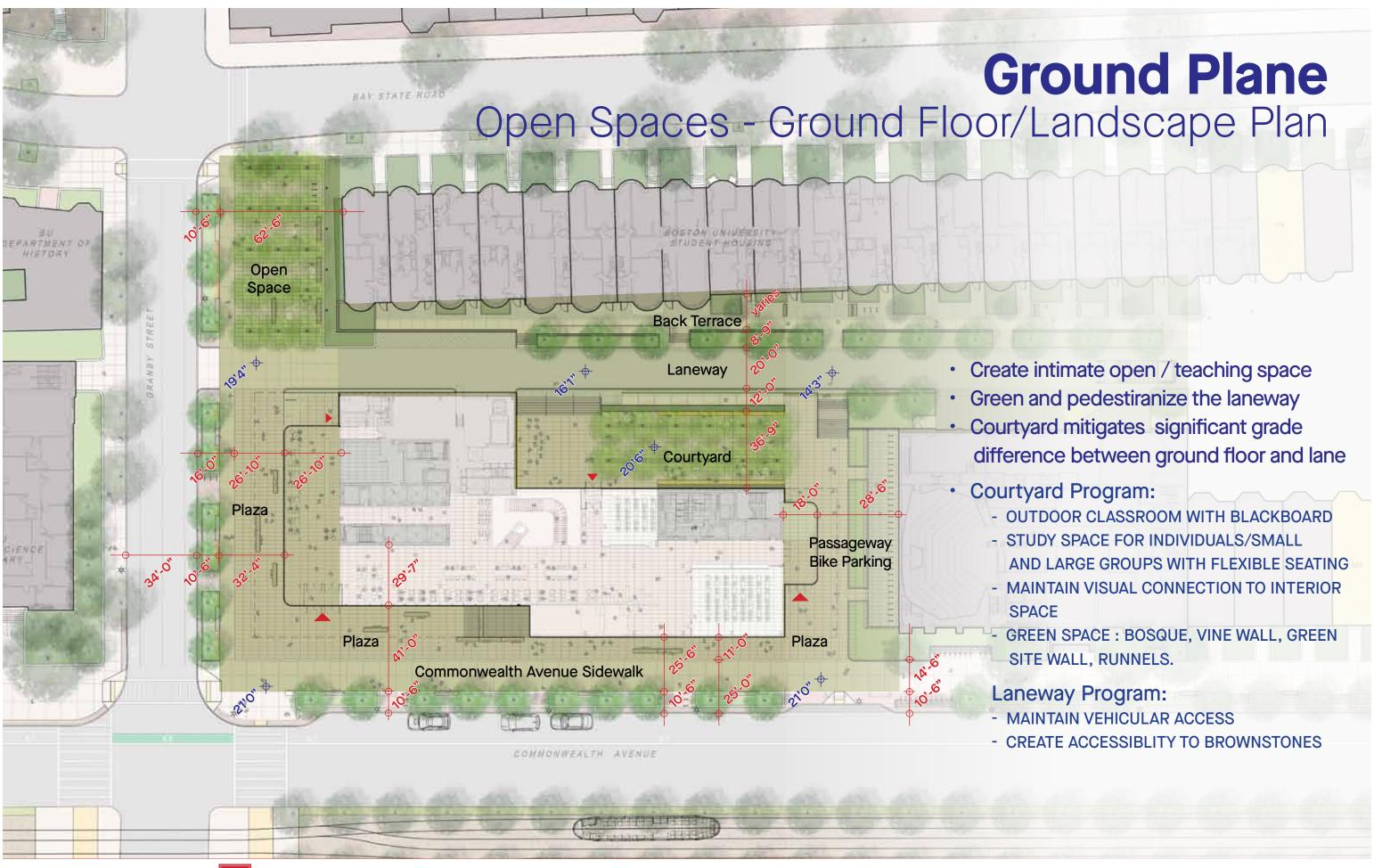





















Boston University Data Sciences Center

**KPMB** ARCHITECTS

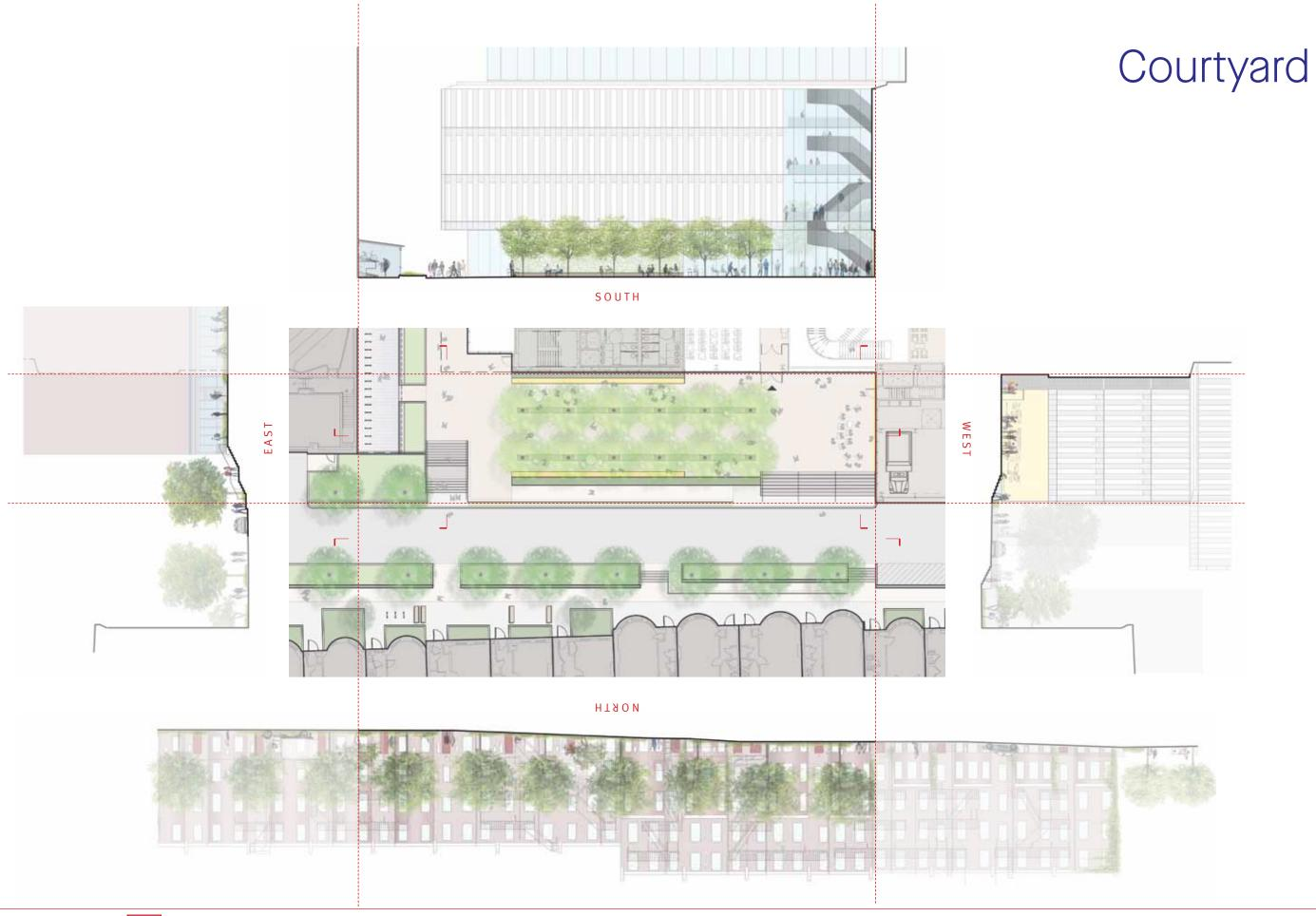












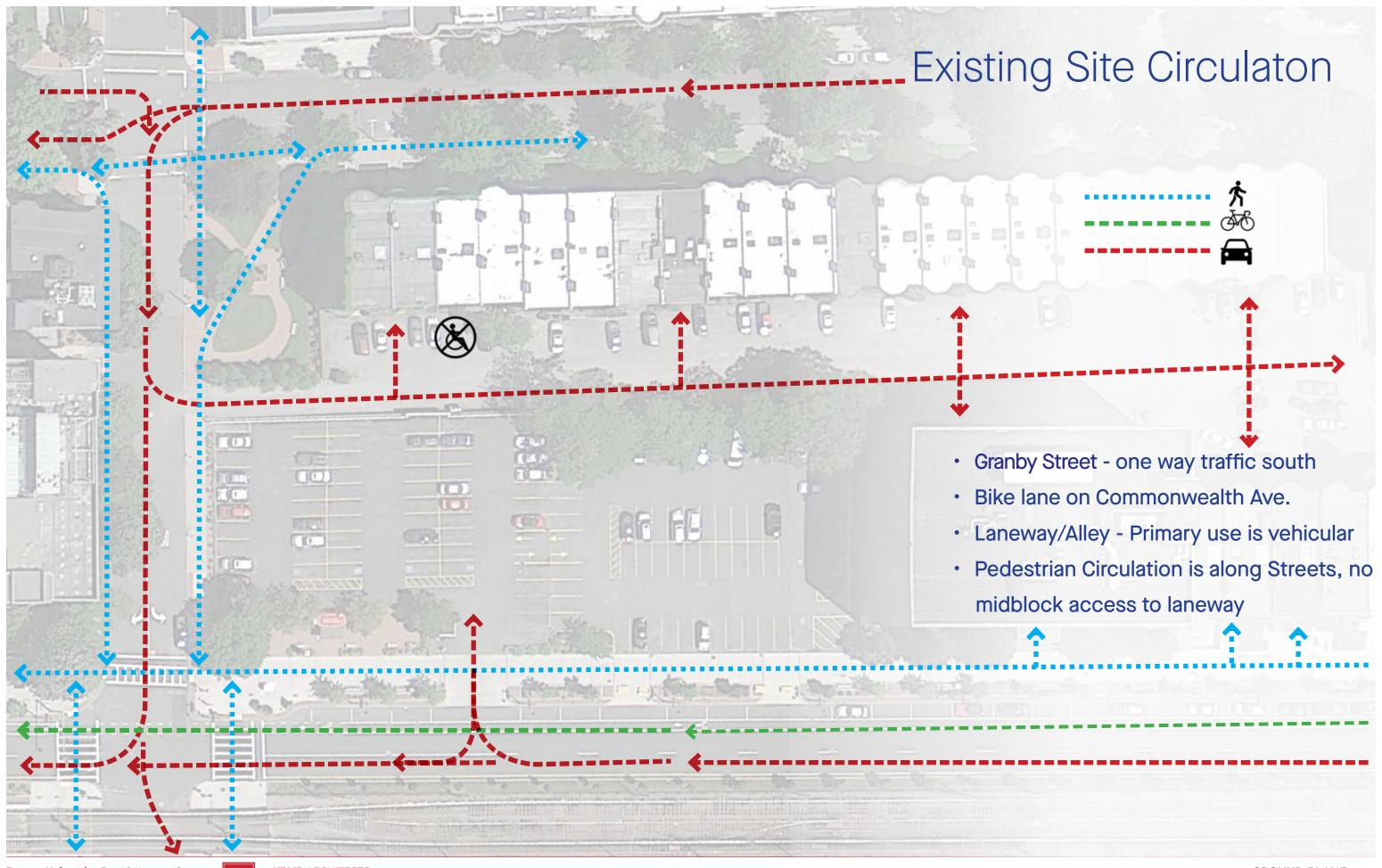


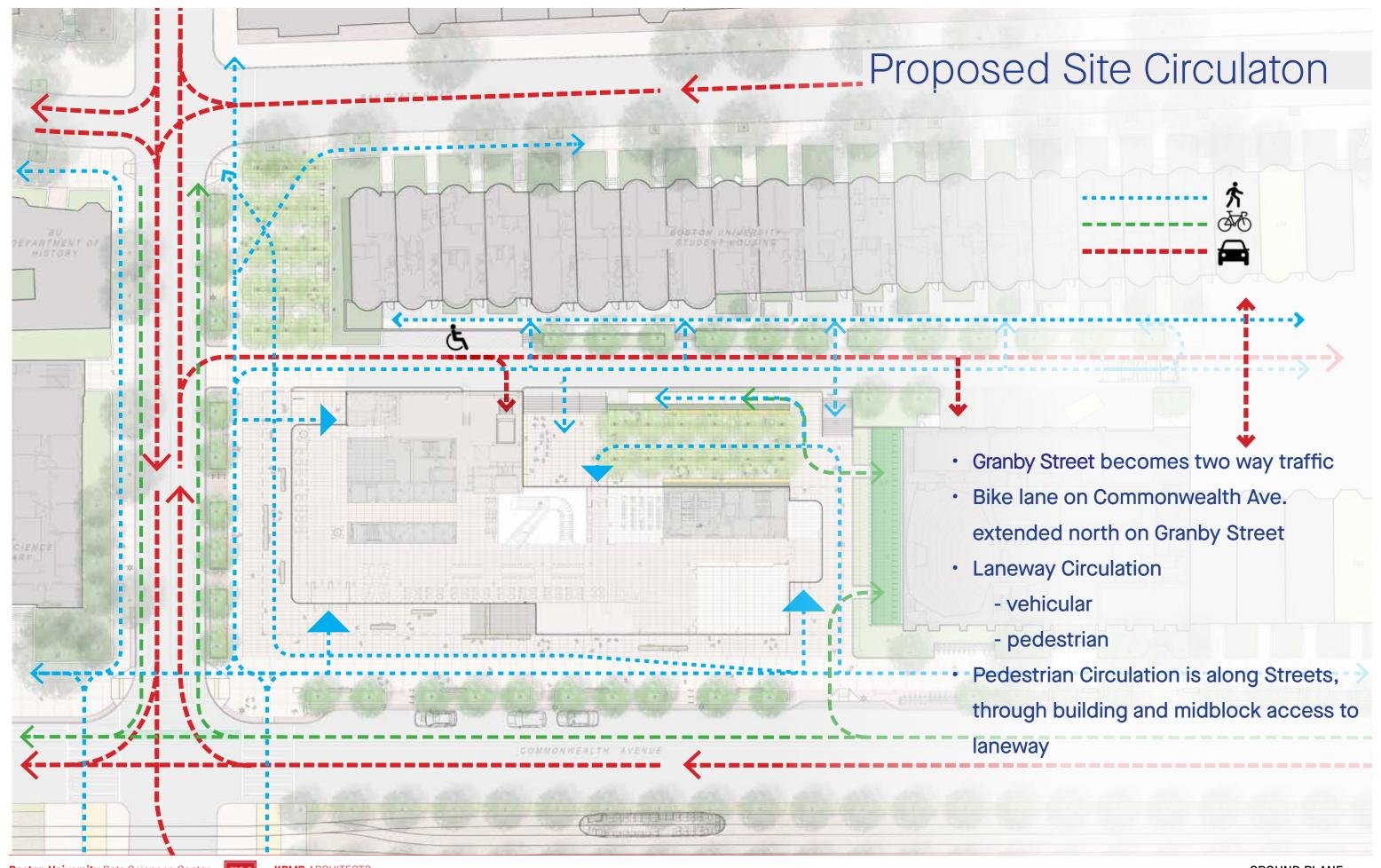


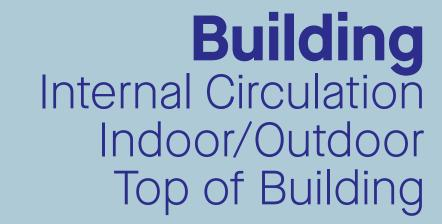





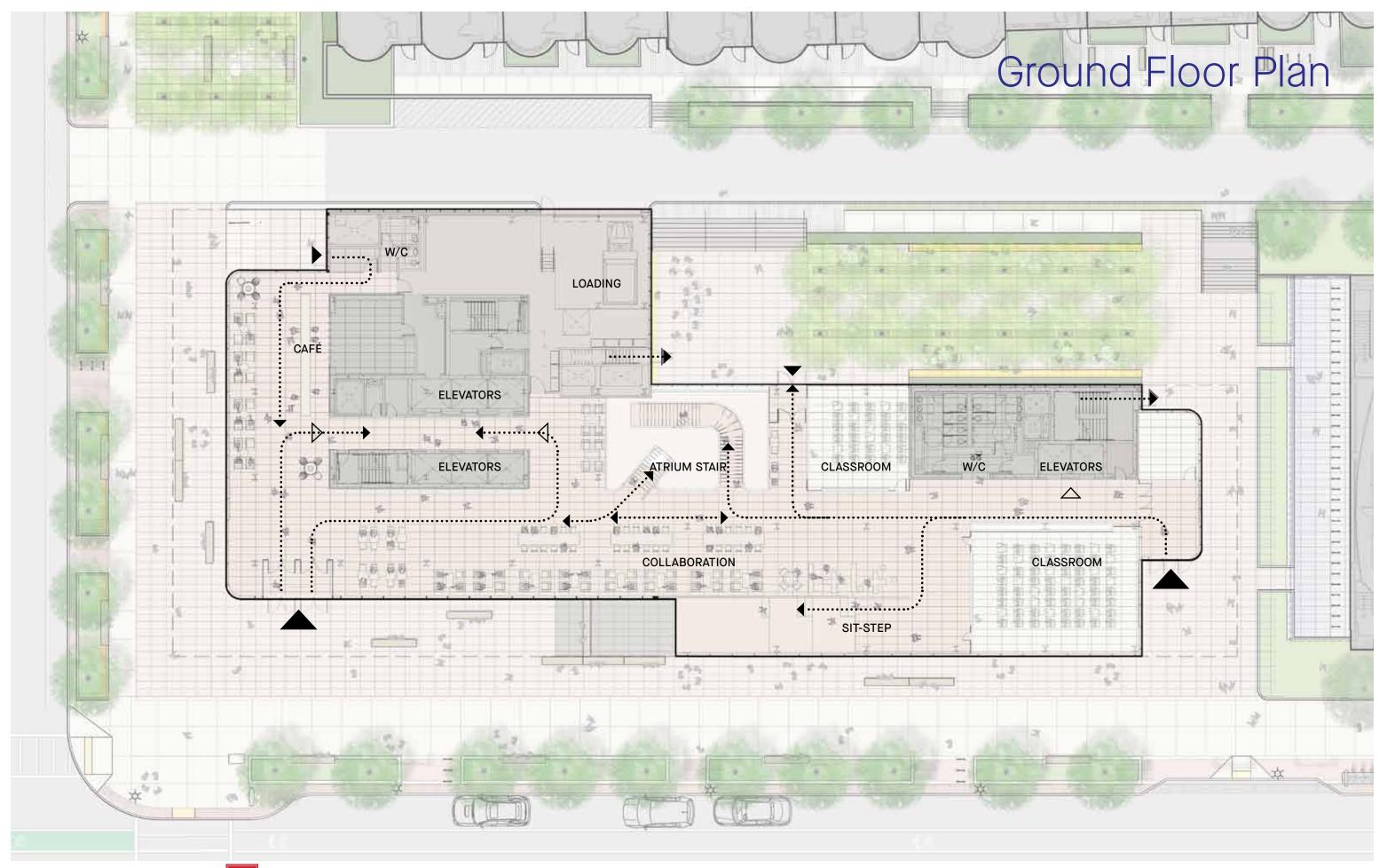








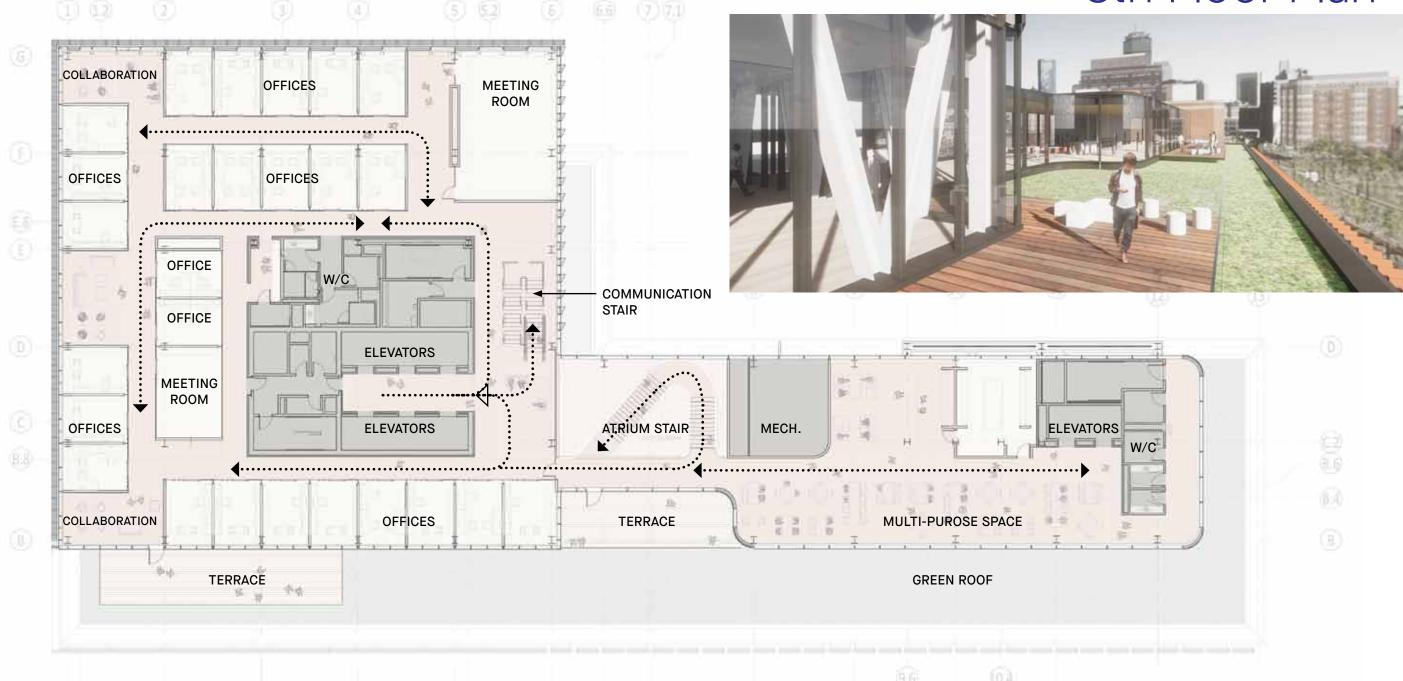






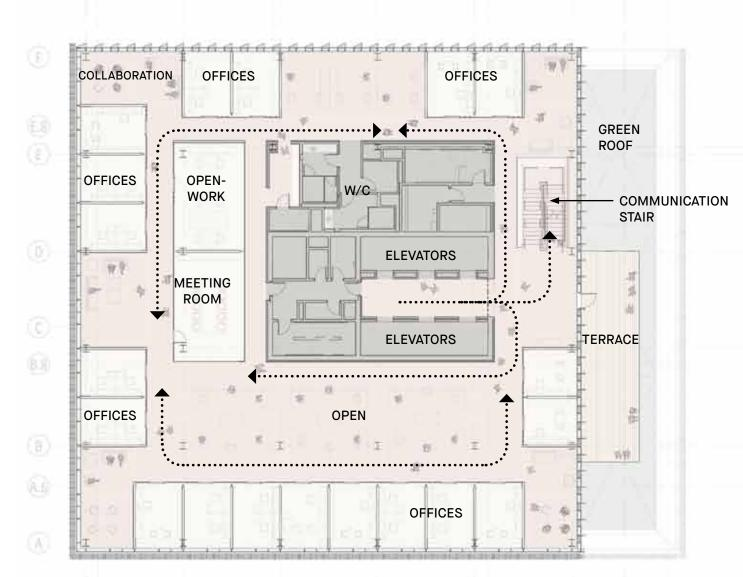


### 5th Floor Plan



**Boston University** Data Sciences Center

### 12th Floor Plan





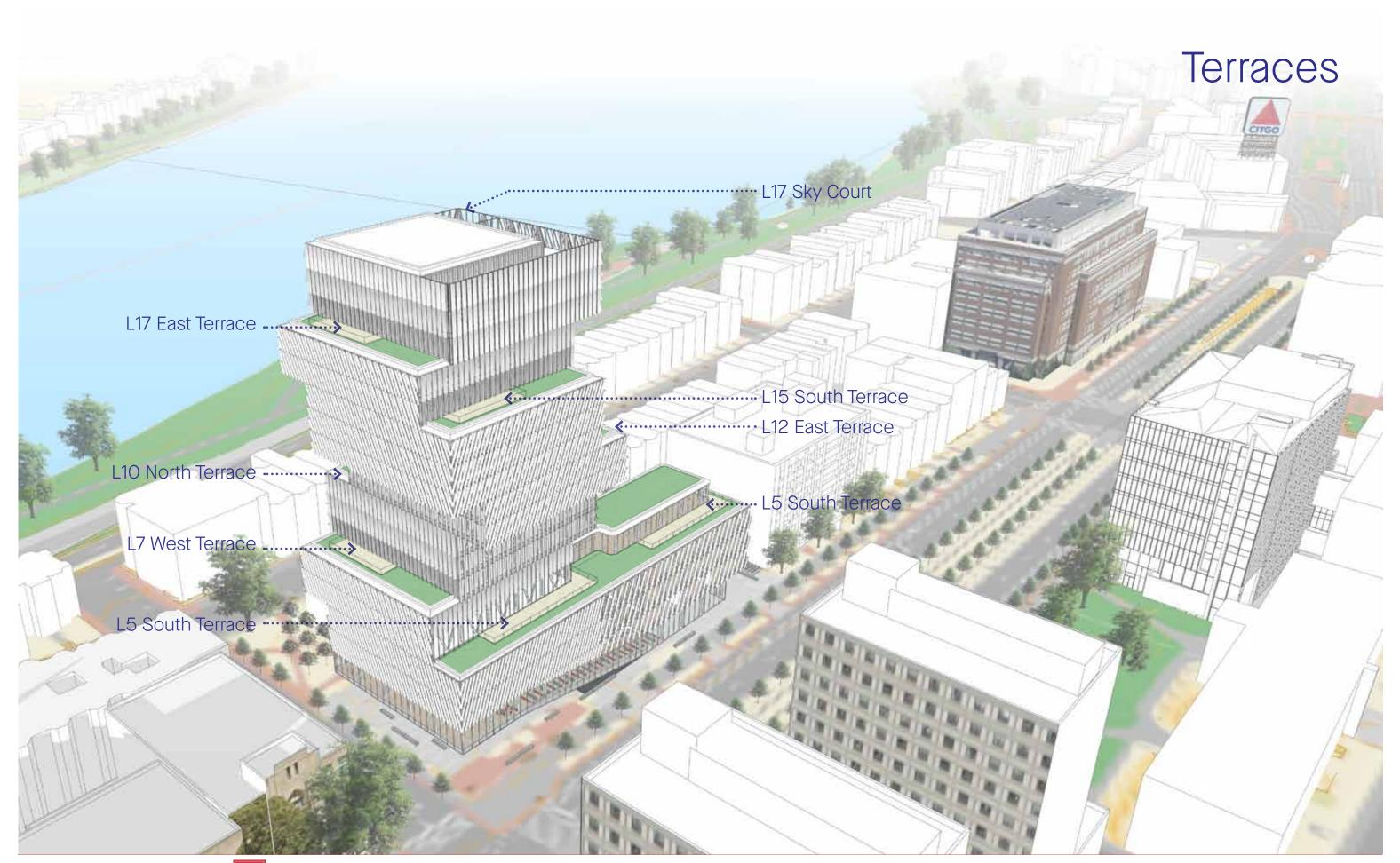
- · Collaboration Spaces
- Vertical Campus
- Connectivity
- Modular Rooms
- · Walkable Floorplate











## Terraces





LO7 Terrace looking North to the Charles River and Cambridge




George Brown College \_ Toronto



L10 Terrace looking Northeast to the Charles River and the City

Northwestern University \_ Kellog School of Management

# Soffit






University of Toronto \_ Rotman School of Management

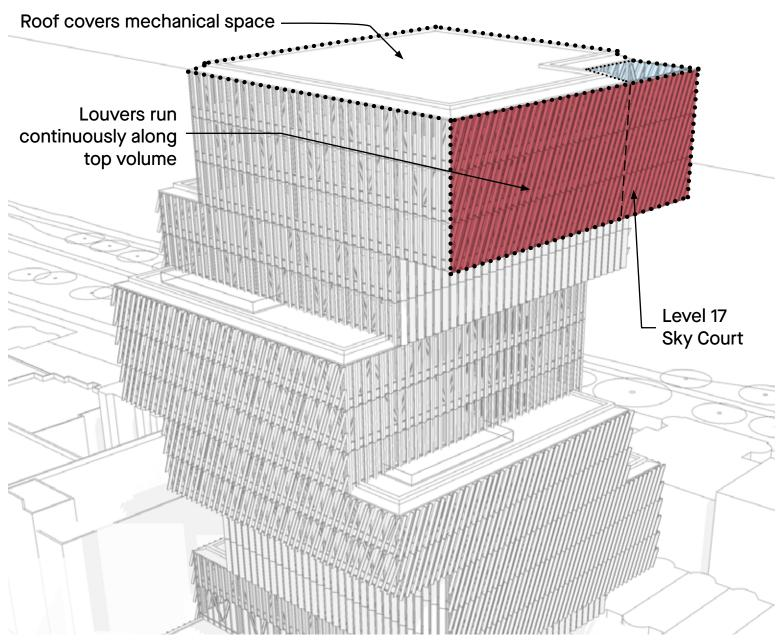
Remai Modern Museum \_ Saskatoon



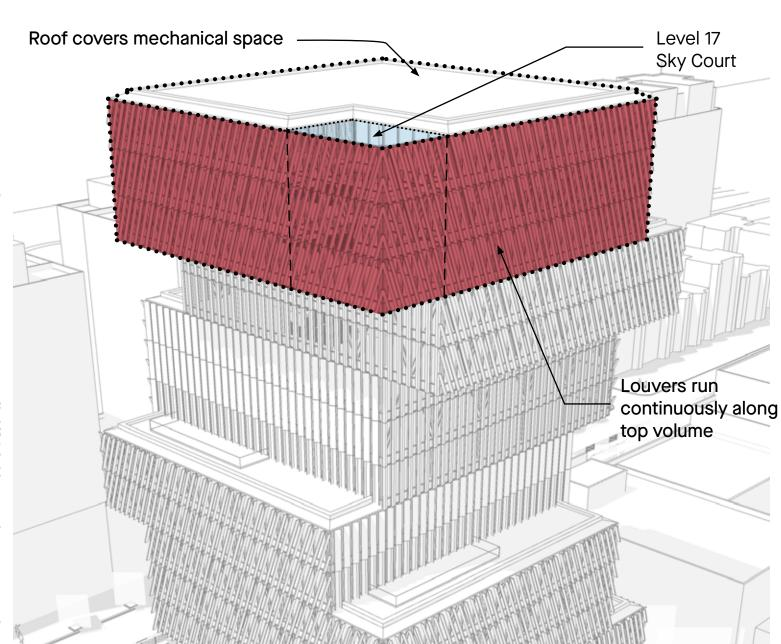


# Top of Building

#### **Previous Conditions**



Aerial view from Southeast

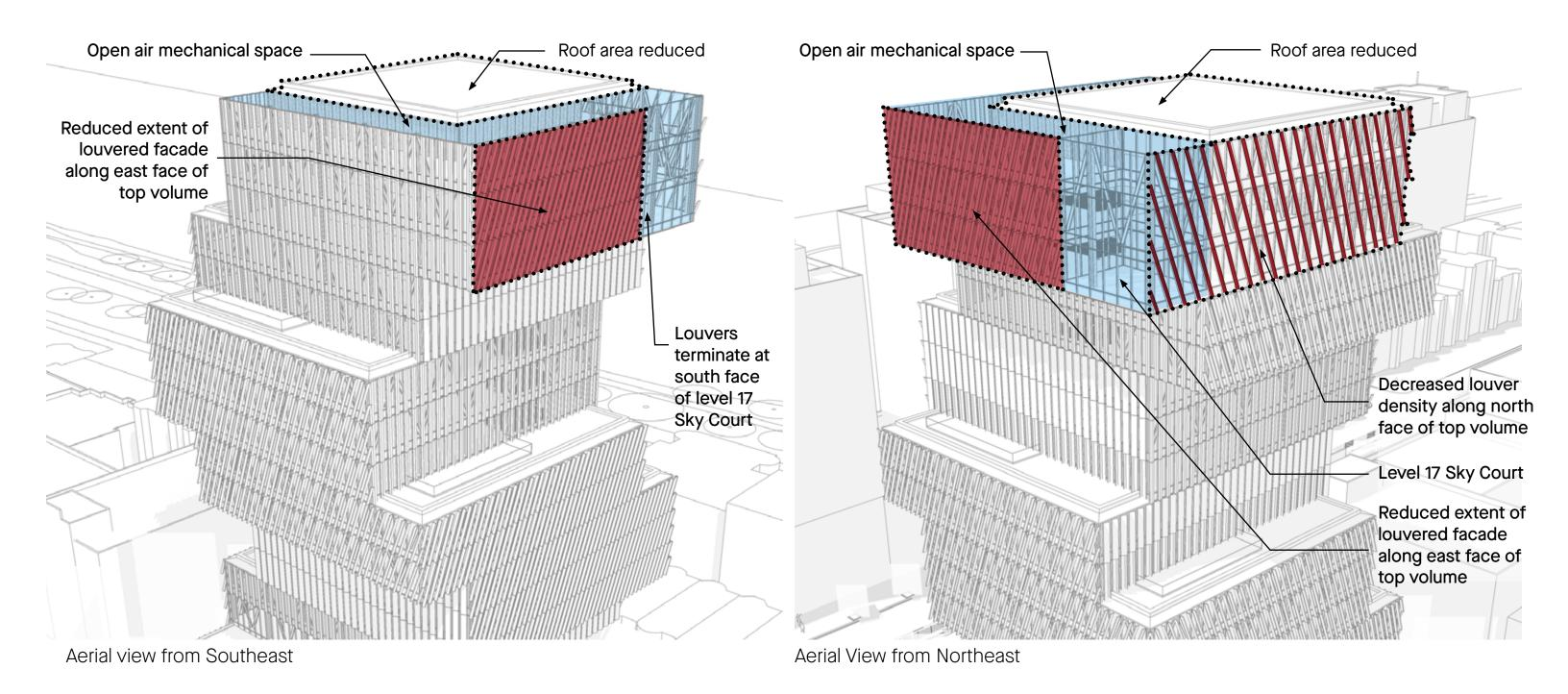


Aerial View from Northeast

- Roof covers L19 entirely except at northeast terrace
- Louvers uniformly wrap upper most volume

## Top of Building

### Option 01 \_ Opening the Skycourt to the Downtown



## Top of Building

### Option 02 \_ Opening the Skycourt and the Hariri Institute to the Downtown and the River

