


Amendment to Development Plan


GE and MassDevelopment have determined that the following modifications should be made to the Project:

- 1. The inclusion of the Necco Court Bridge located between the Brick Buildings and the building known as 11-19 Melcher Street (owned by a third party) as part of the MassDevelopment Property and the Project Site, and the rehabilitation of the Necco Court Bridge as part of the Project;
- 2. The addition to the MassDevelopment Property and the Project Site of an approximately 9,387 square foot parcel of land located along the Fort Point Channel (the "Additional Open Space Land") for use as public open space; and
- 3. Modest additions to the rooftop room on the Brick Buildings and the storage and back-of-house space related thereto.

East Face of Necco Court Bridge



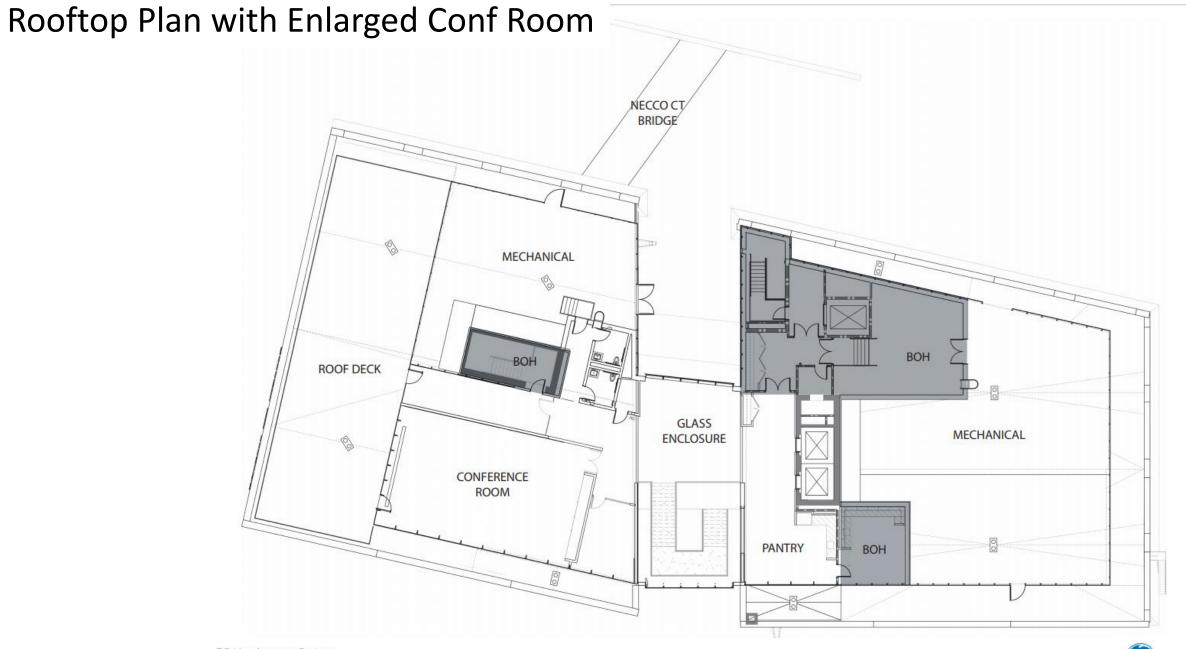
West Face of Necco Court Bridge




Project Boundary

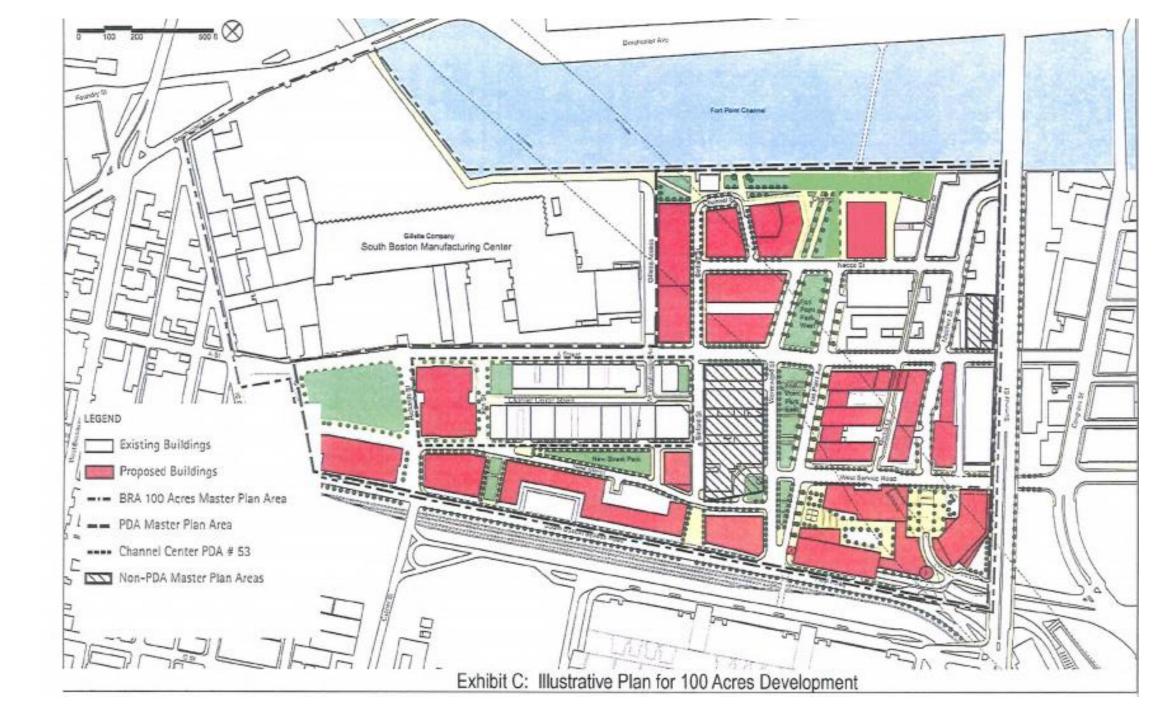


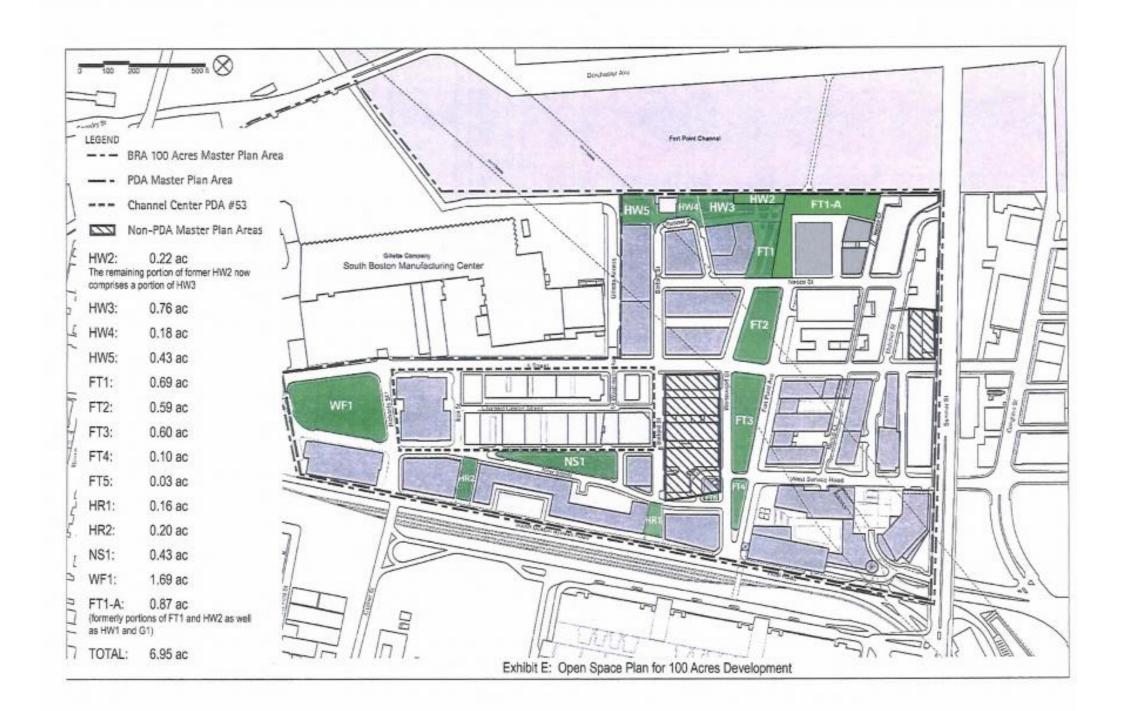




View of Enlarged Conference Room







Thank you!