## 111 Terrace Street

107-115 Terrace Street Mission Hill, MA 02120



Application for Article 80 Small Project Review Boston Redevelopment Authority June 1, 2018

Applicant/Developer: 111 Terrace Street LLC

Mark Blotner Mark Cabral

Architect: J. Edward Roche AIA

LighthouseArchitects 158 Walnut Street Boston, MA 02122

Legal Counsel: Prince Lobel Tye, LLP

c/o Michael P. Ross, Esq.

One International Place, Suite 3700

Boston, MA 02110 Phone: 617-456-8000 Fax: 617-456-8100

## APPLICATION TO THE BOSTON REDEVELOPMENT AUTHORITY FOR ARTICLE 80 SMALL PROJECT REVIEW FOR THE CONSTRUCTION OF THE RESIDENCES AT 111 TERRACE STREET

111 Terrace Street LLC 1085 Commonwealth Avenue, #222 Boston, MA 02215

c/o Michael P. Ross, Esq. Prince Lobel Tye LLP One International Place, Suite 3700 Boston, MA 02110

#### **Applicant**

#### **Property Location:**

107-115 Terrace Street Boston, MA 02120 Parcel ID: 1000397000

Prepared by: Michael P. Ross, Esq.

**Prince Lobel Tye LLP** 

One International Place, Suite 3700

Boston, MA 02110

**Telephone:** (617) 456-8000 **Facsimile:** (617) 456-8100

June 1, 2018

#### TABLE OF CONTENTS

#### APPLICATION TO THE BOSTON REDEVELOPMENT AUTHORITY FOR ARTICLE 80 SMALL PROJECT REVIEW FOR THE CONSTRUCTION OF THE RESIDENCES AT 111 TERRACE STREET

#### **Property located at:**

#### 107-115 Terrace Street Boston, MA 02120 Parcel ID: 1000397000

Letter of Transmittal **Development Team** Pg. 1 **Project Description** Pg. 2 **Proposed Development Specifications** Pg. 4 **Project Site** Pg. 5 Neighborhood Context Pg. 6 Public Benefits: Affordable Housing and Job Creation Pg. 7 Traffic, Parking, Public Transit and Vehicular and Pedestrian Access Pg. 7 Neighborhood Map and Site Photographs Pg. 8 **Zoning Analysis** Pg. 12 Anticipated Permits and Public Review Process Pg. 15 Permitting Applications and Appeals Tab 1 **Accessibility Checklist** Tab 2 Architectural Plans and Elevations and Renderings Tab 3

## PRINCE LOBEL

June 1, 2018

#### Via Hand Delivery and Email

Brian Golden, Director Boston Planning & Development Agency ("BPDA") One City Hall Square, 9<sup>th</sup> Floor Boston, MA 02201-1007

Re:

Project Notification Form

Article 80 Small Project Review Application

Property Address:

107-115 Terrace Street

Boston, MA 02120

Applicant:

111 Terrace Street LLC

Dear Director Golden:

This firm represents 111 Terrace Street LLC (the "Applicant"), the owner and developer of 107-115 Terrace Street, Boston, MA 02120 (the "Property") in connection with its Small Project Review Application pursuant to Article 80, Section 80-E-2 of the Boston Zoning Code (the "Code").

The Property consists of approximately 11,889 square feet of land and is currently improved by an existing three (3) story residential apartment building of approximately 2,732 sq. feet, and otherwise paved and utilized as a parking and tow lot area.

The Property fronts along Terrace Street and abuts a steep hill to the rear leading up to Parker Street. The Property is located 0.24 miles from the Roxbury Crossing MBTA Station, and is across the street from the South West Corridor Park and Bike Path. Immediately to the rear of the Property is a residential neighborhood, consisting of multi-family buildings.

Terrace Street is undergoing a unique transformation as parcels are being converted from underutilized industrial or commercial uses, to residential uses. For example, the Oliver Lofts project, also known as the Pickle Factory project, developed by Winn Companies, located at 166 Terrace Street, transformed an existing underutilized lot into 62 residential units, and the Parker and Terrace Street development, developed by Sebastian Mariscal, located at 77 Terrace Street, proposes to transform a vacant city owned parcel into 60 residential units and commercial retail space at grade.

The Applicant is proposing to construct a new five (5) story, forty-two (42) unit residential building, consisting of approximately thirty-one thousand eight hundred and sixty-two square feet (31,862 sq. ft.), twenty-one (21) parking spaces and forty-eight (48) bike parking spaces (the "**Proposed Project**"). The Proposed Project has been modified from its originally-proposed plans by reducing the number of units and total square footage proposed, stepping back the fourth floor and fifth floor of the building to lessen the building height impacts at the front elevation and along Terrace Street, and specific design changes to better mimic an industrial loft style building. The Applicant has also incorporated the existing three-story residential building into its proposal to reuse and preserve the historic nature of that building.

Consistent with the history of this part of the City of Boston, the Proposed Project includes an artist live/work space, and will be marketed as one of the affordable units and the City of Boston Artist Housing Guidelines.

One International Place

Suite 3700

Boston, MA 02110

TEL: 617 456 8000

FAX: 617 456 8100

## PRINCE LOBEL

The Proposed Project will be in compliance with the BPDA's Transit Oriented Development minimum square footage for metro sized units and the Boston Transportation Department's Parking Ratio Guidelines and Bicycle Guidelines.

The Proposed Project will consist of a mix of studio units, one bedroom units and two bedroom units and will consist of approximately 28,726 square feet of residential living space. There will be approximately 12 studio units, ranging from 451 square feet to 577 square feet, 25 one bedroom units, ranging from 631 square feet to 872 square feet and 4 two bedroom units ranging from 941 square feet to 1085 square feet. Some units will have access to private roof terraces or balconies located on the second, third, fourth and fifth floors. Five (5) of these units will be designated as affordable units.

The Proposed Project has been specifically designed to blend in with the surrounding structures while maintaining its own identity and to mitigate any potential negative impacts on the neighborhood. By incorporating the existing three-story residential building into the project and breaking up the front façade of the building with various massing schemes, the Proposed Project gives off the impression of several distinct buildings while incorporating an industrial loft style design, thereby mitigating the massing impact of a large building. Furthermore, as stated above, by incorporating an industrial loft style design into the building the Proposed Project is able to retain the industrial character of Terrace Street, while providing a much less impactful use on the neighborhood. The Proposed Project also incorporates two floors that are set back from Terrace Street, which helps to mitigate any view related issues along Terrace Street.

As noted above, the Applicant has reduced the Proposed Project from its original proposal. The new building contains forty-two (42) units (a reduction of six (6) units) and twenty-one (21) parking spaces (a reduction of two (2) space, resulting in a parking ratio of 0.5 and a net reduction of 9,138 square feet.

Prior to submitting this Article 80 Application for Small Project Review, the Applicant has conducted initial community outreach with a group of abutting and area residents as well as neighborhood community groups and elected officials, and looks forward to continuing its outreach as the process advances.

Thank you for your consideration and please do not hesitate to contact me with any comments, questions or concerns.

Very Truly Yours,

Michael P. Ross, Esq. Direct: 617-456-8149

Email: mross@princelobel.com

107-115 Terrace Street Mission Hill, MA 02120 June 1, 2018

#### **DEVELOPMENT TEAM**

#### **Applicant / Developer:**

Mark Blotner and Mark Cabral 111 Terrace Street LLC

1085 Commonwealth Avenue, #222

Boston, MA 02215 Phone: 617-822-1111

Email: markcabral@gmail.com Email: melji@comcast.net

#### **Legal Consultant:**

Prince Lobel Tye LLP Michael P. Ross, Esq.

One International Place, Suite 3700

Boston, MA

Phone: 617-456-8149

Email: mross@princelobel.com

#### **Building Code Consultant:**

Building Code Consulting LLC Richard A. Sampson AIA 62 Grove Street Norfolk, MA 02056

Phone: 508-520-2376

Email: richard@rascode.com

#### **Structural Engineer:**

Belanger Engineering Inc.

John Belanger

311 Pleasant Street Pembroke, MA 02359

Phone: 617-285-7619

Email: johnbelanger\_engineering@comcast.net

#### **Architect:**

Lighthouse Architects
John Edward Roche AIA
158 Walnut Street
Boston, MA 02122

Phone: 617-290-5161

Email: erocheaia@msn.com

#### **Civil Engineer:**

Columbia Design Group Peter Gammie, P.E. 14 Upham Avenue Dorchester, MA 02125 Phone: 617-506-1474

Email: pgammie@columbiadesigngroup.com

#### **General Engineering:**

Zade Associates LLC 140 Beach Street Boston, MA 02111 Phone: 617-338-4406

Email: zade@zadeengineering.com

#### PROJECT DESCRIPTION

The Property consists of approximately 11,889 square feet of land and is currently improved by an existing three (3) story residential apartment building of approximately 2,732 sq. feet, and otherwise paved and utilized as a parking and tow lot area.

The Property fronts along Terrace Street and abuts a steep hill to the rear leading up to Parker Street. The Property is located 0.24 miles from the Roxbury Crossing MBTA Station, and is across the street from the South West Corridor Park and Bike Path. Immediately to the rear of the Property is a residential neighborhood, consisting of multi-family buildings.

Terrace Street is undergoing a unique transformation as parcels are being converted from underutilized industrial or commercial uses, to residential uses. For example, the Oliver Lofts project, also known as the Pickle Factory project, developed by Winn Companies, located at 166 Terrace Street, transformed an existing underutilized lot into 62 residential units, and the Parker and Terrace Street development, developed by Sebastian Mariscal, located at 77 Terrace Street, proposes to transform a vacant city owned parcel into 60 residential units and commercial retail space at grade.

The Applicant is proposing to construct a new five (5) story, forty-two (42) unit residential building, consisting of approximately thirty-one thousand eight hundred and sixty-two square feet (31,862 sq. ft.), twenty-one (21) parking spaces and forty-eight (48) bike parking spaces (the "**Proposed Project**"). The Proposed Project has been modified from its originally-proposed plans by reducing the number of units and total square footage proposed, stepping back the fourth floor and fifth floor of the building to lessen the building height impacts at the front elevation and along Terrace Street, and specific design changes to better mimic an industrial loft style building. The Applicant has also incorporated the existing three-story residential building into its proposal to reuse and preserve the historic nature of that building.

Consistent with the history of this part of the City of Boston, the Proposed Project includes an artist live/work space, and will be marketed as one of the affordable units and the City of Boston Artist Housing Guidelines.

The Proposed Project will be in compliance with the BPDA's Transit Oriented Development minimum square footage for metro sized units and the Boston Transportation Department's Parking Ratio Guidelines and Bicycle Guidelines.

The Proposed Project will consist of a mix of studio units, one bedroom units and two bedroom units and will consist of approximately 28,726 square feet of residential living space. There will be approximately 12 studio units, ranging from 451 square feet to 577 square feet, 25 one bedroom units, ranging from 631 square feet to 872 square feet and 4 two bedroom units ranging from 941 square feet to 1085 square feet. Some units will have access to private roof terraces or balconies located on the second, third, fourth and fifth floors. Five (5) of these units will be designated as affordable units in accordance with the Mayor's Executive Order on Inclusionary Development.

107-115 Terrace Street Mission Hill, MA 02120 June 1, 2018

The Proposed Project has been specifically designed to blend in with the surrounding structures while maintaining its own identity and to mitigate any potential negative impacts on the neighborhood. By incorporating the existing three-story residential building into the project and breaking up the front façade of the building with various massing schemes, the Proposed Project gives off the impression of several distinct buildings while incorporating an industrial loft style design, thereby mitigating the massing impact of a large building. Furthermore, as stated above, by incorporating an industrial loft style design into the building the Proposed Project is able to retain the industrial character of Terrace Street, while providing a much less impactful use on the neighborhood. The Proposed Project also incorporates two floors that are set back from Terrace Street, which helps to mitigate any view related issues along Terrace Street.

As noted above, the Applicant has reduced the Proposed Project from its original proposal. The new building contains forty-two (42) units (a reduction of six (6) units) and twenty-one (21) parking spaces (a reduction of two (2) spaces), resulting in a parking ratio of 0.5 and a net reduction of 9,138 square feet.

#### PROJECT DEVELOPMENT SPECIFICATIONS

#### Residential Unit Mix and Parking Counts

Unit Mix / Count					
Floor	Studio	1 BR	2BR	Total	Parking
1st	0	0	0	0	22
2nd	5*	7	1	13	0
3rd	5	7	1	13	0
4th	2	5	1	8	0
5th	1	6	1	8	0
Total	13	25	4	42	22
% of Total	31%	60%	10%	100%	

<sup>\*</sup> One of the Studio's on the 2<sup>nd</sup> floor will be an Artist Loft Studio/Workspace Unit, which is a continuation of the current use of the existing buildings. This unit will be connected to the 1<sup>st</sup> floor via a spiral staircase and the 1<sup>st</sup> floor will operate as its workshop space.

#### **Building Program by Floor**

First Floor: 9,851 square feet

Parking: 21 Parking Spaces

Bike Parking: 48 Parking Spaces

Loading: 1 Loading Area

Second Floor: 9,103 square feet + 333 square feet of artist loft work space below

Third Floor: 9,103 square feet

Fourth Floor: 6,644 square feet

Fifth Floor: 6,679 square feet

107-115 Terrace Street Mission Hill, MA 02120 June 1, 2018

#### **PROJECT SITE:**

Located in the Mission Hill Neighborhood District, the Property consists of approximately 11,889 square feet of land and is currently improved by an existing three (3) story residential apartment building of approximately 2,732 sq. feet, and otherwise paved and utilized as a parking and tow lot for Santana Towing. The Property fronts along Terrace Street and abuts a steep hill to the rear leading up to Parker Street.

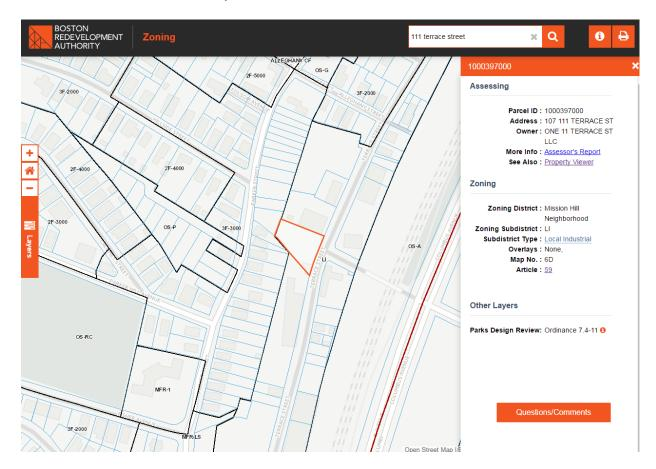
The Property is located 0.24 miles from the Roxbury Crossing MBTA Station, across the street from the South West Corridor Park and Bike Path and within walking distance of the nearby McLaughlin Playground. Immediately to the rear of the Property is a residential neighborhood, consisting of multi-family buildings.

Just north along Terrace Street, located at 77 Terrace Street, the Sebastian Mariscal Parker and Terrace Street Development is proposed to be developed and just to the south along Terrace Street, located at 166 Terrace Street, is the Oliver Lofts development also known as the Pickle Factory. Both projects contain residential units and are examples of the ongoing shift of the street from Light Industrial Uses, prominent when there was a working rail line running along Terrace Street, to Residential Uses, a much lower impact use that is much more beneficial to the neighborhood and contributes to the residential fabric this developing area of Mission Hill.

#### **Neighborhood and Zoning Context:**

The Proposed Project is located in the Light Industrial (LI) zoning district of the Mission Hill Neighborhood District. The Proposed Project is bounded to the rear by a 3F-3000 zoning district. This section of Terrace Street consists of two and three story buildings with residential uses, commercial uses and industrial uses.

As stated above, this section of Terrace Street is undergoing a change from primarily Light Industrial Uses, which were prominent when there was a working rail line running along Terrace Street, to Residential Uses. Just north along Terrace Street, located at 77 Terrace Street, the Sebastian Mariscal Parker and Terrace Street Development is proposed to be developed and just to the south along Terrace Street, located at 166 Terrace Street, is the Oliver Lofts development also known as the Pickle Factory.



#### PUBLIC BENEFITS: AFFORDABLE HOUSING AND JOB CREATION

The Proposed Project will contribute to the revitalization of Terrace Street by improving this underutilized property with a new residential development. The cumulative effect of the Proposed Project, the Sebastian Mariscal Project and the Oliver Lofts development will be to completely reinvigorate this street with active residential uses and improve the safety of the street by adding pedestrian activity. The project will eliminate an incompatible commercial parking and tow lot use with much needed residential housing in a manner that is consistent with and complimentary to the surrounding neighborhood.

Furthermore, in keeping with the Mayor's initiative to bring additional market rate housing to the City, this project is not designed to be luxury apartments but rather units priced just below market. In addition, the Proposed Project will comply with the Mayor's Executive Order on Inclusionary Development and shall include a total of five (5) affordable units on site, one (1) of which will be an artist live/work unit.

In addition to the creation of housing and designing of certain affordable units, the proposed project will create a number of construction jobs as well.

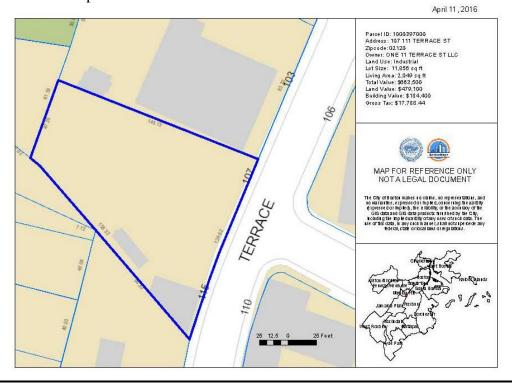
#### TRAFFIC, PARKING AND VEHICULAR AND PEDESTRIAN ACCESS

The Proposed Project will provide an opportunity for accessible, transit oriented housing as it is located 0.24 miles from the Roxbury Crossing MBTA station. The Proposed Project is also located near the South West Corridor Park and Bike Path, allowing for easy access for alternative modes of transportation for residents. The Proposed Project will also be developed and designed to provide proper public safety and functionality.

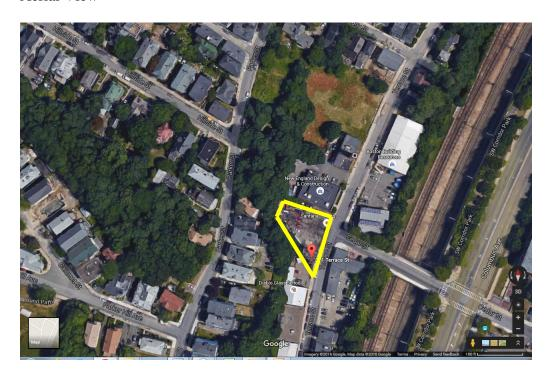
The Proposed Project fronts on Terrace Street and proposes to use Terrace Street as the primary vehicular and pedestrian access for the building. Pursuant to the Guidelines developed by the Boston Transportation Department (the "BTD"), the Mission Hill Neighborhood has a recommended parking ratio of 0.5-1.0 for residential buildings. As previously stated, the Proposed Project includes twenty-one (21) parking spaces, resulting in a 0.5 parking ratio and as such is squarely within the recommendations set forth by the BTD.

#### **NEIGHBORHOOD MAP**


#### Assessors Map



#### Aerial View



### Aerial View Facing North



Aerial View Facing South



#### Aerial View Facing East




Aerial View Facing West



#### Site View from Street Level facing North East:



Site View from Street Level facing South West:



107-115 Terrace Street Mission Hill, MA 02120 June 1, 2018

#### **ZONING ANALYSIS**

As discussed in more detail below, the Property is located in a Local Industrial (LI) District, more specifically, the Terrace Street Local Industrial Subdistrict. As such, residential uses, such as the one contemplated for the Proposed Project, are forbidden.

The Proposed Project will require a Use Variance and Dimensional Variances and will also be required to undergo the Small Project Review process under The Boston Zoning Code.

#### <u>Use</u>

The Property is located in a Local Industrial (LI) District, the Terrace Street Local Industrial Subdistrict. In the LI Zoning District a Multi-Family<sup>1</sup> dwelling is forbidden, along with all other residential uses. As such, the Proposed Project will require a Use Variance from the City of Boston Zoning Board of Appeals (the "Board").

Because this parcel is located in an LI District, light manufacturing uses are allowed. Some examples of light manufacturing uses include, but are not limited to, the manufacture of the following:

- Gas, diesel, and electrical machinery, equipment, or supplies;
- Construction equipment and products;
- Fish or other food products, except processing;
- Metal and wood products:
- Office equipment or machinery;
- Electronic and communications products (computer equipment, sound equipment, household appliances etc....)
- Instruments for engineering, medical, dental, diagnostic, scientific, photographic, optical, or other similar professional use;
- Textile products:
- Pharmaceutical or diagnostic products;
- Ceramic products, including pottery and glazed tile;
- Cosmetics and toiletries:
- Photographic supplies, including processing solutions; and
- Supplies related to printing or engraving.

Some other allowed uses are, a printing plant, flammable liquids and gases storage, office space, research and development space, parking garage, trade school, bowling alley, billiard parlor and restaurants.

<sup>&</sup>lt;sup>1</sup> Multi-Family Dwelling is defined as: A building containing four or more dwelling units, but not including a motel. *See Article 2A*. A Dwelling is defined as: A room or group of rooms forming a habitable unit for one family, or one group residence limited as defined in Article 2A Section 2A-1, with facilities used or intended to be used for living, sleeping, cooking and eating; but not including any use contained in artists' mixed uses.

As indicated by the above allowed uses, the use of this property for residential, such as is proposed in the Proposed Project, is much more in keeping with the neighborhood and the community and is a significant improvement on this block.

#### **Dimensional Regulations**

See the table below for a breakdown of the dimensional regulations for the LI district.

LI District	Required	Proposed
Maximum Floor Area Ratio	2.00	2.68 (Variance Required)
Maximum Building Height	40'	53' (Variance Required)
Minimum Lot Size	None	11,889 s.f.
Minimum Lot Area Per Dwelling Unit	None	283 s.f.
Minimum Usable Open Space (Square Feet Per Dwelling Unit)	50 s.f. (2400 s.f. total)	2,704 s.f.
Minimum Lot Width	None	47.39'
Minimum Lot Frontage	None	124.92'
Minimum Front Yard	None	None
Minimum Side Yard	None	4.2'
Minimum Rear Yard	20'	5.2' (Variance Required)
Parking*	1 space per unit	21 (Variance Required)
Loading	1 Loading Area for Buildings Above 14,999 Square ft.	1

#### **Parking**

\*As set forth in above and in Table J of Article 59 of the Code, a multi-family residential use is required to have one (1) parking space per unit. However, dwelling units that qualify as affordable housing are required to have seven tenths (0.7) of a parking space per unit. As discussed in more detail below, because this project is subject to the Inclusionary Development Policy of Boston it is required to have five (5) affordable units available. As such those five units do not count towards the one (1) space per unit calculation and only require a total of 3.5 parking spaces. Accordingly, the total number of parking spaces required for this site would be 40.5.

#### **Inclusionary Development Policy**

The City of Boston Inclusionary Development Policy was enacted by Executive Order entitled An Order Relative to Affordable Housing dated February 29, 2000, and later modified with An Order Relative to the Affordable Housing Cost Factor dated February 3, 2005, An Order Relative to the Inclusionary Development Policy dated May 16, 2006, An Order Relative to the Inclusionary Development Policy's Income Policy, dated September 27, 2007, and An Order Relative to Inclusionary Development, dated December 9, 2015.

This policy has been adopted by the Boston Planning & Development Agency (the "BPDA"), the City's planning and zoning agency, and requires that thirteen percent (13%) (rounded to the nearest integer) of the total number of residential units in a development of ten (10) units or more, seeking relief from the Code be sold or rented at a below-market price that is affordable to moderate income households.

As such, the Proposed Project is required to provide five (5) affordable units in accordance with the Mayor's Executive Order on Inclusionary Development.

#### **Small Project Review**

Pursuant to Article 80, Section 80E-2(1)(B)(i) & (ii), the Proposed Project is subject to the Design Component of Small Project Review as it proposes to construct one building with more than twenty thousand square feet (20,000 sq. ft.) and more than 15 dwelling units.

As such, plans, drawings and specifications must be submitted to the BPDA to address the following components:

- a) Vehicular and pedestrian access and egress to and from the site and traffic impacts in the vicinity of the site;
- b) Location and dimensions of all buildings, structures, and parking and loading areas;
- c) Relationships of primary buildings to secondary buildings;
- d) Landscaping and screening;
- e) Roof shapes, cornice lines, and roof structures;

- f) Exterior wall articulation, fenestration, and other architectural features; and
- g) Proposed sign locations.

Furthermore, under the Small Project Review process, the BPDA will utilize the design standards set forth in the Code. In this instance, Article 59, Sections 59-33, 59-34 and 59-35 contain the Design Guidelines for the Proposed Project. As the Proposed Project develops it will be necessary to review the aforementioned sections to ensure conformity with the same.

#### **Other Considerations**

As stated above, this project will require BPDA Small Project review and relief from the Code in the form of a Use Variance and a Dimensional Variance from the Board. As such, extensive community outreach will be necessary prior to any submissions to the BPDA or the City of Boston Inspectional Services.

Community outreach should be coordinated by the Mayor's Office of Neighborhood Services and appropriate City Council representative's office.

#### ANTICIPATED PERMITS AND FURTHER PUBLIC REVIEW

CITY AGENCY	APPROVAL
Boston Planning & Development Agency (BPDA)	Article 80 Small Project Review Affordable Housing Agreement Design Review Approval
Boston Transportation Department (BTD)	Construction Management Plan
Boston Water and Sewer Commission (BWSC)	Site Plan Approval for Water and Sewer Connections
Zoning Board of Appeal (ZBA)	Variances
Boston Public Works Department (DPW)	Curb Cut Improvements
Boston Landmarks Commission	Article 85 Demolition Delay Review; Determination of Non-Applicability

Inspectional Services Department	Building Permits; Certificates of Occupancy;
	Site Cleanliness Permit; Any Other
	Construction Related Permits

# 

## **PERMITTING APPLICATIONS AND APPEALS**



## **Boston Inspectional Services Department Planning and Zoning Division**

BOA818377

March 14, 2018

1010 Massachusetts Avenue Boston, MA 02118 Telephone: (617) 635-5300

Martin J. Walsh Mayor

#### ZONING CODE REFUSAL

Sean Lydon Inspector of Buildings

DANIEL GLISSMAN

ONE INTERNATIONAL PLACE

**SUITE 3700** 

BOSTON, MA 02110

Location:

111 TERRACE ST MISSION HILL, MA 02120

Ward:

10

**Zoning District:** 

Mission Hill Neighborhood

**Zoning Subdistrict:** 

Lï

Appl. #:

ALT799562

Date Filed:

February 16, 2018

Purpose:

Change Occupancy Commercial Garage, 1 Artist Loft Mixed Use (#2378/2000) to proposed renovation and incorporation of the existing building into a new five (5) story building. Existing building to remain, update and re-point masonry, install new windows, install new flashing. New building to contain 42 units and 22 parking spaces. All work will be done pursuant to the plans provided herein and the attached 9th edition Massachusetts Building Code building code analysis.

YOUR APPLICATION REQUIRES RELIEF FROM THE BOARD OF APPEAL AS SAME WOULD BE IN VIOLATION OF THE BOSTON ZONING CODE TO WIT: CHAPTER 665, ACTS OF 1956 AS AMENDED:

Violation	Violation Description	Violation Comments
Art. 59 Sec. 37	Off-Street Parking	Off street parking insufficient
Art. 59, Section 18 * **	Use: Forbidden	Multi family dwelling unit use is a forbidden use
Art. 59, Section 19 **	Dimensional Regulations	Floor area ratio is excessive
Art. 59, Section 19 **	Dimensional Regulations	Height is excessive
Art. 59, Section 19 **	Dimensional Regulations	Rear yard setback is insufficient
Art. 59, Section 37 * **	Off-Street Loading Insufficient	Off street loading is insufficient
Art.80 Sec. 80E-2	Appl. of Small Project Review	Small project review applicability

THIS DECISION MAY BE APPEALED TO THE BOARD OF APPEAL WITHIN FORTY-FIVE (45) DAYS PURSUANT TO CHAPTER 665 OF THE ACTS OF 1956, AS AMENDED. APPLICATIONS NOT APPEALED WITHIN THAT TIME PERIOD WILL BE DEEMED ABANDONED. IF YOU HAVE INQUIRIES REGARDING THE NEIGHBORHOOD PROCESS AND PUBLIC PARTICIPATION, PLEASE CONTACT THE MAYOR'S OFFICE OF NEIGHBORHOOD SERVICES AT 617-635-3485.

Marc Joseph (617)961-3233

for the Commissioner

Refusal of a permit may be appealed to the Board of Appeal within 45 days. Chapter 802, Acts of 1972, and Chapter 656, Acts of 1956, Section 19.

This form must be completed and signed by the owner-of-record, their attorney and/or authorized agent. If form is not signed by property owner, please attach a signed letter of authorization designating the authorized agent.



#### **APPEAL**

under Boston Zoning Code

April 10

	Boston, Massachusetts
To the Board of Appeal in the Inspection Services Dep Michael P. Ross, Esq.,	
The undersigned, being	Attorney for Applicant, e Owner(s) or authorized agent
	eet 10 Mission Hill Neighborhood, LI
of the lot atnumber street	ward district
hereby appeal(s) under St. 1956, c. 665, s. 8, to the Boa	ard of Appeal in the Inspectional Services Department of the City
of Boston the action taken by Inspectional Services Co	ommissioner as outlined in the attached refusal letter.
DESCRIBE IN DETAIL THE REASON(S) FOR THIS	S APPEAL
18 and Article 59, Section 19, in the form of various dimensional v	of Appeals (the "Board") pursuant to Article 59, Section 37, Article 59, Section variances for the renovation of an existing artist loft mixed use building and rty-two (42) unit multi-family residential building and parking spaces to serve
STATE REASONS FOR THIS PROPOSAL	
(the "Building"), to renovate and expand the existing building. Furt	er of the existing building located at 111 Terrace Street, Boston, MA 02120 ther, the Applicant will enhance the overall quality of the surrounding nance the safety of the surrounding neighborhood by improving security and
residents of the Building. The conditions specific to this property a the reasonable use of the structure and as such the granting of the	des enhanced services to the surrounding community and existing and future allow for the Proposed Project, denial of this request would deprive the Applicant of the requested dimensional variance is reasonable, and will be in harmony with the mas designed the Proposed Project in a manner that will be in keeping with the
COMMENTS	
At the hearing, the Applicant will provide additional documentatio testimony and evidence to support this appeal.	n, OWNER
	AUTHORIZED AGENT  Michael P. Ross, Esq., Attorney for Applicant
	ADDRESS Prince Lobel Tye LLP One International Place, Suite 3700 Boston, MA 02110
	617-456-8149 TELEPHONE
	617-456-8100
	FAX

PRINCE LOBEL TYE LLP

GENERAL OPERATING ACCOUNT ONE INTERNATIONAL PLACE, SUITE 3700 **BOSTON, MA 02110** (617) 456-8029

**cítì**bank 51-7261/2211

61373

Security features. Details on back

<u>a</u>

DATE

April 9, 2018

**AMOUNT** 

\*\*\*900.00\*\*\*

PAY TO THE ORDER

City of Boston P.O. Box 55801 Boston, MA 02205-5801

<u>QU</u>

NOT VALID WITHOUT HOLOGRAM

#O61373# 1.5511756101

#### PRINCE LOBEL TYE LLP

Payee:

City of Boston

Vendor ID:

11923

Reference

Check Date:

\$900.00

Apr 09/18

Invoice Num 0500-1343-1188 Invoice Date Apr 09/18

050013431188

Totals:

Invoice Amount \$900.00

Payment Amt

\$900.00

\$900.00

61373



## City of Boston Inspectional Services 617-635-5300

Date: 4/10/2018 1:38 PM

Cashier: 145670 Batch: 44235 Office: ISD Tran #: 133 

Receipt #: 01841171 Permit # B0A818377

Comments:

71043 B0A818377

\$1,050.00

Payment Total:

\$1,050.00

Transaction Total:

\$1,050.00

Check Tendered: VISA Tendered:

\$900.00 \$150.00

Thank you for your payment. Have a Nice Day!

www.cityofboston.gov/isd/

## **ACCESSIBILITY CHECKLIST**

#### Article 80 - Accessibility Checklist

## A requirement of the Boston Planning & Development Agency (BPDA) Article 80 Development Review Process

The Mayor's Commission for Persons with Disabilities strives to reduce architectural, procedural, attitudinal, and communication barriers that affect persons with disabilities in the City of Boston. In 2009, a Disability Advisory Board was appointed by the Mayor to work alongside the Commission in creating universal access throughout the city's built environment. The Disability Advisory Board is made up of 13 volunteer Boston residents with disabilities who have been tasked with representing the accessibility needs of their neighborhoods and increasing inclusion of people with disabilities.

In conformance with this directive, the BDPA has instituted this Accessibility Checklist as a tool to encourage developers to begin thinking about access and inclusion at the beginning of development projects, and strive to go beyond meeting only minimum MAAB / ADAAG compliance requirements. Instead, our goal is for developers to create ideal design for accessibility which will ensure that the built environment provides equitable experiences for all people, regardless of their abilities. As such, any project subject to Boston Zoning Article 80 Small or Large Project Review, including Institutional Master Plan modifications and updates, must complete this Accessibility Checklist thoroughly to provide specific detail about accessibility and inclusion, including descriptions, diagrams, and data.

For more information on compliance requirements, advancing best practices, and learning about progressive approaches to expand accessibility throughout Boston's built environment. Proponents are highly encouraged to meet with Commission staff, prior to filing.

#### **Accessibility Analysis Information Sources:**

- 1. Americans with Disabilities Act 2010 ADA Standards for Accessible Design http://www.ada.gov/2010ADAstandards\_index.htm
- 2. Massachusetts Architectural Access Board 521 CMR <a href="http://www.mass.gov/eopss/consumer-prot-and-bus-lic/license-type/aab/aab-rules-and-regulations-pdf.html">http://www.mass.gov/eopss/consumer-prot-and-bus-lic/license-type/aab/aab-rules-and-regulations-pdf.html</a>
- 3. Massachusetts State Building Code 780 CMR
  - http://www.mass.gov/eopss/consumer-prot-and-bus-lic/license-type/csl/building-codebbrs.html
- 4. Massachusetts Office of Disability Disabled Parking Regulations http://www.mass.gov/anf/docs/mod/hp-parking-regulations-summary-mod.pdf
- 5. MBTA Fixed Route Accessible Transit Stations http://www.mbta.com/riding\_the\_t/accessible\_services/
- 6. City of Boston Complete Street Guidelines http://bostoncompletestreets.org/
- City of Boston Mayor's Commission for Persons with Disabilities Advisory Board www.boston.gov/disability
- 8. City of Boston Public Works Sidewalk Reconstruction Policy <a href="http://www.cityofboston.gov/images\_documents/sidewalk%20policy%200114\_tcm3-41668.pdf">http://www.cityofboston.gov/images\_documents/sidewalk%20policy%200114\_tcm3-41668.pdf</a>
- 9. City of Boston Public Improvement Commission Sidewalk Café Policy <a href="http://www.cityofboston.gov/images-documents/Sidewalk\_cafes-tcm3-1845.pdf">http://www.cityofboston.gov/images-documents/Sidewalk\_cafes-tcm3-1845.pdf</a>

#### **Glossary of Terms:**

- 1. Accessible Route A continuous and unobstructed path of travel that meets or exceeds the dimensional and inclusionary requirements set forth by MAAB 521 CMR: Section 20
- 2. **Accessible Group 2 Units** Residential units with additional floor space that meet or exceed the dimensional and inclusionary requirements set forth by MAAB 521 CMR: Section 9.4
- 3. **Accessible Guestrooms** Guestrooms with additional floor space, that meet or exceed the dimensional and inclusionary requirements set forth by MAAB 521 CMR: Section 8.4
- 4. *Inclusionary Development Policy (IDP)* Program run by the BPDA that preserves access to affordable housing opportunities, in the City. For more information visit: <a href="http://www.bostonplans.org/housing/overview">http://www.bostonplans.org/housing/overview</a>
- 5. **Public Improvement Commission (PIC)** The regulatory body in charge of managing the public right of way. For more information visit: <a href="https://www.boston.gov/pic">https://www.boston.gov/pic</a>
- 6. **Visitability** A place's ability to be accessed and visited by persons with disabilities that cause functional limitations; where architectural barriers do not inhibit access to entrances/doors and bathrooms.

Project Information:  If this is a multi-phased or multi-	lti-building project, :	fill out a separate Checklist	for each	n phase/building.
Project Name:	111 Terrace Street			
Primary Project Address:	111 Terrace Street	111 Terrace Street		
Total Number of Phases/Buildings:	1/1			
Primary Contact (Name / Title / Company / Email / Phone):	Mark Cabral, 111 Terrace Street LLC, 617-822-1111			
Owner / Developer:	Mark Blotner and Mark Cabral, 111 Terrace Street LLC			
Architect:	John Edward Roche AIA, Light House Architects			
Civil Engineer:	Peter Gammie, P.E., Columbia Design Group			
Landscape Architect:	N/A			
Permitting:	Michael P. Ross, Prince Lobel Tye LLP			
Construction Management:	Mark Cabral, 111 Terrace Street LLC			
At what stage is the project at time	ı of this questionnaire'	? Select below:		
PNF / Expanded PNF Submitted	PNF / Expanded PNF Submitted	Draft / Final Project Impact Report Submitted	BPDA E	Board Approved
	BPDA Design Approved	Under Construction	Constr	uction Completed:
Do you anticipate filing for any variances with the Massachusetts Architectural Access Board (MAAB)? <i>If yes,</i> identify and explain.	No			
2. Building Classification and Desc This section identifies prelimin	<del>-</del>	formation about the project	includir	ng size and uses.
What are the dimensions of the pro	ect?			
Site Area:	11,889 SF	Building Area:		31,862 GSF
Building Height:	54 FT.	Number of Stories:		5 Flrs.

First Floor Elevation:	14	ls there below grade space:		No
What is the Construction Type? (Select most appropriate type)				
	Wood Frame	Masonry	Steel Frame	Concrete
What are the principal building us	es? (IBC definitions are	e below - select all app	oropriate that app	oly)
	Residential - One - Three Unit	Residential - Multi- unit, Four +	Institutional	Educational
	Business	Mercantile	Factory	Hospitality
	Laboratory / Medical	Storage, Utility and Other		
List street-level uses of the building:	Parking Garage / L	obby Access		
Assessment of Existing Infrastr     This section explores the prox.		•	rutions, such as	(but not limited

This section explores the proximity to accessible transit lines and institutions, such as (but not limited to) hospitals, elderly & disabled housing, and general neighborhood resources. Identify how the area surrounding the development is accessible for people with mobility impairments and analyze the existing condition of the accessible routes through sidewalk and pedestrian ramp reports.

Provide a description of the neighborhood where this development is located and its identifying topographical characteristics:	Located in the Mission Hill Neighborhood District, the Property consists of approximately 11,889 square feet of land and is currently improved by an existing three (3) story residential apartment building of approximately 2,732 sq. feet, and otherwise paved and formerly utilized as a parking and tow lot
List the surrounding accessible MBTA transit lines and their proximity to development site: commuter rail / subway stations, bus stops:	The Property is located 0.24 miles from the Roxbury Crossing MBTA Station and is across the street from the South West Corridor Park and Bike Path
List the surrounding institutions: hospitals, public housing, elderly and disabled housing developments, educational facilities, others:	New England Baptist Hospital, Madison Park Technical Vocational High School and Roxbury Community College.
List the surrounding government buildings: libraries, community centers, recreational facilities, and other related facilities:	South West Corridor Park and Bike Path, McLaughlin Playground, and the Mission Hill Community Garden.

#### 4. Surrounding Site Conditions - Existing:

This section identifies current condition of the sidewalks and pedestrian ramps at the development site.

Is the development site within a historic district? <i>If yes,</i> identify which district:	No
Are there sidewalks and pedestrian ramps existing at the development site? <i>If yes</i> , list the existing sidewalk and pedestrian ramp dimensions, slopes, materials, and physical condition at the development site:	Yes. The existing sidewalks and pedestrian ramps within the public right of way surrounding the site are in fair to good condition. The existing sidewalks are 6' wide, covering 142' of the projects frontage, with a 3% to 4% continuous uniform slope. There is an existing curb cut that meets the City of Boston, ADA and Massachusetts Architectural Access Board standards and there are no pedestrian ramps. Please see the attached plans for additional detail.
Are the sidewalks and pedestrian ramps existing-to-remain? <i>If yes,</i> have they been verified as ADA / MAAB compliant (with yellow composite detectable warning surfaces, cast in concrete)? <i>If yes,</i> provide description and photos:	The existing sidewalks and pedestrian ramps adjacent to the Proposed Project will be reconstructed as necessary as part of the construction process. All proposed sidewalks and pedestrian ramps will be built to adhere to City of Boston, ADA and Massachusetts Architectural Access Board Standards.
development site. Sidewalk wid sidewalks do not support lively people to walk in the street. Wid	roposed psed condition of the walkways and pedestrian ramps around the lith contributes to the degree of comfort walking along a street. Narrow pedestrian activity, and may create dangerous conditions that force der sidewalks allow people to walk side by side and pass each other king in pairs, or using a wheelchair.
Are the proposed sidewalks consistent with the Boston Complete Street Guidelines? <i>If yes</i> , choose which Street Type was applied: Downtown Commercial, Downtown Mixed-use, Neighborhood Main, Connector, Residential, Industrial, Shared Street, Parkway, or Boulevard.	The proposed sidewalks will be built to meet Boston Complete Street standards to the maximum extent practicable.  The streets surrounding the site have been designed to comply with the Neighborhood Residential and Industrial Street type as outlined by Boston Complete Street Guidelines.
What are the total dimensions and slopes of the proposed sidewalks? List the widths of the proposed zones: Frontage, Pedestrian and Furnishing Zone:	The proposed sidewalks will be rebuilt to match their existing widths and design and will adhere to typical City of Boston, ADA and Massachusetts Architectural Access Board Standards.
List the proposed materials for each Zone. Will the proposed materials be on private property or will the	City of Boston standard sidewalk materials will be used within the public right of way. All proposed sidewalks and pedestrian ramps will be built to

Access Board Standards.

adhere to typical City of Boston, ADA and Massachusetts Architectural

proposed materials be on the City of

Boston pedestrian right-of-way?

Will sidewalk cafes or other furnishings be programmed for the pedestrian right-of-way? <i>If yes,</i> what are the proposed dimensions of the sidewalk café or furnishings and what will the remaining right-of-way clearance be?	N/A
If the pedestrian right-of-way is on private property, will the proponent seek a pedestrian easement with the Public Improvement Commission (PIC)?	N/A
Will any portion of the Project be going through the PIC? <i>If yes,</i> identify PIC actions and provide details.	No
	al Access Board Rules and Regulations 521 CMR Section 23.00 quirement counts and the Massachusetts Office of Disability –
What is the total number of parking spaces provided at the development site? Will these be in a parking lot or garage?	There will be 21 parking spaces on site and they will all be contained within an at-grade parking garage.
What is the total number of accessible spaces provided at the development site? How many of these are "Van Accessible" spaces with an 8 foot access aisle?	2 / None
Will any on-street accessible parking spaces be required? <i>If yes,</i> has the proponent contacted the Commission for Persons with Disabilities regarding this need?	No
Where is the accessible visitor parking located?	There will be no visitor parking included in this project.
Has a drop-off area been identified?  If yes, will it be accessible?	Yes, there is an accessible loading area in the garage.

#### 7. Circulation and Accessible Routes:

The primary objective in designing smooth and continuous paths of travel is to create universal access to entryways and common spaces, which accommodates persons of all abilities and allows for visitability-with neighbors.

Describe accessibility at each entryway: Example: Flush Condition, Stairs, Ramp, Lift or Elevator:	Flush condition with elevator access to each floor.
Are the accessible entrances and standard entrance integrated? If yes, describe. If no, what is the reason?	Yes, direct from the sidewalk to the accessible lobby and elevator to each floor.
If project is subject to Large Project Review/Institutional Master Plan, describe the accessible routes way- finding / signage package.	N/A

#### 8. Accessible Units (Group 2) and Guestrooms: (If applicable)

In order to facilitate access to housing and hospitality, this section addresses the number of accessible units that are proposed for the development site that remove barriers to housing and hotel rooms.

What is the total number of proposed housing units or hotel rooms for the development?	42
If a residential development, how many units are for sale? How many are for rent? What is the breakdown of market value units vs. IDP (Inclusionary Development Policy) units?	The proposed project includes 42 residential units, all of which will be rental units. There will be a total of 5 proposed IDP units and 37 market value units.
If a residential development, how many accessible Group 2 units are being proposed?	4. Please see the attached plans, specifically drawings A-4 and A-5.
If a residential development, how many accessible Group 2 units will also be IDP units? If none, describe reason.	The project proponent has not yet identified which units will be IDP units, and will take recommendations from the City.
If a hospitality development, how many accessible units will feature a wheel-in shower? Will accessible equipment be provided as well? If	No

yes, provide amount and location of equipment.	
Do standard units have architectural barriers that would prevent entry or use of common space for persons with mobility impairments? Example: stairs / thresholds at entry, step to balcony, others. <i>If yes</i> , provide reason.	No
Are there interior elevators, ramps or lifts located in the development for access around architectural barriers and/or to separate floors?  If yes, describe:	The proposed project includes elevator access on each floor.
9. Community Impact:  Accessibility and inclusion extend past required compliance with building codes. Providing an overall scheme that allows full and equal participation of persons with disabilities makes the development an asset to the surrounding community.	
Is this project providing any funding or improvements to the surrounding neighborhood? Examples: adding extra street trees, building or refurbishing a local park, or supporting other community-based initiatives?	The proposed project will provide a significant improvement to the surrounding neighborhood, in that it will be replacing an existing tow lot area with a new vibrant residential use. The entire corridor, once utilized as an industrial area, is transitioning into a residential neighborhood and the proposed project will further that transition. Furthermore, with community input, the building is designed to reflect the industrial heritage of the site.
What inclusion elements does this development provide for persons with disabilities in common social and open spaces? Example: Indoor seating and TVs in common rooms; outdoor seating and barbeque grills in yard. Will all of these spaces and features provide accessibility?	The proposed project is comprised of residential units, with no common social and open space areas except the lobby entrance.
Are any restrooms planned in common public spaces? <i>If yes,</i> will any be single-stall, ADA compliant and designated as "Family"/ "Companion" restrooms? <i>If no,</i> explain why not.	No
Has the proponent reviewed the proposed plan with the City of	

#### **Article 80 | ACCESSIBILTY CHECKLIST**

Boston Disability Commissioner or with their Architectural Access staff? *If yes,* did they approve? *If no,* what were their comments?

The Applicant has not yet reviewed the proposed project with the City of Boston Disability Commissioner or Architectural Access staff, but will do so if required and will update this checklist accordingly.

Has the proponent presented the proposed plan to the Disability Advisory Board at one of their monthly meetings? Did the Advisory Board vote to support this project? *If no,* what recommendations did the Advisory Board give to make this project more accessible?

The Applicant has not yet presented the proposed plan to the Disability Advisory Board, but will do so if required and will update this checklist accordingly.

#### 10. Attachments

Include a list of all documents you are submitting with this Checklist. This may include drawings, diagrams, photos, or any other material that describes the accessible and inclusive elements of this project.

Provide a diagram of the accessible routes to and from the accessible parking lot/garage and drop-off areas to the development entry locations, including route distances.

Provide a diagram of the accessible route connections through the site, including distances.

Provide a diagram the accessible route to any roof decks or outdoor courtyard space? (if applicable)

Provide a plan and diagram of the accessible Group 2 units, including locations and route from accessible entry.

Provide any additional drawings, diagrams, photos, or any other material that describes the inclusive and accessible elements of this project.

- Please see the attached plans and all associated materials submitted herewith.
- •
- •
- •

This completes the Article 80 Accessibility Checklist required for your project. Prior to and during the review process, Commission staff are able to provide technical assistance and design review, in order to help achieve ideal accessibility and to ensure that all buildings, sidewalks, parks, and open spaces are usable and welcoming to Boston's diverse residents and visitors, including those with physical, sensory, and other disabilities.

### **Article 80 | ACCESSIBILTY CHECKLIST**

For questions or comments about this checklist, or for more information on best practices for improving accessibility and inclusion, visit <a href="https://www.boston.gov/disability">www.boston.gov/disability</a>, or our office:

The Mayor's Commission for Persons with Disabilities 1 City Hall Square, Room 967, Boston MA 02201.

Architectural Access staff can be reached at:

accessibility@boston.gov | patricia.mendez@boston.gov | sarah.leung@boston.gov | 617-635-3682

## PLANS AND RENDERINGS

42 Housing Units

 $11,889 \pm \text{sq ft}$ 

N/A

N/A

N/A

53'-0"

 $2,704 \text{ sf} \pm$ 

\*5'-0" Varies

\*5'-0" Varies

21 spaces

(L)- \*5'-0"± Varies

 $(R)-*5'-0"\pm Varies$ 

TOTAL SF = 31,862

Zoning Table

111 TERRACE ST. Zoning Tables Dimensional Requirements Local

Requirements

for Residential

Subdistrict Local Industrial

**NONE** 

NONE

40'-0"

2100 SF

NONE

NONE

20'-0"

42 spaces

23,778 sf (MAX)

50 SF PER UNIT

1 space per Unit

Dimensional

Regulations

Lot Area Lot Width

Lot Frontage

Add. lot area for

Floor Area

Building height

Usable Open

Dwelling Unit

Space per

Front Yard

Side Yard

Rear Yard

Depth

Depth

Depth Parking

lot Width)

(cannot be less than NONE

each add. Dwelling NONE

# ALTERATION OF EXISTING BUILDING & PROPOSED APARTMENT BUILDING 107-111 Terrace Street, Roxbury, Mass 02120

LIST OF DRAWINGS

**BUILDING CODE ANALYSIS** TS- LIST OF DRAWINGS AND CONSULTS, ZONING CHART, SITE PLAN AND PHOTOS PROPOSED SITE PLAN **EXISTING SITE PLAN** 

A1- FIRST/GARAGE LEVEL PLAN WITH SITE CONDITIONS

Civil Engineer

Columbia Design Group

Dorchester, MA 02125

Structural Engineering

(C) 617-285-7619

**Elevator Company** 

Cleary Elevator Co

(O) 617- 376-2224

Belanger Engineering Inc

Email-pgammie@columbiadesigngroup.com

John Belanger- Structural Engineering

47 Intervale St, Quincy, MA 02169

Email- bob@clearyelevator.com

311 Pleasant Street Pembroke, MA 02359

Email- john belanger\_engineering@comcast.net

Peter Gammie, P.E.

14 Upham Ave.

(O) 617.506.1474

(M) 617.905.3886

A2- SECOND FLOOR PLAN A3- THIRD FLOOR PLAN

A4- FOURTH FLOOR PLAN A5- FIFTH FLOOR PLAN

A6- ROOF PLAN

A7- BUILDING SECTION, WALL SECTIONS AND WALL ASSEMBLIES

A8- NORTH AND WEST ELEVATION W/ MATERIAL PHOTOS

A9- SOUTH AND EAST ELEVATION W/ MATERIAL PHOTOS

List of Consultants Owner-111 Terrace St. LLC Mark Cabral and Mark Blotner (c)-617 822 1111 Email- markcabral@gmail.com Email- melji@comcast.net

Developer-MACCO Construction Mark Cabral and Mark Blotner 80 Hacketts Pond Drive Hanover, MA 02339

(C) 617 822 1111 Email- markcabral@gmail.com

### Architect

John Edward Roche AIA DBA-/Lighthouse Architects 158 Walnut Street Boston, Massachusetts (c)- 617 290 5161 Email- erocheaia@msn.com

Gavin Driscoll -Associate (c)- 781 801 2690

Email- gavin.s.driscoll@gmail.com

**Building Code Consultant** Building Code Consulting LLC Richard A. Sampson AIA 62 Grove Street Norfolk, MA 02056 (O)- (508) 520-2376 Email-Richard@rascode.com

### General Engineering MEP /FP/FA/HVAC

140 Beach St, Boston, MA 02111 (O)- (617) 338-4406

Prince Lobel Tye LLP

One International Place, Suite 3700 Boston, Ma 02110

Email- mross@princelobel.com

# ALT#799562



EXISTING BUILDING / EXISTING SITE



EXISTING REAR OF SITE / EXT. WALL



ON SITE- LOOKING @ CEDAR ST.





103 TERRACE / EXISTING SITE



EXISTING BUILDING / EXISTING SITE

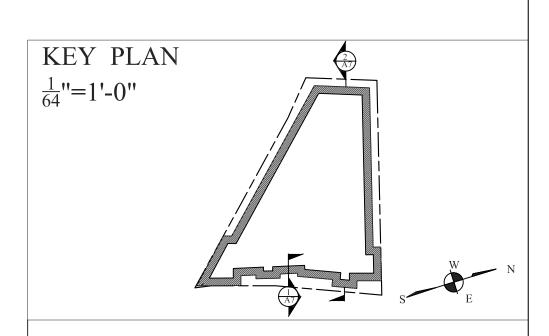
SUMMARY SF PER FLOOR ———————————————————————————————————		
	TOTAL SF	FOR F.A.R.
GARAGE FLOOR-	9,851 SF	333 SF
2ND FLOOR-	9,851 SF	9,103 SF
3RD FLOOR-	9,851 SF	9,103 SF
4TH FLOOR-	7,495 SF	6,644 SF
5TH FLOOR-	7,368 SF	6,679 SF
	76,278 SF	31,862 SF

\* An average setback was used See site plan for building setbacks on drawing

TOTAL SF OF BUILDING- 31,862 SF (FAR USE) F.A.R.- 2.68 PARKING LOT - 21 SPOTS



103 TERRACE ST. FRONT ELEVATION



GENERAL NOTE:

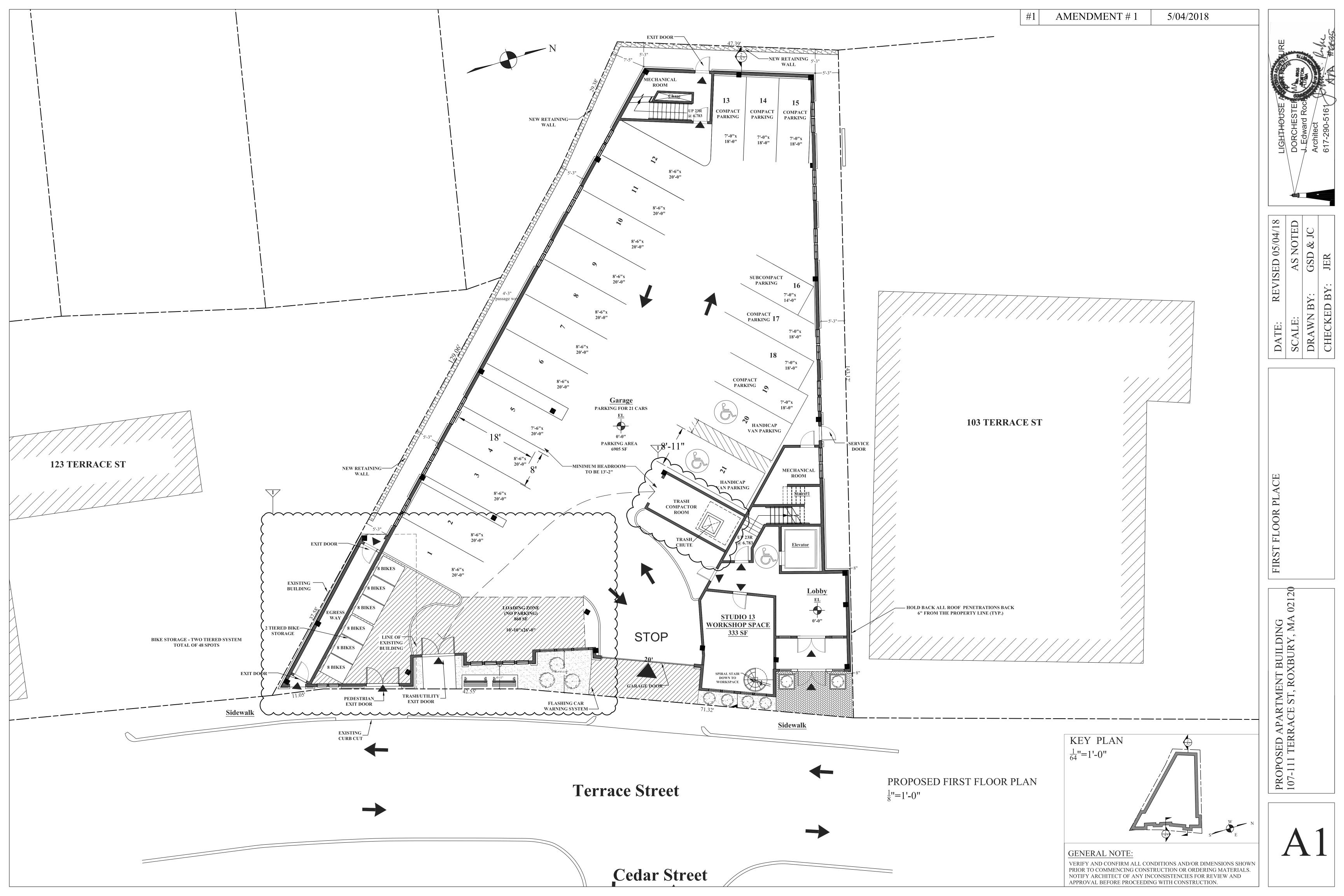
# Zade Associates LLC

Email-zade@zadeengineering.com

## Legal Counsel

Michael P. Ross Attorney

(O)617-456 8149





AMENDMENT # 1 5/04/2018

**UNIT SUMMARY** 

4 STUDIO UNITS

1 STUDIO/WORKSPACE UNIT

7 ONE BEDROOM UNITS

1 TWO BEDROOM UNIT

13 UNITS

**TOTAL SF PER FLOOR- 9,103 SF + 333 SF FROM** WORKSPACE BELOW)

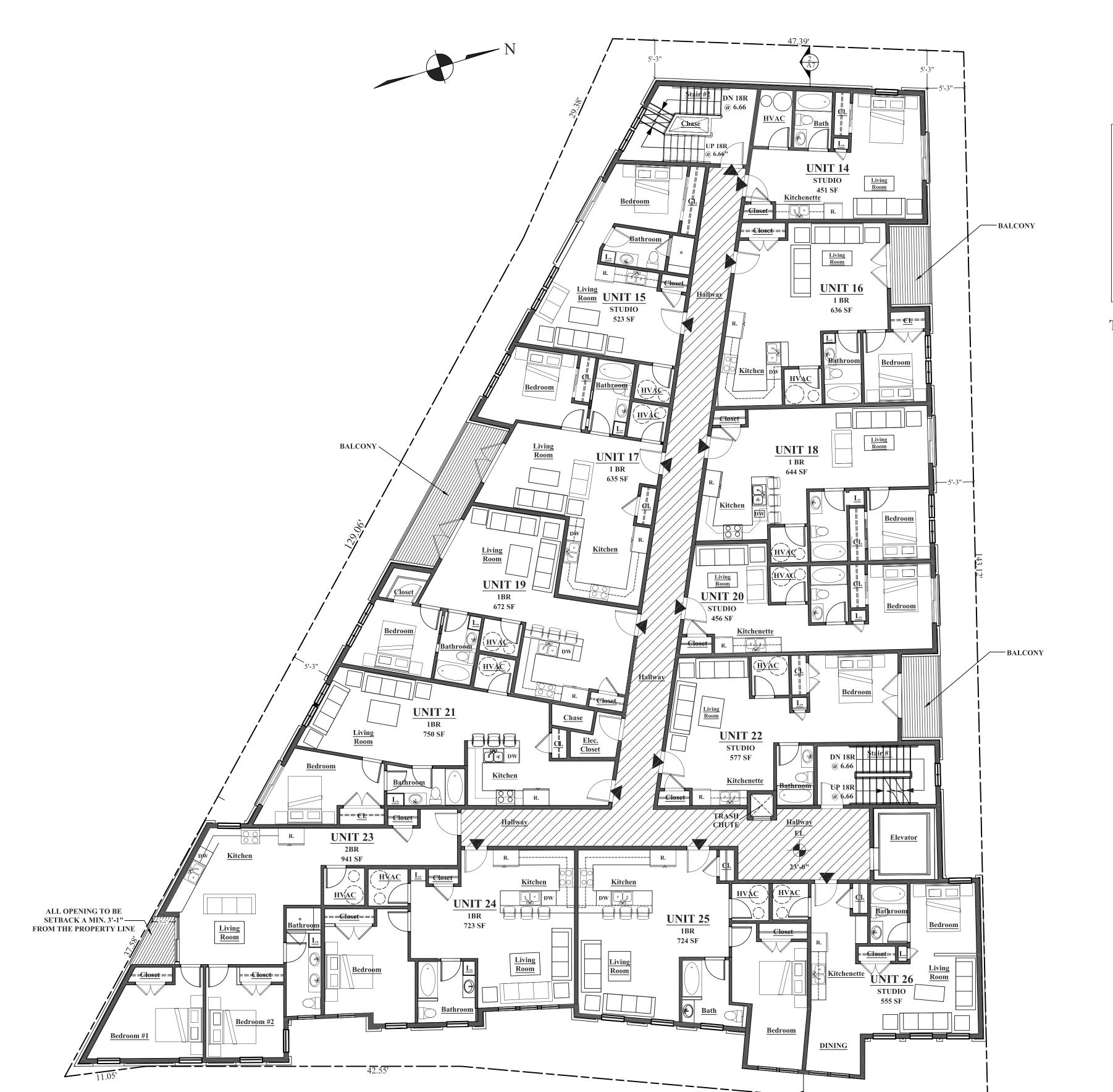
REVISED 05/04/18
AS NOTED
AS: GSD & JC
DBY: JER

KEY PLAN  $\frac{1}{64}$ "=1'-0"

GENERAL NOTE:

VERIFY AND CONFIRM ALL CONDITIONS AND/OR DIMENSIONS SHOWN NOTIFY ARCHITECT OF ANY INCONSISTENCIES FOR REVIEW AND

DATE: REVI SCALE: DRAWN BY: CHECKED BY:



**UNIT SUMMARY** 

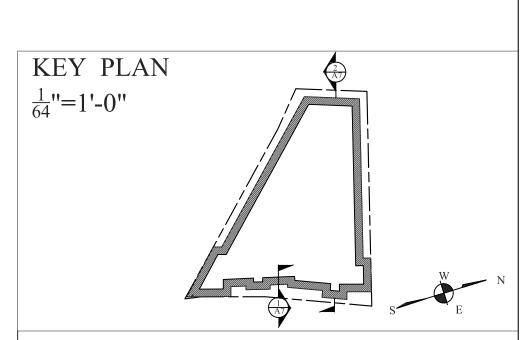
5 STUDIO UNITS

7 ONE BEDROOM UNITS

1 TWO BEDROOM UNIT

13 UNITS

**TOTAL SF PER FLOOR- 9,103 SF** 



GENERAL NOTE:

VERIFY AND CONFIRM ALL CONDITIONS AND/OR DIMENSIONS SHOWN PRIOR TO COMMENCING CONSTRUCTION OR ORDERING MATERIALS. NOTIFY ARCHITECT OF ANY INCONSISTENCIES FOR REVIEW AND APPROVAL BEFORE PROCEEDING WITH CONSTRUCTION.

A3

LIGHTHOUSE A METER WA

J. Edward Rock AME

Architect

617-290-5161

REVISED 05/04/18
AS NOTED
BY: GSD & JC
D BY: JER

DATE: REVI
SCALE:
DRAWN BY:
CHECKED BY:

OPOSED THIRD FLOOR

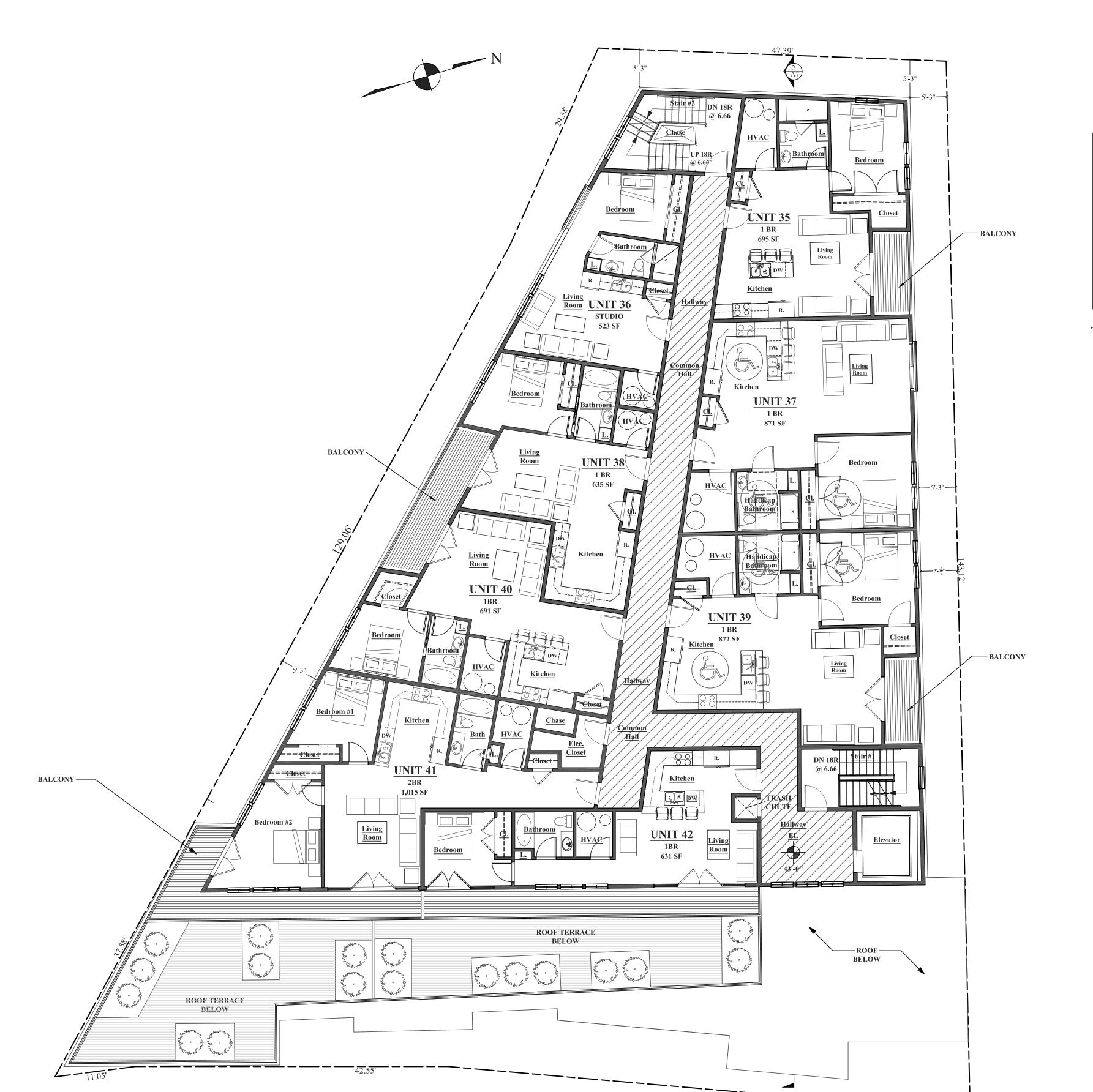
PARTMENT BUILDING
ACE ST, ROXBURY, MA 02120



REVISED 05/04/18
AS NOTED
AY: GSD & JC
D BY: JER

DATE: REVI
SCALE:
DRAWN BY:
CHECKED BY:

APPROVAL BEFORE PROCEEDING WITH CONSTRUCTION.





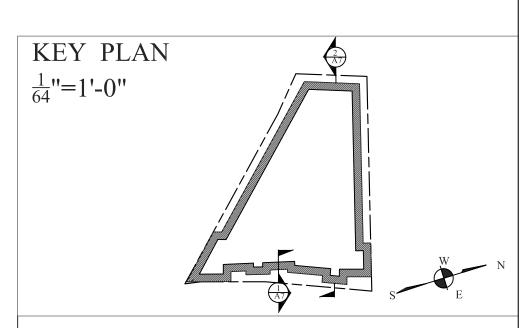
1 STUDIO UNITS

6 ONE BEDROOM UNITS

1 TWO BEDROOM UNIT

8 UNITS

TOTAL SF PER FLOOR- 6,679 SF



GENERAL NOTE:


VERIFY AND CONFIRM ALL CONDITIONS AND/OR DIMENSIONS SHOWN PRIOR TO COMMENCING CONSTRUCTION OR ORDERING MATERIALS. NOTIFY ARCHITECT OF ANY INCONSISTENCIES FOR REVIEW AND APPROVAL BEFORE PROCEEDING WITH CONSTRUCTION.

A5

REVISED 05/04/18
AS NOTED
AY: GSD & JC
D BY: JER

DATE: REVI
SCALE:
DRAWN BY:
CHECKED BY:

AMENDMENT # 1 5/04/2018



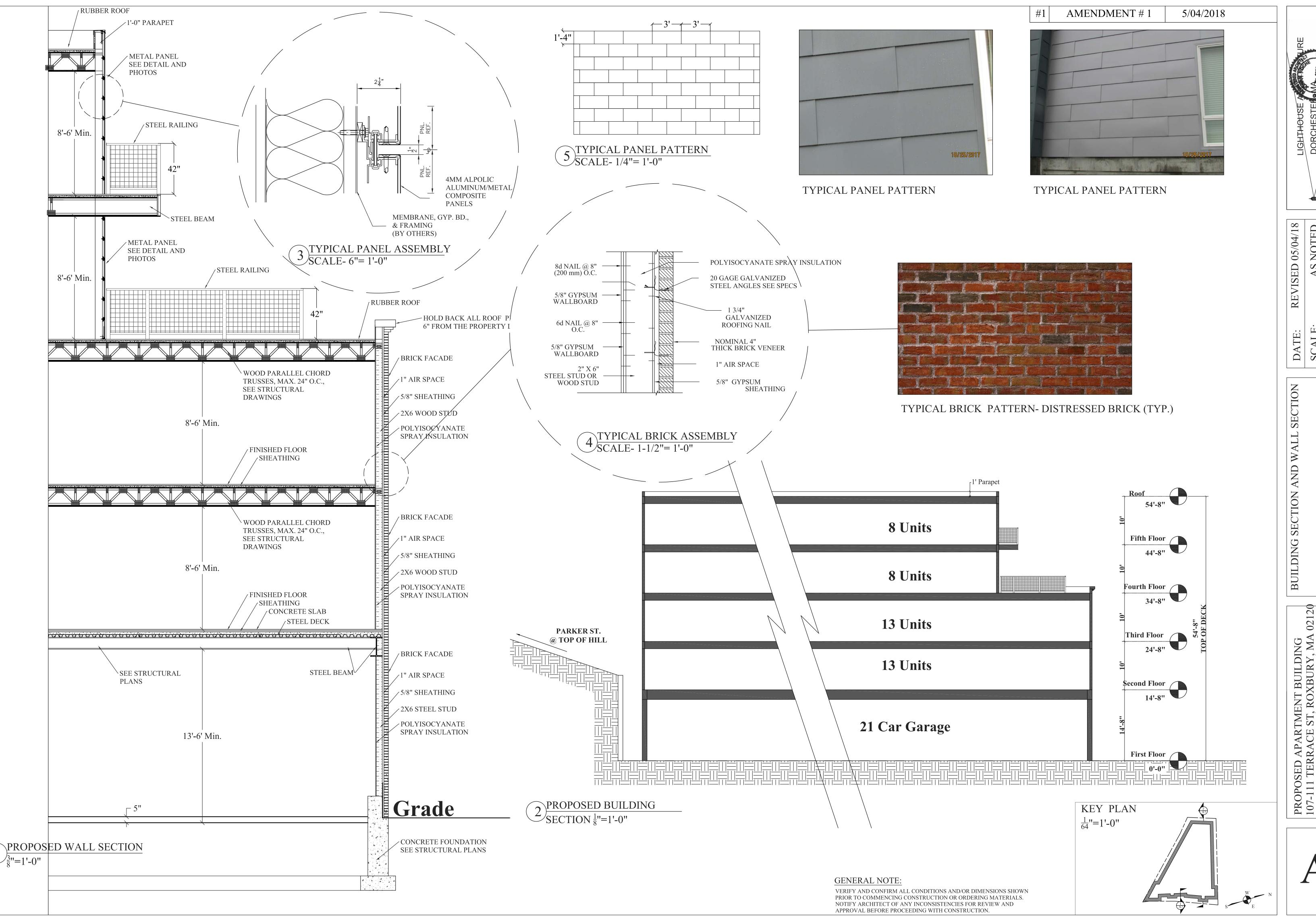
REVISED 05/04/18
AS NOTED
BY: GSD & JC
DBY: JER

DATE: REVI
SCALE:
DRAWN BY:
CHECKED BY:

GENERAL NOTE:

KEY PLAN  $\frac{1}{64}$ "=1'-0"

VERIFY AND CONFIRM ALL CONDITIONS AND/OR DIMENSIONS SHOWN PRIOR TO COMMENCING CONSTRUCTION OR ORDERING MATERIALS. NOTIFY ARCHITECT OF ANY INCONSISTENCIES FOR REVIEW AND APPROVAL BEFORE PROCEEDING WITH CONSTRUCTION.



AS NOTED
GSD & JC
JER

DATE: REV
SCALE:
DRAWN BY:
CHECKED BY:



 $\frac{1}{64}$ "=1'-0"





 $\frac{1}{8}$ "=1'-0"

GENERAL NOTE:

VERIFY AND CONFIRM ALL CONDITIONS AND/OR DIMENSIONS SHOWN PRIOR TO COMMENCING CONSTRUCTION OR ORDERING MATERIALS. NOTIFY ARCHITECT OF ANY INCONSISTENCIES FOR REVIEW AND

APPROVAL BEFORE PROCEEDING WITH CONSTRUCTION.

DATE: REVISED 05/04/18
SCALE: AS NOTED
DRAWN BY: GSD & JC
Arc
Arc
CHECKED BY: JER

PROPOSED FRONT AND RIGHT ELEVATION

> PROPOSED APARTMENT BUILDING 107-111 TERRACE ST, ROXBURY, MA 02120

> > A8





A9