

#### present day

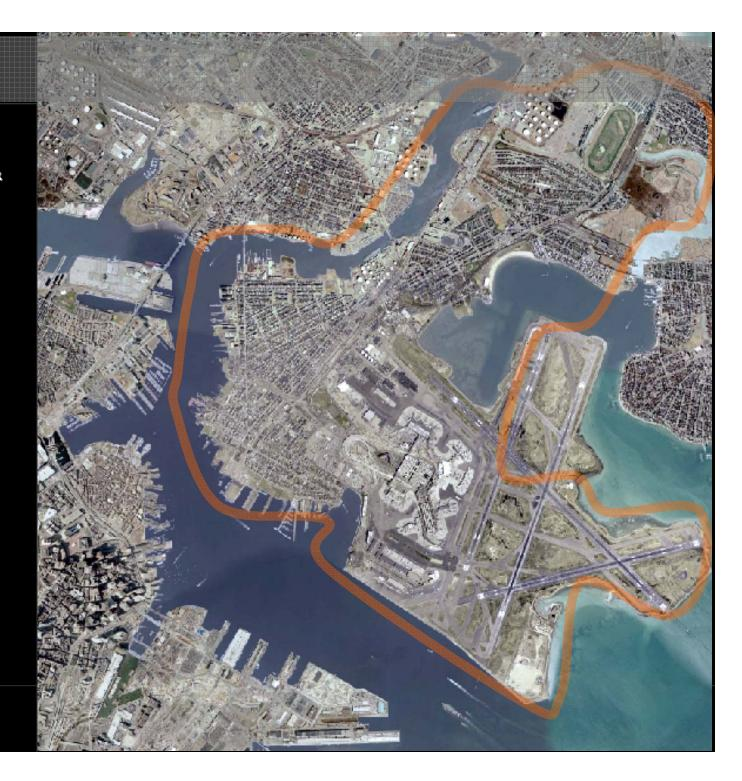
- unique gateway
- peninsula separated from Downtown by the Boston Harbor
- connected by three vehicular tunnels + subway line
- water transportation connectivity potential
- home to Boston's Logan International airport & a major gateway to Boston





### present day

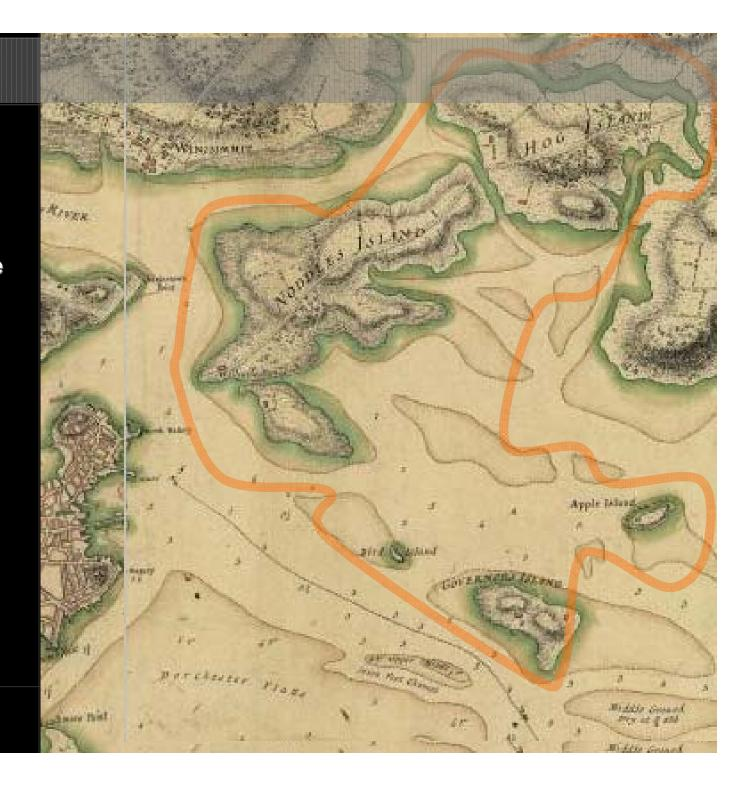
- cumulative visions & redevelopment efforts
- strategic location within the Harbor & proximity to Downtown





history of gaining ground

- originally five separate islands
- connected over time with landfill





# history of gaining ground


- originally five separate islands
- connected over time with landfill
- more historic residential areas rest on the terra firma of those islands
- recent waterfront developments on filled tidelands





# historic growth & prosperity


- colonial maritime center for trade
- building of famous wooden clipper sailing ships
- economic prosperity attracted immigrants, mid 19th century





# historic growth & prosperity

- colonial maritime center for trade
- building of famous wooden clipper sailing ships
- economic prosperity attracted immigrants, mid 19th century
- one of City's few neighborhoods created on a formal urban grid plan, 1830s






#### transportation

- important role in shaping neighborhood
- mass transit innovative underwater subway tunnel connecting rest of the city,1904
- Logan Airport precursor early 1920s
- vehicular tunnels to rest of Boston: Sumner, Callahan & Williams tunnels, 1934, 1961, 1995
- 42% of City's wholesale & transportation jobs
- 55% of EB residents employed in wholesale & transportation jobs





#### demographics


- •today, 38,000 people
- •22,000 jobs = 4% of Boston total
- •MHI ~\$31,000
- diverse
  - Italian, Irish, Salvadoran, Colombian, North African
  - long-time residents
  - new immigrants
  - young professionals
- 15,000 housing units
- Boston Census updatepopulation increase





#### market conditions

- underutilized industrial
   + maritime properties
   became attractive
- '90s economic boom impetus
- outstanding views + Downtown proximity via transit
- demand for marketrate + affordables





#### opportunity + planning

- City + community desire to manage growth + promote revitalization
- connecting old neighborhoods with new ones







### MUNICIPAL HARBOR

EAST BOSTON WATERFRONT DISTRICT


MUNICIPAL HARBOR PLAN OF THE CITY OF BOSTON

#### opportunity + planning

- City + community desire to manage growth + promote revitalization
- connecting old neighborhoods with new ones

#### extensive planning

- Art. 53 ('93)
- EB Master Plan ('00)
- EB Municipal Harbor Plan ('02)



CITY OF BOSTON Thomas M. Menino

Redevelopment Aut Mark Maloney Director

Prepared by ICON architecture, inc

MARCH 2002

East Boston

master planning directives + community vision

- protecting historic + architectural character
- connecting neighborhoods to via open space networks
  - + Harbor Walk
- extending historic residential areas to underutilized waterfront
- creating mixed-use waterfront destinations





public investment +
community efforts


- State's \$3.8B Harbor Clean-Up
- Deer Island Sewage Treatment Plant
- Central Artery / Tunnel Project
- Maverick T station
- new parklands
- EB Greenway cleanup
- extensive community involvement





# recent zoning amendments

- Eagle Hill Historic District protection
- EB Greenway open space protection
- Inner Harbor waterfront redevelopment & activation

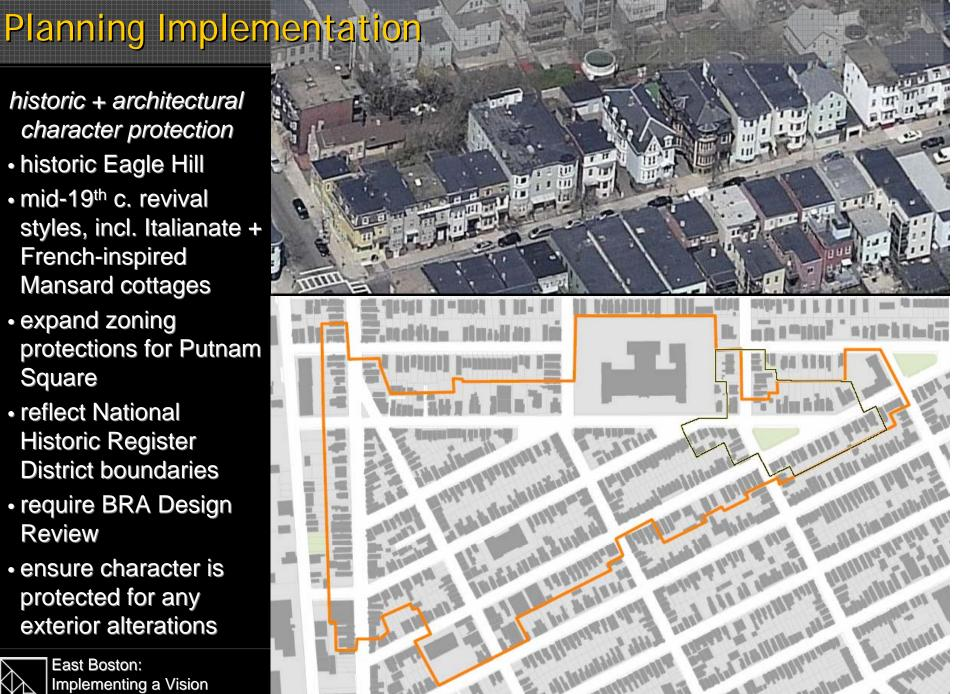




### historic + architectural character protection

- historic Eagle Hill
- mid-19th c. revival styles, incl. Italianate -French-inspired Mansard cottages
- expand zoning protections for Putnam Square
- reflect National Historic Register District boundaries
- require BRA Design Review
- ensure character is protected for any exterior alterations

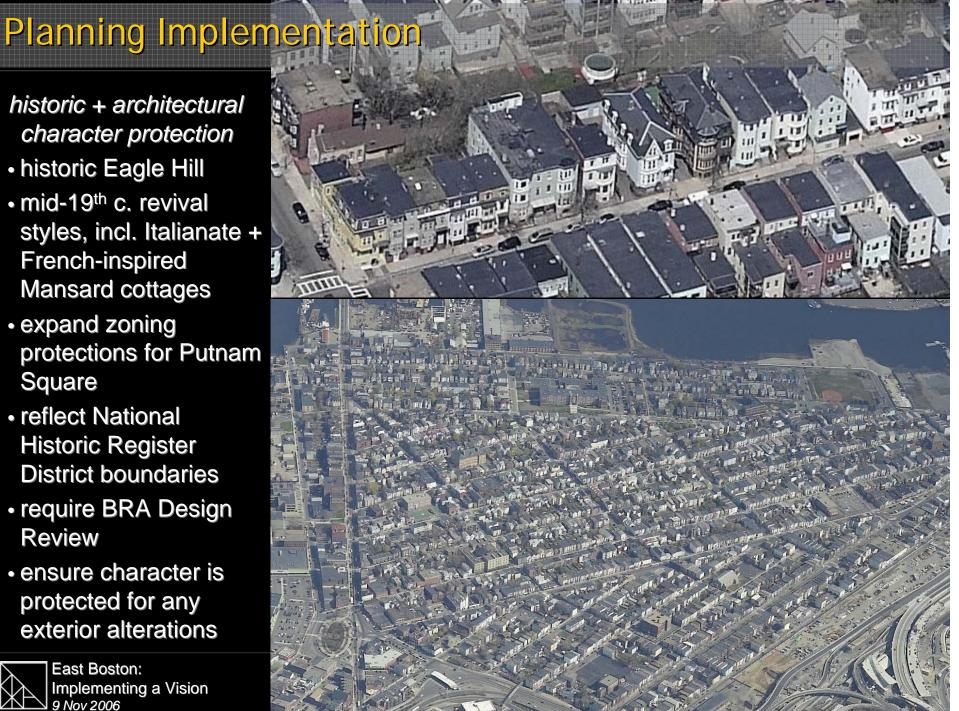




### historic + architectural character protection


- historic Eagle Hill
- mid-19th c. revival styles, incl. Italianate -French-inspired Mansard cottages
- expand zoning protections for Putnam Square
- reflect National Historic Register District boundaries
- require BRA Design Review
- ensure character is protected for any exterior alterations






### open space protection

- East Boston
   Greenway phase I
- rezoned to OS-P
- reflect improvements
- protect against development
- community clean-up endeavor



#### open space protection

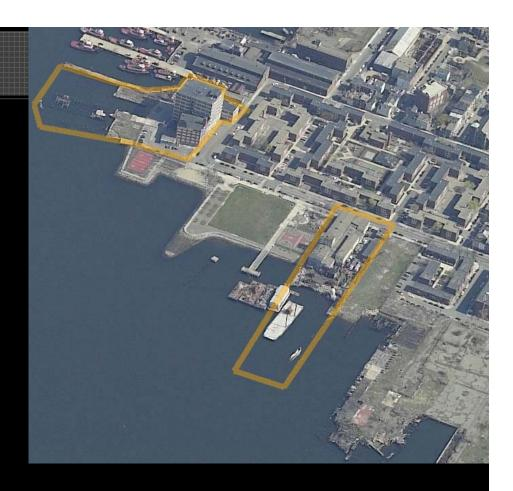
- neighborhood connectivity & valuable amenity
- part of Corridor Enhancement subdistrict
- N-S spine connection
  - + buffer
- Link to future waterfront open space Harbor Walk





#### waterfront revitalization

- rezoned two Inner Harbor waterfront areas
- New Street + Hodge
- Master + Harbor planning consistency
- encourage
  - mixed-use development
  - range of retail, office + residential uses
  - destinations
  - avoid missing gaps along waterfront



#### waterfront revitalization

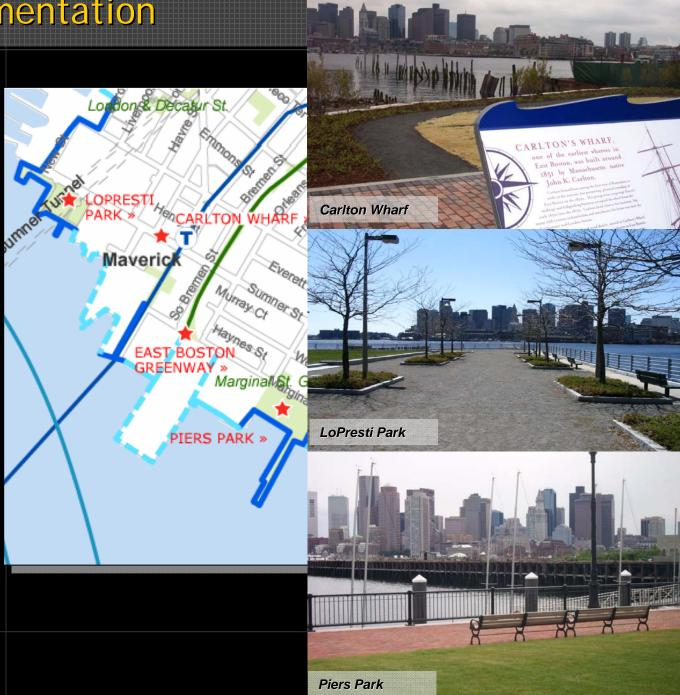
- rezoned two Inner Harbor waterfront areas
- New Street + Hodge
- Master + Harbor planning consistency
- encourage
  - mixed-use development
  - range of retail, office + residential uses
  - destinations
  - avoid missing gaps along waterfront





#### waterfront activation

- Harbor Walk
- public access to waterfront
- extend public realm
- links waterfront developments
- public access to waterfront





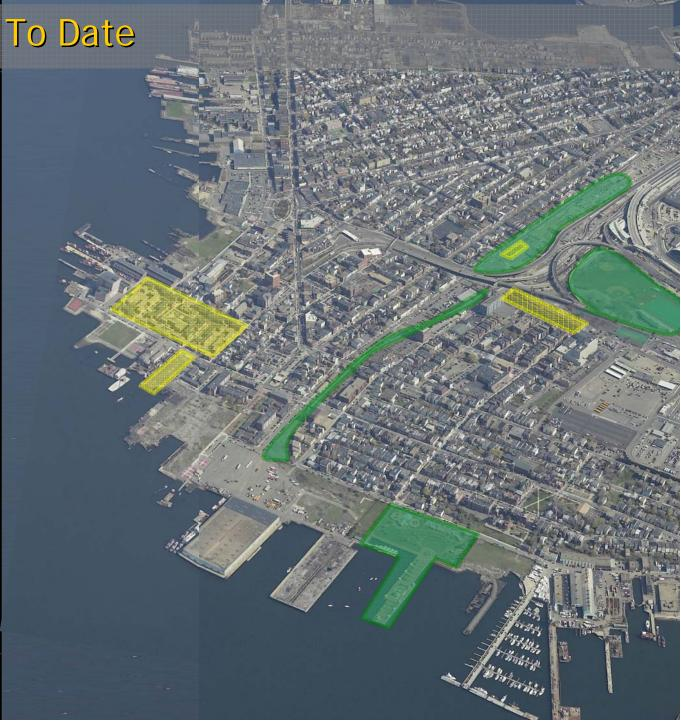
consistent with master planning goals

#### residential

- Porter 156 Lofts
- Maverick Landing + Carlton Wharf

open space + recreation

- Piers Park
- Bremen Street + Memorial Parks + EB YMCA





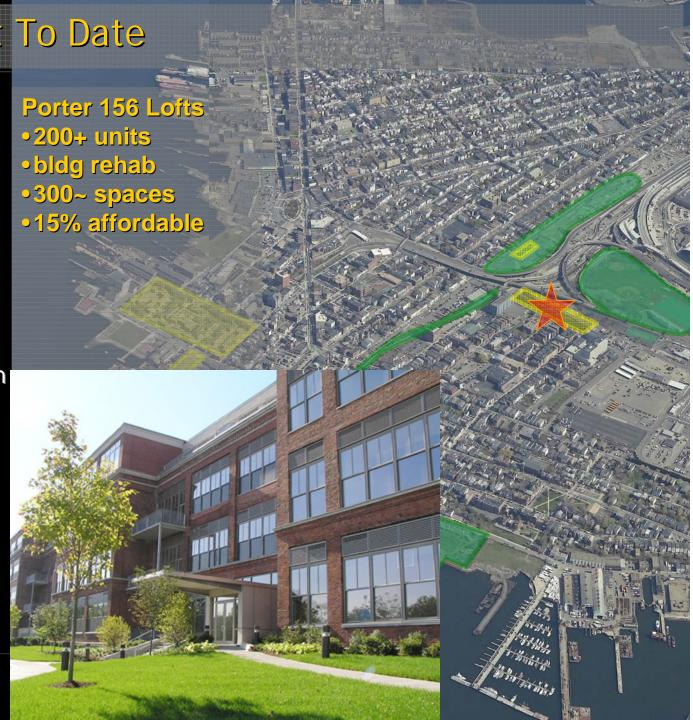
consistent with master planning goals

residential

- Porter 156 Lofts
- Maverick Landing + Carlton Wharf

open space + recreation

- Piers Park
- Bremen Street + Memorial Parks + EB YMCA





consistent with master planning goals

#### residential

- Porter 156 Lofts
- Maverick Landing + Carlton Wharf

open space + recreation

- Piers Park
- Bremen Street + Memorial Parks + EB YMCA

Mayerick Landing

426 DUs

waterfront views

photovoltaics

rental townhouses +

duplexes, mid-rise

apartments, + 7-story

condominium

restored street pattern







consistent with master planning goals

#### residential

- Porter 156 Lofts
- Maverick Landing + Carlton Wharf

open space + recreation

- Piers Park
- Bremen Street + Memorial Parks + EB YMCA





consistent with master planning goals

#### residential

- Porter 156 Lofts
- Maverick Landing + Carlton Wharf


open space + recreation

Piers Park

#### Piers Park Ph.1

- of acres
- amphitheater
- outdoor fitnesssystem
- · large playground
- pavilions +
- center center





consistent with master planning goals

#### residential

- Porter 156 Lofts
- Maverick Landing + **Carlton Wharf**

open space + recreation

- Piers Park
- Bremen Street + **Memorial Parks + EB YMCA**

#### Parks

- •40+ ac. open space
- •transforming parking lots + viaduct areas YMCA
- historic engine house rehab
- community space, daycare, health facility









## Future Redevelopment

# consistent with master planning goals

- Clippership
- Piers Park Ph.II
- East Pier –
   Portside at Pier 1
- Hodge Boiler Works







### Vision Realized

# collective vision implemented

- reconnected neighborhood to its waterfront
- waterfront destinations
- marina + water transit
- new parks system
- 1,700± housing units

