

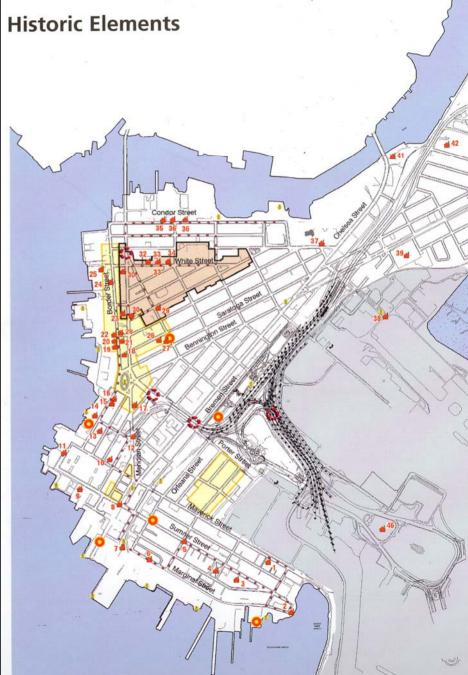
## East Boston Waterfront Historical Workshop

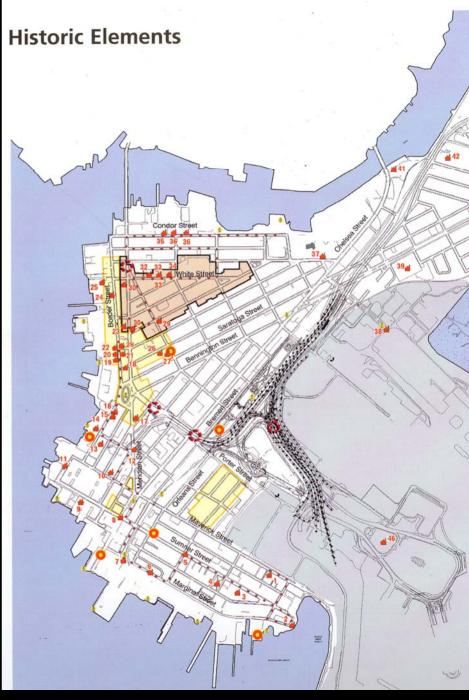
The Cecil Group and Nancy S. Seasholes Atlantic Works Cultural Exchange Center February 22, 2008













	0.8.9	Al alles and the
gs and Company Paint Pactory	March	The second have
and Eng. Company of Boston	- Al	· A 10
d Street Railway Car House		Canal III
Building		and the second
nts Home	>	The second second
0 /	21	170 Border Street
reet National Register District	22	Chase's Carpentry Shop
worth Machine Company	23	Sturgevant Saw and Planing Mill
one Shoe Company	24	McLaren Shop and Sawmill
nfectionary Co.	25	129 Border Street
k Square	26	Bostop East Site )
eet National Register	27	American Architectural Iron Com
Street Bank	28	Atlantic Works Boiler Shop
/Ladder 2	29	Building No. 8, Boston Cold Store
of the Most Holy Redeemer	30	Hodge Boiler Works Shop & Offic
ton Police Station	31	Westerbeke Marine Industries Su
White Health Unit	32	Boston Public Library - East Bosto
ichool	33	George J. Bailey House
eet Gymnasium and Public Bath	34	Logan International Airport
Squarel		
	the state of the s	the second se

21

Source: Massachusetts Historical Commission, Inventory of Historic and Archaeological Assets of the Commonwealth

800'

400'

600

1

34

## Themes

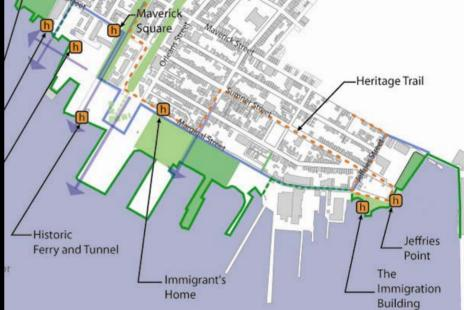
I. Shipping (freight and passenger)

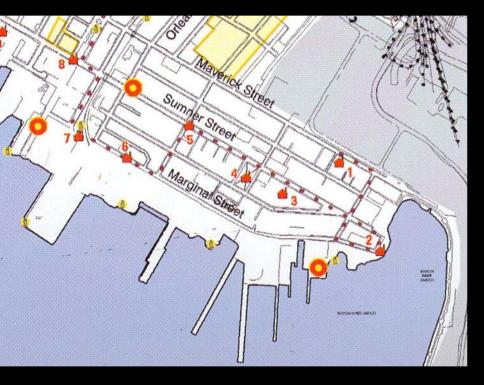
- II. Shipbuilding and related industries
- III. Railroads (freight and passenger)

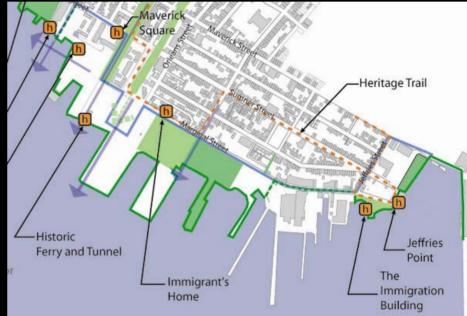
IV. Immigration


V. East Boston history


















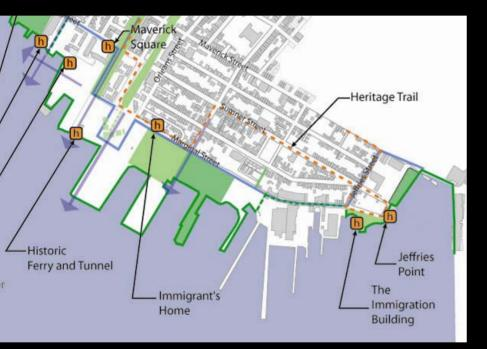


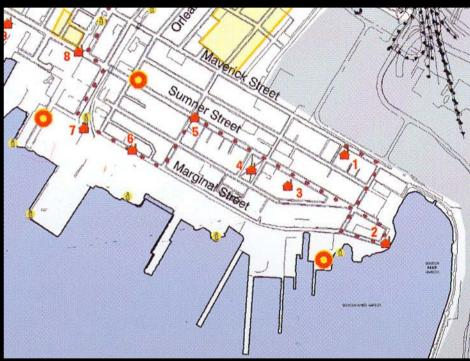





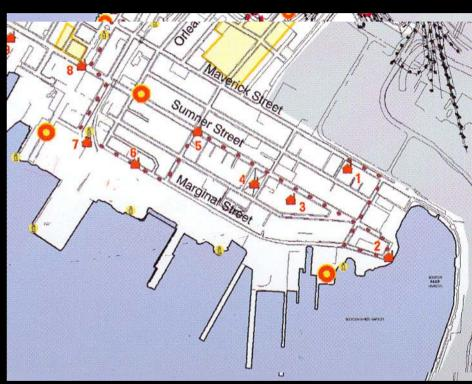




















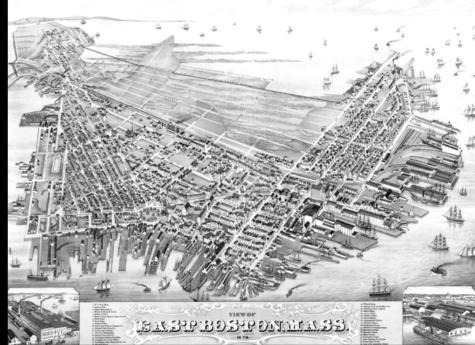




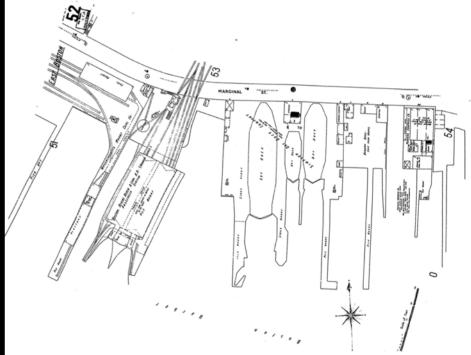



















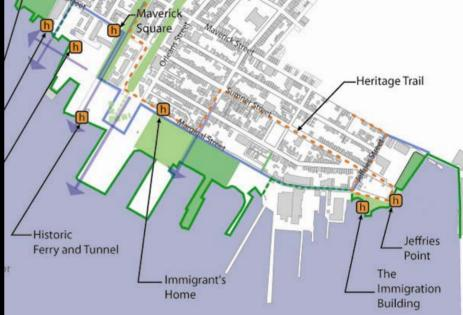
















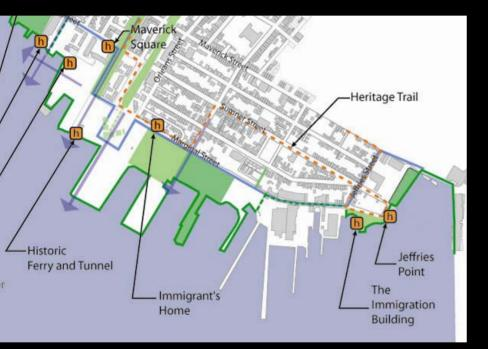






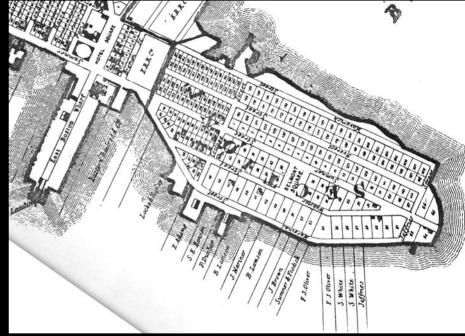


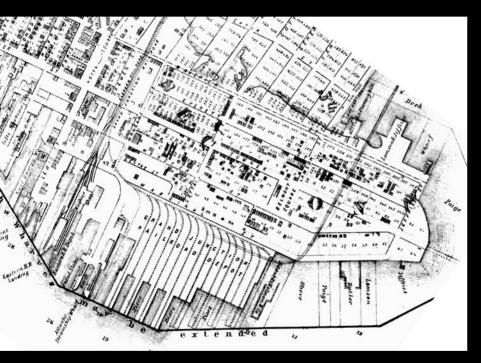


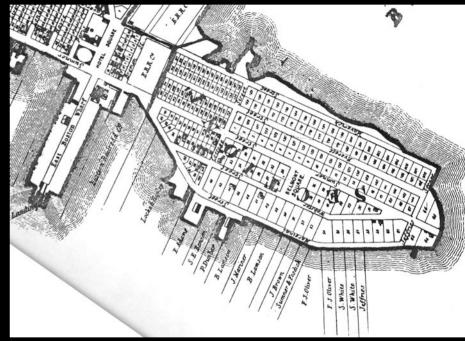































## WEST PANELS

THESE IMAGES REPRESENT CULTURES THAT SHAPED EAST ROSTON AND GAVE IS THE PEOPLE WHO LIVE HERE NOW

THEY SHOW BOTH THE ESPURANCE AND THE FRACELITY OF CULTURAL DENTITY SUVERAL ARTHACTS THAT INSPIRED THESE DESIGNS WERE DESTROYED BY WAR

OUR COMMON HERITAGE AS A UNITED PEOPLE GLOWS WITH THE EXUBERANT VARIETY OF CELTURES FROM OTHER DAYS CELEBRATED HERE WEREPETERS HOMAGE BYA WITH FAST WE HELP MASPIRE A PEACEFUL FUTURE.

## WMP REIMANN & DAUGHTER


EUROPP GERMANE VIRINGENOU ELX-BORN CONSET PANEL XXI SWITZER, NOD PEAR OF BERKE & EDELWHASS DER LIDY, DIAGES XX-AUSPREAL HORNE AFLORED MEN CELTIC BIADNAL BELT HODKIED TO BEC

NORTH FLOOP WEDEN TWIN SERPENIS RUSE STONE AT NORWST. FLILMLIKK FLOWIKS DUREDIDERED LINES A. FLOWERIN, COLDON & BOLVIN CANER MODERAL UNING DENMARK RORSE HAMMEREN FRONZE VLILS S

BRITISH KLEN & EUROPY SGLAND EXTWINED ANIMUS WORDEN CASKET PANET VIII. FRANCT ORNAMENTAL OPES WORK CIPELIA CASI REPORT DISK RAS BC




LUROPE HOLLAND DRANGE TREE4 SION NOODFARDING NWS TOBECOMMENT DIALOUTSE REPEATING







































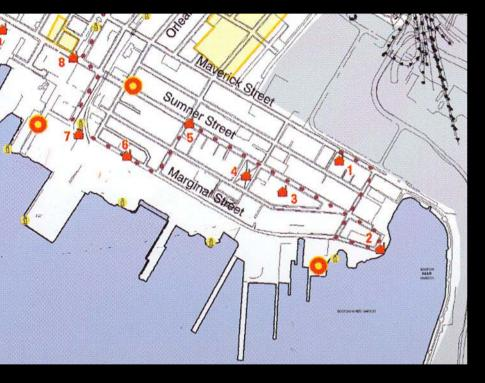




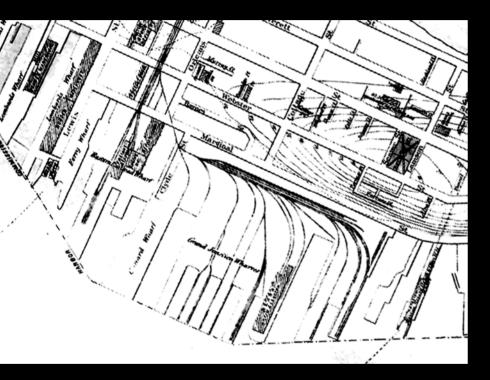




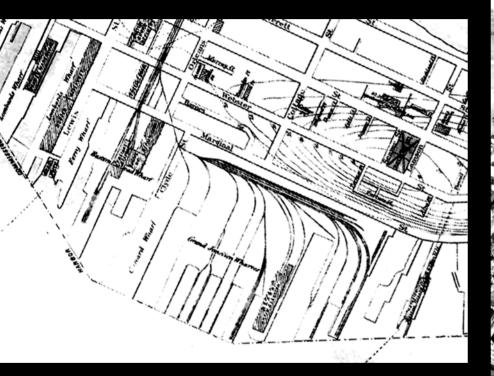





























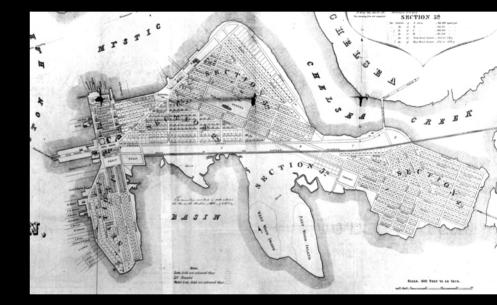




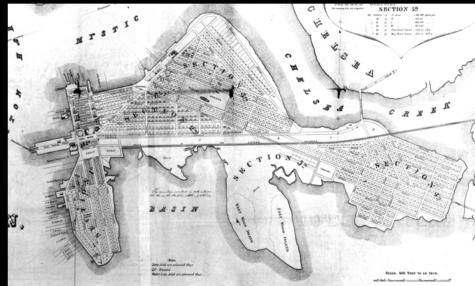







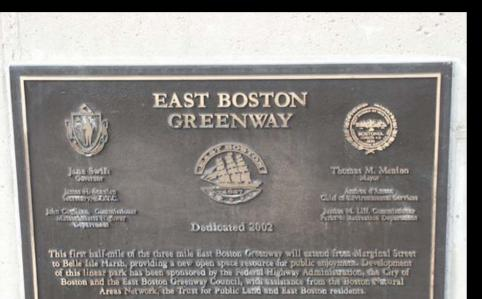














For many decades this site served as a busy railroad corridor that was important in the history and development of commerce in East Boston. The railroad caboose has been donated by Conrail Railroad Corporation. A similar caboose was often stationed close by and served as a kitchen facility for dock workers unloading ships at the adjacent East Boston piers.








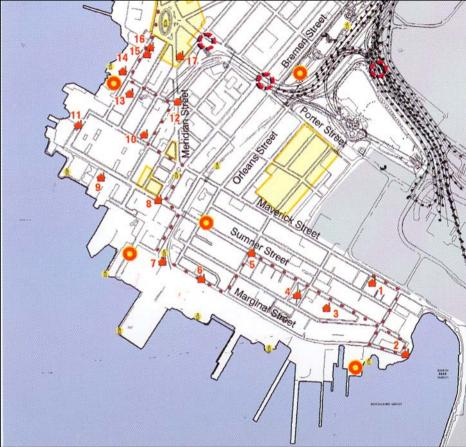











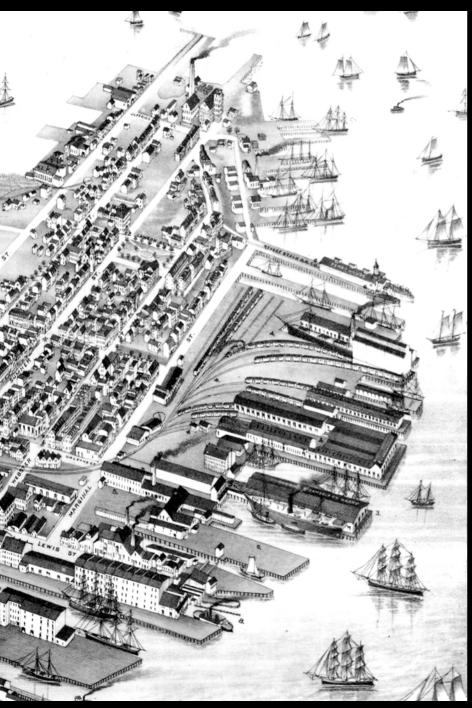














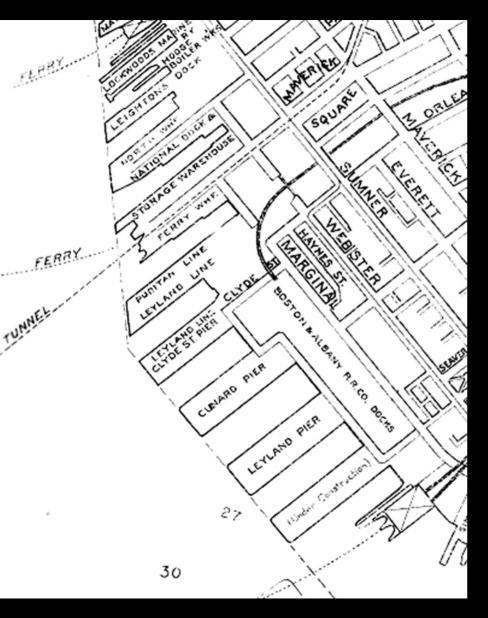




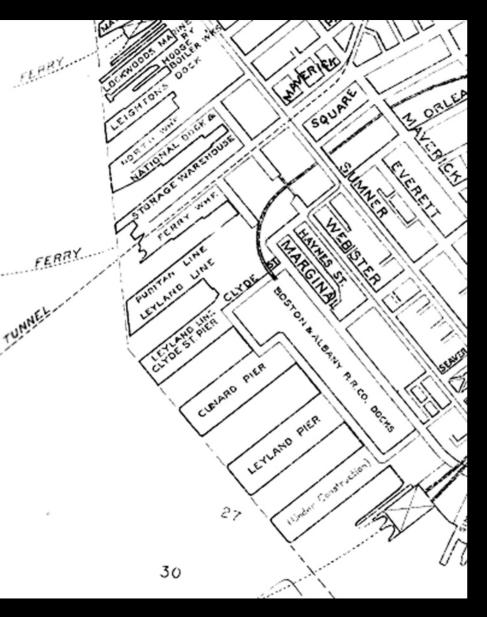




























#### I. Shipping (freight and passenger)

Grand Junction RR Wharves Cunard Wharf

### II. Shipbuilding and related industries

? Massport shipyard Piers Park McKay pavilion and painting McKay bust in Bremen St. Park

## III. Railroads

BRB&L tunnel Grand Junction RR Eastern RR/Boston & Albany RR (Greenway) - caboose plaque

#### IV. Ferries and tunnels

BRB&L ferry South Ferry Blue Line tunnel

#### V. Immigration

Immigration Building Golden Stairs Immigrants House Piers park panels ?Cunard Wharf

## VI. East Boston History

Piers Park medallion

Proposed interpretive material at Lewis Gateway to put the above into context, i.e., Noddles Island before 1833, the East Boston Co., and subsequent development

# Sites not included in above themes

Jeffries Point Yacht Club