

HOOK WHARF

HISTORY

- James Hook & Co. established on this location in 1925
- A family-owned business with a national reputation
- A working, water-dependent use on the waterfront







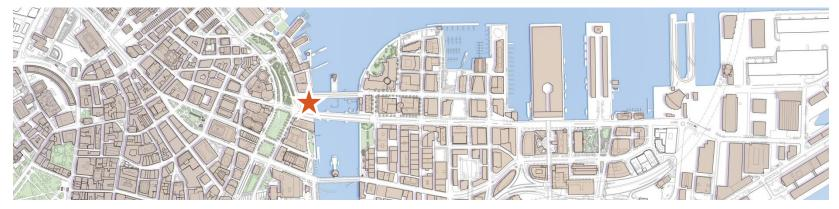


HISTORY




CONTEXT

- At the intersection of multiple initiatives on the waterfront
- A gap in the urban fabric
- A gateway to both the Innovation District and the Financial District









WATERFRONT INITIATIVES

- Fort Point Channel Watersheet Activation Plan
- Torrionic Chamier watersheet Activation Flan
- Downtown Waterfront Municipal Harbor Plan

Greenway District Planning Study

- Harborwalk
- Crossroads Initiative
- Old Northern Avenue Bridge



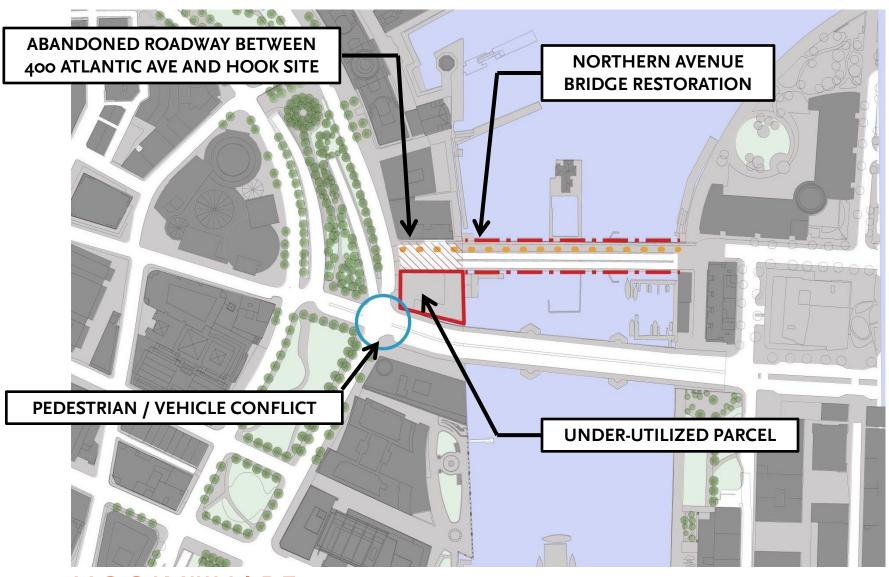




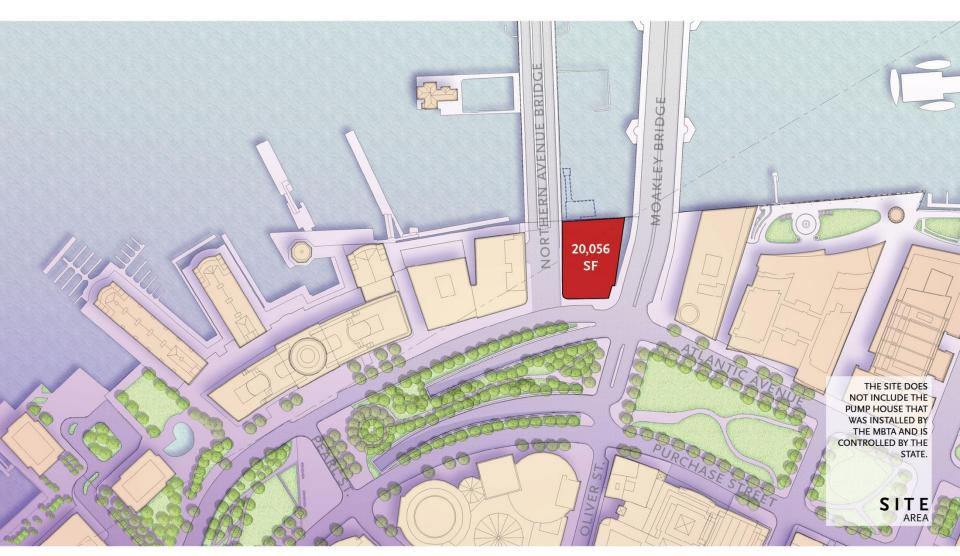


HOOK WHARF

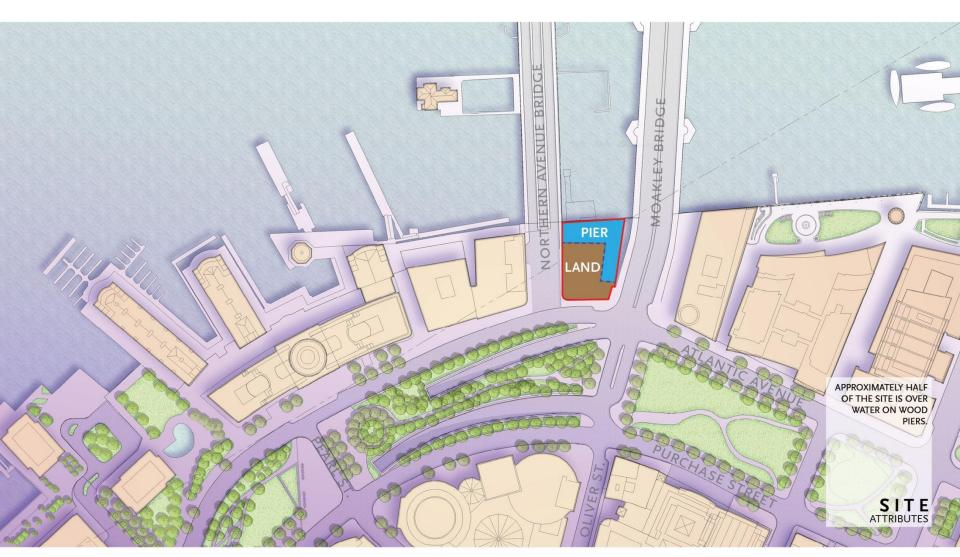
WATERFRONT OBSERVATIONS



SITE: CONTEXT



SITE: SURVEY



SITE: SETBACKS



SITE: POSSIBLE WATERFRONT ACCESS



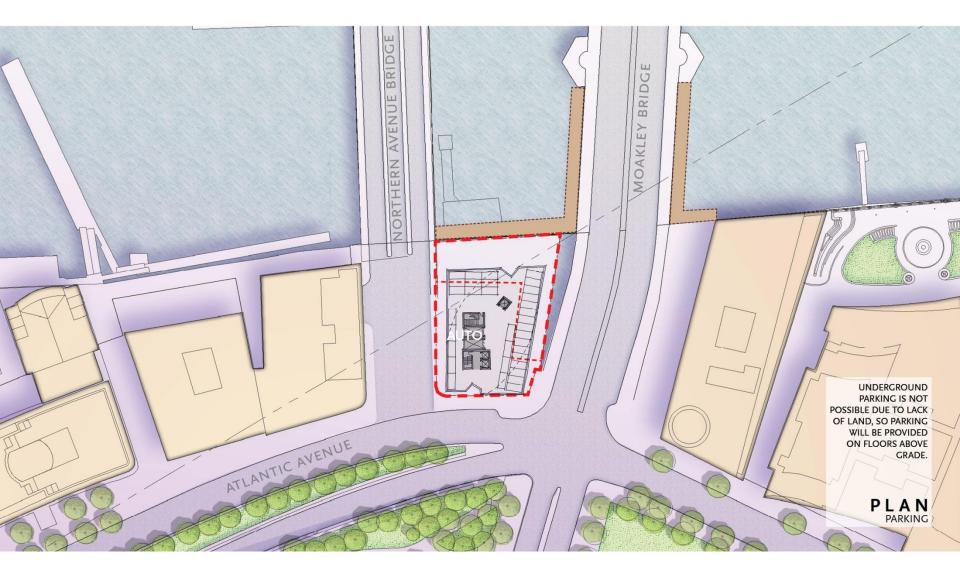
PLAN: GROUND FLOOR



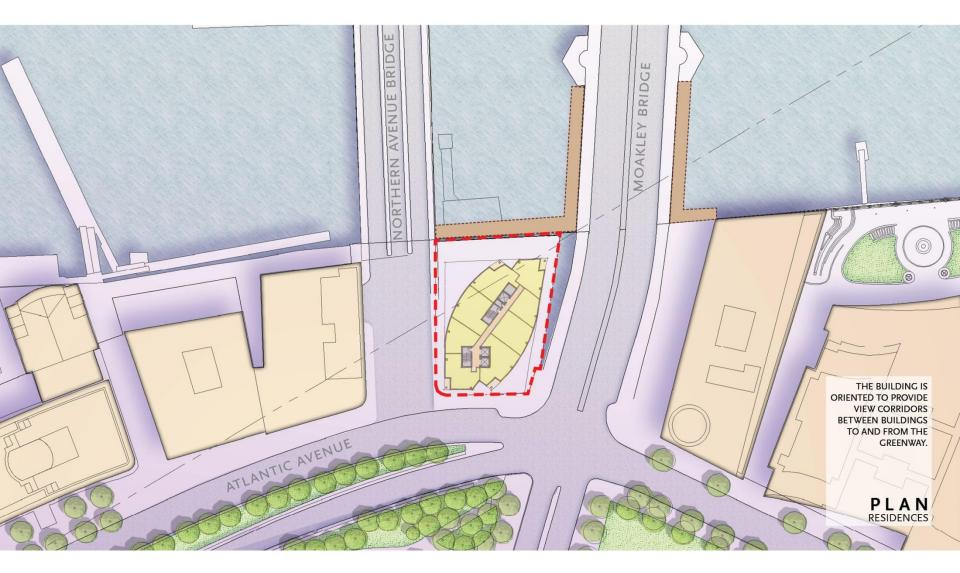
PLAN: GROUND FLOOR





PLAN: PARKING FLOORS




PLAN: RESIDENTIAL FLOORS



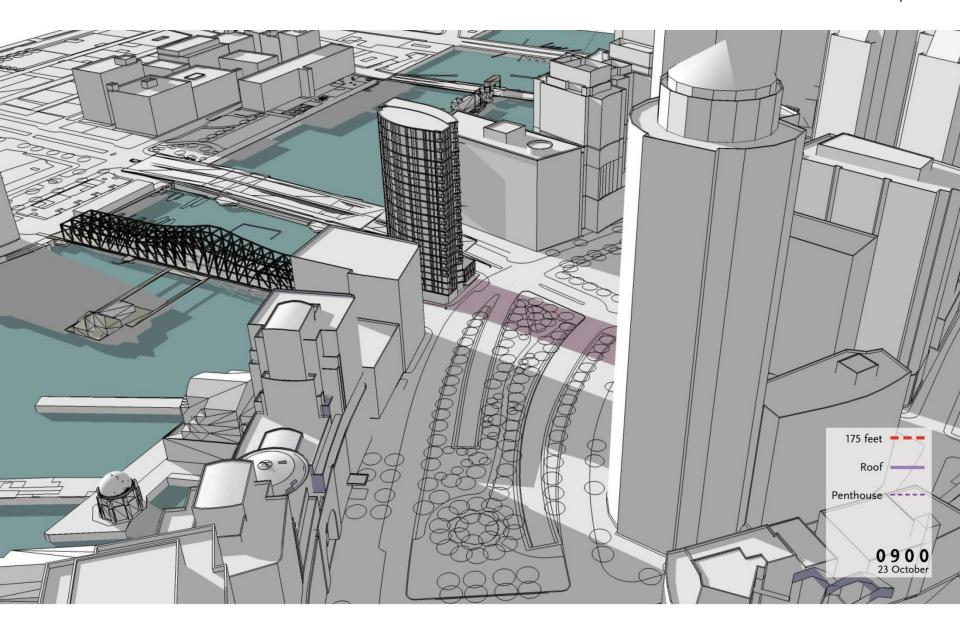


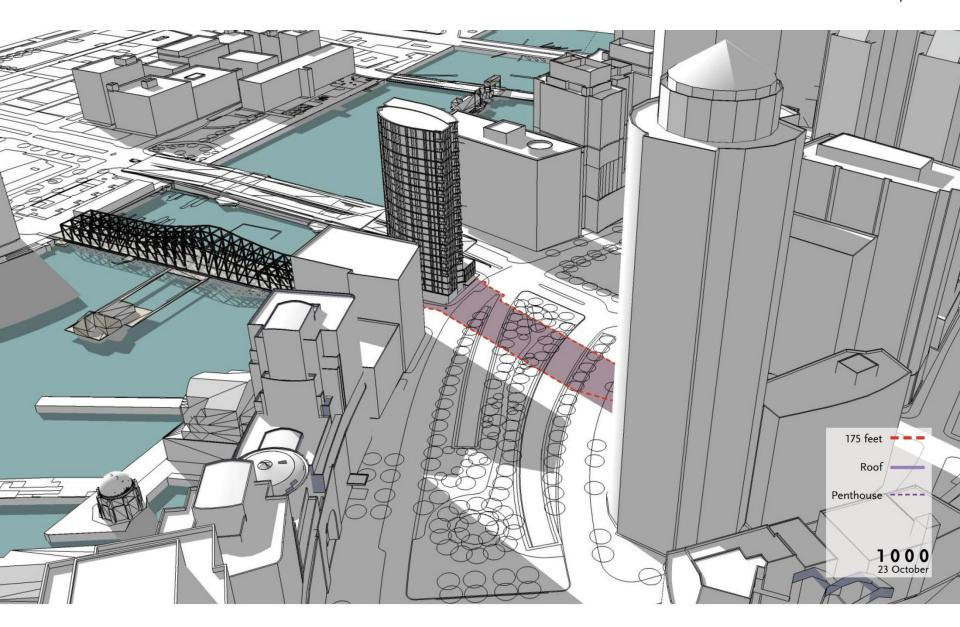


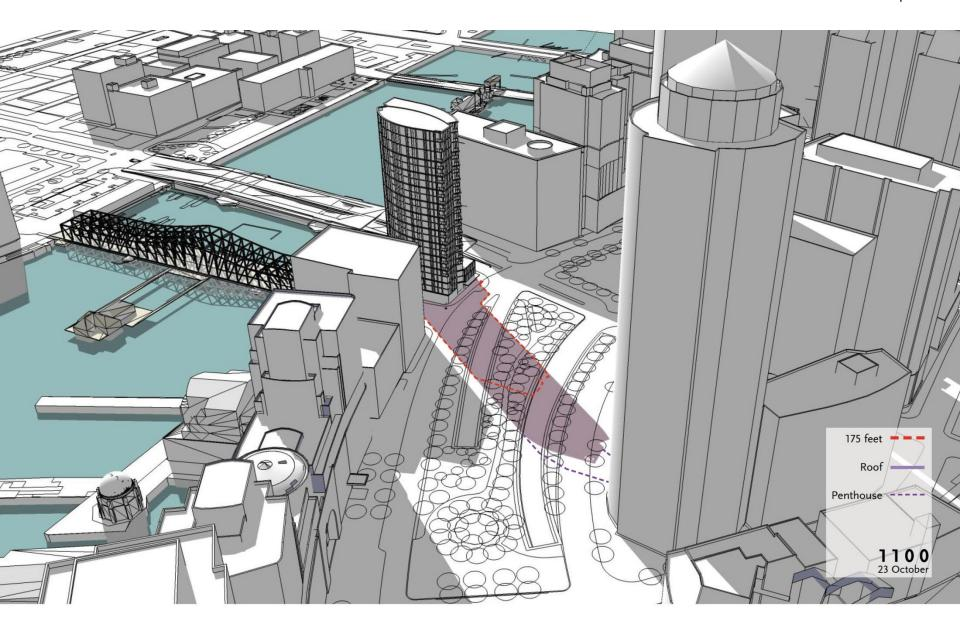





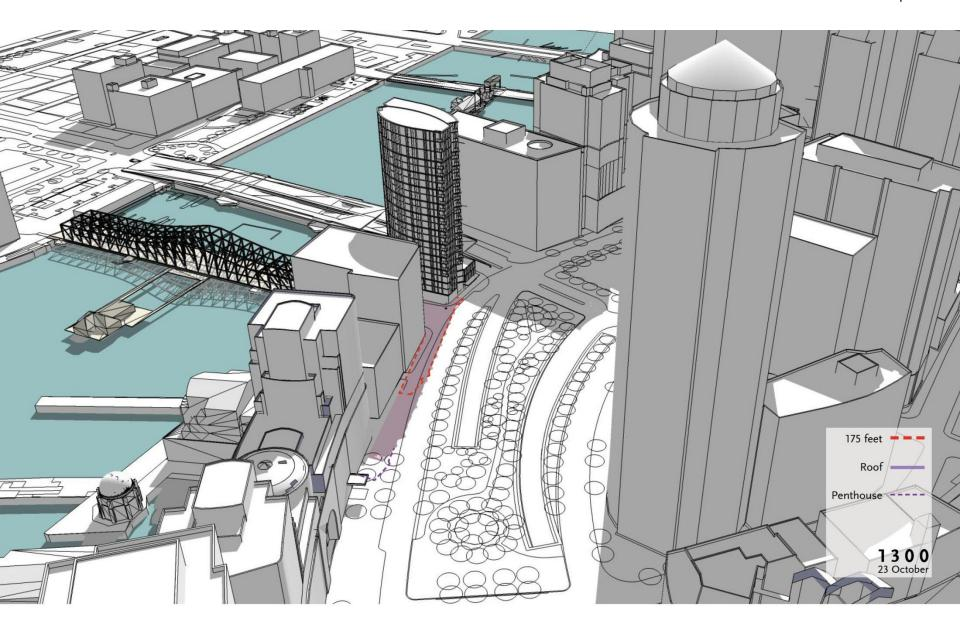


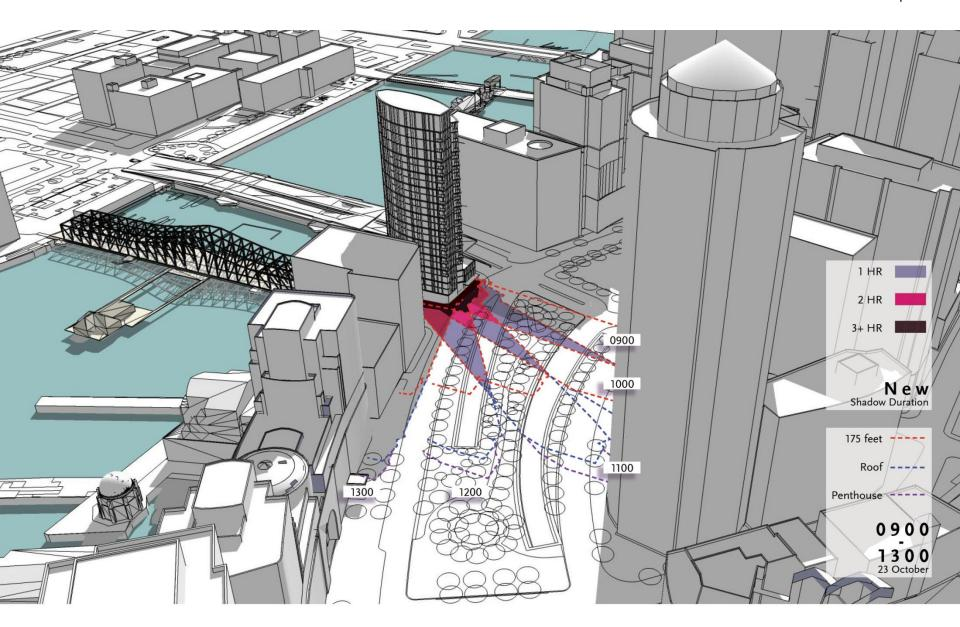




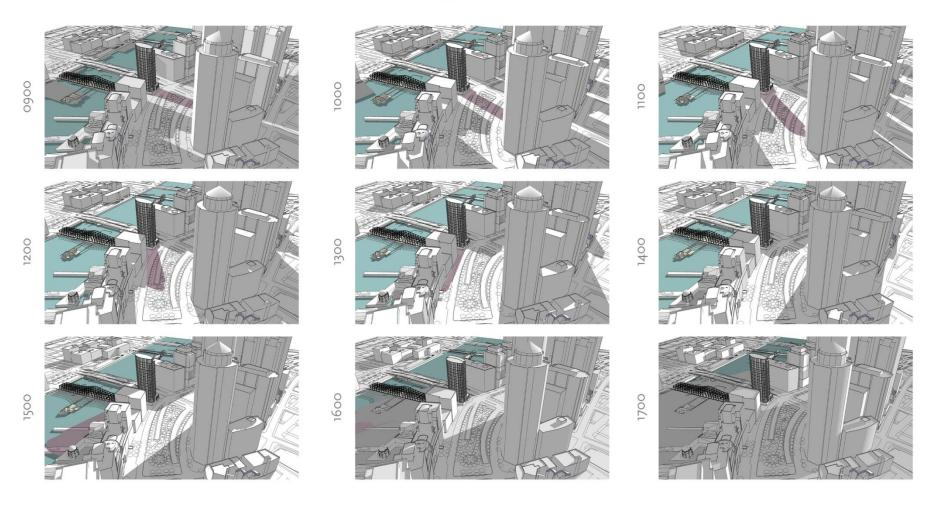


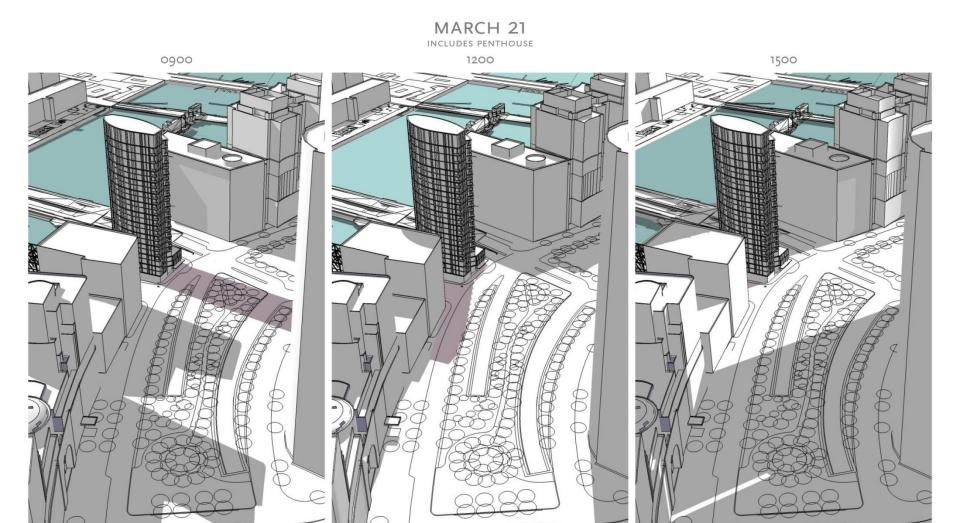


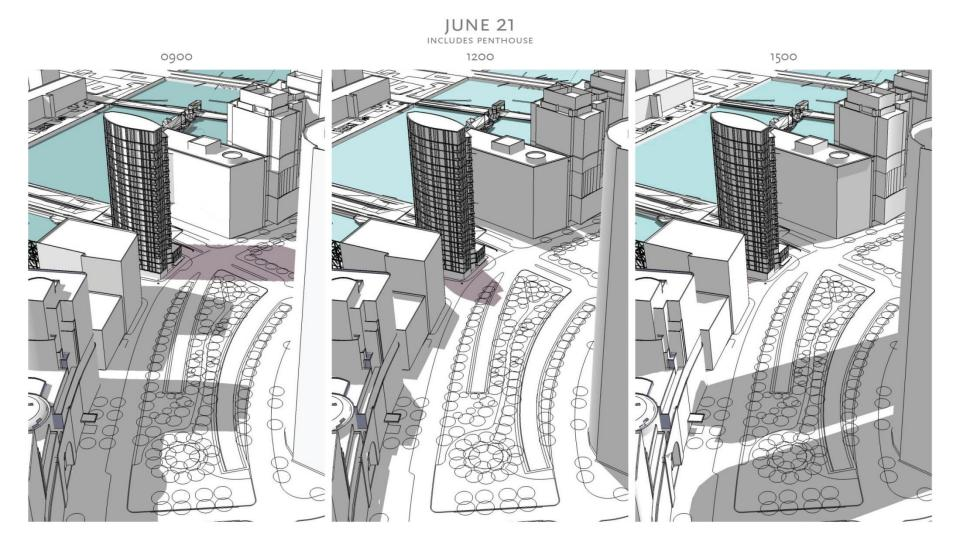




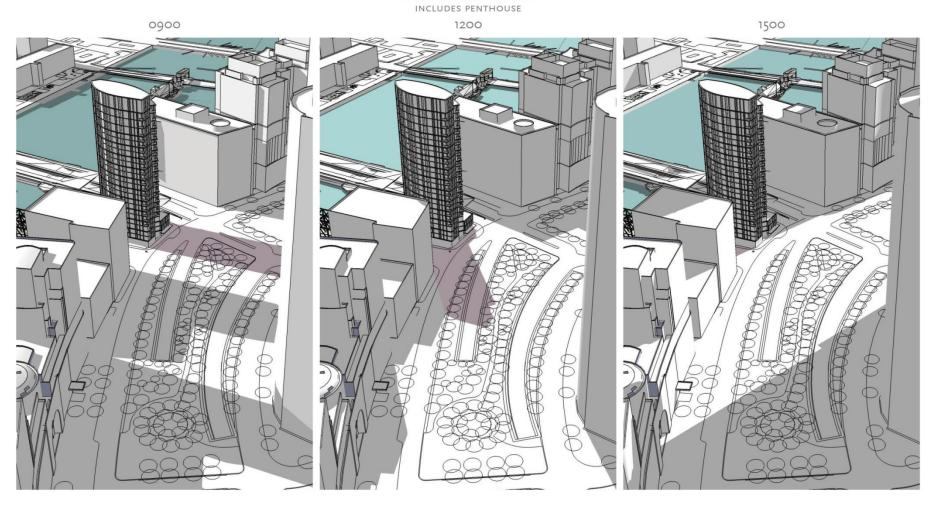
OCTOBER 23 INCLUDES PENTHOUSE








SEPTEMBER 21



DECEMBER 21

INCLUDES PENTHOUSE 0900 1500 1200



HOOK WHARF