Charlestown Navy Yard Community Meeting Brian P. Golden, *Director, Boston Planning & Development Agency* November 14, 2017

boston planning & development agency


Agenda

- Imagine Boston 2030
- Climate Ready Boston
- Charlestown Navy Yard Waterfront Activation & Public Realm Collaboration with National Park Service
- Project Updates



1

Imagine Boston 2030





A Waterfront for Future Generations

- Opportunities for expanding waterfront open space and public access
- Integration of Haborwalk with open space and pedestrian networks to connect Boston Harbor to inland neighborhoods
- Programming and activation to strengthen destination value
- Support for water transportation to strengthen waterfront access networks
- Prepare for climate change



boston planning & development agency



East Boston

In a time of rapid neighborhood change and increasing flood risk, East Boston's waterfront can host new housing, job centers, and a welcoming open-space system that meet the needs of local residents. An accessible waterfront can be created through investments in Harborwalk connectivity, expanded waterfront transportation networks, enhancements to the public realm along Chelsea Creek and the development of new, destination open space with iconic views of Downtown. Growth should be guided by community priorities for affordable housing and open-space access and respond to an evaluation of climate vulnerability and potential flood-protection strategies.



Charlestown

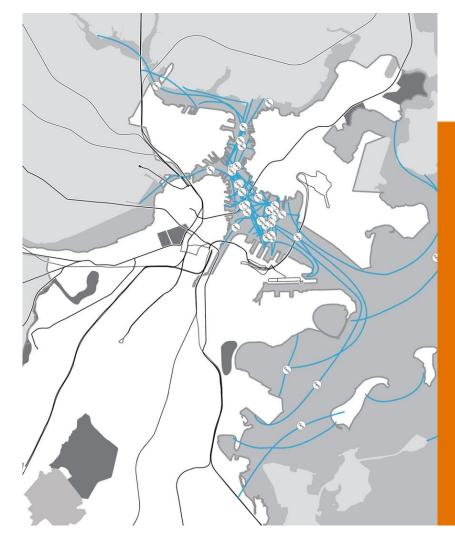
In Charlestown, a historic industrial waterfront has evolved to accommodate a mix of uses, from the Massport-owned Autoport to Spaulding Rehabilitation Hospital. The neighborhood's waterfront can become more active through investments in the Charlestown Navy Yard and mixed-use growth at Sullivan Square that is enabled by investments in open space and flood defenses along the Mystic River.



Charles River

Waterfront investments along the Charles River can improve water quality, strengthen existing open spaces, such as the Charles River Esplanade, and introduce new spaces-such as new open space at Beacon Yards-to enhance public access and interaction with the water. The development and implementation of flood-protection efforts will be critical to protecting areas along the Charles River, particularly near the Charles River Dam.

Water Transportation



Water Transportation Study Open House



Study Sponsors:

MassDOT

Massport

National Park Service Seaport Council of the Executive Office of Housing and Economic Affairs

Massachusetts Convention Center Authority

The Barr Foundation

Cabot Family Charitable Trust

Clippership Wharf Envoy Hotel Boston Harbor Now invites you to attend a Water Transportation Study Open House.

Get an update on the project and provide your feedback on ferry dock site selection around Boston Harbor and as gateways to the Boston Harbor Islands.

When: Thursday, November 16, 2017 11:00 AM to 7:00 PM (stop in when it's convenient for you)

Where: Leventhal Center

50 Rowes Wharf, Boston

Please RSVP if you plan to attend + learn more @ www.bostonharbornow.org/water-transportation-study





boston planning & development agency

2 **Climate Ready Boston**

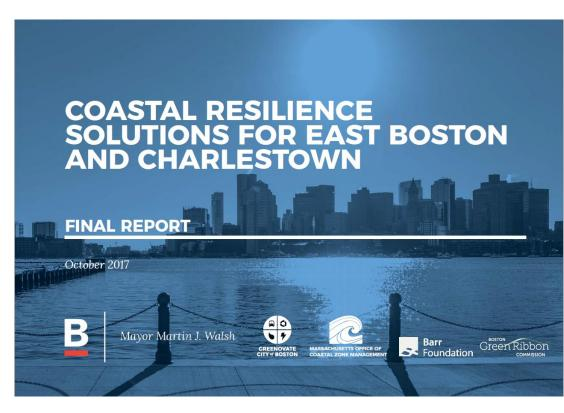




CZM CZM DECEMBER 2014 POSTON

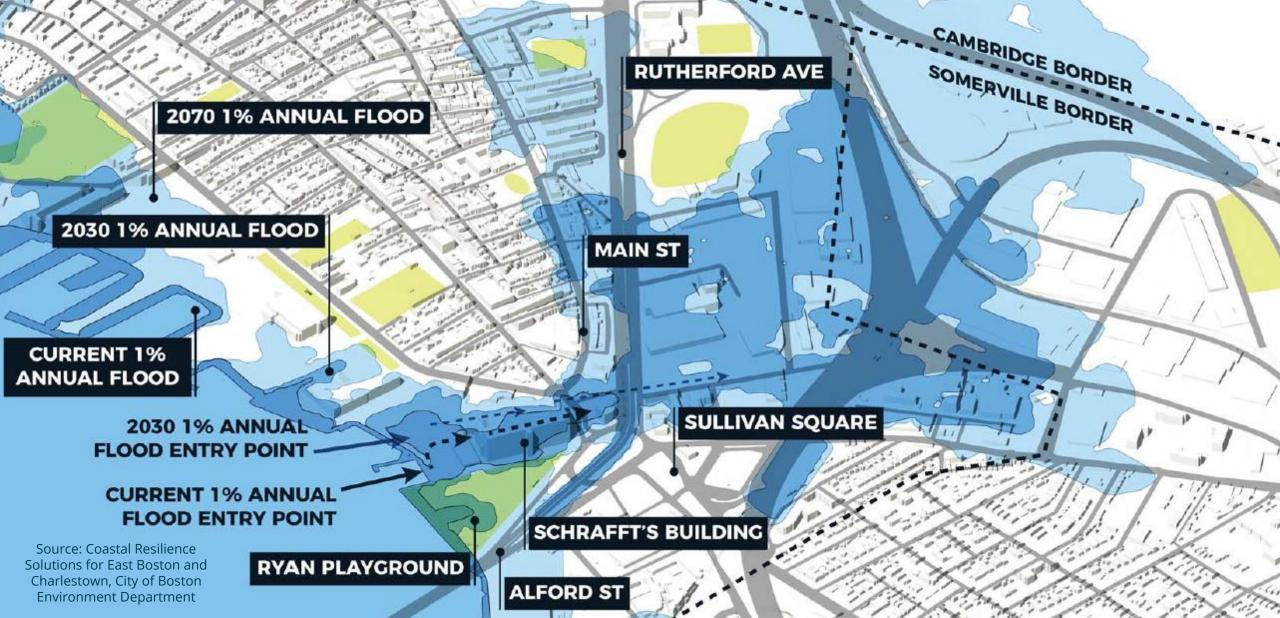
Climate Ready Boston

- Climate Ready Boston is the framework for what we can do to prepare for climate change and how we can be resilient
- Updated Climate Change Review Policy –
 2017 was approved by the Board on
 October 12th
- Coastal Resilience Solutions for East Boston and Charlestown – Final Report issued in October





Coastal Resilience Solutions for Charlestown



Coastal Resilience Solutions for Charlestown

No. 6

Source: Coastal Resilience Solutions for East Boston and Charlestown, City of Boston Environment Department

3 Waterfront Activation & Public Realm





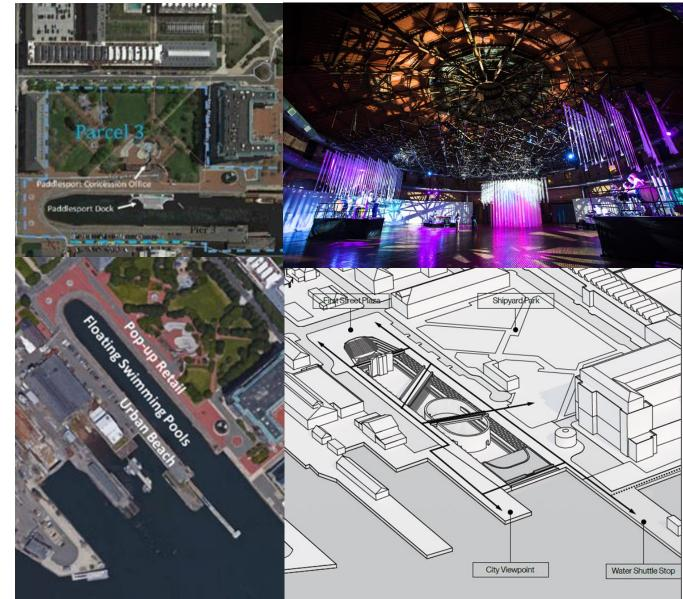
boston planning & development agency

Waterfront Activation

- RFI received 18 responses focused on Dry Dock 2, Piers 3 and 5, Harborwalk
- Preparing to advertise and issue RFP for activation of Pier 3, Dry Dock 2, Shipyard Park programming


Clockwise from top left: Navy Yard Community

Association; Masary Studio; U|A; Boston Harbor Now



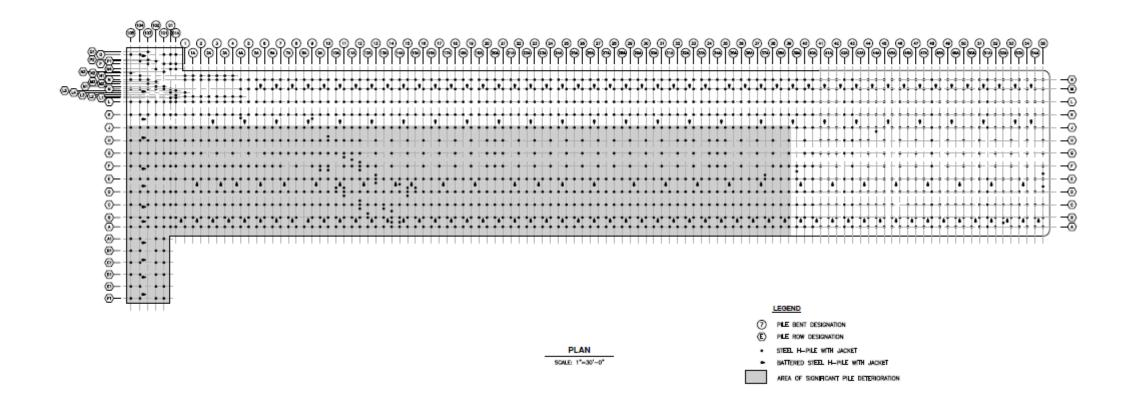
boston planning & development agency












Source: Childs Engineering



13

Public Realm Collaboration with NPS

 As National Park Service develops Visitor Experience Plan with Sasaki, BPDA will partner to update and implement plans for public realm improvements, including wayfinding and Second Avenue Design



























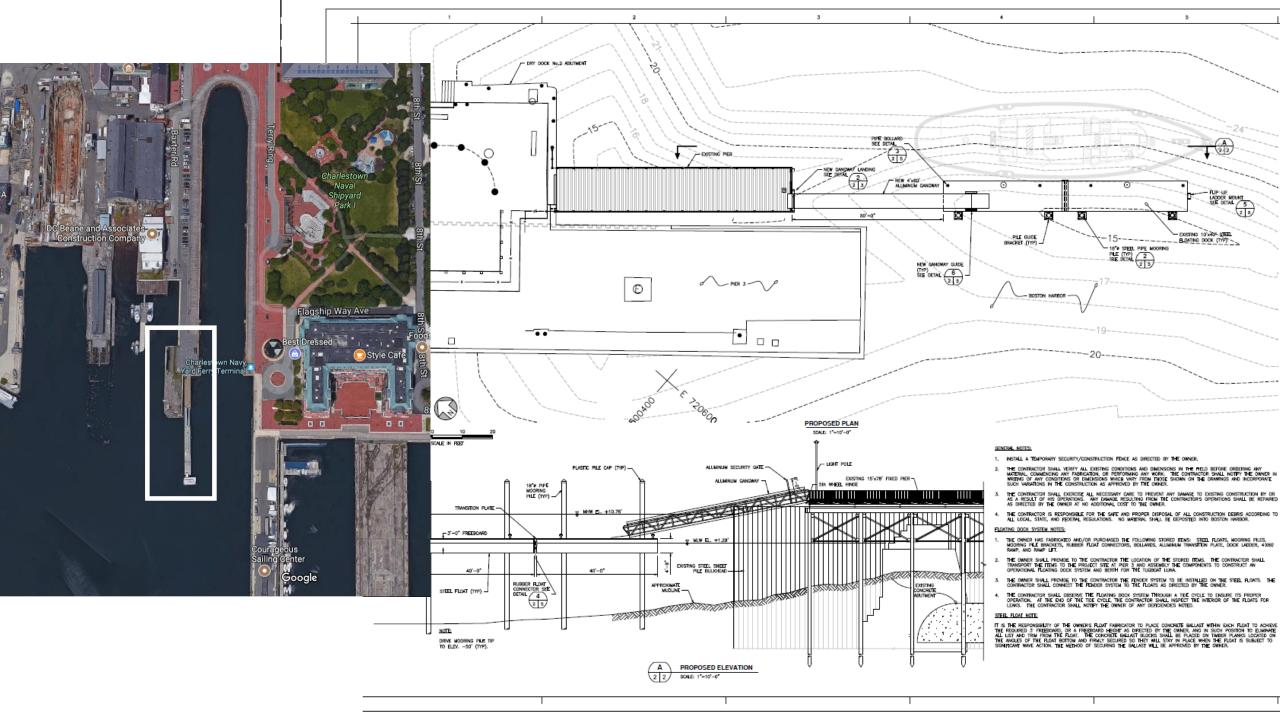












4 Project Updates





boston planning & development agency

Project Updates

- Chainforge
- Ropewalk
- Building 108







THANK YOU

