

North Station

June 18th, 2019



Why Are We Here?



2016 Urban Renewal Extension Process

- In 2016, the Commonwealth's Department of Housing and Community Development (DHCD) <u>approved a six-year extension of the Boston</u> <u>Planning and Developments Urban Renewal powers</u>, which are seen as an important tool for planning and economic development.
- As we enter the mid way point of that extension the agency is coming out to all 16 Urban Renewal Areas to update the community on their actions and gain feedback into the future of each plan area.

Urban Renewal Community Engagement - Phase 1

Brunswick -King

Park Plaza

Kittredge

North Station CBD School Franklin

CBD Boylston Essex

Community Engagement Next Steps - Analyze

Phase 2

- Campus High School September
- CBD South Station September
- South Cove October
- Fenway October
- Downtown Waterfront November

Phase 3

- Charlestown November
- Government Center December
- South End January
- Washington Park January
- West End February

Who Am I?



Christopher Breen

Special Project Manager

Department Director's Office

Under direction of the Senior Policy Advisor, Christopher manages projects and coordinate with interdepartmental staff on research and accountability measure related to Urban Renewal, including the oversight of Land Disposition Agreements (LDA's), the disposition of BRA-owned land, and other matters involving BRA assets. Christopher also works on special projects, as assigned.



Contact

☐ chris.breen@boston.gov

617.918.4202

Hi!

Urban Renewal Area Agenda

- 1. Urban Renewal Background
- 2. Urban Renewal Action Plan
- 3. Land Disposition Agreement Inventory Update
- 4. Analysis and Inventory of BPDA Owned Land
- **5. Community Feedback**






Urban Renewal Background

Urban Renewal Origins

Urban Renewal dates back to the American Housing Act of 1949, when the Federal Government began to invest great sums of money to redevelop cities that were rapidly declining after World War II. Early Urban Renewal efforts attempted to tackle widespread blight by assembling land to develop massive infrastructure and public facilities usually at the expense of displacing poor and marginalized residents.





Urban Renewal Plan Areas



Urban Renewal Background

The 16 Existing Urban Renewal Plans (After 2016 Extension)

- Central Business District School-Franklin
- Central Business District Boylston-Essex
- Central Business District South Station
- North Station
- Government Center
- Brunswick King
- Park Plaza
- South End

- South Cove
- Kittredge Square
- Washington Park
- Campus High School
- Fenway
- Downtown Waterfront
- Charlestown
- West End



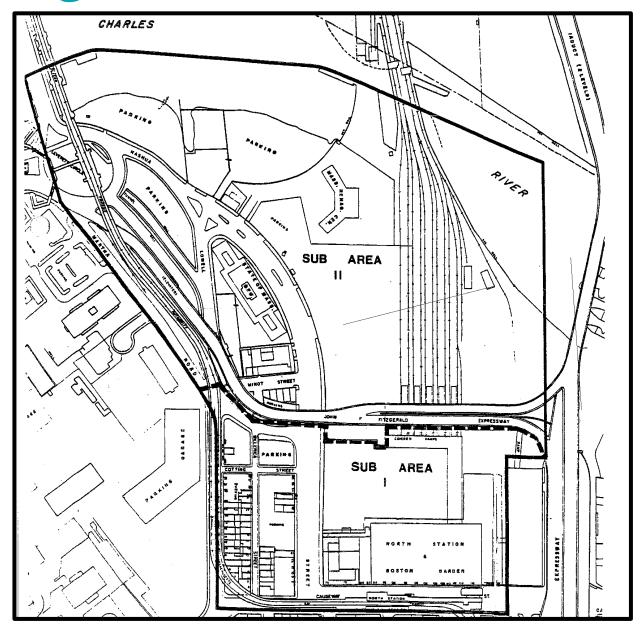
Expired Urban Renewal Plan Areas

- New York Streets
- Whitney Streets
- St. Botolph
- CBD Bedford West
- Sumner Street
- North Harvard
- Tremont Mason



Urban Renewal Background

North Station Urban Renewal Area





North Station Urban Renewal Area: July 1980 – July 2020

- Remove the Elevated Structure of the MBTA Green Line to eliminate blight.
- Provide a safe, comfortable and attractive public transportation system at North Station.
- Provide for rehabilitation of Boston Garden.
- Maximize river edge walkways.
- Provide adequate utilities, landscaping, streets and lighting services.
- Provide a lively mixture of active uses which reinforce each other and stimulate day and evening activity.



North Station










Madison Hotel - Site of the Federal Building







North Station











Urban Renewal Tools and Terms



Urban Renewal Tools

- Site Assembly
- Title Clearance
- Vertical Discontinuance
- Land Use Control
- Urban Renewal Overlay Districts



What is in a Land Disposition Agreement?

- Open Space Requirements
- Specific Land Use Requirements (Institutional, School, Residential/Office)



2) BPDA: Urban Renewal Action Plan





CITY OF BOSTON



IN THE YEAR TWO THOUSAND SIXTEEN

AN ORDER REGARDING THE ... PROMOTION OF COMMUNITY DEVELOPMENT IN THE CITY OF BOSTON

WHEREAS. The City of Boston has worked tindesely to promote the sound growth and development of the neighboth-ode and provide places for Boston's residents to live, work, and recorate; and recorate; and

WHERE48. The results of this activity have been the creation of new homes and businesses, as well as new parks, schools, and other public facilities, leading to Busion's exputation as one of the world's most vibrant and livable cities; and

WHEREAS. While much progress has been made, there are many vacant and understillized perceis; and

WHEREAS.
The City's urban renewal program has effectuated great change in the City's central business district and neighborhouse, creating new opportunities for many of Boston's residents, and the urban renewal program is the appropriate method for redeveloping vacant and undertailized parcels, and

WHEREAS. The City of Boston maintains sixteen (16) active urben renowal plans originally approved by the Boston Redevelopment Authority ("BRA"), the Boston City Council, and the Mayor of Boston between 1967 and 1980; and

WHEREAS. Federal funding for urban renewal was eliminated in the early 1970s, beaving Bible public funding to complete the goals and objectives of the plans; and

WHEREAS. New England suffered a number of economic downstons in the interesting time, including the 1970s, 1980s, 1990s, and 2000s; and

WHEREAS. Despite the best efforts of the City of Boston and the BRA, several of the plans' practical actions, design objectives, and other purposes remain incomplete; and

WHEREAS, By their provisions, the plans and the powers conferred and programs set forth will terminate in 2016 unless so extended; and

WHEREAR. The BRA sucks a 6 year extension for fourtons (14) of the active urban renewal plans that are set to expire on April 30, 2016; and

WHEREAS, Each plan includes within its provisions the shifty to modify said termination date and extend said plan; and

NOW THEREFORE BEIT

ORDERSD. In recognition of the City Council's authority in connection with the aforementioned urban renewal plan extensions, the BSA Director has agreed to seek BRA Board approval at the BRA's Board Meeting on April 14, 2016, to implement a series of procedural changes with respect to orban renewal plans in Beston, including: (1) committing to the Action Plan that is outlined below; (2) notifying the City Council via a filling of the minor modification notice by the BRA to the City Clerk in addition to the notifications that currently are in place; (3) providing the City Council with a digital copy of the minor modification notice via small transmission; (4) a commitment to testify at any hearing the City Council thouses to hold regarding a proposed minor modification to an urban renowal plan within the thirty day (30) notice period, with the protocol outlined below; (5) providing the City Council with a birty (30) day notice of any proposed eminent domain taking of city-owned land in excess of 5,000 square feet, (6) providing the City Council with a fairty (30) day notice of any proposed eminent domain taking of properties occupied by private residents or private businesses; (7) meeting with the City Council twice per coloradar year to provide updates on orban renewal socivity, and (8) submitting so annual report of orban renewal activity to all members of the City Council; and

Action Plan Items:

- Extend the life of the notice and information page on the BRA website or related website beyond my approved of other reserval extension as an information conduit for urban renewal activities by the BRA, including notice of all minor and major modifications.
- Compile an inventory of all land disposition agreements ("LDAs") within
 urbon renewal areas and make the same publicly available. The BRA's priority
 for the LDA inventory is the South End and Charlicatown. The new digital
 database of LDAs will be organized in such a way to complement the BRA's
 engoing efforts to modernize its organizement of property lenses and
 land assets.
- 3. The BRA will evoluate and organize BRA-owned land.
- The BRA will review the boundaries of plan area to determine where modifications may be warranted, prioritizing the South End and Charlestown.

- The BRA commits to exploring the creation of new urban renewal plan areas, including Matterea.
- The BRA will review the existing procedures surrounding disposition of BRAowned land and review protocols for land disposition accordingly, in such a manner that reflects continuity planning goals and priorities.
- As part of the annual update, the BRA will continue to provide updates on progress of the completion of the urban renewal plans.

Outline of miner modification hearing protocol:

- 1. The BRA will file any minor modification notice with the City Clerk to be read into the agends of the next City Council meeting. In accordance with the Rules of the City Council, the President can refer the matter to the appropriate committee which may hold a baseing on the notice and issue a non-binding report (the "Committee Report") to be included in the packet submitted to the BRA Board on the minor modification. Said report, if any, must be received within thirty (30) days of the time the notice is filed with the City Clerk.
- Upon adoption of the Committee Report, the President of the City Council may file the Committee Report with the Executive Secretary of the BRA for transmitted to BRA Board members prior to any vote on the minor modification notice.

ORDERED, That the City Council does hereby approve the extension of the term of the urban renewal plans listed below, to April 30, 2022, subject to the BRA action as outlined above:

- 1. Brunswick-King Urban Renewal Plan
- Campus High School Urban Renewal Plan
- Central Business District Boylston-Essex Plan.
- 4. Central Business District School-Franklin Plan
- 5. Central Business District South Station Plan
- Charlestown Urban Renewal Plan
- 7. Downtown Waterfront Fanouil Hall Urban Renewal Plan
- 8. Fenway Urban Renewal Plan
- 9. Government Center Urban Renewal Plan
- 10. Kittredge Square Urban Renewal Plan
- 11. Park Plaza Urban Renewal Plan
- 12. South Cove Urban Renewal Plan.
- 13. South Find Urban Renewal Plan
- 14. Washington Park Urban Renewal Plan

In City Council March 25, 2016. Person's year 10, mays 5 (Jackson, Pressing, Zakire). Appropriate the March 26, 2016.

. L- Manual

Mastreet Teams



BPDA Urban Renewal Website



BPDA Urban Renewal Website



About The BPDA Contact Us | Get Involved | Search...

Q

Neighborhoods Planning Zoning Development Housing Work with Us Research & Maps

Planning

What is Planning?

Planning Initiatives

Community Planning

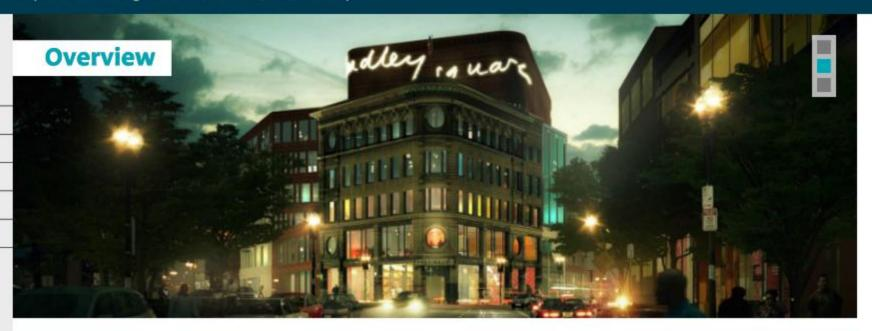
Institutional Planning

Waterfront Planning

Urban Design

Urban Renewal

- Overview
- Map
- Featured Projects



The Boston City Council's Committee on Planning and Development will hold a public hearing on Friday, September 30, 2016 at 10:00 AM in the Iannella Chamber, fifth floor, Boston City Hall. This hearing is a biannual urban renewal progress update by the BRA d/b/a the Boston Planning & Development Agency (BPDA).

EVENTS

09 Mar

Washington Park Potential **Housing Sites Public Meeting**

Urban Renewal Document Center



About The BPDA | Contact Us | Get Involved | News | Calendar



Neighborhoods Planning Zoning Work with Us Development Housing Research 3D Data & Maps

Planning Initiatives

Climate Change & Environmental Planning

Downtown & Neighborhood Planning

Regulatory Planning & Zoning

Transportation & Infrastructure Planning

Institutional Planning

Urban Design

Urban Renewal

- Urban Renewal Areas
- Map
- Featured Projects

Urban Renewal Areas				
Urban Renewal Area	Urban Renewal Plan Modification Lists	Notification Letters	Urban Renewal Area Map*	
Brunswick King	09/22/2016	10/14/2014	PDF	
Campus High School	11/02/2018	05/14/2018	PDF	
CBD-Bedford West	11/24/2015	10/16/2006	N/A	
CBD-Boylston Essex	09/22/2016	N/A	PDF	
CBD-School Franklin	09/22/2016	N/A	PDF	
CBD-South Station	09/22/2016	08/08/2006	PDF	
Charlestown	11/02/2018	05/15/2017	PDF	
Downtown Waterfront- Faneuil Hall	09/22/2016	03/03/2006	PDF	
Fenway	11/02/2018	07/13/2018	PDF	
Government Center	08/03/2018	06/11/2018	PDF	
Kittredge Square	09/22/2016	05/26/2006	PDF	
North Harvard	09/22/2016	08/13/2013	N/A	
North Station	09/22/2016	07/11/2007	PDF	
Park Plaza	09/22/2016	10/17/2011	PDF	
South Cove	11/02/2018	08/11/2017	PDF	
South End	09/22/2016	05/14/2018	PDF	



Land Disposition Procedures and Actions



Community Meetings and RFP Process



About The BPDA | Contact Us | Get Involved | News | Calendar

Q

Neighborhoods Planning Zoning Development Housing Work with Us Research & Maps

Work with Us

Access to Capital

Raymond L. Flynn Marine Park

BPDA Owned Land

RFPs, RFQs, Bids

Spaces for Lease

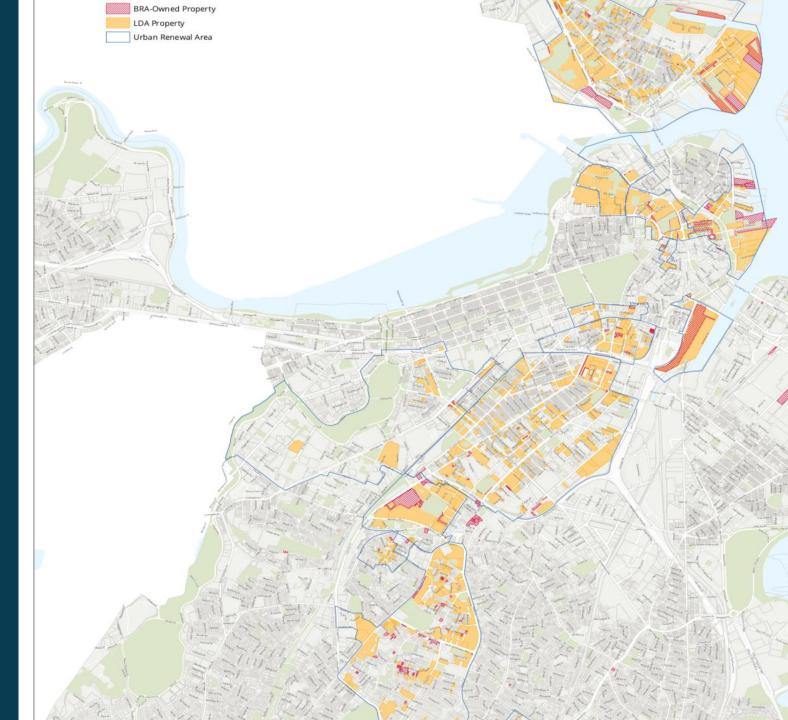
SALE OF 41 REGENT STREET, ROXBURY - PARCEL L-43-B WITHIN THE WASHINGTON PARK URBAN RENEWAL AREA

The Boston Redevelopment Authority d/b/a the Boston Planning & Development Agency ("BRA") is pleased to issue this Request for Proposals ("RFP") for the redevelopment of Parcel L-43B, located at 41 Regent Street, ("Parcel") in the Washington Park Urban Renewal Area, Project No. Mass. R-24. The Parcel is available from the BRA for sale and development to create residential use. Preference will be given to the proposals that include homeownership units in the proposed project.



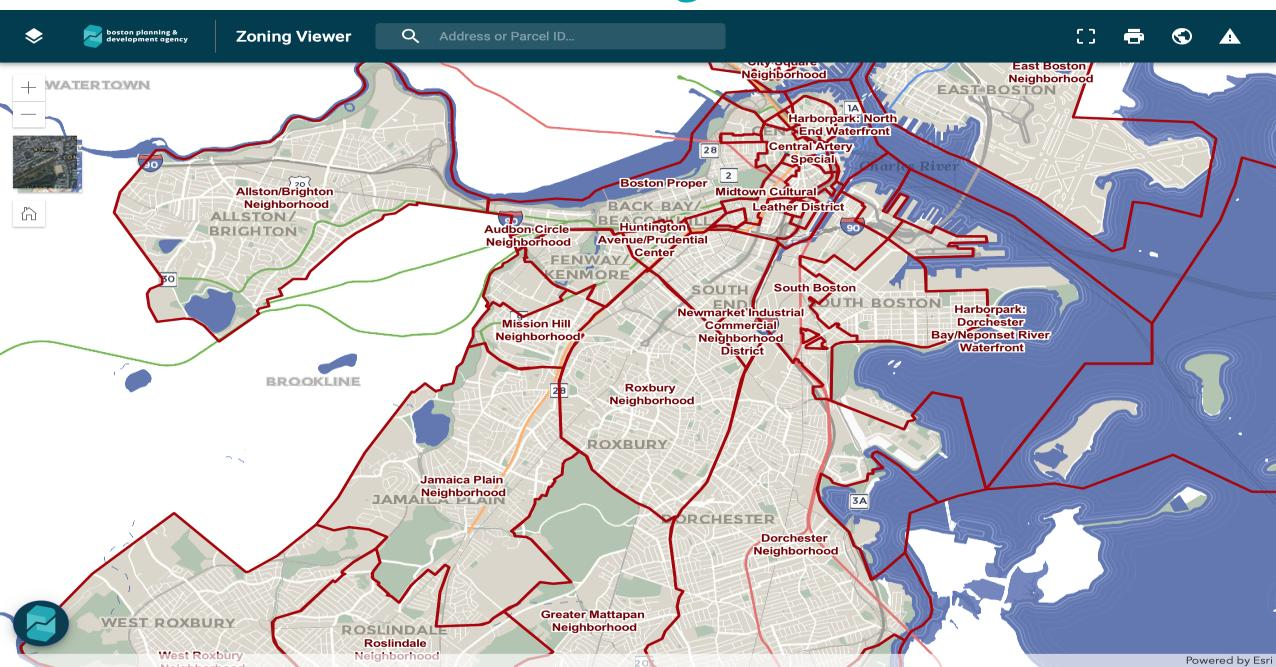
Туре	RFP	
Status	Open	
Date Available	02/09/2017 12:00	
Due Date	04/07/2017 12:00	9
Pre Bid Due Date	02/28/2017 10:00	9
Contact	Francis.Collins@boston.gov	

Completion of LDA and BPDA Owned Property Inventory





Urban Renewal on the Zoning Viewer



3) LDA Inventory



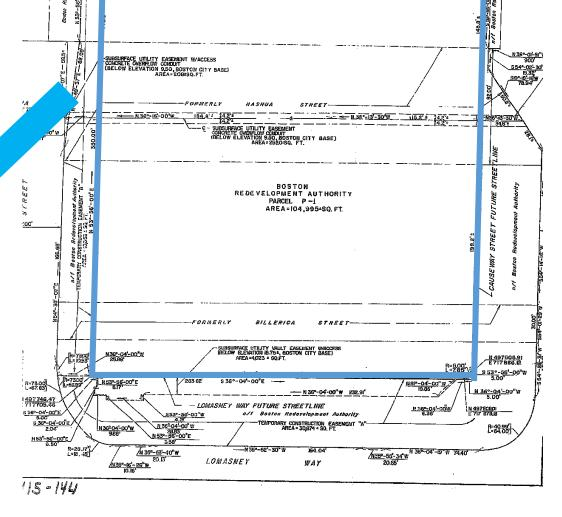
North Station Urban Renewal Area

Expires 2020



Parcel P-1 Thomas P. O'Neill Jr. Federal Building






8 36°-04'-00"E 221.03' 5.97'



Parcel P-1 Thomas P. O'Neill Jr. Federal Building






4) BPDA Owned Property




North Station: BPDA Owned Inventory



Easement Parcel and Air Vent





5) North Station: Feedback

