
SEAPORT SQUARE

BCDC Design Committee #4

September 19, 2017





SEAPORT ACTIVATION

- Seaport Common Farmer's Market
- Seaport Sweat fitness series
- Seaport Common bike tune-up & repair
- Sea Green Yappy Hour
- Equinox master classes
- BSO concert
- Seaport Sounds Friday evening performances
- BPL Bibliocycle







SEAPORT ACTIVATION









SEAPORT TENANTS COMING SOON








SEAPORT BOULEVARD MEDIAN IMPROVEMENTS

















Notice of Project Change

SEAPORT SQUARE

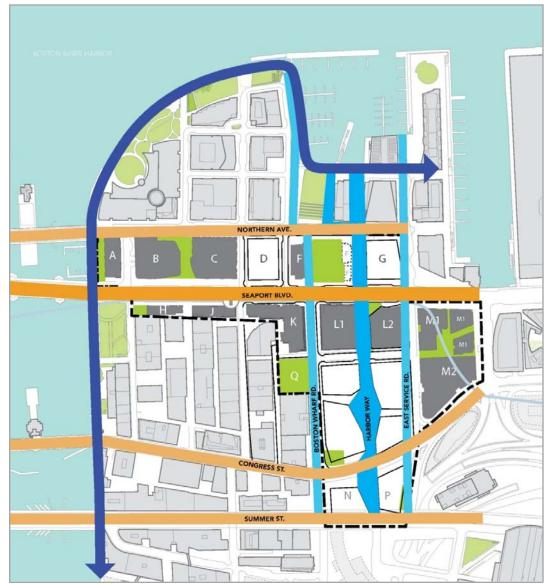


Submitted to: Boston Planning and Development Agency One City Hall Square Boston, MA 02201

Submitted for Seaport Square Development Company LLC an artifice of W/S Development Associates LLC 33 Boylston Street Chestral Hill, MA, 0246.7 Preguent by: Egisten Associates, Inc. 3 Mill & Main Place, Suite 250 Majount, MA 01754

In Association with Gouldten & Stern Haley & Abtrich Howard Stein Hudson, Inc. James Conter Field Operations. NADAAA Nituch Engineering Sendir Associates

February 7, 2017



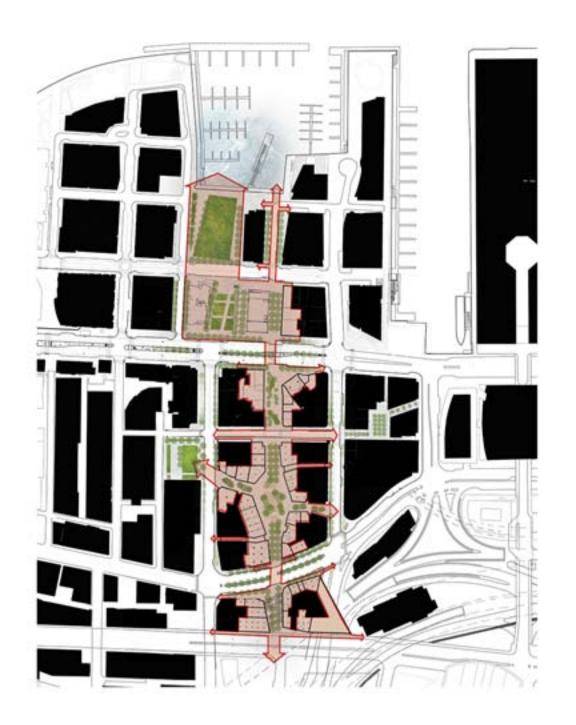


CHANGES SINCE NPC FILING

- Addition of the Seaport Performing Arts Center 600 Seats
- Addition of the Fort Point Community Theater 150 Seats
- Expansion & Greening of Harbor Square Park
- Greening and Diversification of Harbor Way
- Addition of Children's Play Areas
- Reduction in Footprint & Height of Block F Building
- Operating Subsidy for Improved Public Transportation Service
- Additional Bicycle Infrastructure
- Other Design Updates
- Additional Outdoor Performance Spaces

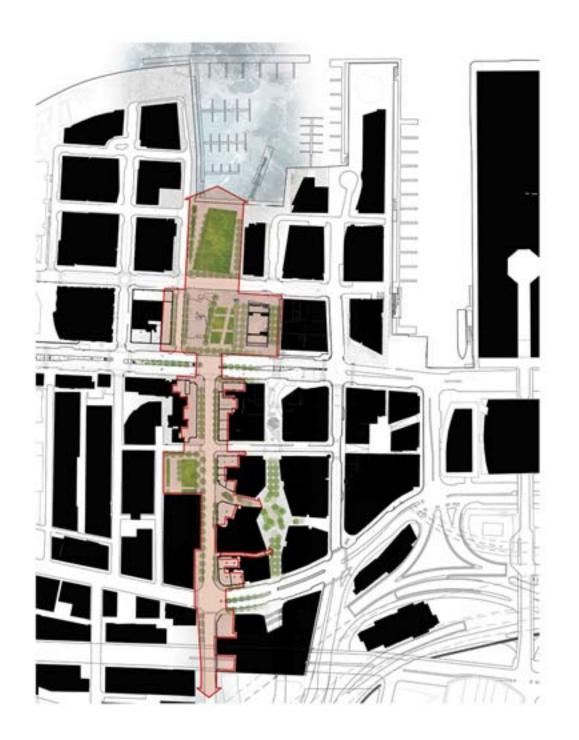







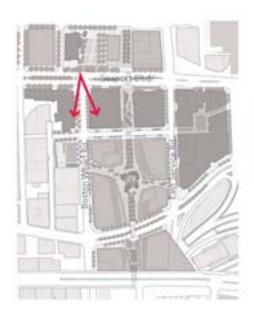


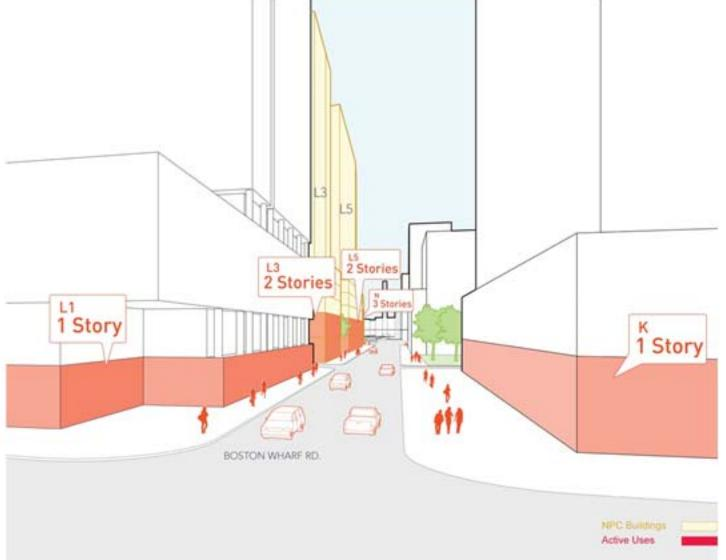


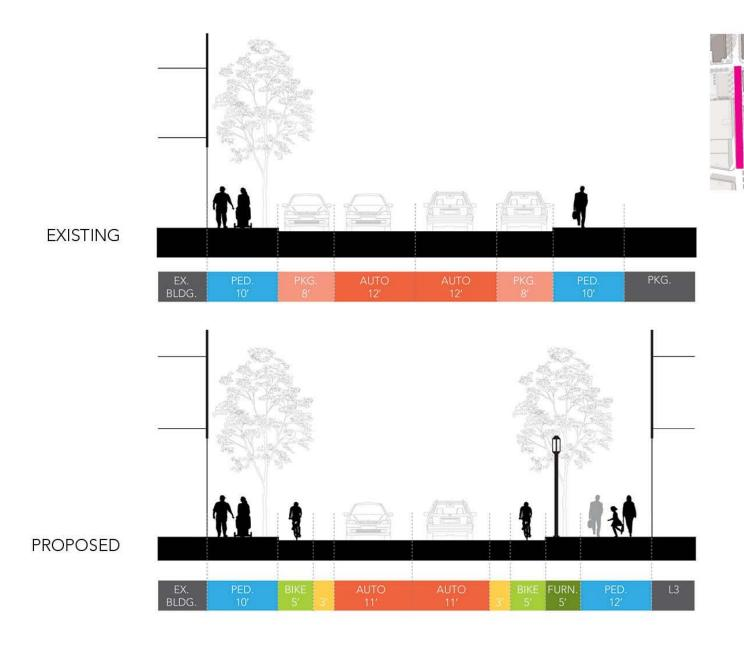




RETAIL USES ALONG BOSTON WHARF ROAD AND EAST SERVICE ROAD

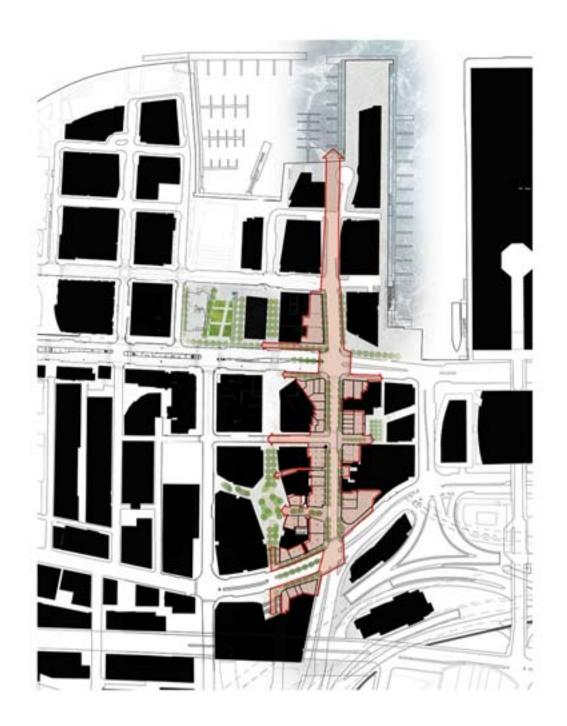






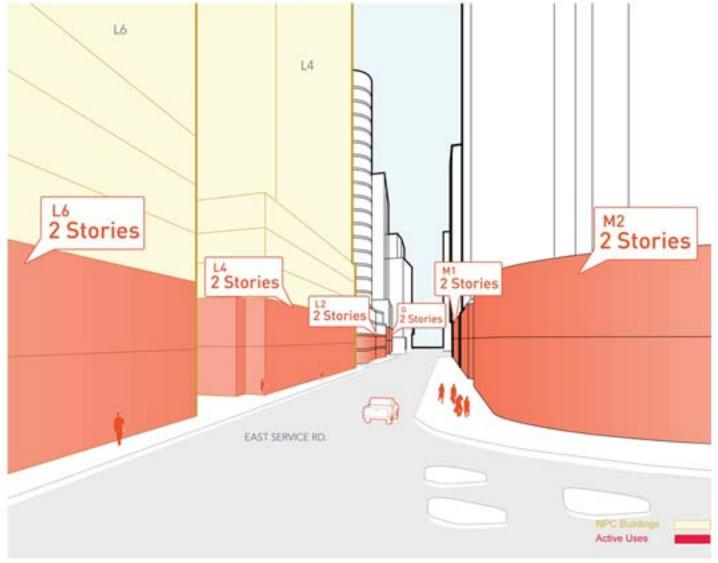
NOT TO SCALE

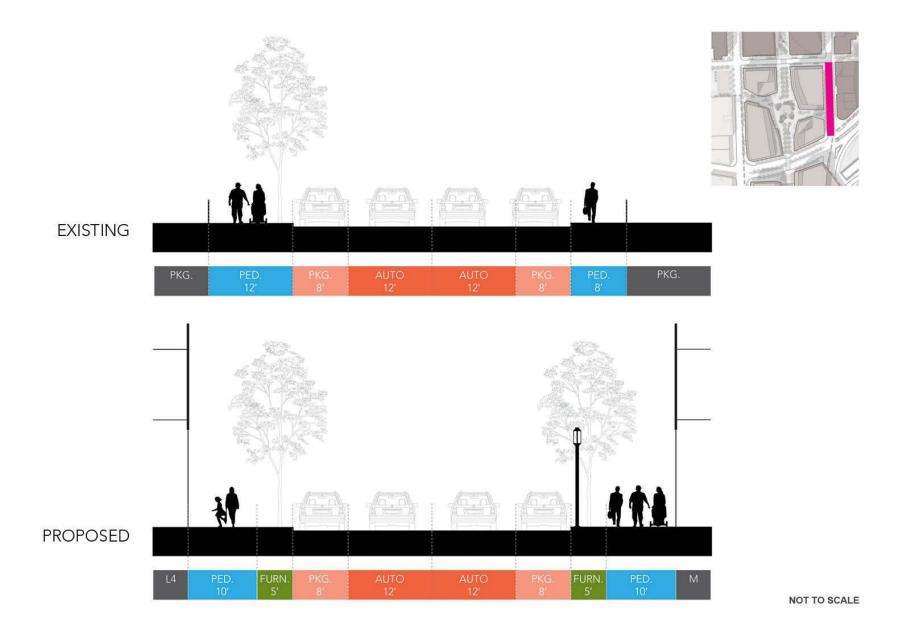




RETAIL USES ALONG BOSTON WHARF ROAD AND EAST SERVICE ROAD









HARBOR WAY CIRCULATION & CONNECTIVITY





SEAPORT BLVD.



TO ICA

TO DOWNTOWN/ROSE KENNEDY GREENWAY



TO WORLD TRADE CENTER

TO SEA GREEN





TO M BLOCK COURTYARD

TO FORT POINT





TO CONGRESS STREET

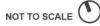
TO FORT POINT/ SOUTH STATION







TO BCEC



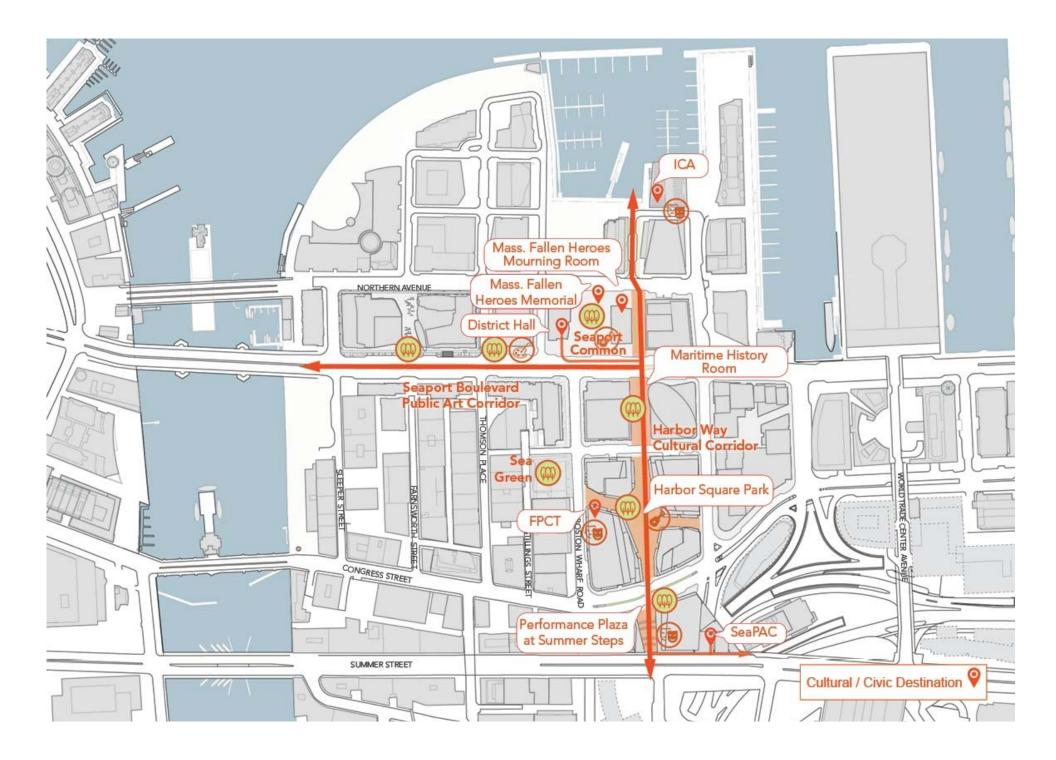
HARBOR WAYSEQUENCE OF EXPERIENCES





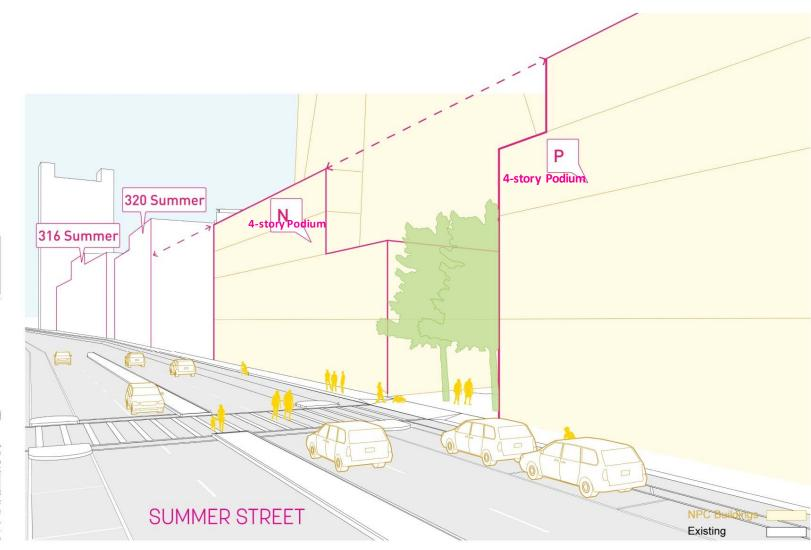
HARBOR WAY SITE PLAN





SUMMER STREET

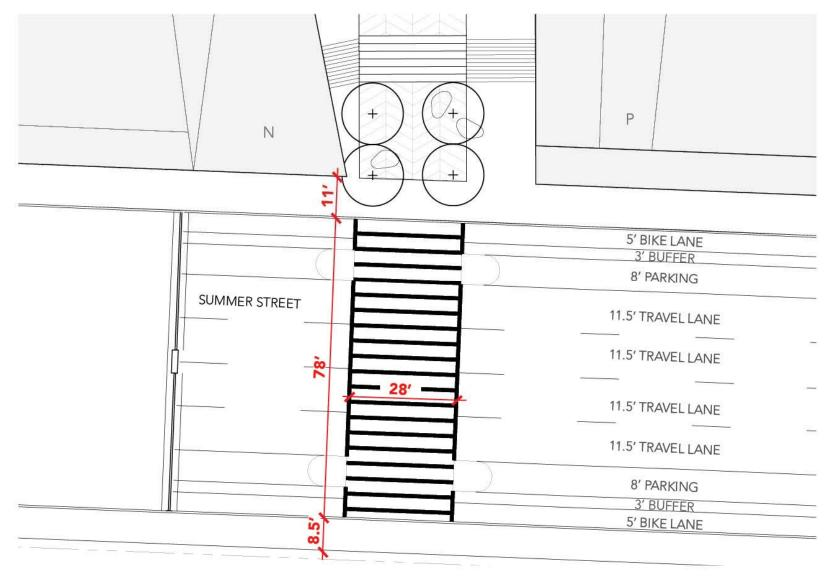
PODIA MASSING ALIGNED WITH FORT POINT STREET WALL






SUMMER STREET BRIDGE

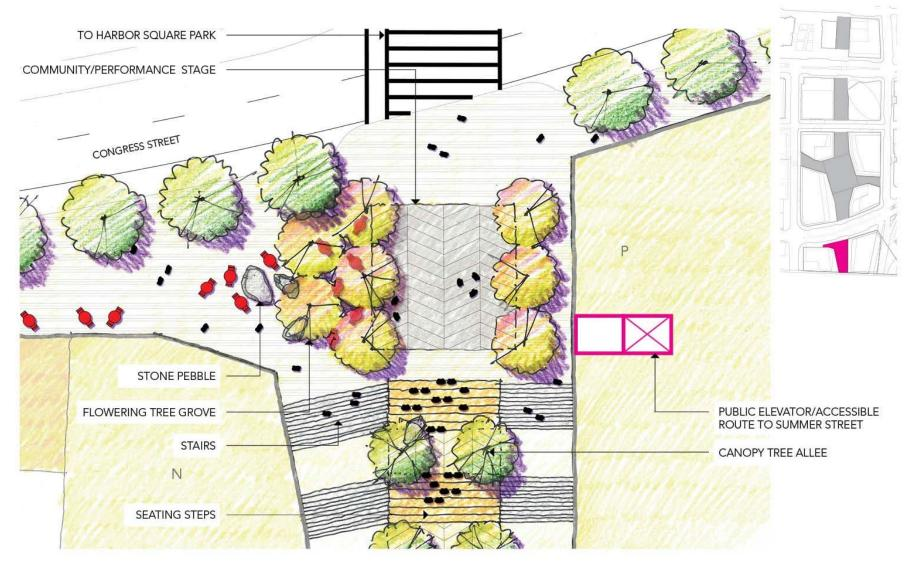
MID-BLOCK CROSSING



SUMMER STREET SECTION



SUMMER STEPSPERFORMANCE PLAZA PLAN





SUMMER STEPS PERFORMANCE PLAZA SECTION - N BLOCK BEYOND PED. **PEDESTRIAN**

SUMMER STEPS PERFORMANCE PLAZA VIEW SOUTH





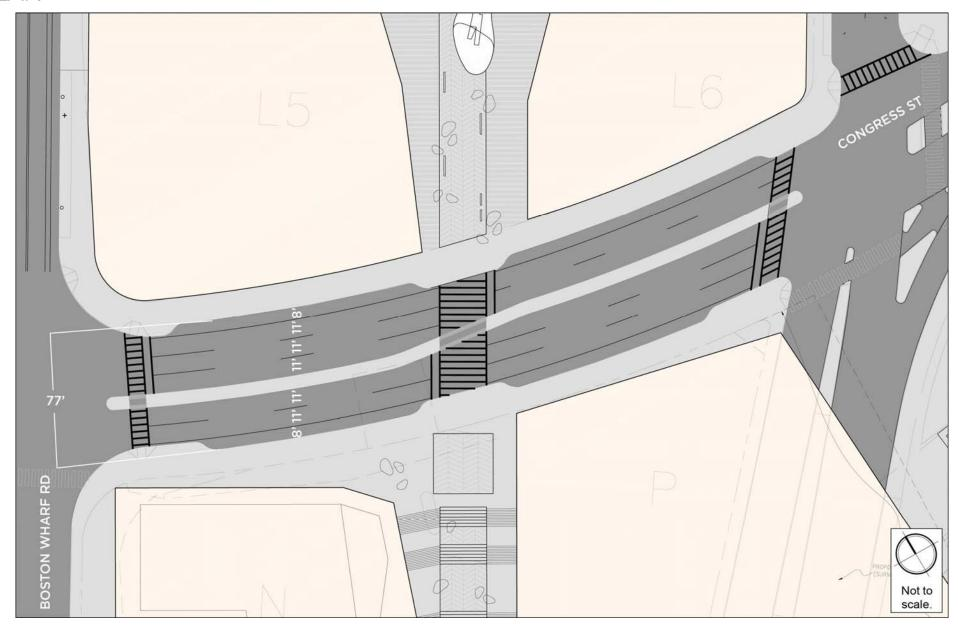






CONGRESS STREET

PLAN



HARBOR SQUARE PARK

COMPARISON TO PREVIOUS NPC PROPOSAL



Square+ Harbor Way + Harbor Lane 1.15 acres

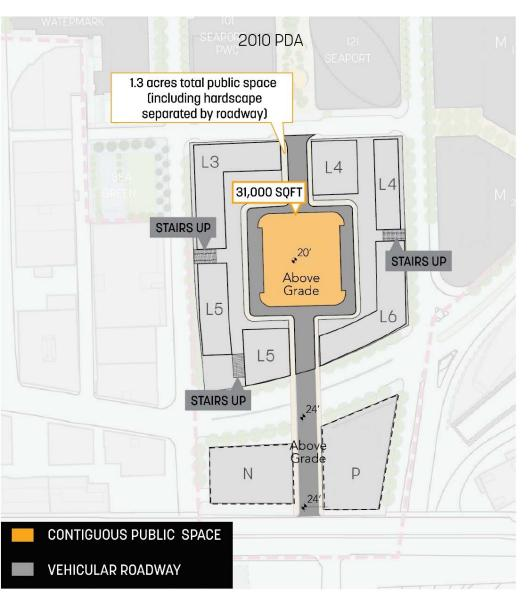


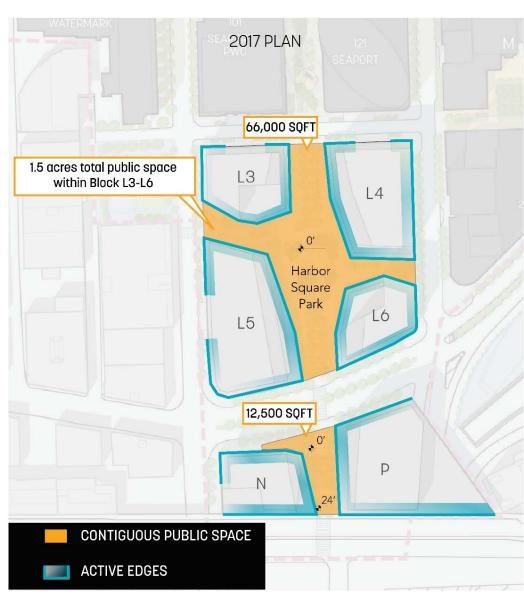
Square+ Harbor Way + Harbor Lane 1.50 acres

Previous NPC Harbor Square Outline



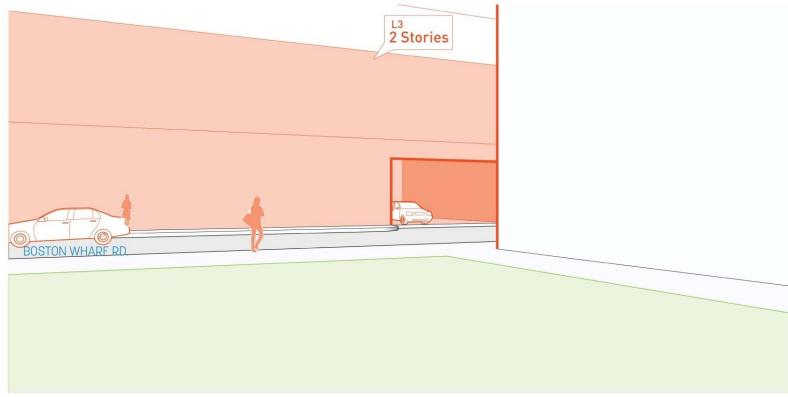
HARBOR SQUARE PARK COMPARISON TO SEAPORT HILL



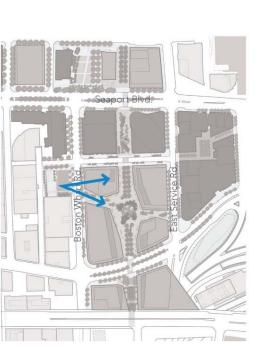


HARBOR LANE WEST STREET EXPERIENCE – 2010 MASTER PLAN



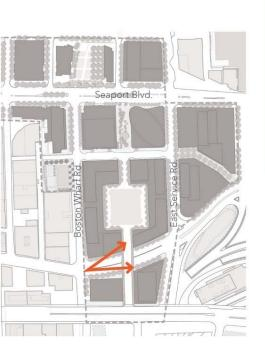


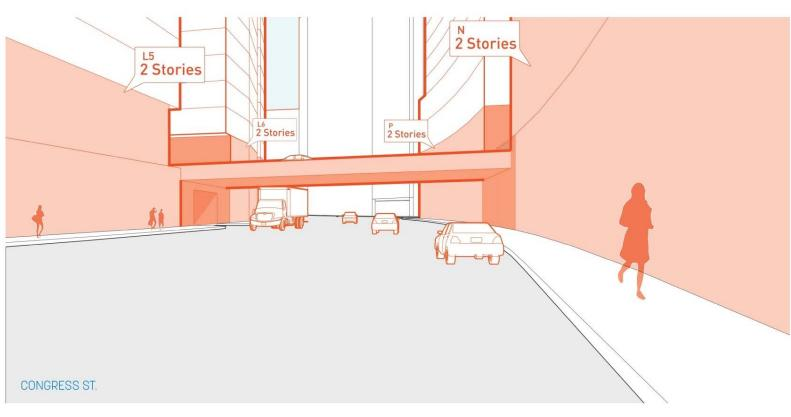
HARBOR LANE WEST STREET EXPERIENCE – 2017 NPC



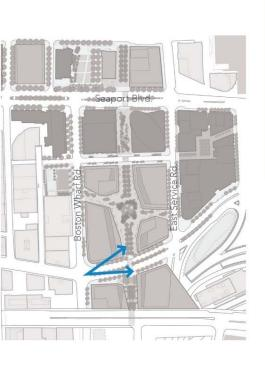


CONGRESS STREET STREET EXPERIENCE – 2010 MASTER PLAN



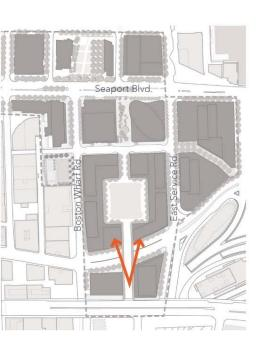


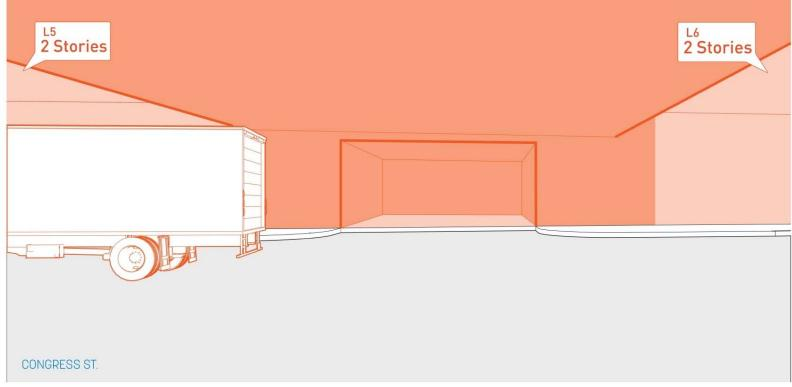
CONGRESS STREET STREET EXPERIENCE – 2017 NPC



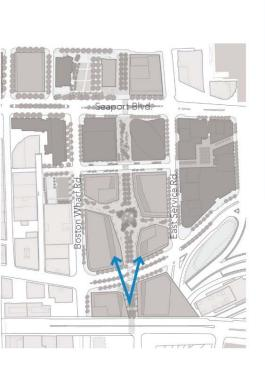


CONGRESS STREET STREET EXPERIENCE – 2010 MASTER PLAN



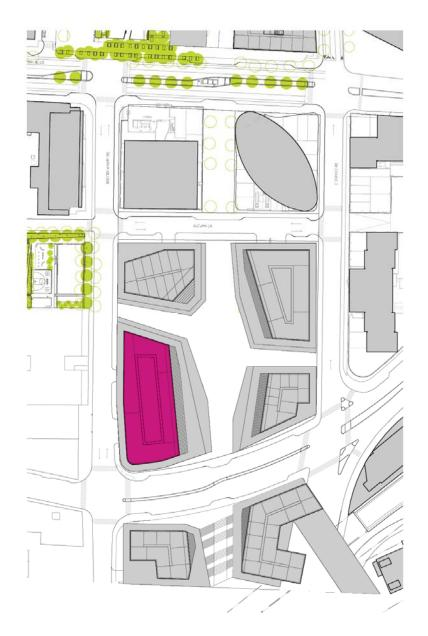


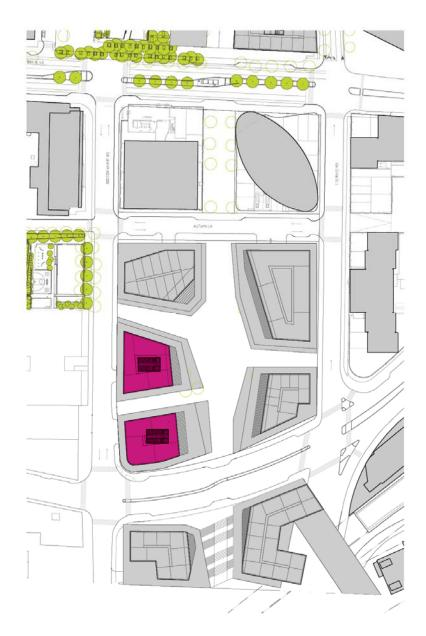
CONGRESS STREET STREET EXPERIENCE – 2017 NPC





BLOCK L5STUDY OF OPEN-AIR CONNECTION IMPACT ON FLOORPLATE FEASIBILITY





BLOCKS L4 & L5 INTRODUCTION OF MID-BLOCK PEDESTRIAN CONNECTION



HARBOR SQUARE PARK

PLAN & LOCATION OF MID-BLOCK CONNECTIONS







Trevor Pollack @twpollack · 7h

Secret to #placemaking? Plan for people, not cars. #notreallyasecret #OpenNewbury







172

0 8





Jonathan Berk @berkie1 · 2h Same street. Different days. Wich one would you rather spend your afternoon on? @NewburyStreet1 @marty_walsh



Complete Streets and 9 others


Q

17

♡ 15







Q

17

7

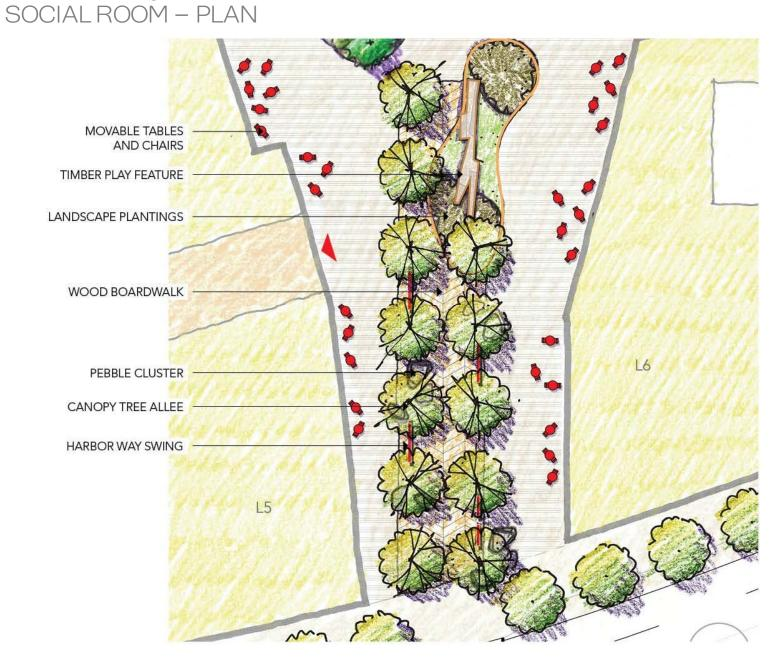
abla

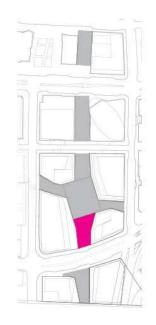
Q

 \mathcal{O}_{ξ}




HARBOR SQUARE PARK





HARBOR SQUARE PARK SOCIAL ROOM - TYPICAL SECTION



HARBOR SQUARE PARK SOCIAL ROOM – VIEW NORTH

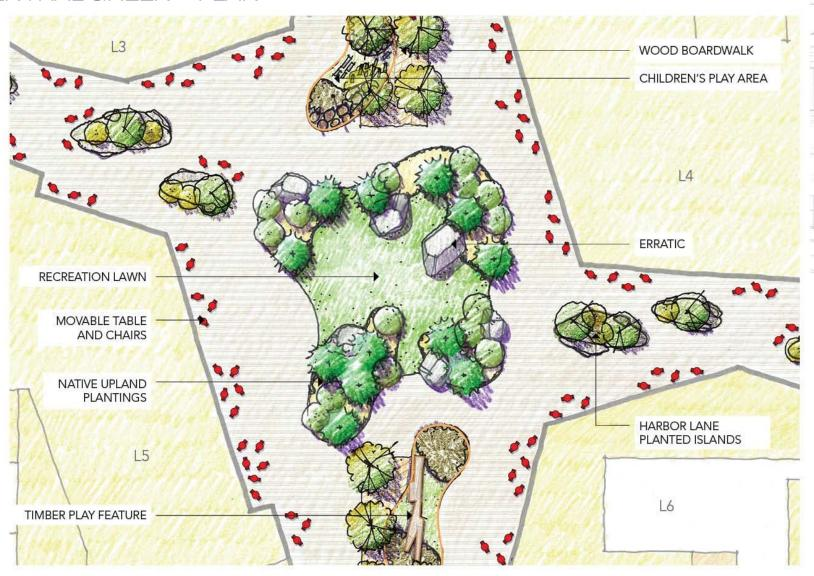



HARBOR SQUARE PARK CHILDREN'S NATURAL PLAYAREA – VIEW NORTH



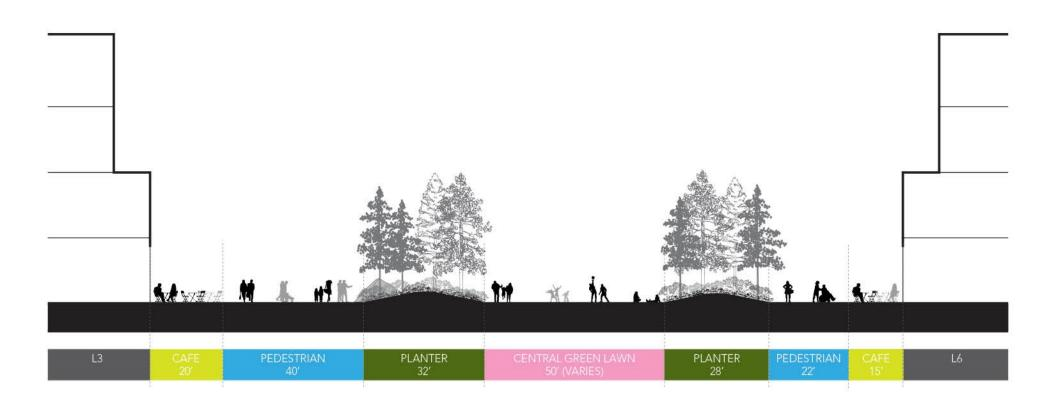


HARBOR SQUARE PARK CENTRAL GREEN – PLAN





HARBOR SQUARE PARK CENTRAL GREEN - TYPICAL SECTION



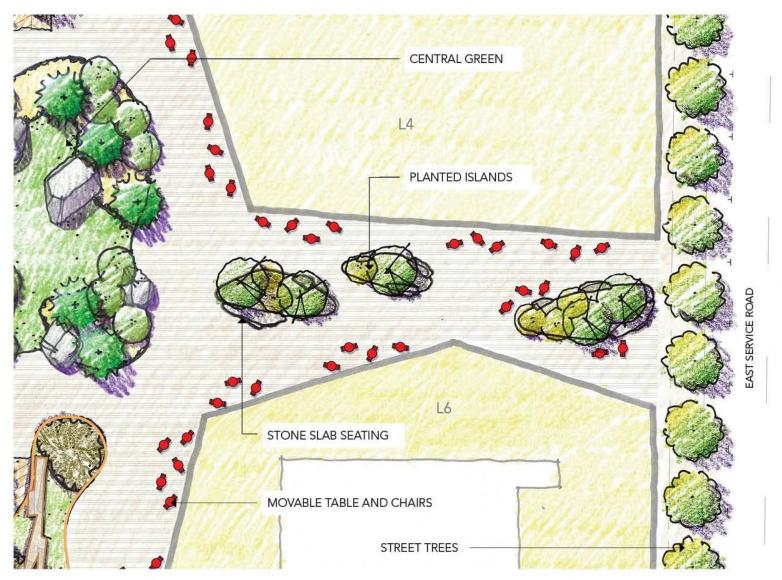
HARBOR SQUARE PARK
CENTRAL GREEN – VIEW TOWARDS SEA GREEN

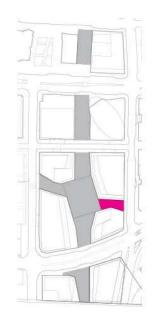


HARBOR SQUARE PARKCENTRAL GREEN – WINTER SKATING VIEW TOWARDS SUMMER STEPS



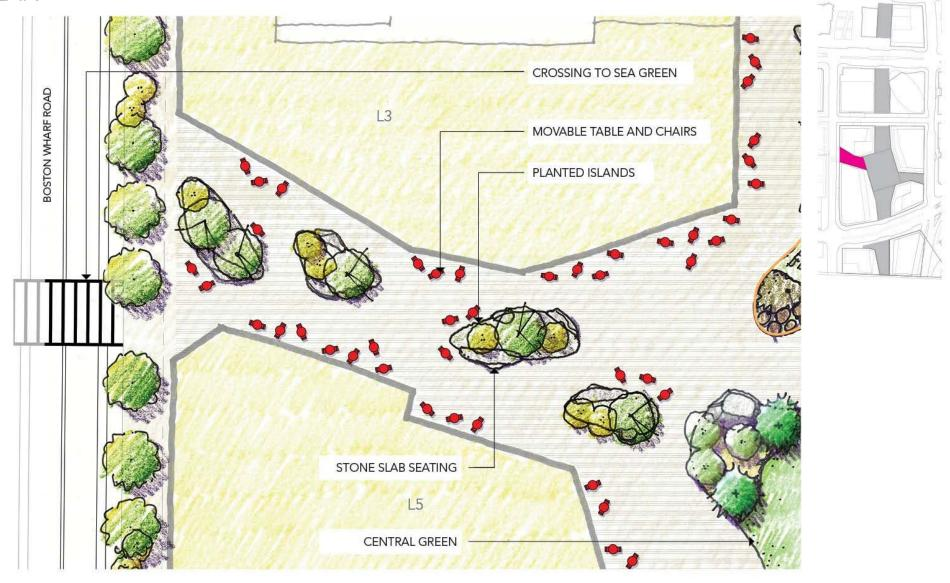
HARBOR LANE EAST PLAN





HARBOR LANE WEST

PLAN



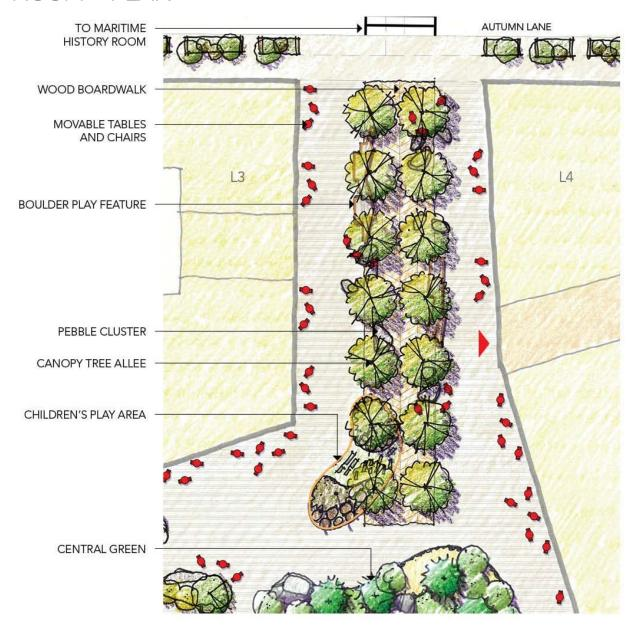


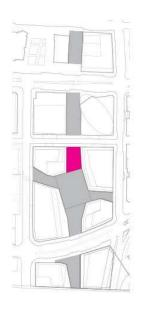
HARBOR LANE WEST VIEW TO CENTRAL GREEN



HARBOR SQUARE PARK

PLAY ROOM - PLAN



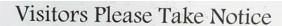




HARBOR SQUARE PARK PLAY ROOM – VIEW NORTH







- Park closes at dusk unless otherwise posted
- No alcoholic beverages
- No vehicular access
- No skateboarding, rollerskating or bicycling
- No dogs allowed

NO SMOKING ~ \$250.00 FINE

















AUTUMN LANE PLAN









Whole Foods - Columbus Circle




Roche Bros. - DTX



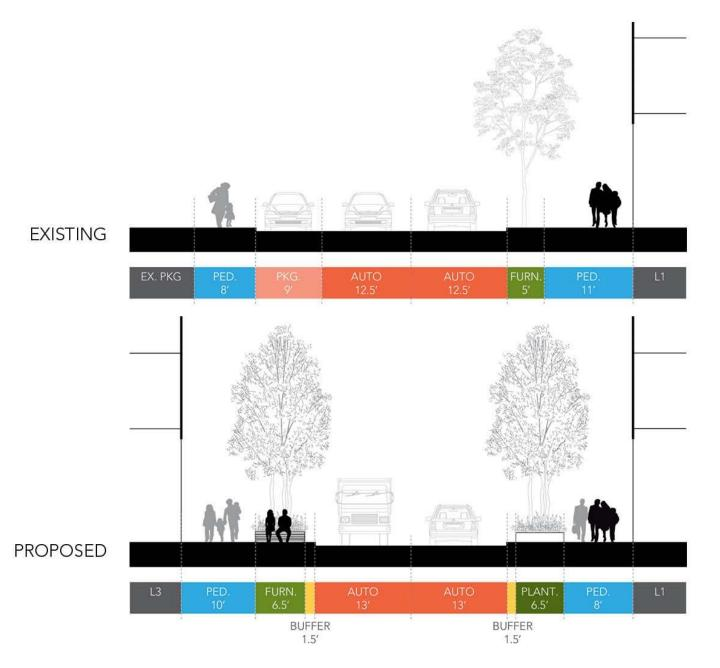
Star Market - Back Bay





AUTUMN LANE
VIEW NORTH TOWARDS 101 SEAPORT FROM HARBOR WAY





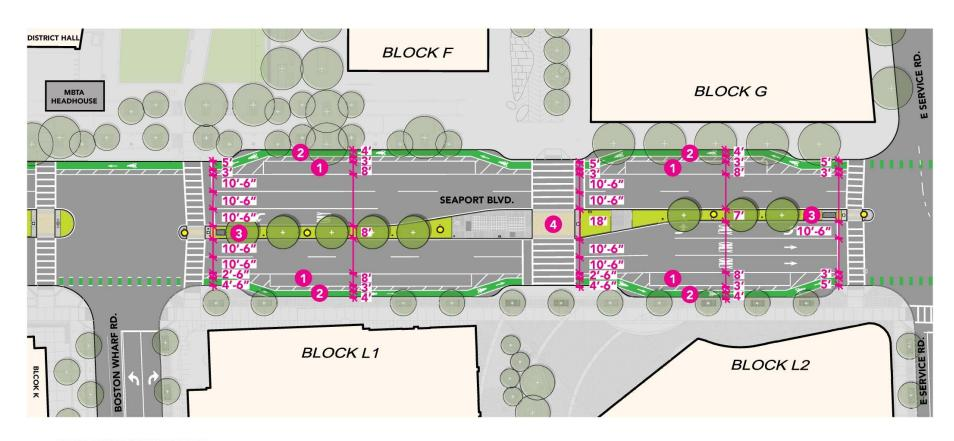


NOT TO SCALE

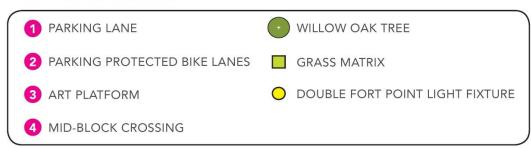


SEAPORT BOULEVARD

MEDIAN IMPROVEMENTS – BLOCKS F, G, L1, L2

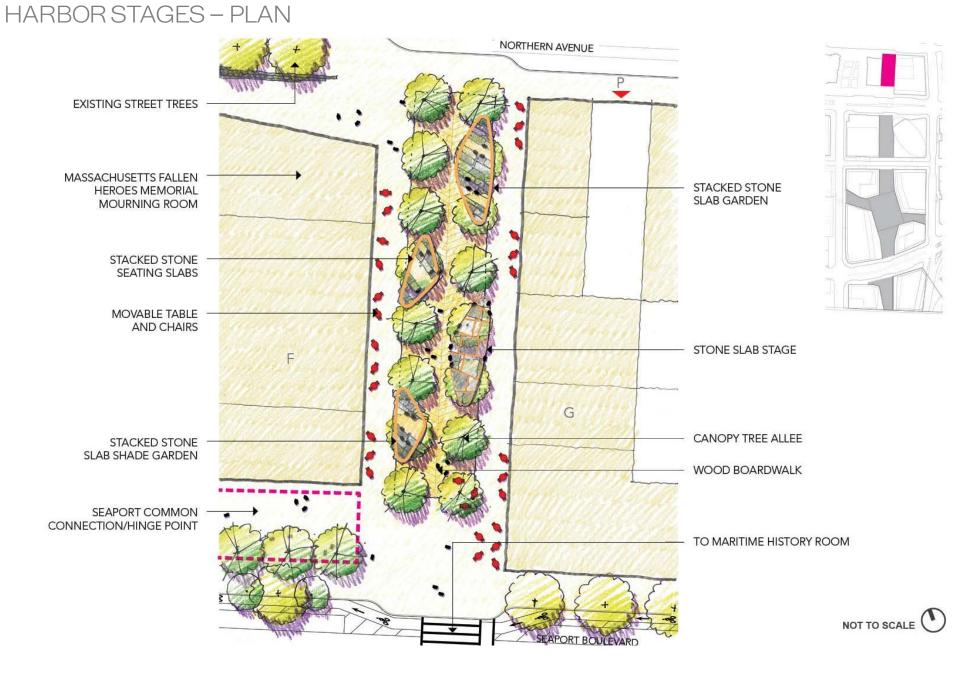


SITE IMPROVEMENTS






HARBOR WAY



HARBOR WAY

HARBOR STAGES - TYPICAL SECTION



HARBOR WAY HARBOR STAGES – VIEW NORTH



BLOCK F AND SEAPORT COMMON VIEW EAST



BLOCK F AND SEAPORT BOULEVARD

VIEW FROM HARBOR WAY



BLOCK F PUBLIC STAIR VIEW FROM NORTHERN AVENUE



BLOCK F PUBLIC STAIR AND ROOF DECK VIEW NORTH

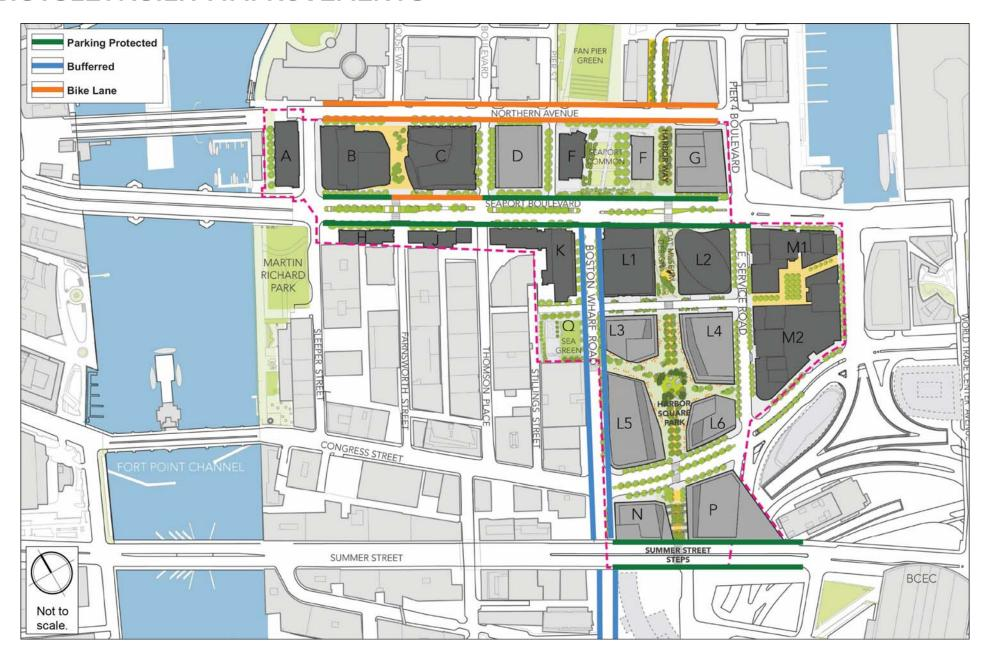




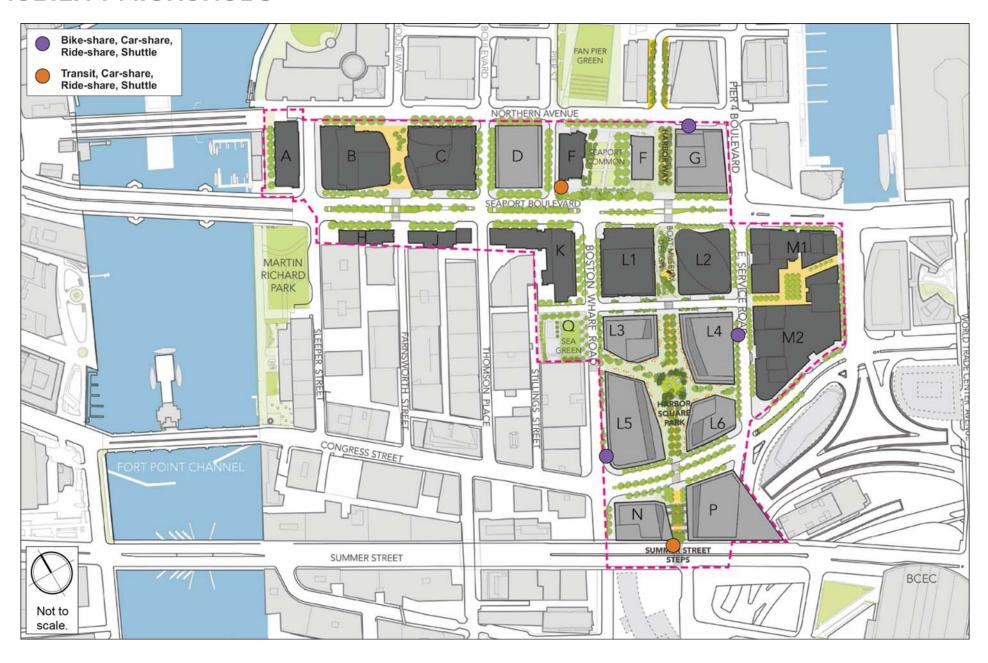
BLOCK FROOF DECK VIEW TO HARBOR



BICYCLE FACILITY IMPROVEMENTS



MOBILITY MICROHUBS





PROCESS DISCUSSION

- BCDC Review is being sought only at the PDA level at this time:
 - Urban Design
 - Public Realm Conceptual Design
 - Master Planning principles
 - Transportation items
- Additional/Future BCDC Review processes will apply to each of:
 - Individual Building designs (Blocks F, G, L3, L4, L5, L6, N, P)
 - Schematic Design of Harbor Square Park
- A "voluntary update" will be also provided on:
 - Block D design progress and BCDC idea about Pier Street
 - Public programming & activation