To: David Carlson, BCDC Executive Director / BRA Deputy Director of Urban Design

CC: Katelyn Sullivan, BRA Project Manager Michael Rooney, BRA Project Manager

Project "159-201 Washington Street"

a Master Plan development on an 11.6 acre site on Washington Street in the Brighton neighborhood of Boston

RE BCDC Submission for the August 2nd Commission Meeting

Date July 26th 2016

Please find enclosed (15) copies of the design submission as well as a flash drive containing a digital copy of the presentation.

Project Narrative

The 159-201 Washington Street project (the "Project") is the redevelopment of the 11.6 acre site currently containing the abandoned St. Gabriel's Church, Monastery, and attached Retreat House. Also existing on the site are a wooded buffer along Washington Street, a shrine to "Our Lady of Fatima", a cemetery, and a private residence. The Project will provide approximately 679 units of rental housing the majority of which will be provided by three new construction buildings, with a small portion being located in the upper levels of the renovated Monastery. The Project serves as a unique opportunity to deliver much needed housing in the City with the development being designed and marketed to serve a number of demographics including but not limited to graduate students, young professionals, and other university affiliates such as residents, faculty and staff.

The overall Site Strategy is to focus of the development around the renovated and adaptively reused St. Gabriel's Monastery. To maintain the existing mature landscape in front of the Monastery, the density of the development will be set back from Washington Street. The new buildings are sited to create an active landscaped pedestrian zone around the Monastery between the old and the new construction. The Architecture of the new buildings facing the active site seeks to complement the Mission style of the Monastery. The landscaped areas of the site are intended to be maintained as publicly accessible spaces including an accessible connection across the site to the Monastery Path.

In addition to the construction of new housing units, the new buildings will provide amenities and services throughout including but not limited to: 395 parking spaces, a minimum of one bicycle parking space per unit, large and varied fitness center(s), common study spaces and lounges, in-building mail and package storage, bicycle repair lounge, multiple elevated semi-private landscaped courtyards including two seasonal pool decks and a sky-lounge with Downtown Boston views.

The Monastery will be adaptively reused at the upper levels for apartments and the lowest levels will be reused as the Leasing office for the development as well as large scale Community rooms, open work and study spaces, group conference spaces, and a café with seating.

Expanded Project Notification Form

This Project was formally submitted to the BRA on July 18th 2016 which is reflected within the contained presentation.

Project Team

Developer CCF-BVSHSSF Washington 1 LLC

c/o Cabot, Cabot & Forbes 185 Dartmouth Street, Suite 402 Boston, MA 02143 617.603.4000

Jay Doherty

John Sullivan & Wajeha Quireshi

Developer/Property Manager Peak Campus

2970 Clairmont Road NE, Suite 310 Atlanta, GA 30329 404.920.5300

Jeff Githens & Andrew Vendal

745 Atlantic Avenue, 5th Floor

Dain, Torpy, Le Ray, Wiest & Garner PC

Legal Counsel K&L Gates

State Street Financial Center One Lincoln Street Boston, MA 02111 (617) 261-3100

(617) 542-4800 Don Wiest

Boston, MA 02111

Gregg Cosimi & Katie Thomason

Permitting Consultant Epsilon Associates, Inc.

3 Clock Tower Place, Suite 250 Maynard, MA 01754 (978) 897-7100

Peggy Briggs, Doug Kelleher

& Talya Moked

Architect CUBE 3 Studio LLC

360 Merrimack Street, Building 5, Floor 3

Lawrence, MA 01843 978.989.9900

Brian O'Connor, John Harding
Eric Samuelson & Michele Quinn

Historic Architect Bargmann Hendrie + Archetype

300 A Street Boston, MA 02210 (617) 350-0450

Joel Bargmann & Deborah Robinson

Landscape Architect Shadley Associates

1730 Massachusetts Avenue Lexington, MA 02420 (781) 652-8809

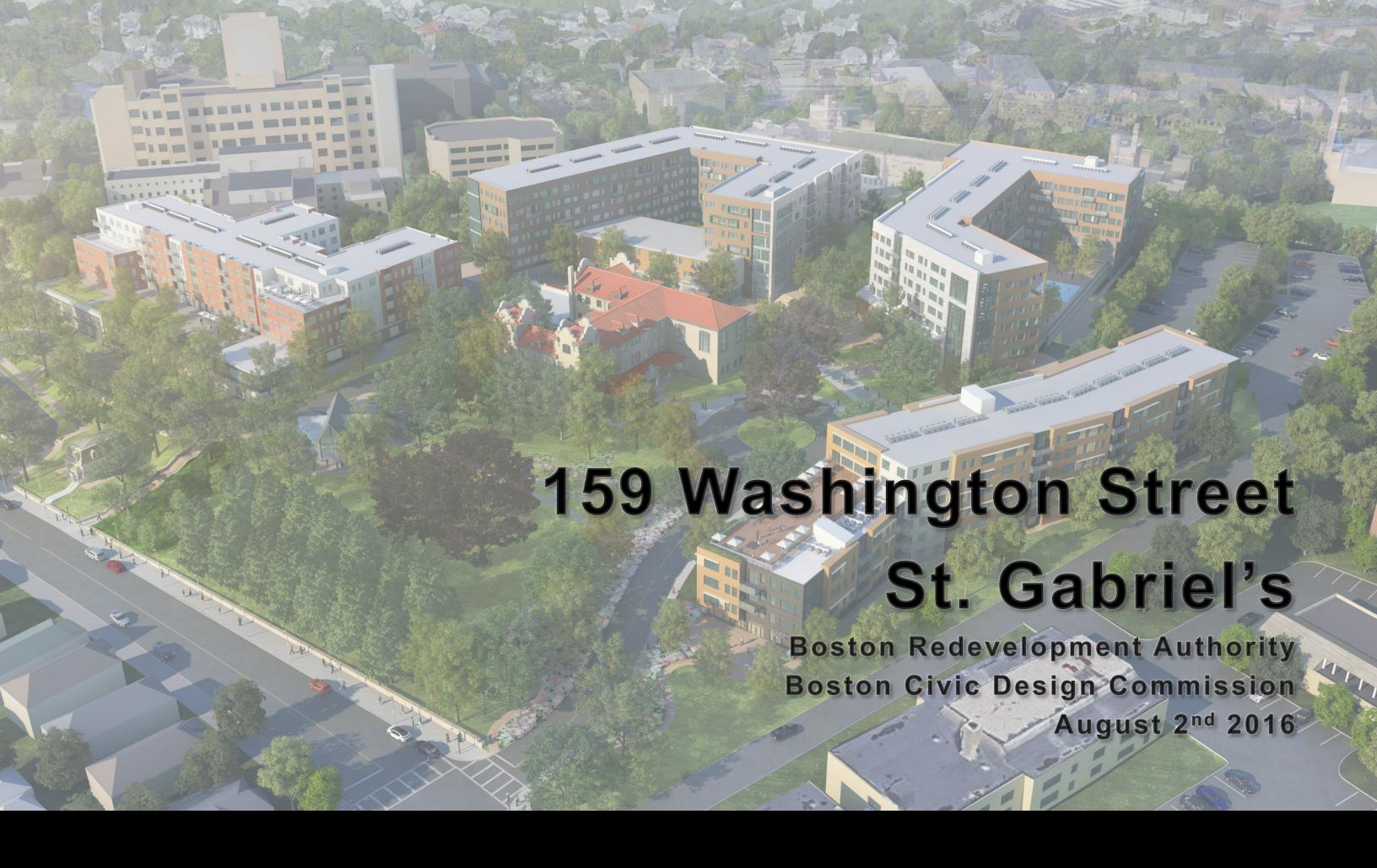
James P. Shadley & Jeffrey Thoma

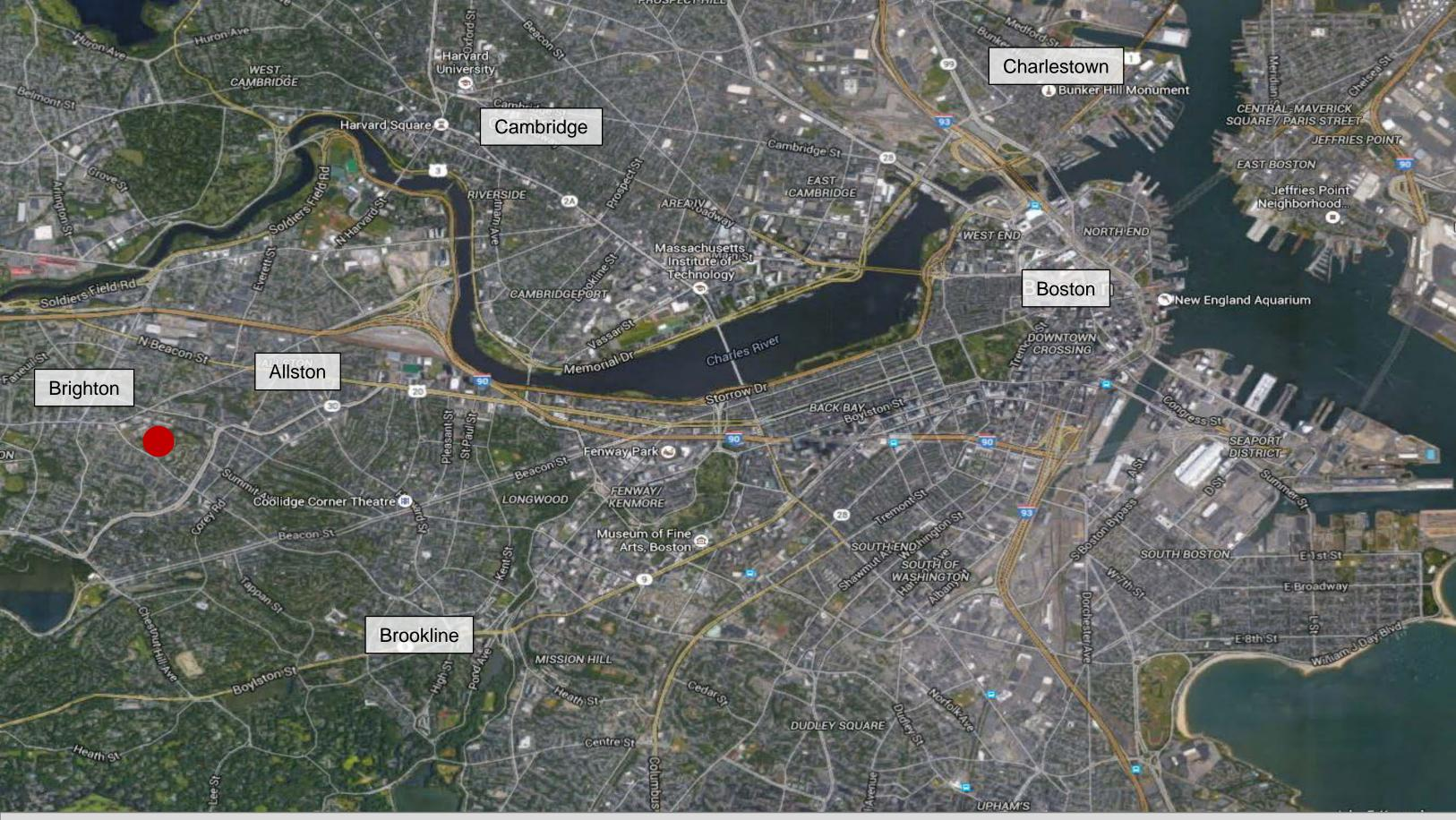
Transportation and Parking Consultant Howard Stein Hudson

Civil Engineer Bohler Engineering

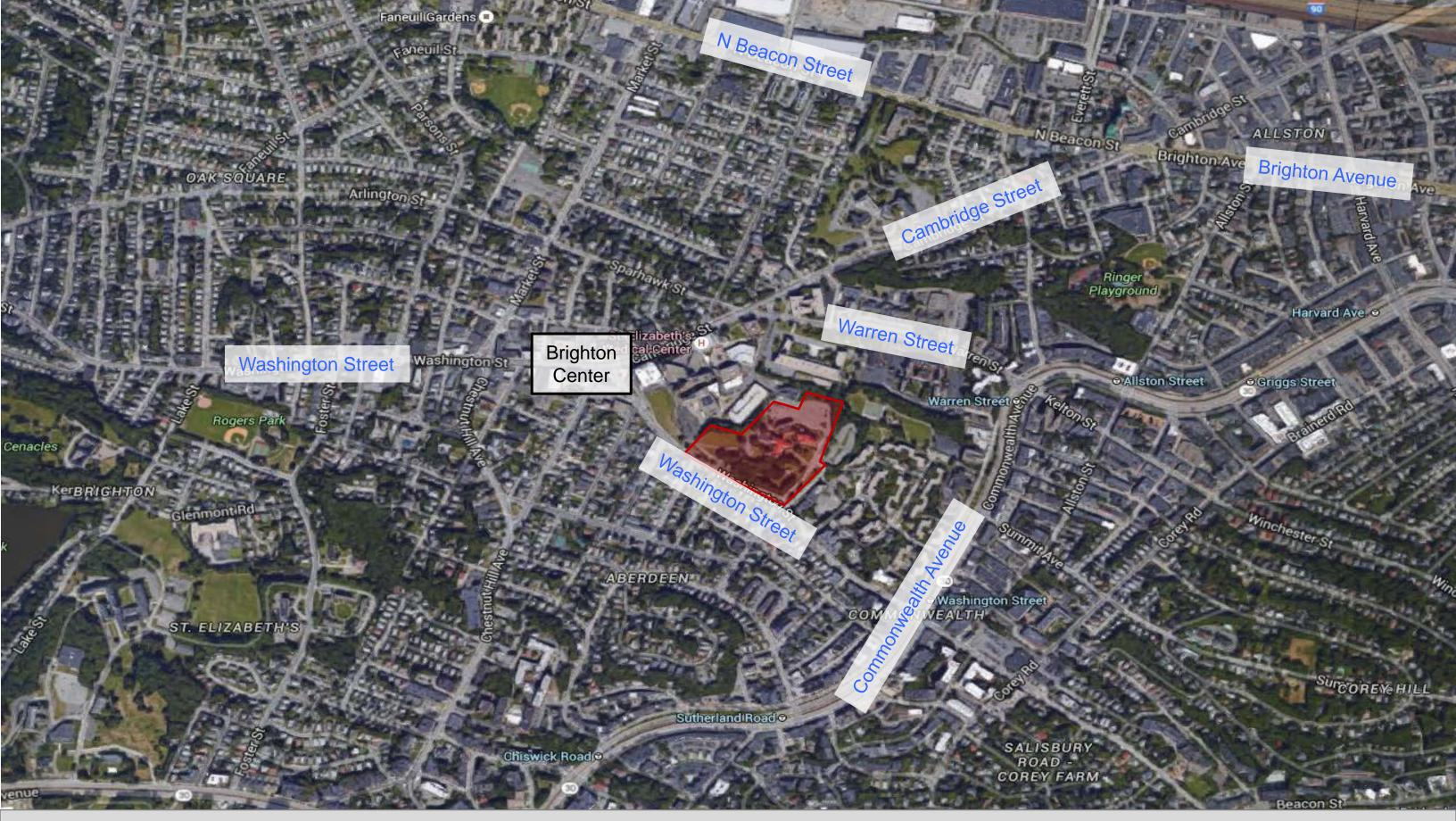
LEED Consultant Landworks LLC

Copyright 2016 © CUBE 3 Studio. All rights reserved.





Aerial Map - Boston



Aerial Map - Brighton

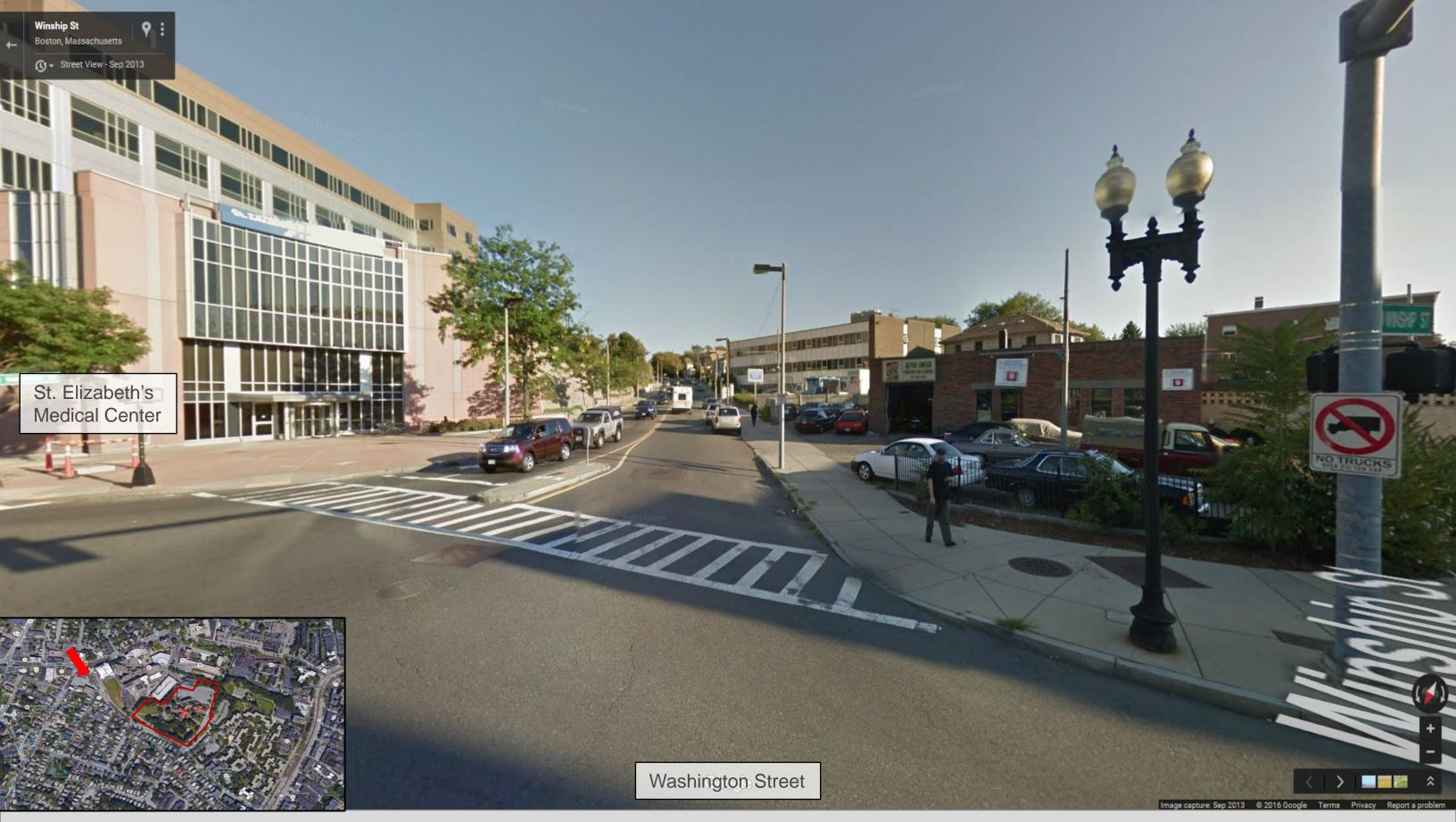


Aerial View – Project Site

Neighborhood Street Views



St. Elizabeth's Medical Center



South from Washington Street/Cambridge Street Intersection




View South on Washington St. Approaching Project Site



View South on Washington St. Approaching Project Site



View South on Washington St. Past Project Site Approaching Commonwealth Ave.



View South Washington St./Commonwealth Ave. Intersection

Existing Site Photos



View Northwest along Washington Street of Existing West Driveway



View North across Washington St.



View South along Washington St., Project Site on Left



View North from Washington Street Up Existing East Driveway



View North from Landscape of Monastery and Mature Trees



View Southwest down Existing West Driveway



View West of Existing Parking Lot

Site Strategy



Site Features





Project Site Plan



Project Site Plan



Lower Floor Plan



Ground Floor Plan



Typical Floor Plan



Architectural and Site Design





















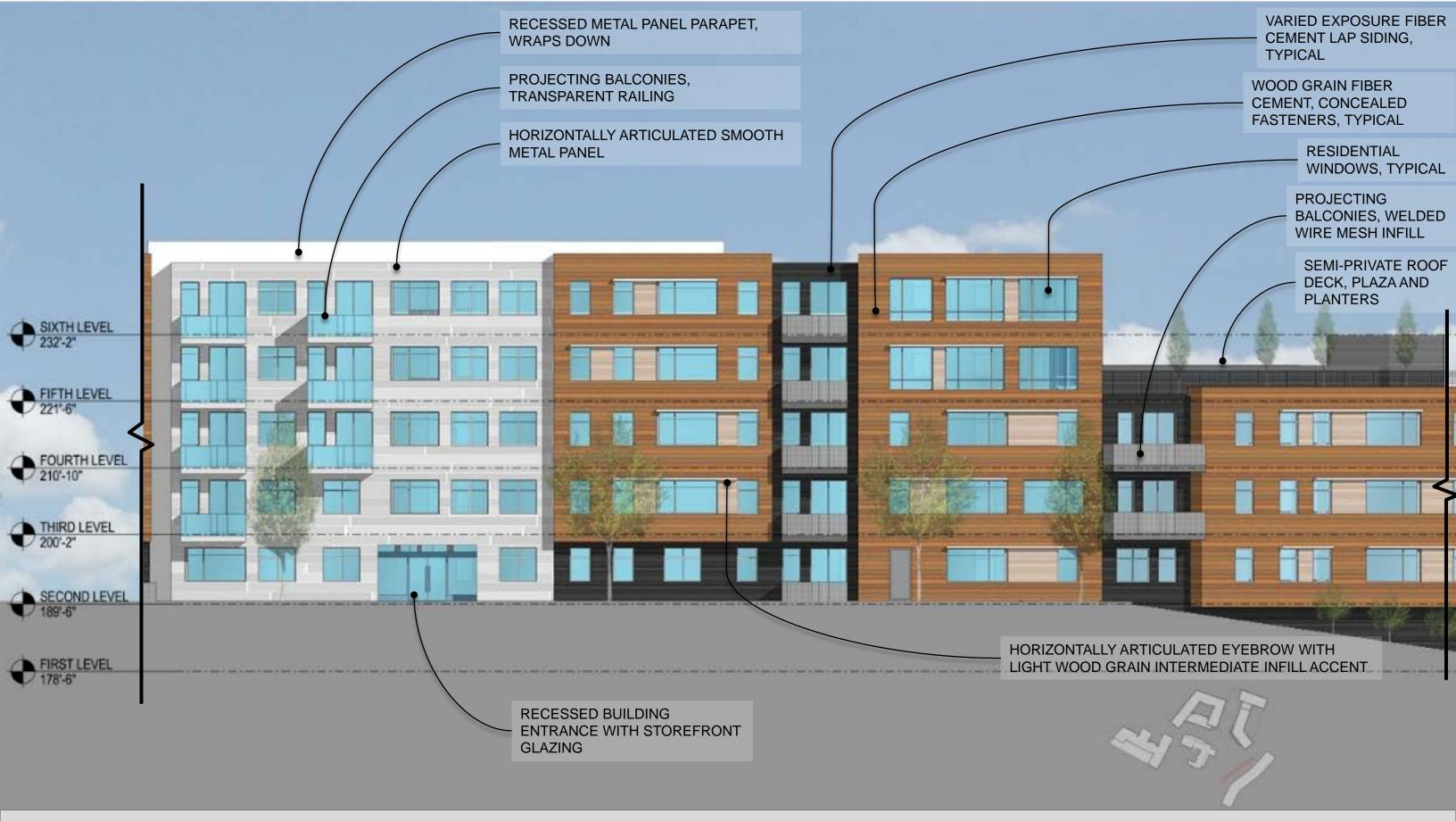












Building 1 – West Elevation



Building 2a – South Elevation



Building 2b – South Elevation



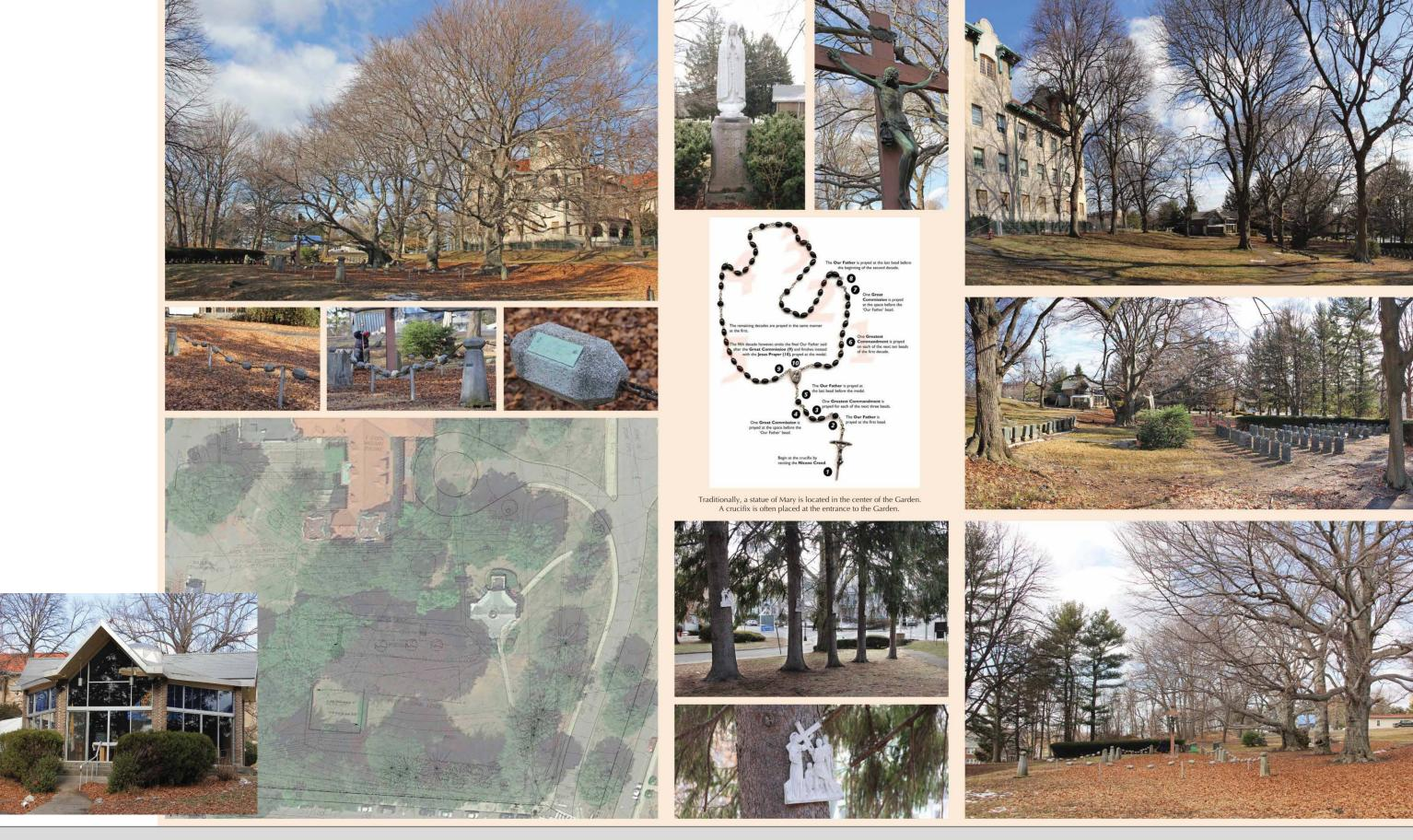
Building 3 – South Elevations

Landscape Architect Shadley Associates




Overall Site
Character and
Distinct Sub Areas





Our Lady of Fatima – Existing Landscape



Our Lady of Fatima – Study Plan



Perspective View – Fatima Shrine

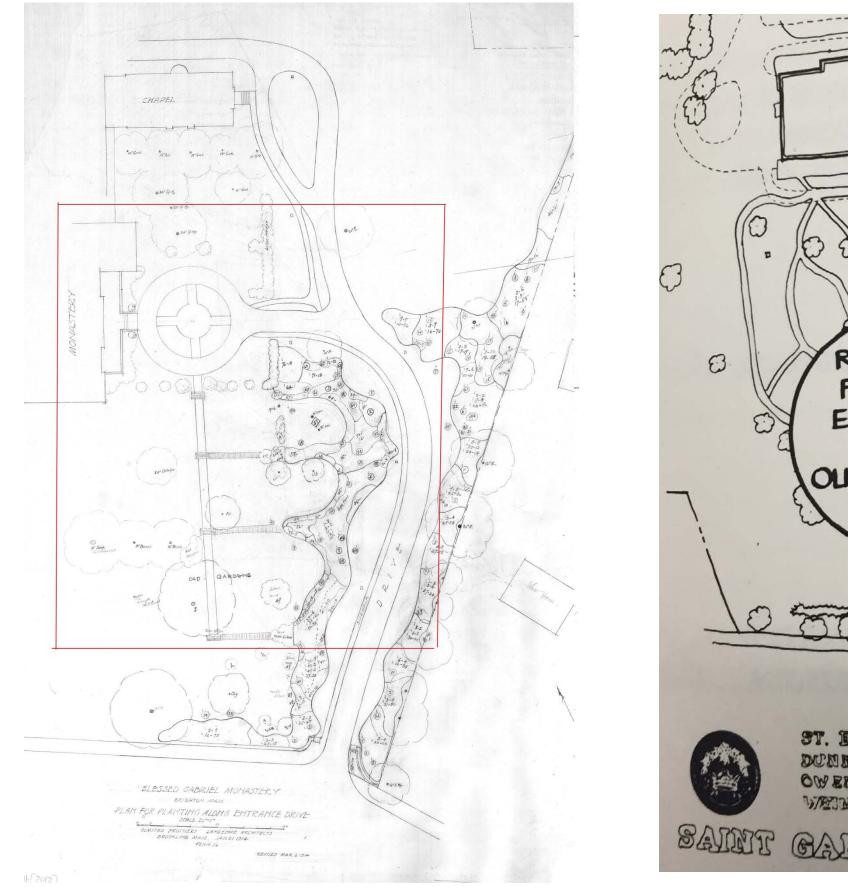


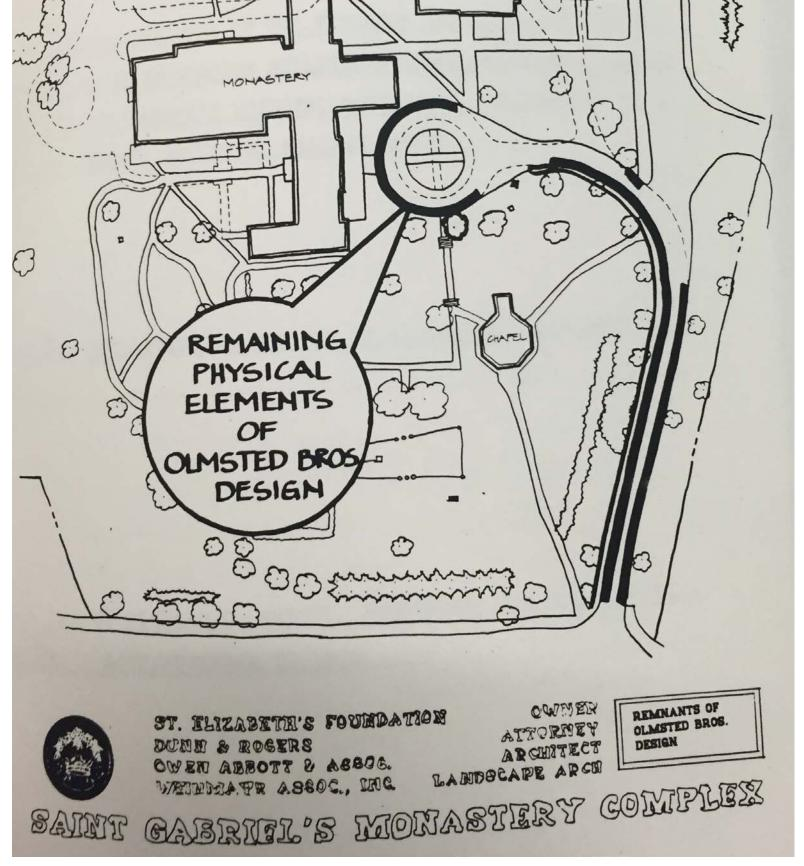






Project Main Entrance





Olmsted Brothers' – 1914 Driveway Layout and Planting Plans



Prospective View



Prospective View



Project
Entrance &
Monastery
Drop-Off



St. Gabriel's Monastery



Central Plaza and Stairs



Perspective View



Elevated Courtyard Stair



Interior Garden Spaces



Perspective View



Fidelis Way Park Connection





Questions & Comments



Questions & Comments