# ROXBURY COMMUNITY MEETING



AT THE URBAN LEAGUE, 88 WARREN ST. MONDAY NOVEMBER 21, 2005 FROM 6:00PM TO 8:00PM

# WELCOME

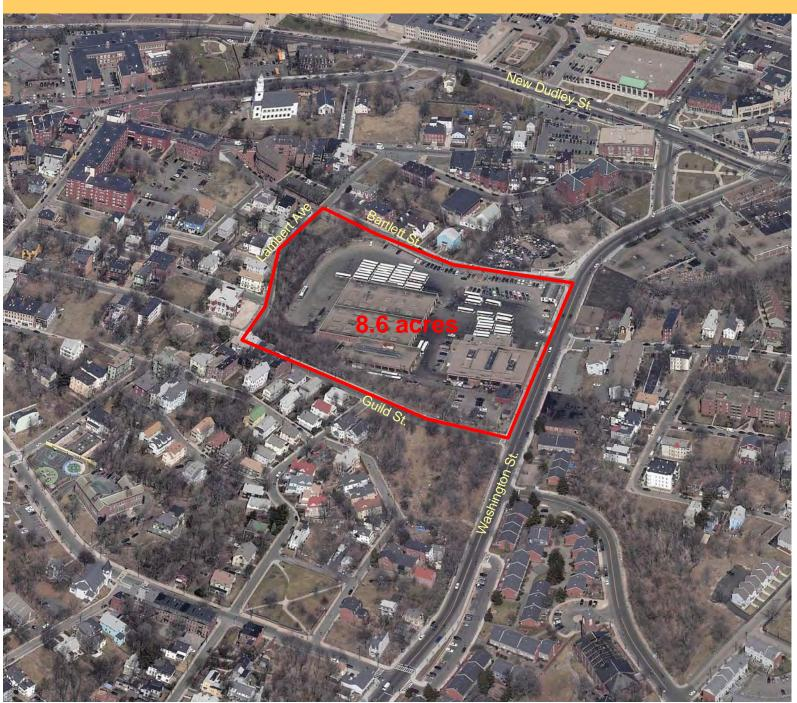
- Roxbury Community
- Roxbury Neighborhood Council,
   Bob Terrel Chair and RNC Committee Members
- Roxbury Strategic Master Plan Oversight Committee,
   Ex-officio Elected Officials and Committee Members
- Hugues Monestime BRA, Senior Planner
- BRA & MBTA Staff

# TODAY'S AGENDA

- I. Welcome and Introduction
- II. Review and Approval of Notes
- III. Bartlett Yards MBTA BRA
- IV. Parcel P-3 RFP Update

Mark your calendars! The next RSMPOC is scheduled for Monday, December 5<sup>th</sup>, 2005 from 6-8:00 PM location to be announced.





**Area Context** 



City of Boston



Massachusetts Bay Transportation Authority



Boston Redevelopment Authority

# **WASHINGTON STREET**



Washington St. at Guild / Retaining Wall



Washington St.

# BARTLETT YARD SITE STUDY

**Site Conditions**Existing structures
and the retaining
wall



Washington St at Bartlett St.



City of Boston



Massachusetts Bay Transportation Authority



Boston Redevelopment Authority

#### **GUILD STREET**



**Two-Family House** 



Townhouses

#### LAMBERT AVENUE



**Three-family House** 



**Single-Family House** 

### **BARTLETT YARD SITE STUDY**

**Site Context** Various housing types on the four edges

#### **BARTLETT STREET**



**Rowhouses** 



**Holy Temple Church** 



Mixed Use Building



**Two-Family House** 

#### **WASHINGTON STREET**



**Townhouses** 



**Industrial Building** 



**Townhouses** 



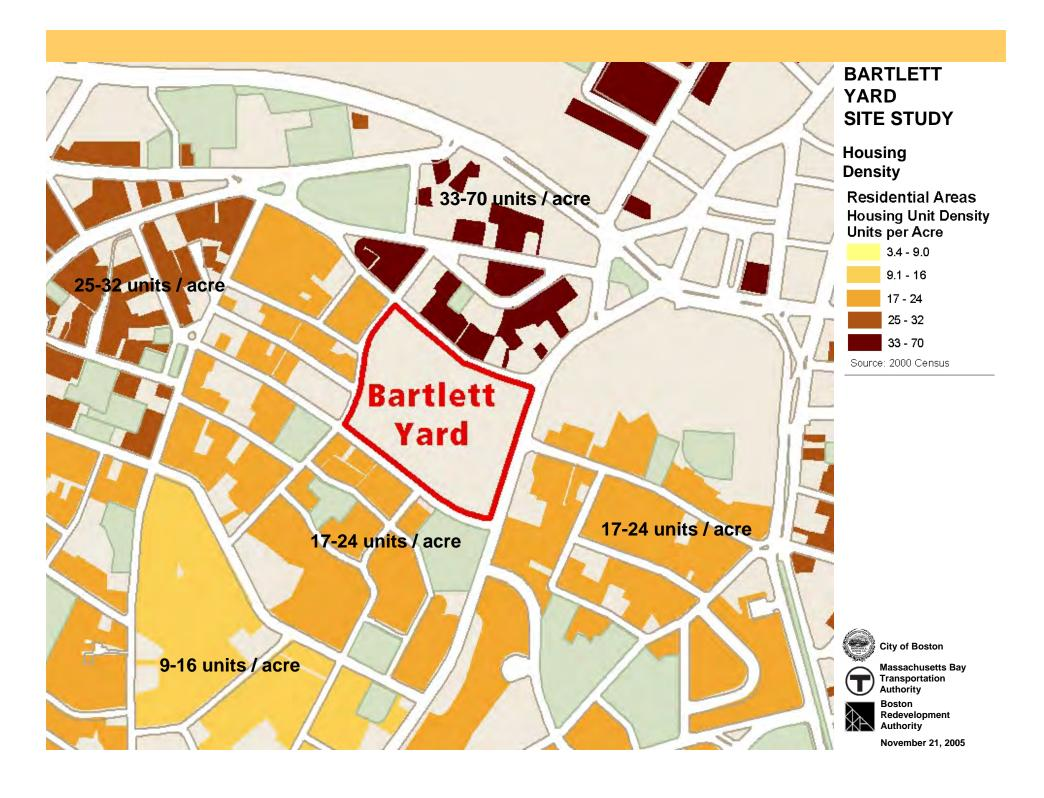
City of Boston

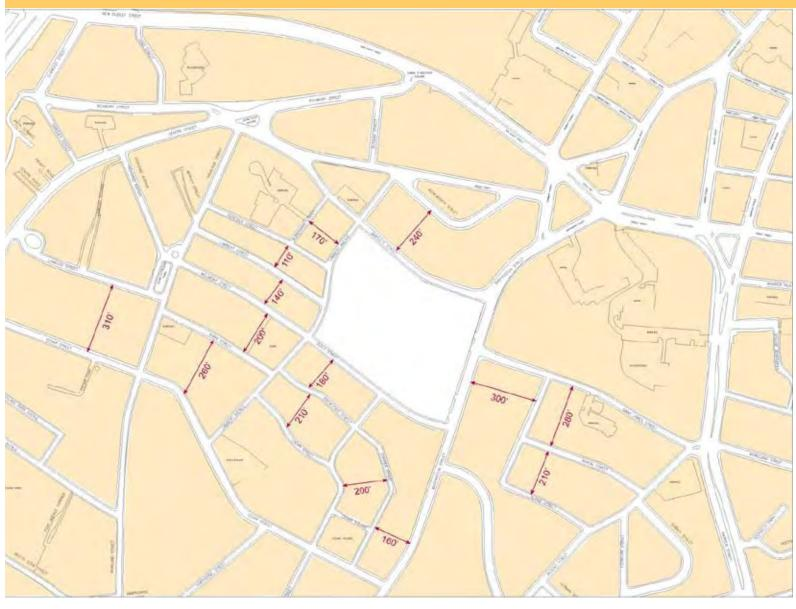


Massachusetts Bay Transportation Authority



**Boston** Redevelopment Authority





**Block Patterns** 



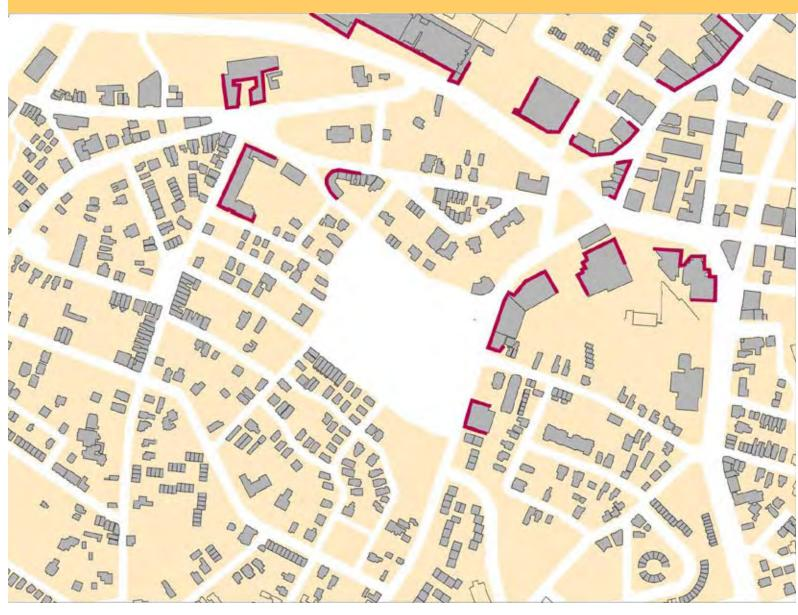
City of Boston



Massachusetts Bay Transportation Authority



Boston Redevelopment Authority



Large Building Footprints



City of Boston



Massachusetts Bay Transportation Authority



Boston Redevelopment Authority



**Edges** 



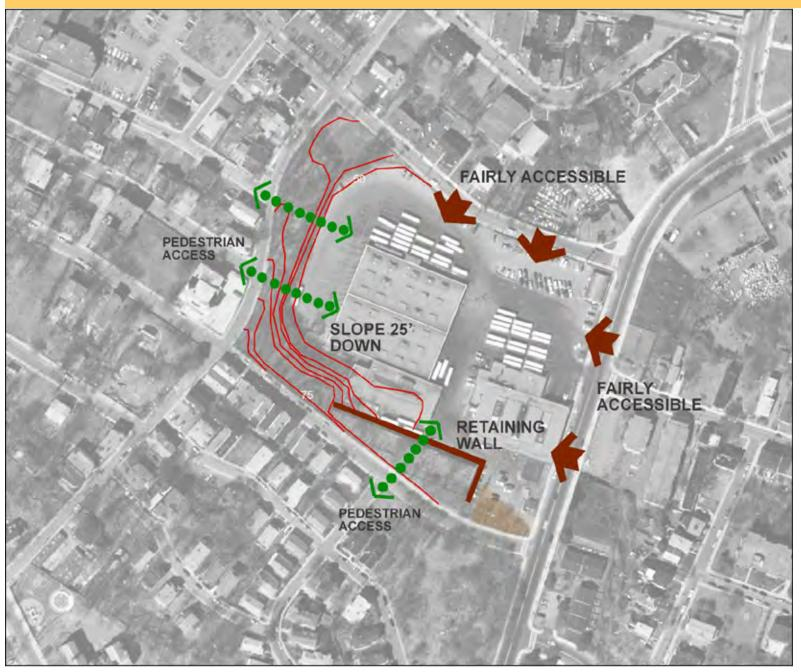
City of Boston



Massachusetts Bay Transportation Authority



Boston Redevelopment Authority



**Site Access** 



City of Boston

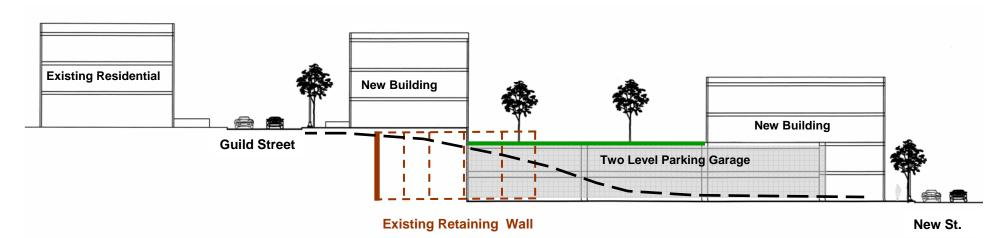


Massachusetts Bay Transportation Authority



Boston Redevelopment Authority

Site Section Diagram







City of Boston



Massachusetts Bay Transportation Authority



Boston Redevelopment Authority



# BARTLETT YARD SITE DEVELOPMENT CRITERIA

Block Pattern & Size Subdividing the site based on neighborhood block size and pattern



City of Boston



Massachusetts Bay Transportation Authority



Boston Redevelopment Authority



### BARTLETT YARD SITE DEVELOPMENT CRITERIA

#### **Scale & Street Character**

- Reduce site size
- Replicate area St. scale

#### Circulation

 Build on the existing network of neighborhood paths & streets

#### **Open Space**

- Site organizing element
- Private & shared space

#### **Block Pattern**

- Back to back residential
- Defined private & shared open spaces
- Corner gateway

#### **Edges**

- Unique edge conditions
- Enhance street wall

#### **Residential Uses**

- Variety of housing choice
- Related supportive uses

#### **Commercial Use**

- Limited and small scale
- Oriented to Dudley Sq.

#### **Topography**

 Utilize strategically to improve development and parking opportunity









"U" Scheme - Washington St. - No Access



"U" Scheme - Washington St. - One Access



"L" Scheme - Bartlett St. - One Access



"L" Scheme - Bartlett St. - Two Access



**BARTLETT YARD** 

**CRITERIA** 

SITE DEVELOPMENT





**Davenport Commons – Roxbury** 

Total Units: 185;

Land Area: 2.03 Acres

Housing Density: 91 Units per acre



Orchard Gardens - Roxbury

Total Units: 331;

Land Area: approx. 20.72 Acres

Housing Density: 16 Units per acre



Total Units: 184;

Land Area: 2.19 Acres

Housing Density: 84 Units per acre



#### **BARTLETT YARD** SITE STUDY

Housing **Case Study** 



Washington Commons -- Roxbury

Total Units: 49;

Land Area: 3.22 Acres,

Housing Density: 15 Units per acre



Madison Park Village - Roxbury

Total Units: 546;

Land Area: approx. 15 Acres,

Housing Density: 36 Units per acre



Kasanof Bakery Homes (proposed) – Roxbury

Total Units: 70;

Land Area: 2.73 Acres,

Housing Density: 26 Units per acre



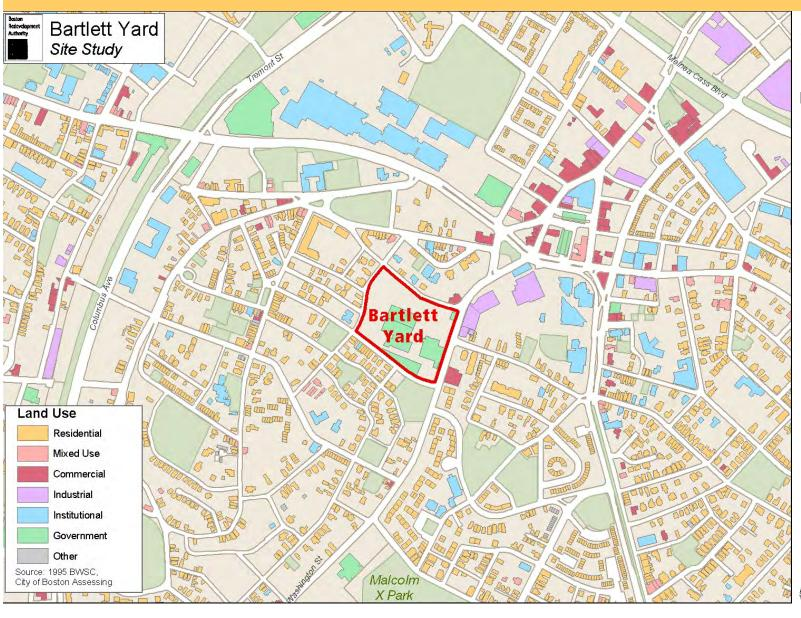
City of Boston



Massachusetts Bay Transportation . Authority



Boston Redevelopment Authority



**Land Use** 



City of Boston



Massachusetts Bay Transportation Authority



Boston Redevelopment Authority





**Site Locus** 



City of Boston



Massachusetts Bay Transportation Authority



Boston Redevelopment Authority



**Aerial Photo** 



City of Boston



Massachusetts Bay Transportation Authority



Boston Redevelopment Authority