


Dorchester Ave

5



CITY OF BOSTON Martin J. Walsh, Mayor



MAYOR'S LETTER

to be completed

ACKNOWLEDGMENTS

Plan: South Boston Dot Ave is the result of a collaborative effort with the dedicated members of the Advisory Group, wider community members, planning enthusiast, and Interdepartmental Working Group that represented City and State departments. This strategic plan would not be possible without the generous contribution of time and insight by these participants.

Advisory Group

Anthony Abdelahad, Resident Donna Brown, South Boston Neighborhood Development Corporation Valerie Burns, Resident Andrew J. Collins, Resident Kevin Derrick, Resident Sheila Greene Donovan, South Boston City Point Association William Gleason, West Broadway Neighborhood Association Stephen Gray, Resident David E. Hughes, Business owner Neil Janulewicz, Resident Tim Long, Resident Steven D. Mayer, Dorchester Avenue Taxpayers Association (DATA) Patricia McCormick. Andrew Square Civic Association Mary Joyce Morris, Resident Gary Murad, St. Vincent Lower End Neighborhood Association Thomas Nally, A Better City Cheryl O'Brien, Resident Jon Ramos, Southie Bikes Joseph Rogers, Fort Point Neighborhood Association Peter Welch, Business owner Anna White, Resident Linda Zablocki, Andrew Square Civic Association

Boston Redevelopment Authority Board Members

Timothy J. Burke, *Chairman* Carol Downs, *Treasurer* Michael P. Monahan, *Member* Dr. Theodore C. Landsmark, *Member* Priscilla Rojas, *Vice Chair*

Boston Redevelopment Authority

Brian Golden, Director Sara Myerson, Director of Planning

Lead Project Team

Lara Merida, Deputy Director for Community Planning Prataap Patrose, Sr. Adviser for Long Term Planning Mary Knasas, Sr. Planner III Viktorija Abolina, Sr. Planner I Te-Ming Chang, Urban Design Technology Group Manager

Other Team Members

Carolyn Bennett, GIS Manager David Carlson, Deputy Director of Urban Design Michael Christopher, Deputy Director for Development Review/ Government Affairs Tim Davis, Housing Policy Manager James Fitzgerald, Sr. Manager Transportation Bryan Glascock, Sr. Adviser for Regulatory Reform Andrew Grace, Director of Strategic & Economic Development Jeffrey Hampton, Deputy Director of Zoning Christina Kim, Research Manager Jonathan Lee, Deputy Director of Research Matthew Martin, Urban Designer Nick Martin, Director of Communications Mark McGonagle, Community Affairs Liaison Lillian Mensah, Planning Assistant Cecilia Nardi, Planner I Marybeth Pyles, Senior Land Use Counsel Allyson Quinn, Special Assistant for Regulatory Reform John (Tad) Read, Sr. Deputy Director of Strategic Planning Ted Schwartzberg, Sr. Planner Josh Weiland, Sr. Transportation Planner I Dana Whiteside, Deputy Director for Community Economic Development lill Zick, Landscape Architect Alla Ziskin, GIS Specialist Phillip Hu, Intern

Catherine Ferrara, Intern

Mayor's Cabinet Members

Felix Arroyo, Chief of Health & Human Services John Barros, Chief of Economic Development Austin Blackmon, Chief of Environment, Energy & Open Space Julie Burros, Chief of Arts and Culture Sheila Dillon, Chief of Housing & Neighborhood Development Joyce Linehan, Chief of Policy Chris Osgood, Chief of Streets, Transportation & Sanitation Jerome Smith, Chief of Civic Engagement

Interdepartmental Working Group

Arts & Culture Kara Elliott-Ortega Karin Goodfellow Boston Housing Authority Kate Bennett Boston Landmarks Commission Rosanne Foley Boston Public Health Commission Triniese Polk, Gerry Thomas Boston Transportation Department Vineet Gupta, Alice Brown, Pat Hoey, Rachel Szakmary Boston Water and Sewer Commission John Sulllivan Department of Environment Maura Zlody Department of Neighborhood Development Rafael Carbonell, Devin Quirk Disabilities Commission Kristin McCosh, Sarah Leung Elderly Commission Andrea Burns Housing iLab Sabrina Dorsainvil, Susan Nguyen, Marcy Ostberg

Inspectional Services Department Tonya Robinson MassDOT & MBTA Mark Boyle, Tom Cox, Melissa Dullea, Peter Paravalos Mayor's Office of Economic Development Abby Furey, Meghan Haggerty, Lauren Jones, Adalberto Teixeira Mayor's Office of Neighborhood Services John Allison Office of Fair Housing and Equity Joann Cox Office of New Bostonians Courtney Snegroff, Alejandra St. Guillen Parks & Recreation Aldo Ghirin Public Works Department Eric Prentis Youth Engagement Francesco Tena

Elected Officials

Councilor Annissa Essaibi George Councilor Michael Flaherty Councilor William Linehan Councilor Ayanna Pressley Councilor Michelle Wu State Representative Nicholas Collins State Representative Linda Dorcena Forry United States Congressman Stephen Lynch

Economic Development Consultant

Byrne McKinney & Associates, Inc

Special Thanks

Ironworkers Union and Mass Bay Credit Union for welcoming us in their space. Boston Civic Design Commission.

1. EXECUTIVE SUMMARY2
2. PLANNING CONTEXT8
History
Current Conditions
Opportunities
3. WORKSHOPS & OUTCOMES20
A New Approach to Community Engagement
Talk to Us Open House
Walk and Bike With Us Study Area Tours
Imagine with Us Visioning Workshop
Plan with Us Streets & Blocks, Land Use Workshop38
Design With Us Height & Density, Open Space Workshop46
What We Heard Recap & Dialogue Session56
Draft with Us Placemaking and Mobility Workshop60
Discuss with Us Mobility Workshop70
Review with Us DRAFT Plan Session74
Review with Us Open House - Presentation of Plan76

4. FRAMEWORK	78
Goals & Objectives	
Land Use & Open Space	
Height & Density	
Housing & Economic Development	
Mobility & Connectivity	
Placemaking & Neighborhood Character	
Sustainability	
5. IMPLEMENTATION	142
Urban Design Recommendations	
Coordination of Development and Benefits	
Recommendations for Implementation	
6. APPENDIX	178
To be completed	

EXECUTIVE SUINTARY



THE PLAN

Boston is a growing city. Reversing decades of declining population during the last half of the 20th century, Boston's population is projected to increase by 91,000 persons to a population of 709,000 persons by 2030. Growth at this scale needs to be planned and managed in order to ensure a healthy city and quality of life throughout its neighborhoods. Shifts in household size and composition have come with changes in population growth. In addition, shifts in how and what we do for work, play and socializing have changed for urban living.

The study area is envisioned over a 15-20 year period. During this time best practices for creating places of quality to meet new living standards will continue to change. It is vital that the recommendations here are seen as a living document that will need to adapt over time.

The Dorchester Avenue Corridor from Andrew Square to Broadway Station is experiencing market pressure on its traditional manufacturing, industrial and commercial base by new residential and mixed-use development. Situated between two red line MBTA rapid transit stations and bus hubs, it is a corridor primed for mixed-use, transit-oriented development.

The PLAN: South Boston Dorchester Avenue Planning Initiative represents an opportunity to build a 21st century district by strategically planning for the type of uses and the scale of development best suited for the future of the Dorchester Avenue Corridor.

The geography of the Planning Initiative consists of 144 acres of predominantly privately owned land with the exception of Cabot Yards, MBTA Andrew and Broadway Stations, and the existing road network. The study area is bounded by railroad tracks to the west, Old Colony Avenue to the east, and Broadway MBTA Station and Andrew Square to the north and south.

Figure 1. Opposite: Existing aerial view of the study area looking North at the intersection of Old Colony Ave and Dorchester Ave



The outcome of the planning initiative is a Strategic Plan (the "Plan"). The goals of the Plan are to create a framework for:

- A new, urban, 21st century mixed-use district in Boston.
- A network of new streets, blocks and open spaces forming the framework of a new district.
- Significant new housing at variety of price points and rental rates that also relieves market pressures on older housing stock.
- Planning and zoning tools to implement a coordinated, integrated new district consistent with the vision established by the public process documented by this plan.
- Zoning that provides predictable baseline development entitlements.
- Explicit requirements for the provision of public benefits in exchange for bonus floor area ratio (FAR) and height zoning.

As a follow-up to the Plan, appropriate updated zoning for envisioned uses, dimensional requirements, and bonus heights and densities will be written and adopted (see Implementation on page 143). Bonus heights will have a sunset-clause of 10 years after adoption, after which the base zoning of FAR 2 height 45 feet will apply to the whole study area.

Residents, property owners, business owners, advocates, public agencies and other stakeholders will have a clear direction for the future of the district as a result of the Plan. The Plan is intentionally prescriptive in certain areas, such as heights, community benefits, use zones and urban design guidelines, while allowing for greater flexibility in other areas such as implementation of street and open space network.

THE PROCESS

The PLAN: South Boston Dorchester Avenue Planning Initiative was launched in July 2015 as a comprehensive effort involving the community and staffed by a planning team consisting of an interdepartmental working group from across City departments and state transportation agencies.

In the face of market pressures mentioned earlier, the initial analysis done by the planning team was to document existing physical and demographic conditions. The planning initiative next involved an extensive participatory community process that included open dialogue in monthly workshops, and regular interdepartmental working group meetings to determine what and where to **preserve**, **enhance**, **and grow**.

"Preserve, enhance, and grow" were the three lenses by which the study area was examined to determine how to create an appropriate planning vision. Community discussions exploring conceptual height and density build outs, open space concept, and a new street network to connect the district to the surrounding South Boston neighborhood and beyond formed the physical framework for this Plan.

The planning process also examined the compatibility of different uses including retail, housing, light industrial, and other commercial uses. Recent market pressures that are particularly concentrated on the area's low density commercial and light industrial uses made them a major focus for discussions of the study area's future. As a result of these discussions, City departments are thinking within their own policy areas and across departments about how to accommodate growth and density along this transit corridor.

In an effort to start the implementation of this plan in 2016 in coordination with Imagine Boston 2030, the City departments will continue to define new policies, zoning, and collaborative initiatives. (See Implementation on page 143)

Specific opp process:

- A proactive, responsible approach to change in an area facing development pressure.
- Engagement of community residents, businesses, nonprofits, property owners, advocates, and various stakeholders through a range of workshops, site visits, and events.
- A coordinated interdepartmental working group communicating through task driven dialogue and regular staff meetings.
- Defining a vision that will allow the City and the community to create and enhance the planning area.
- Establishment of new development guidelines for the overall district that ensures the delivery of predictable community benefits.
- Development of recommendations that will form the basis for updated zoning to guide future growth in a manner that is consistent with the community's vision.

Specific opportunities that were realized from the PLAN initiative

DIANNING CONTEXT



HISTORY

Mattaponnock was how Native Americans called present day South Boston. It was later known as "Great Neck" or Dorchester Neck by early English settlers in the seventeenth century. Comprised primarily of pastures for grazing cattle, one of the earliest paths on the peninsula, now known as Dorchester Street, served as the main route leading cows to the higher feeding grounds along today's Broadway.

Great Neck was annexed to Boston in 1804 to accommodate Boston Proper's need for additional land for its growing population and manufacturing needs. South Boston began as a neighborhood based on a planned urban design. A street plan established in 1805 is reflected in today's enumerated and alphabetical street pattern. More than two hundred years later, a new street network is contemplated to connect to this established pattern.

Along with new streets, a bridge at West Fourth Street created the first direct link to South Boston from Boston Proper, whereas boats had been previously the only means. This major capital improvement was followed in 1805 by the establishment of the Dorchester Turnpike, a toll road, extending from South Boston to the Milton town line.

The opening of the Old Colony Railroad in 1844 surpassed the ability of the toll road to move goods through Boston and to points beyond. Within ten years the toll road became a public street. This surface arterial accommodated horse drawn streetcars, which were later electrified and eventually substituted by buses. Eventually, a tunnel was built below Dorchester Avenue and that became the Red Line branch of the MBTA subway system.

Portions of the study area were still underwater in the late 19th century. The filling of land along the South Bay created new acreage west of present day Dorchester Avenue. (See Timeline on on page 14.) The area soon hosted iron foundries, glassworks, machinery manufacturers, and other burgeoning industries.

One prominent industrialist, Cyrus Alger, built an iron foundry west of Dorchester Turnpike. Active in the community and a member of the City Council, he paid for sidewalks and tree plantings along Dorchester Avenue. This example of private investment in public realm amenities provides an early example for the provision of public benefits discussed later in the Plan. (See Figure 59 on page 64). Figure 2. Opposite: 1859 survey map of South Boston and South Bay with study area boundary in yellow

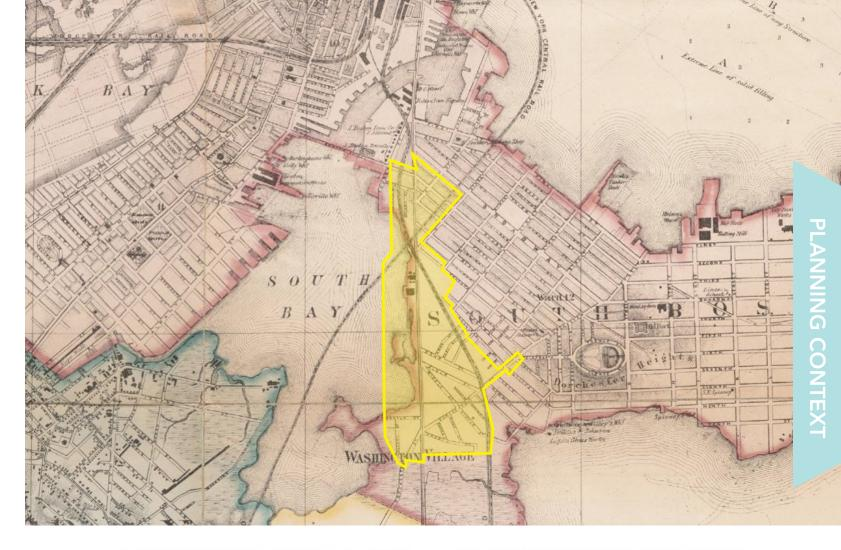




Figure 3. Historical map dates 1859 of South Bay with study area boundary



Figure 4. Historical map dates 1901 of South Bay study area overlay Draft 06.08.16

11

The first building boom, post annexation, occurred from 1868 to 1914. Filling of land along the waterfront for railroad tracks and warehouses was key for the port. Not until the 1970s, and later, did subsequent major building and economic changes occur in South Boston. Transformations in the shipping and container industry and the surplussing of army and navy facilities were major factors opening up new areas for redevelopment. Today major development is occurring within South Boston's waterfront and is anticipated to accelerate within the study area. This Plan visions a new 21st century district along the neighborhood's western edge to accommodate physical and economic changes underway.

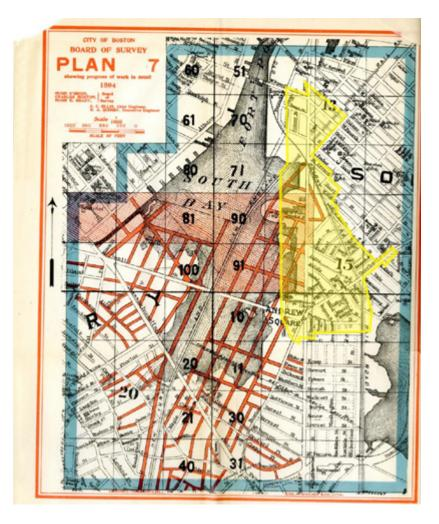


Figure 5. Historical map dated 1894 showing proposed *"paper street" grid over South Bay*

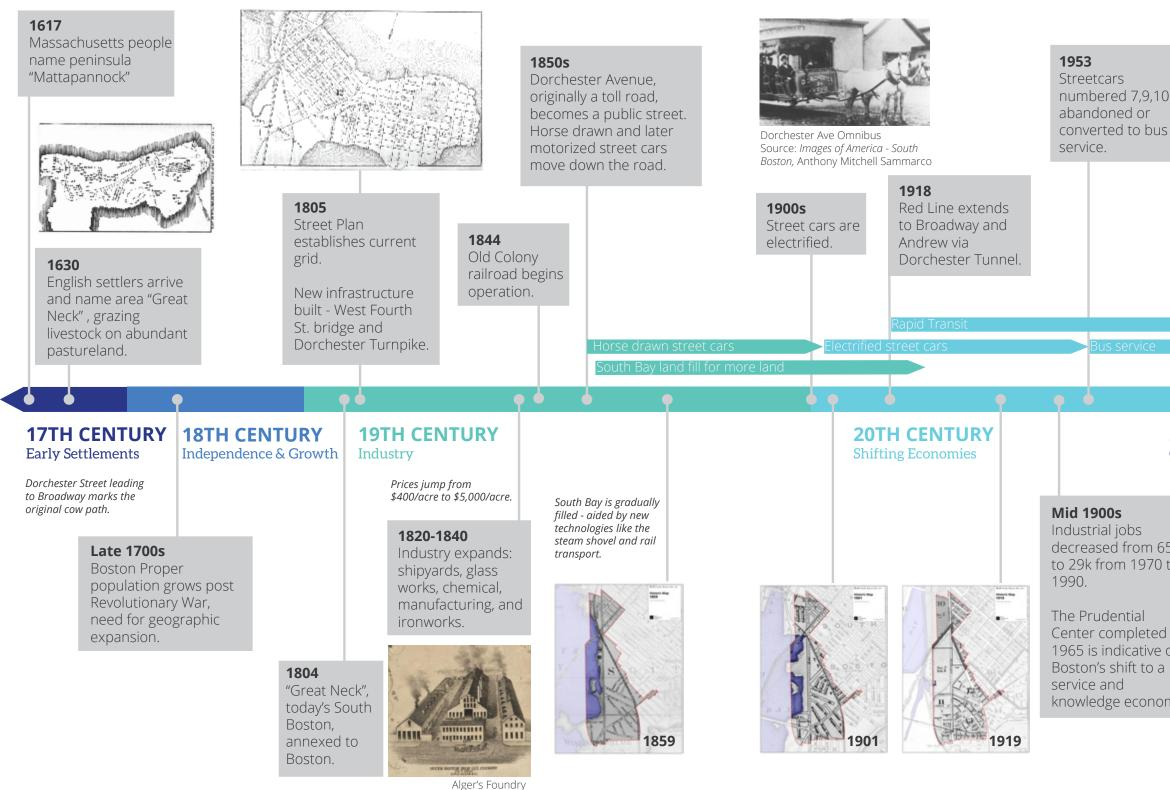


Figure 6. Undated historical photograph of Andrew Square



Figure 7. Undated historical photograph of Broadway station

TIMELINE



numbered 7,9,10 converted to bus

2015-2016

PLAN: South Boston lays the groundwork for a reimagined Dorchester Ave Corridor.



21st century Opportunities

decreased from 65k to 29k from 1970 to

Center completed in 1965 is indicative of knowledge economy.



2000 - 2010

South Boston Waterfront planning efforts work to improve access, enhance the public realm, and guide new development.



Figure 8. Intersection of Dorchester Ave and Old Colony Ave




Figure 9. Dorchester Ave looking north towards downtown



Figure 10. Alger Street looking east towards Dorchester Heights




Figure 11. Mid-block view north of industrial uses adjacent to tracks

The study area is rapidly evolving from a neighborhood characterized primarily by commercial and industrial uses to more mixed use developments and higher density residential uses. The current count of approximately 1,200 housing units is steadily increasing. The population is relatively small but young with 55% of its 2,207 inhabitants below 34 years of age. Families make up a third of all households.

The study area is 144 acres in size with 25 percent (36 acres) comprised of streets and sidewalks and the remaining 75 percent (108 acres) involving multiple land uses. (See Figure 31 on page 42 for current street network.) The majority of the area is currently zoned as industrial and manufacturing followed by local business and residential zoning, primarily within Andrew Square.

Commercial and industrial uses constitute 60 percent (66 acres) of the 108 acres according to the City of Boston Assessing Department. This is followed by exempt land uses at 19 percent (20 acres) consisting of the MBTA bus repair and layover facility at Cabot Yard and the Andrew Square subway, busway station and public streets. Residential land use is 17 percent of the study area with the majority of it being in the form of multi-family housing stock. (See Figure 18 on page 27 for current land use plan.)

retail.

CURRENT CONDITIONS

There are approximately 250 business establishments within the study area. Categories for establishments have been shifting from more labor intensive industries to service, non-profit, and local

The top five industrial classifications comprising 58 percent of all businesses within the study area include: services, administration and support/waste management and remediation, retail trade, accommodations and food services, and construction.

OPPORTUNITIES

A walk along Dorchester Avenue between Andrew Square and Broadway MBTA stations is equal in distance to walking along West Broadway from the MBTA station to the junction of East Broadway and Dorchester Street; or walking along Commonwealth Avenue Mall from Arlington Street to Massachusetts Avenue in the Back Bay. While similar in distance, what a varied experience these walks represent!

Creating a mix of uses and open spaces that accommodates a 21st century lifestyle and mix of opportunities to live, work, make, and play within proximity is the main goal of this Plan.

A network of streets and blocks that form the framework for new land uses will increase options for mobility and facilitate a people centric public realm.

The key to success for this combination of new uses and new city blocks will be the creation of a public realm that builds a district of distinct and diverse open spaces and places.

As South Boston in the 19th century served the need to accommodate the population growth and emerging industries from Boston's original Shawmut peninsula, today history repeats itself. This new 21st century district of South Boston will serve Boston's growing need for more housing. Physical growth will be purposely shaped with the ultimate goal of creating a vibrant district with walkable streets, middle-income housing, affordable commercial space for diverse businesses, and great open space.

Figure 12. Aerial image of 144 acre study area boundary



WORKSHOPS SOUTCOMES



A NEW APPROACH TO COMMUNITY ENGAGEMENT

The planning process was initiated in July 2015 with the community and a twenty-two member Advisory Group composed of residents, business owners, property owners, and various stakeholders and advocates.

Compared to previous planning processes, this one marked a more interactive and iterative way for the BRA and other City departments to engage with the community as the Plan evolved. Community gatherings took the format of a workshop, tour, or open session designed to encourage learning from each other and the sharing of best practices and trends.

Each engagement with the community built upon the work done previously whether it was an open house, tour or workshop event. Along with the community engagement process, City staff participated in public events and ongoing interdepartmental working group meetings facilitated by the BRA.

The following pages take the reader through the public engagement topics, workshop activities, and the outcomes that emerged over the course of a year.



Figure 13. Opposite: Walking tour of study area (see p.30 for more information)

TALK TO US Open House

The planning initiative kicked off with an open house hosted by the BRA. Information was available about the PLAN Initiative's goals and objectives, profiles of the study area's geography, households, businesses, and mobility infrastructure. Each topic station was staffed by members of the interdepartmental working group. Residents were asked to share their ideas on comment boards asking "What do you care about?", "Where do you live, work or visit?" "How do you get around?" "What is your vision?"

More than 150 residents, business and property owners, various stakeholders, advocates, and visitors provided hundreds of comments, questions, and ideas. Those unable to attend were encouraged to weigh in by submitting comments on-line to the Initiative's website, bit.ly/plandotave




Figure 15. More than 150 residents, business and property owners, advocates, and visitors attended the Open House.




Figure 14. Community member answering "How do you get around?" question at the Open House

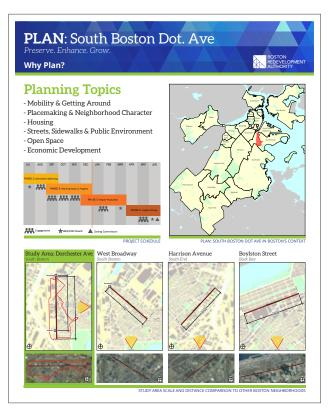


Figure 16. Residents shared their ideas on "What do you care about?", "Where do you live, work or visit?" "How do you get around?" "What is your vision?"

Draft 06.08.16

WORKSHOPS & OUTCOMES





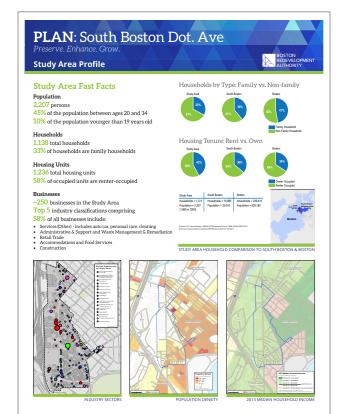
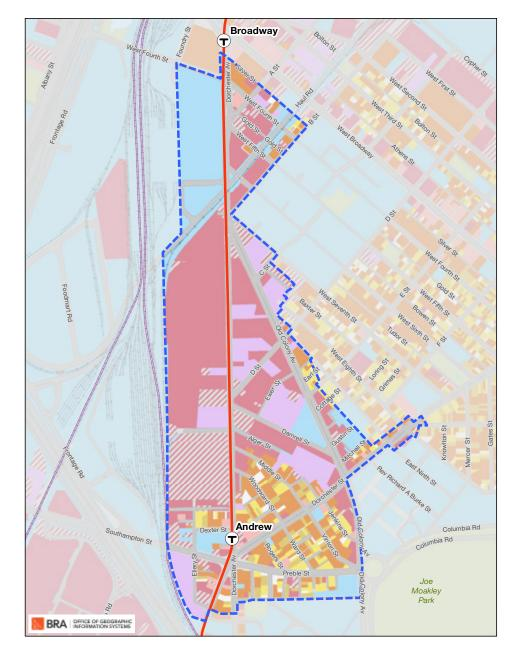




Figure 17. Above: select information and feedback boards presented by the BRA at the Open House



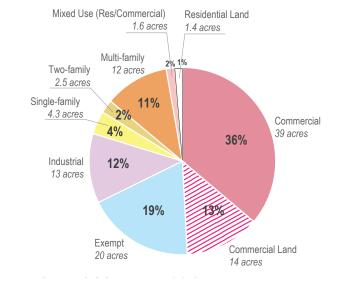


Figure 18. Above: land use map of Plan: So Boston study area Source: City of Boston Assessing Department FY 2015

Draft 06.08.16

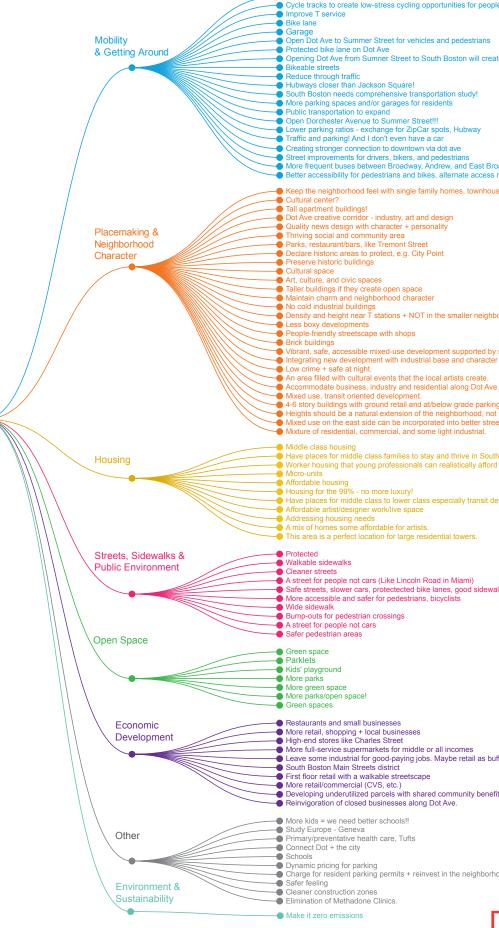
WORKSHOPS & OUTCOMES

TALK TO US Outcomes

Over 400 comments were gathered regarding what people cared about in the study area and their vision for the future. More than half the comments focused on the subject matter including: mobility and getting around, the public environment, and placemaking. The following examples are representative of comments the team received:

- "Better accessibility for pedestrians and bikes; alternate access methods for auto travel to ease congested Dot. Ave"
- "Create stronger connection to downtown via Dot. Ave"
- "More trees for beauty and storm water management."
- "That it feel less grimy and less scary."
- "Quality of new design to have character and personality."
- "Density and height near T stations and NOT in the smaller neighborhoods."
- "People-friendly streetscape with shops."
- "Vibrant, safe, accessible mixed-use development supported by smart public transportation and biking options."

What is your vision for the future of the study area?



Bike path away from traffic Cycle tracks to create low-stress cycling opportunities for people of all ages

 Open Dot Ave to Summer Street for vehicles and pedestrians rotected bike lane on Dot Ave Opening Dot Ave from Sumner Street to South Boston will create major traffic in South Boston Hubways closer than Jackson Square!
 South Boston needs comprehensive transportation study! More parking spaces and/or garages for residents

Lower parking ratios - exchange for ZipCar spots, Hubway Traffic and parking! And I don't even have a car

Street improvements for drivers, bikers, and pedestrians

More frequent buses between Broadway, Andrew, and East Broadway during & outside rush hour, and weeke

- Better accessibility for pedestrians and bikes, alternate access methods for auto travel to ease congested Dot. Ave

- Keep the neighborhood feel with single family homes, townhouses, and three families

Declare historic areas to protect, e.g. City Point

- Density and height near T stations + NOT in the smaller neighborhoods

Vibrant, safe, accessible mixed-use development supported by smart public transportation and biking options.
 Integrating new development with industrial base and character

An area filled with cultural events that the local artists create.

- 4-6 story buildings with ground retail and at/below grade parking and mixed use.
 Heights should be a natural extension of the neighborhood, not an all-out assault.
 Mixed use on the east side can be incorporated into better streets that connect with Old Colony.

—● Middle class housing
—● Have places for middle class families to stay and thrive in South Boston • Worker housing that young professionals can realistically afford

- Have places for middle class to lower class especially transit development. more places for families
- A mix of homes some affordable for artists.
 This area is a perfect location for large residential towers.

 A street for people not cars (Like Lincoln Road in Miami) Safe streets, slower cars, protectected bike lanes, good sidewalks More accessible and safer for pedestrians, bicyclists

 More retail, shopping + local businesses
 High-end stores like Charles Street More full-service supermarkets for middle or all incomes Leave some industrial for good-paying jobs. Maybe retail as buffer zone — First floor retail with a walkable streetscape Developing underutilized parcels with shared community benefits Reinvigoration of closed businesses along Dot Ave

Primary/preventative health care, Tufts

Dynamic pricing for parking
 Charge for resident parking permits + reinvest in the neighborhood

WALK & BIKE WITH US Study Area Tours

September 14, 2015

The BRA hosted walking and biking tours of the study area to continue the dialogue about priority issues for the planning initiative to address. More than fifty members of the public and a dozen BRA and City staff participated in the tours, sharing, comments, ideas, and questions. Participants were asked to consider four themes on the tour: mobility and connectivity, public realm and streetscape, land use and development, and community resiliency and sustainability.





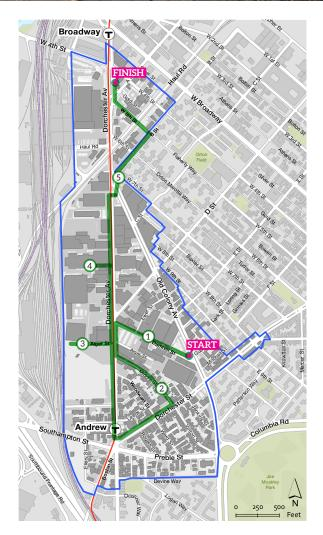


Figure 19. Over fifty members of the public and a dozen BRA and City staff participated in the walk and bike tours

Figure 20. Left: Walking tour guide

WALK & BIKE WITH US

Outcomes

Exploring the study area by foot and bicycle, participants assessed existing conditions and were asked to envision a future Dorchester Avenue and surrounding areas to the east and west of the avenue. The legacy of successive land uses were evident in a palimpsest of transportation infrastructure: rail lines developed for heavy industrial uses bisect today's vehicular and pedestrian networks. Residential development has begun to cluster at the MBTA transit stations, a process that is expected to only accelerate in the future. Tour participants were prompted to consider how a transportation network and land use pattern centered on how goods and services were delivered and distributed from the 19th through 20th centuries could be adapted and enhanced to serve future needs and land uses.

Community comments included:

- "More connecting streets and a possible new grid pattern need to be looked at carefully to allow traffic to flow through area and for pedestrians."
- *"I would like to see some of the industrial character of the avenue preserved."*
- "If the area changes to mixed use, where will the commercial/ industrial businesses relocate to?"
- "Dot Ave industrial days are behind them...Dot Ave should be mixed use – housing (preferably work force), commercial (possibly light industrial – that would include a storefront for more foot traffic), and retail."
- "Streetscape plan needed."
- "Open space...if mixed use project are built, open space needs to be part of overall vision."

COMMUNITY COMMENTS
walk to prevent sound from route 93
more affordable housing - ownership & rental
population impact
I would also like to see some of the industrial character of the avenue preserved. S
coolhousing (lofts?!), or retail as we saw when we visited GrandTen Distillery and F
preserve it when at all possible.
ADA
If the area changes to mixed use, where will the commercial / industrial businesses
these companies produce jobs and services for the City of Boston as a whole. I unc
space for new companies. We don't want to see these companies leave Boston.
Height restrictions - no more than 6 stories
What kinds of commercial , office uses , R& D and retail will be allowed in this area
Workforce housing is very important , however this area should also look closely at
End. If FAR and height is increased in this area, and in turn developers would give a
community based or cultural spaces.
Any project that has filed a letter of intent should wait till the planning and zoning h
place during the planing and rezoning of Andrews Sq. There are many examples of BRA and the City to wait till the planning and rezoning was completed; for example
These 2 areas have undergone a tremendous growth area and good projects have l
Housing with reduced parking ratios
one story buildings - NO
more retail
parking garage? no more ground floor single-car garages (curb cuts on main street)
connect the pockets of retail
Dot Ave industrial days are behind them. As folks saw from the tour there are a lot
been burned out for several years). I believe Dot Ave should be mixed use – housi
that would include a storefront for more foot traffic) and retail.
If the area changes to mixed use, where will the commercial / industrial businesses
these companies produce jobs and services for the City of Boston as a whole. I unc
space for new companies. We don't want to see these companies leave Boston.
bike lanes
need more acess for roads to get to X-way without Dot. Av. included
Andrew Square pedestrian Xing
Move Hubways off street
Auto ramps should meet pedestrian codes for travel
bike lanes improved
There needs to be a build out of % footage for the next 20-30 years related to Tran Article 80 project is not going to give the data for the capacity of sq footage that can
Transporation firm to do a build out. Especially with interest in Widett Circle, the ex
Seaport area , congestion of Dot Ave, and the current conditions of Andrew Sq.
More connecting streets and a possible new grid pattern needs to be looked at care
There are many Article 80 projects in the works and also some developers have file
connecting roadways built as part of the projects ?
The Haul road needs to be opened more for residential traffic .
Look at Track 61 rail for future connections
Bike infrastructure!
through connections to the south end?
reconnect Dot Ave.
connect better to Harbor Way (path?)
Improve #9 bus route, the turn into Broadway Station TRAFFIC – during the weekdays Dorchester Ave is a traffic nightmare. I'm sure BTD
by creating new roads. With all the room near the railroad tracks, in the back, there
the haul road and take the burden off of Dot Ave. I have great faith in BTD and look
to South Station.
BIKES – although we welcome Hubway to the square, the bike rakes should be place
The current bike rack on Dot Ave should be moved to Andrew Station. We have a
Moving forward, I believe Hubway should work with the local neighborhood associa
ADA
widen sidewalks
plant trees
please preserve mature trees!!
public realm- setbacks for all NEW development (i.e. planters)
trees
wider sidewalks
make sidewalk repairs
Andrew Station trash issues
wider sidewalks
wider sidewalks - handicap ramps @ sidewalk ends
More public green spaces
Open space needs to be looked at in the study area. If mixed use projects are being
Streetscape plan need to be part of the study area. How wide are the sidewalks, cor
wider sidewalks should be looked at so outdoor dining and other uses can be accor
Dot Ave beautiful complete street entrance to boston with sysletrack more big parcels - opportunity for larger parks
parks - large and small
view corridors - downtown
trees
pocket parks!
Any new development should be set back to widen sidewalks - possibly making wa
for trees and foot traffic. There is not a tree on Dorchester Ave. from Andrew Static

	THEME
ome of the warehouses are in good condition and could be pretty Peter Welch's Gym. Boston is proud of its history, and we should	Community Resliniency & Sustainability
relocate to ? There needs to be a plan for these companies since derstand that Newmarket has a very low % percentage of available	
New uses for green companies, start ups etc should be studied. the zoning that was done for Harrison Albany area in the South also give space for start ups companies , start up retailers that are	
has give spect of solic opp comparise) solic opp reduces that are has been completed. Maybe this area should have an IPOD put in f planning and rezoning area were developers were told by the the Fenway area and Harrsion / Albany area in the South End. been built respecting the new planning and zoning.	Land Use & Development
of vacant, run-down buildings (including the fish place that had	
ng (preferably work force), commercial (possibly light industrial – relocate to ? There needs to be a plan for these companies since Jerstand that Newmarket has a very low % percentage of available	
sporation capacity. Just using Transporation analysis from other be build out. The City of Boston /BRA needs to hire a pansion of South Bay Mall , the congestion and at times gridlock in efully to allow traffic to flow through the area and for pedestrians.	
d letters of intent.Can some of these projects have new	Mobility & Connectivity
will be looking at ways to relieve some of the traffic from Dot Ave a is the possibility of constructing a major road that could link to a forward to their ideas. I also think Dot. Ave should be opened up	
ed somewhere that they do not take away from existing parking. sked that this be done since they installed it several years ago. ations to identify areas for the racks.	
built, open space needs to be part of the overall vision. mmercial parking, meter parking, bike lanes etc. In some areas,	Public Realm & Streetscape
nplished.	
y for some café type restaurants – but more importantly to allow on until you get to FW Webb (which is quite a way down the road).	
Draft	06.08.16

IMAGINE WITH US Visioning Workshop

October 1, 2015

Open House and Walk/Bike tours. (See "Talk to Us" on page 28 and "

Figure 21. Opposite: Participants prioritizing shared "values" in small groups of 8-10 people



	Open Space	Mol
	Provide Quality Open Space	Provide More Parking
Hou	Placer Neighborhd	
Provide More Residential Uses	Create More Live/Work Opportunities	Create More Amenities (restaurants, pharmacy, grocery etc.)
	Economic D	evelopment
	Preserve	Increase

Preserve	Increase
Some	Social
Industrial	Equity
Uses	(Creating jobs and sup porting education and workforce developmer to broaden economic opportunity.)



Figure 22. Opposite: Thematically organized value statements were based on comments collected from Open House and Walk & Bike Tours

bility & Getting Around

Reduce Traffic Congestion

Improve Public Transit

making & ood Character

Provide More Cultural & Civic Uses

Environment & Sustainability

Improve Climate Resilience

Streets, Sidewalks & Public Environment

Build Walkable Sidewalks & Bikeable Streets

Other

Additional

Priority

Create More Streets & Blocks

IMAGINE WITH US

Outcomes

The eight vision statements crafted in this exercise are included on this page spread. The following key values and priorities emerged:

A walkable neighborhood with improved public transportation

- Walkable sidewalks and bikeable streets
- Less traffic congestion
- Cycling opportunities for people of all ages

A neighborhood with amenities

- Retail and other services
- Civic/Cultural/Art spaces
- New and varied open spaces

A diversity of housing types

- Live/work opportunities
- Tall apartment buildings
- Smaller housing units preserving existing character

DRAFT VISION #1

The group's key priorities centered around open space and building a walkable/ bikeable street network. These two were prioritized because if not incorporated at the outset (especially street network), these improvements would be difficult to incorporate later

Improved amenities, transit and cultural & civic spaces must also be incorporated into any zoning incentives offered to developers.

DRAFT VISION #2

To create an economically and environmentally sustainable, transit-oriented neighborhood with a diversity of housing options, 21st century live-work-play uses, and access to quality open space, job opportunities, and cultural amenities.

DRAFT VISION #3

South Boston will be an area that provides more residential uses, including families with middle income, to live and work that also is walkable with less traffic congestion, more public transit and preserve existing jobs especially in industrial corridor.

DRAFT VISION #4

- Incorporate open public space into all future developments.
- Reduce traffic congestion through a combination of methods including walkable space, bike lanes, public transportation and new connections.
- Allow for the creation of neighborhood amenities like groceries and retail shops (and restaurants).
- Preserve and redefine future opportunities like high tech and light manufacturing.

DRAFT VISION #5

Develop a comprehensive framework for:

- Viable industry that is focused with service along the rail edges / 93
- New neighborhood amenities along Dot Ave
- Larger consolidated open spaces funded by community benefits agreements with developers
- Separate and protected bikeway along the rail edge / 93 or raised along Dot Ave.
- Improved transit connections along D Street to the Seaport.

providing should be improved well as mo bikeable s feels stror this vision the existin adjacent to Avenue, no taller build located ald especially Dot Ave. T this vision street sho Downtown South Stat ground flo

36 PLAN: South Boston Dorchester Avenue | Planning Report

DRAFT VISION #6

eighborhood that the importance ctioning tion, while more parking. This achieved through oublic transit, as re walkable and reets. This group gly that to achieve while protecting g neighborhood o Old Colony ew growth and ings should be ong Dot Ave, on the west side of o further support of Dot Ave, this ald be open to a adjacent to ion, and filled with or amenities and e uses. Industrial hoose to remain is transition supported.

DRAFT VISION #7

Synthesize existing positive uses with future high density, mixed use development that fosters community and culture.

- Create more amenities!
- Provide more residential uses!
- Improve public transit!
- Provide more cultural & civic spaces!
- Provide quality, walkable, open space!

DRAFT VISION #8

We want this neighborhood to grow, improve the quality of life for everyone, and enhance the rest of South Boston by:

- 1. Improving public transit
- 2. Building walkable sidewalk and bikeable streets
- 3. Reducing traffic and congestion
- 4. Creating more amenities, and
- 5. Providing more cultural & civic spaces

Draft 06.08.16

WORKSHOPS & OUTCOMES

PLAN WITH US Streets & Blocks, Land Use Workshop

October 26, 2015

conceptual new street and open space networks. With planning attendees discussed and altered a conceptual street network.

The street and open space network as presented was located on

In addition, participants used colored poker chip game pieces to

Figure 23. Participants used colored chip game pieces to negotiate the best locations and level of intensity for future land uses



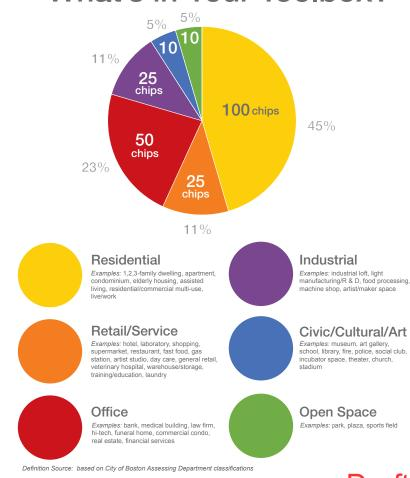


Figure 24. Colored "poker chip" represented residential, commercial, retail, civic/ cultural/art, industrial and open space uses.

What's in Your Toolbox?

45%

Open Space Examples: park, plaza, sports field

Draft 06.08.16

RKSHOPS ହ OUTCOMES

39



Figure 26. Participants used colored chip game pieces to negotiate the best locations and level of intensity for future land uses






Figure 27. Group land use proposal from Table 1



Figure 29. Group land use proposal from Table 3



Figure 28. Analysis of land use proposal from Table 1



Figure 30. Analysis of land use proposal from Table 3

WORKSHOPS & OUTCOMES



Figure 31. Current study area street network



Figure 33. Open space concept 1: central open space



Figure 32. Early concept for potential street network



Figure 34. Open space concept 2: linear open space



Figure 35. Proposed transit and roadway connections

WORKSHOPS & OUTCOMES

PLAN WITH US

Outcomes

Streets & Blocks

The community discussed the conceptual street network expansion and agreed that even though it is on privately owned land the network was essential to provide capacity and connectivity for future uses, make connections to areas outside the study area, and break down scale for improved urban design and walkability. The community proposed adjusting connection to South Boston Bypass/Haul Road. It was also noted that additional breaking up of blocks to provide interior connections would be necessary over time.

Land Uses

The community recommended an increase in residential uses across the study area, with a distribution of large open space uses west of Dorchester Avenue. Such a pattern could create north and south gateways through a higher density and concentration of uses, with a hierarchy of ground floor amenities and retail along mixed-use corridors, and industrial uses distributed along the tracks.



Figure 36. Conceptual diagrams illustrating community's recommendation for distribution of land uses.



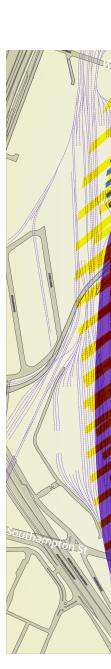





Figure 37. Conceptual diagram illustrating recommendations for north and south gateways, a hierarchy of ground floor amenities and retail along mixed-use corridors, and industrial uses distributed along the tracks

DESIGN WITH US Height & Density, Open Space Workshop *November 17*, 2015



members weigh in on



Figure 39. Conceptual zoning envelopes for "stepped" height and density distribution

Open Space Concepts



Figure 40. Conceptual diagram of "linear" open space

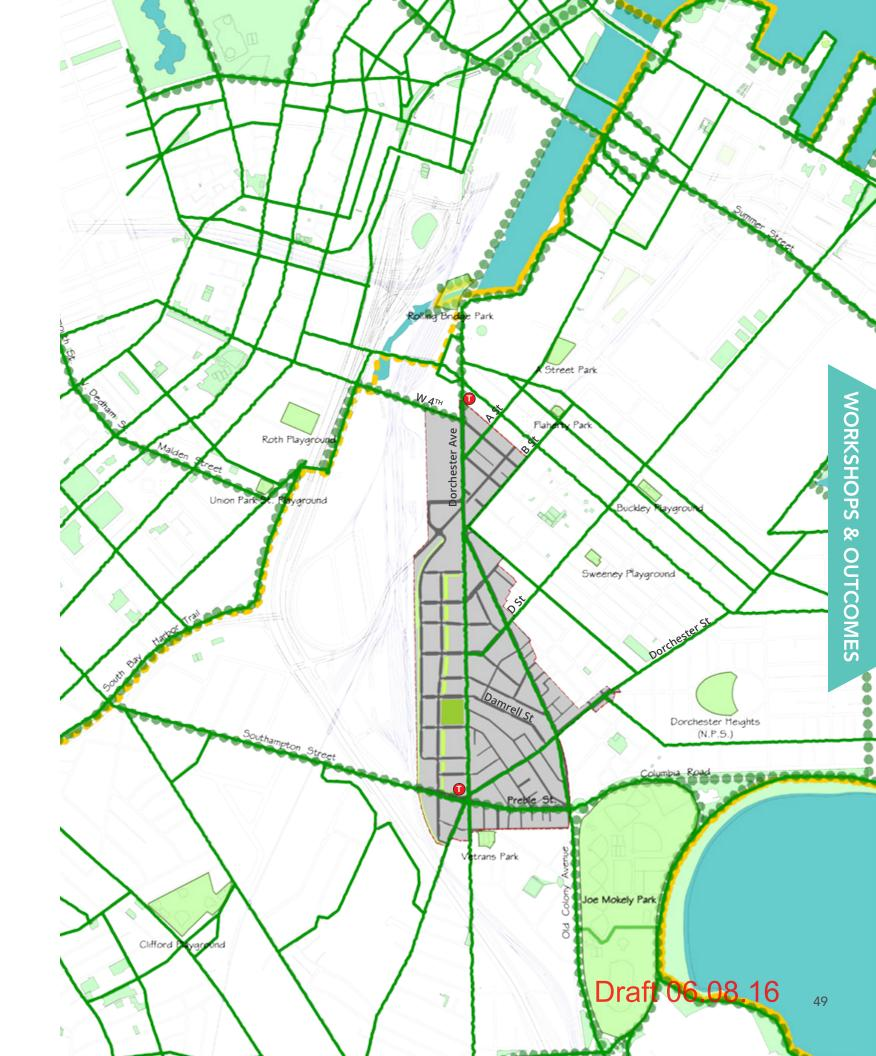
EAN South Boston Dot. Ave

Open Syace - Concept 2





Figure 42. Conceptual diagram of "neighborhood" open space



Height Concepts

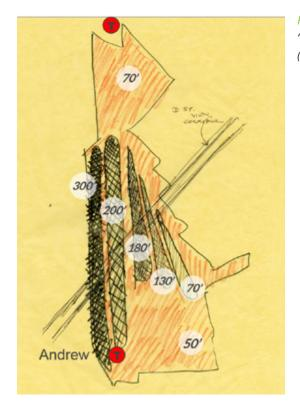
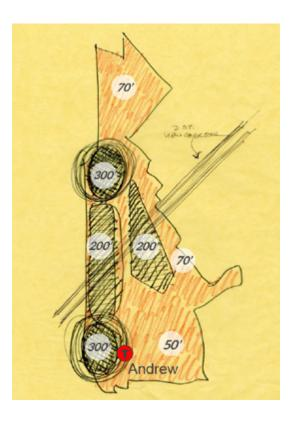


Figure 43. Two height density concepts -"Stepped" concept (top) and "Barbell" concept (bottom)

> *Figure 44. Opposite: Two height* density concepts - "Stepped" concept (top) and "Barbell" concept (bottom)







DESIGN WITH US Outcomes - Height

Participants assessed multiple options for open space, height, and density. In doing so, the community was able to analyze the pros and cons of each concept, and improve conceptual plans by combining the best elements from each iteration.

In the height and density discussion, participants discussed the pros and cons of the "Stepped" height building concept, with taller buildings clustered along the rail corridor, versus the "Barbell" concept, with concentrations of higher buildings at the North and South ends of the study area. A preferred hybrid concept emerged from these discussions. It was noted that this concept would decrease the sense of a "wall" along the tracks by pushing more height to the east of Dorchester Avenue. Community members noted this would allow for the benefits of new development and investment to accrue to a larger neighborhood area.

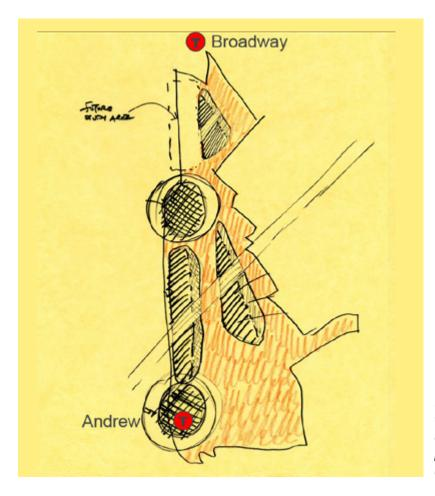


Figure 45. "Hybrid" concept would decrease the sense of a "wall" along the tracks by pushing more height to the east of Dorchester Avenue.

"Stepped" Concept Exercise

TABLE	PROS
1	 Makes the city look more organized View corridor Blends into neighborhood More @ 300' = more benefits
5	Height/impacts are further from neighborhood
6	• Acts as a sound barrier
7	 Wide sidewalks Set-backs from the neighborhood are welcome Stepping up is nice and less massive the barbell concept
8	

Barbell Concept Exercise

TABLE	PROS	CONS
1	 View corridor More amenities closer to residents More transit access 	 Northern density isn't near station Stations underneath make foundations expensive Parcel assembly is very difficult
2	 Height is dispersed, have views More separation between high elements 	
3	 Density closer to T More aesthetically interesting 	 Big height close to Andrew Square existing residential
4		 Northern end with Cabot Yard doesn't really fly if the publicly owned MBTA site doesn't get redeveloped
5	 Walkability T.O.D. (Transit Oriented Development) Allows for more light into the center of the study area 	 Too tall in Old Colony Ave. triangle Cabot Yard, what is possible here? Height could be added there.
6	 Different than Seaport because it has unique corridor, height variation Gives opportunity to have parks in the middle 	• 200' (triangle) might be too much of a shadow for residents who live in the existing residential
7	 21st century industrial near haul road is a great idea Height is good as long as we get amenities 	• Why Cabot Yards are not included in the barbell concept, they are so close to Broadway. Move barbell closer to Broadway
8	 Makes more sense to have concentrate development by T Development should be mixed-use 	

	CONS
	• Pushes benefits away from neighborhood
	 Shading from the west Large wall along the western side of the study area
	• Pushes benefits away from neighborhood
e than	 Pushes benefits away from neighborhood Danger of creating a wall of similar looking architecture
	 If greater height means more affordable housing by railroad tracks, would placing affordable housing next to the tracks be desirable? Heights compromise quality of open space better to concentrate heights around T

DESIGN WITH US

Outcomes - Open Space

A key outcome of the open space discussion was an expression of the community's desire to augment both the linear and the neighborhood open space concepts with a large central open space. This larger open space would allow for a different kind of gathering spot for both active and passive uses.



"Linear" Open Space Concept Exercise

TABLE	PROS	CONS
1	 If it were residential, nice to use/look at High proximity Continuous activity 	
2	 Can have tot lot hybrid, like Clarendon Street Play Lot in Back Bay Can create path to look at downtown 	
3	 More pedestrian friendly (for walking) Lends more to retail strip w/shops Better for walking/dog walking 	
4		• Sun/shadows, limits what side of street gets parks
5	 Corridor park offers good opportunities for walking 	 Boulevard style new streets will offer better walking, open space would be better spent as larger parks
6	 Might get more use by the wider community, not just surrounding residents Better to have one big park Don't want just broken up small spaces 	• Might not be linear if developers choose not to develop their segment; since there is not a single coordinated entity developing the park
7	• Enjoyable to walk/bike along the linear park	 Doesn't connect to anything Can take a generation to complete
8	 Group likes the connectivity that the linear parks would create. Retail spilling out into the linear open space would be a desirable feature. 	• Very formal; less opportunity for informal recreation

"Neighborhood" Open Space Concept Exercise

TABLE	PROS	CONS
1	 Opportunity for different types of parks (romantic, active, skate-parks) More exciting, more variety 	• No 'continuous activity' i.e. walking/running
2	Can have varietyPeople can gather, hang out near home	
3	 Allows more opportunity to assemble more of a destination Allows opportunity to close roads for pedestrians – festivals/community gatherings 	• Bisected by roads
4	 Neighborhood Concept allows for two sided placemaking – along new street parallel to Dot Ave 	
5	• Need to combine some small parks to offer better mix of scales	Some parks not large enoughLarger parks
6	 Would create multi-dimensional street, break it up Will work if there are at least one or two spaces that are big enough 	 Difficult to maintain Doesn't create legitimate large, usable recreational space Mainly only used by nearby residents
7	 You get it faster – as development will be phased 	 Will small parks feel private and not open to the general neighborhood?
8	 Parks in the middle of the blocks would be better for kids because there would be more space. Lends itself better to creating a unique identity for each park 	Should place parks mid-block to make parks more useable and accessible

Figure 46. "Hybrid" open space concept

WHAT WE HEARD Recap & Dialogue Session

December 14, 2015

The focus of this workshop was a recap of the planning process entitled, "What We Heard". At this workshop, planning team staff shared the vision and priorities that had begun to emerge: a walkable neighborhood with improved public transportation, a neighborhood with amenities, and a diversity of housing types. The workshop's agenda also included refinements to concepts presented in earlier workshops for streets and blocks, open space, land use, building height, and density.

BRA staff reviewed the analyses conducted by the City's interdepartmental working group, covering topics including: impacts of the updated Inclusionary Development Policy (IDP), lot coverage, open space, development costs and public benefits. A group table exercise followed. Participants were asked to prioritize public benefits identified in previous workshops, in order to perform an economic feasibility analysis of future development.



Household Size	70% AMI	80% AMI	100% AMI	120% AMI
1	\$48,100	\$54,950	\$68,700	\$82,450
2	\$54,950	\$62,800	\$78,500	\$94,200
3	\$61,850	\$70,650	\$88,300	\$105,950
4	\$68,700	\$78,500	\$98,100	\$117,750
5	\$74,200	\$84,800	\$105,950	\$127,150

Figure 47. Income Limits (2016), Units Created Through Inclusionary Development and Density Bonuses

INCOME	Max Affordable Rent (at 35% of Income)	Max Affordable Purchase Price (using conventional financing)*
\$125,00	\$3,646	\$550,000
\$80,000	\$2,333	\$371,000
\$60,000	\$1,750	\$268,000
\$40,000	\$1,167	\$165,000
\$20,000	\$583	n/a

Figure 48. Households are considered cost-burdened if they are spending more than 35% of their pre-tax income on housing. *Purchase prices are estimates, as varying, interest rates, insurance costs, condo fees, other debts, and the down payment amount can all change the amount affordable.

	Maximum Rents		Maximum Sales Prices		
Bedrooms	70% AMI	100% AMI	80% AMI	100% AMI	120% AMI
Studio	\$1,065	\$1,521	\$141,800	\$191,300	\$236,000
One-Bedroom	\$1,242	\$1,774	\$175,900	\$228,500	\$280,800
Two-Bedroom	\$1,419	\$2,027	\$206,100	\$265,800	\$325,500
Three-Bedroom	\$1,597	\$2,281	\$236,000	\$303,100	\$370,200

Figure 49. Maximum Sales Prices and Monthly Rents (2016). Units Created Through Inclusionary Development and Density Bonuses

WHAT WE HEARD

Outcomes

The community prioritized potential public benefits desired in the future build-out of the study area. Asked to select the top three from a list of seven previously discussed in the Design Workshop, the top benefits identified were:

- Public open space .
- Middle income housing
- Civic/cultural/art space

Others were:

- Affordable neighborhood retail/amenities •
- Affordable commercial space •
- New 21st century industrial space for artist/entrepreneurs
- Highly energy efficient buildings



Figure 50. Community members discuss priorities for the plan

- Create public open space
- Create middle income housing
- Create affordable civic/cultural/art space
- Create affordable neighborhood retail/amenities
- Create affordable commercial space
- Create new 21st century industrial space for artists/ entrepreneurs
- Create highly energy efficient buildings



Figure 51. Diagram of density bonus concept

Draft 06.08.16

59

DRAFT WITH US Placemaking and Mobility Workshop

January 27, 2016

The focus of this workshop was the future character of the study area, and ideas for an active, people-centric "complete district" where resident, business, and visitor needs for work, living, gathering, recreation, and health can be met. The planning team presented strategies for creative, high quality public spaces. Participants were asked, through two table exercises, to discuss the placemaking character in the study area looking at various streets typologies (existing and proposed) along with two different types of open space, a "linear open space" and a "large open space"

Additional components of the workshop included a review of mobility goals and strategies by staff from the Boston Transportation Department, and an analysis of cost trade-offs testing conducted by the planning team. Participants were asked to discuss and distribute public benefits previously prioritized from the December workshop and create a pie chart showing distributing public benefits. An illustrative example was provided as a guide to indicate how much of each benefit would be created in reciprocity for a bonus density being exercised on a one acre parcel of land.



Figure 52. Above: Participants discuss and distribute public benefits previously prioritized from the December Recap & Dialogue workshop



Figure 53. Participants discuss the placemaking and corridor character in the study area

Draft 06.08.16

61



Figure 54. Boston Complete Streets Guidelines for Neighborhood Main Street



Figure 55. Conceptual drawing of future Old Colony Ave corridor


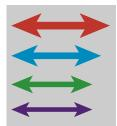


Figure 56. Existing view of Old Colony Ave



Figure 58. District scale corridor character diagram



Retail Corridor Neighborhood Corridor Green Corridor Industrial Corridor



Figure 57. Open space network and connectivity diagram

ILLUSTRATIVE EXAMPLE BONUS FAR 5 DEVELOPMENT FAR = 7

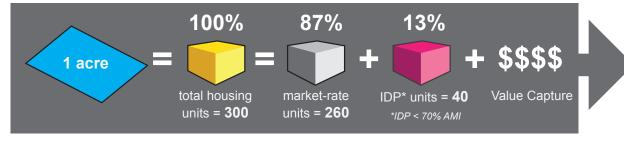


Figure 59. Illustrative example of value capture from density bonus on 1 acre development

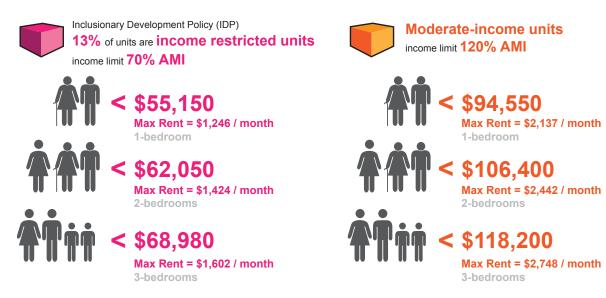
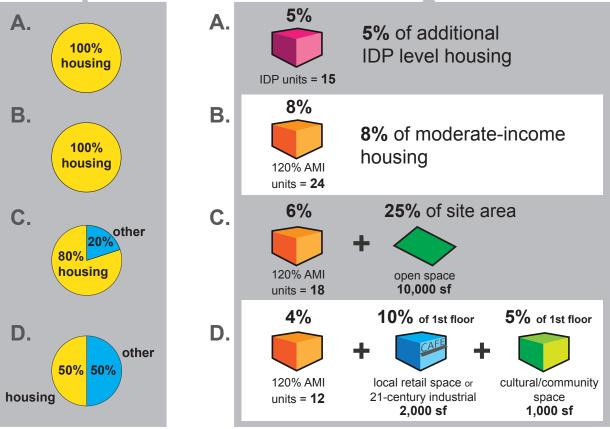


Figure 60. Definitions of income limits for Inclusionary Development Policy (IDP) and middle-income at 120% area median income (AMI)

ALLOCATION OF VALUE CAPTURE TO BENEFITS



Public Benefits TESTING: Value & Cost

Value Created

Land Use Development Density Building Heights Site Attributes Market Conditions



ILLUSTRATIVE EXAMPLES FOR VALUE CAPTURE DISTRIBUTION

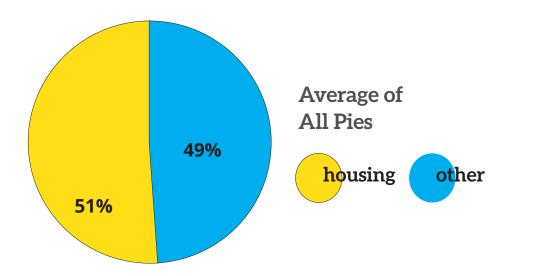
Costs to Development

Significant new affordable (middle income) housing. New open space New streets and sidewalks *New civic and cultural space* Affordable 21st century low impact manufacturing/ start ups New affordable local retail Green Buildings/LEED gold or higher

DRAFT WITH US

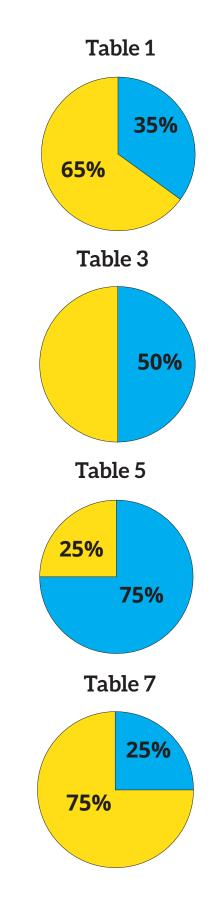
Outcomes

Benefit Distribution: discussions were held at eight tables. Public benefit distribution pies were averaged and the percentage results were 51% for housing benefits and 49% for other benefits, including open space, civic/cultural/art space, local retail space, and/or 21st century industrial.



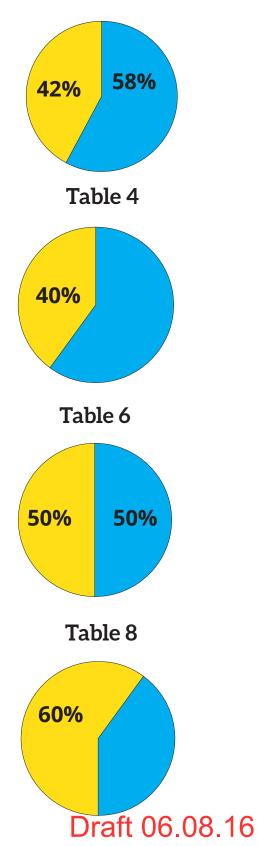


Benefits Distribution Summary









WORKSHOPS & OUTCOMES

DRAFT WITH US Outcomes

Street Character

Community members expressed a preference for Old Colony Avenue to be more than a through street – "It connects between the old and new emerging neighborhood. Some type of retail/ open space for Old Colony should be created in pockets to create good connections between neighborhoods."

For the "new street", the community would like the ability to have it closed off for weekend festivals, and for it to serve as a linear open space corridor during the week. Dorchester Avenue is seen as the amenities/retail corridor. The "service street" is the "back of office" corridor for accessing buildings and businesses but it also provides an opportunity for a continuous walk/bike corridor along the tracks.

Open Space Character

In addition to the concept of a linear open space system along "Ellery Street (New)", there was agreement that a large open space should be created. This open space would be designed to accommodate multiple users and functions. State Street Park on A Street was cited as a favorable precedent.



1A. Active Open Space Concept



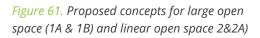
1B. Passive Open Space Concept



2. New Street: "Green Corridor"



2A. New Street: "Green Corridor" Temporary Street Closure





DISCUSS WITH US Mobility Workshop

February 23, 2016

This workshop focused on getting around: both in the study area, and beyond. The presentation included demographic and density analyses and buildout projections for the study area. BRA and Boston Transportation Department staff also described trends in city living and mobility over the past 15 years and glimpses of what to expect in future years. The mobility exercise asked participants to describe and illustrate how they get around the study area and beyond, what connections need to be strengthened, and what connections need to be created. In addition, participants were asked to analyze and prioritize twenty mobility strategies.





Figure 62. Participants illustrate how they get around the study area and beyond, what connections need to be strengthened, and what connections need to be created

WORKSHOPS & OUTCOMES

DISCUSS WITH US

Outcomes

Community members noted that the study area is on the MBTA red line with strong north/south connections, but identified the need to create and improve connections to other areas east and west (by multiple transportation modes, including foot, bike, bus, car, and wheels of all kinds).

Participants prioritized top five mobility strategies out of 23 reviewed:

- 1. Bus Service to the South Boston Waterfront
- 2. Improvements to the MBTA Red Line to allow more service
- 3. Train service to the South Boston Waterfront, South End, and Back Bay on Track 61
- 4. Lower minimum off-street parking requirements, as a vehicle trip reduction strategy
- Bike network possible long term plan for Old Colony Avenue, Dorchester Avenue, Boston, Dorchester Preble, D and Southampton streets; (tied with)
- 6. Cycle Track possible short term plan for Old Colony Ave from Dorchester Avenue to Moakley Park

PRIORITY	STRATEGY	CHANGE	DIFFICULTY
1	Bus service to South Boston Waterfront	Highest change	Small difficulty
2	Improve the Red Line to allow more service	Highest change	Highest difficulty
3	Train service to South Boston Waterfront, South End, and Back Bay on Track 61	Highest change	Highest difficulty
4	Lower minimum parking requirements for vehicle trip reduction strategies	Small change	Small difficulty
5	Bike network – possible long term plan for Old Colony, Dorchester Ave, Boston Street, Dorchester Street, Preble Street, Southampton Street, Dorchester Ave and D Street.	Large change	Large difficulty
5	Cycle Track – possible short term plan for Old Colony from Dorchester Avenue to Moakley Park.	Large change	Least difficulty

Figure 63. Visualization of participant comments on desired transit connections



Figure 64. Visualization of participant comments on desired pedestrian connections



Figure 65. Visualization of participant comments on desired bicycle connections







REVIEW WITH US Draft Plan Session

April 5, 2016

This event presented Draft Plan Elements and Emerging Recommendations. The community was able to review, clarify and discuss elements of the strategic plan and its framework as it has evolved. It was noted by the planning team that specifics on some Plan elements continue to be reviewed with the City's interdepartmental working group.

Interactive stations with visual boards were set up within the meeting space. BRA and City staff had the opportunity to have more detailed conversations with the community members about specific physical elements of the framework.

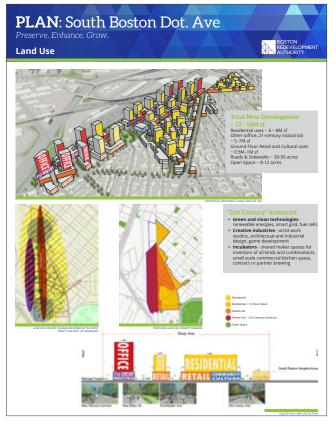
Community members reviewed and commented on emerging plan recommendations for:

- Mobility and Connectivity
- Land Use
- Open Space
- Height and Density
- Placemaking and Neighborhood Character





Figure 66. Examples of information boards presented to the community for discussion



REVIEW WITH US Open House - Presentation of Plan

about participants' vision, what was important to them, and how they got around the study area and beyond given where they live,

chance to review and comment on the draft Plan as well as continue

- Land Use

- Placemaking & Street Character

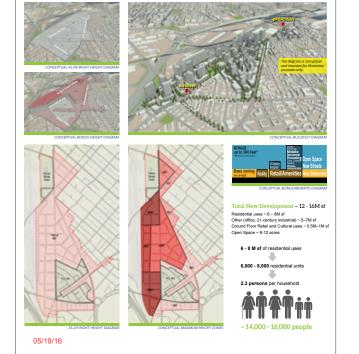
Figure 67. Open house provided an opportunity for community members to view draft plan recommendations and provide feedback on the draft Plan





Figure 68. Examples of information boards presented to the community for discussion

Draft 06.08.16



PLAN: South Boston Dot. Ave

Height and Density

& OUTCOMES

REDEVELO



GOALS & OBJECTIVES

The Plan framework ensures that the goals and objectives which emerged from the planning process are reflected in the future development of the study area. It lays a road map for a wellconnected, well-designed, 21st century people-centric place. The framework establishes several elements that will guide future development projects. It includes an Illustrative Plan that shows the desired network of new streets and open spaces to improve connectivity and to unlock development potential in the study area. The Plan framework further outlines a diverse mix of future land uses and public amenities, guidelines for corridor character, and sustainability requirements that are reflective of community's vision for a 21st century complete neighborhood.

To manage the impacts of greater density, and achieve a unique character for the study area, the recommendations put forth in this document for lot coverage, setbacks, building height, and other urban design guidelines shall be incorporated into future zoning for the study area.

The planning goals addressed in this framework are as follows:

- A new, urban, 21st century mixed-use district in Boston.
- A network of new streets, blocks and open spaces forming the framework of a new district.
- Significant new housing at variety of price points and rental rates that also relieves market pressures on older housing stock.
- Planning and zoning tools to implement a coordinated, integrated new district consistent with the vision established by the public process documented by this plan.
- Zoning that provides predictable baseline development entitlements.
- Explicit requirements for the provision of public benefits in exchange for bonus floor area ratio (FAR) and height zoning.

Figure 69. Opposite: Illustrative Site Plan of conceptual future built-out, streets and open space



Draft 06.08.16

FRAMEWORK

LAND USE & OPEN SPACE GOAL

Create a vibrant place with a dense mix of uses, retail and neighborhood amenities at the street level, and a robust network of open spaces that accommodates a 21st century lifestyle.

OVERVIEW

In recent years, the study area has seen increased development pressure as industrial and commercial uses have decreased in intensity or relocated, while the need for affordable middle income housing has increased in the City and in this neighborhood, specifically. The principal component of the future development is envisioned to be residential use that will comprise roughly 50% of new development. The vision also calls for a mix of commercial, office, research and laboratory, 21st century industrial, and civic and cultural uses that would build up a vital urban environment and provide opportunities to create a complete district for the residents to live, work, and play.

The recent market shift in land use from industrial and commercial uses toward residential development was the primary catalyst for undertaking the planning process. The neighborhood civic associations within the study area requested assistance in looking at the larger development opportunities and not just individual project review. This Plan, as informed by the community process, described in earlier sections, seeks to guide this transition in a manner that simultaneously:

- Preserves existing jobs allowing industrial and commercial businesses to remain and thrive; as well as preserving existing neighborhood housing.
- Creates opportunity to enhance the industrial sector, through • the attraction of novel industrial endeavors, termed "21st century industrial uses".
- Channels market forces to allow the neighborhood to grow through new residential and commercial development, as well as open space to support those uses.

This approach moves us away from the 20th century zoning practice that promoted segregation of polluting uses (industrial and manufacturing) and clean uses (residential, retail and office). Today as the nature of urban employment is changing, there is less of a need to separate non-polluting, low-impact industrial and



Figure 70. Conceptual district scale build-out with a varied mix of uses

commercial uses from residential areas. This Plan aspires to be a model for development of a more compact, sustainable 21st century mixed-use district with a diverse mix of uses that facilitates a truly integrated live-work-play lifestyle.

RECOMMENDATIONS

Land Use Zones

The Plan effort represents a unique opportunity in contemporary Boston to craft a land use plan for the district. The following four use zones (Figure 71 on page 85) are delineated in a manner that is responsive to the context, and encourages uses that are reflective of the community vision for a walkable district with a robust network of open space and a diverse mix of uses. Working at this scale allowed members of the public and the planning team to conceive of a unique contextually-appropriate character for each of the four zones, with each zone making a distinct yet harmonious contribution to the district as a whole.

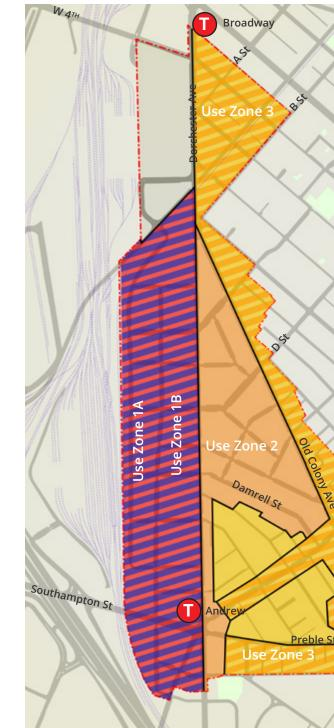
Use Zone 1A: West of Ellery Street (New)

A mixed-use neighborhood including, industrial uses, residential, commercial, cultural and entertainment uses. The vision for this zone is one of primarily residential towers on podiums that accommodate 21st century industrial uses. This a novel vision that emerged from the public process, in which the heights permitted for residential towers provide an economic tradeoff for the accommodation of compatible industrial uses in the podiums below.

Examples of 21st century industrial uses include enterprises focused on green and clean technologies, renewable energies, smart grid, fuel cells would be well-suited. Incubators, small scale commercial kitchen spaces, limited contract or partner brewing, shared maker spaces for inventors of all kinds would also be appropriate. Other, existing, industrial uses should continue to be accommodated and supported in the district.

Residential uses in this zone should be designed and marketed to co-exist along with 21st century industrial and other commercial uses. To activate the street, ground floor uses should be active with employment and retail activity. Residential uses should be above the ground floor level.

Commercial uses should include a mix of uses that promotes employment. Examples of appropriate office uses include: biomed, research and development, laboratory, creative





Use Zone 1A & 1B: Mixed Use + 21st Century Industrial

Use Zone 2: Residential + 1st Floor Retail FRAMEWORK

Figure 71. Land Use zone

diagram delineated in a

manner that is responsive to

the study area context, and encourages uses that are reflective of the community

vision for a walkable district

Use Zone 2: Residential + select 1st Floor Retail

Use Zone 4: Residential, existing H1-50

industry, architecture, industrial design, game development, and professional services.

Examples of appropriate cultural, entertainment and recreational uses include art galleries and other art related uses such as artist work studios, as well as theaters, performance halls, theater and other creative uses. Additionally, fitness center, bars with live entertainment, and restaurants, hotel and other hospitality uses are encouraged.

Healthcare uses envisioned for the area include animal hospitals and administrative hospital uses. Hospitals with inpatient services are not encouraged in this area.

Low environmental impact urban destination retail prototypes are encouraged in this zone. Neighborhood service uses such as shoe repair and dry cleaning and laundry services are also encouraged to locate in this area.

Free standing parking garages are strongly discouraged, except when they can be demonstrated to be shown to improve traffic, reduce pedestrian and bike conflicts with the automobile, and be architecturally compelling.

Use Zone 1B: East of Ellery Street (New)/West of Dorchester Avenue

While existing, industrial business should continue to be accommodated and supported in this district, new industrial uses are not to be allowed. In contrast to Use Zone 1A, the succinct the vision for this zone is one of primarily residential towers on podiums that accommodate cultural and civic uses on the East Side of Ellery Street, and contribute to a thriving commercial and retail corridor along Dorchester Avenue.

Residential uses in this zone are encouraged. Residential uses should generally not be allowed on the ground floor, but allowed 40 feet above street level. New housing typologies such as micro units should be allowed and/or explored.

Commercial uses in this district also should include a mix of uses that promotes employment. Examples of appropriate office uses include: biomed, research and development, laboratory, creative industry, architecture, industrial design, game development and professional services. Examples of appropriate cultural, entertainment and recreational uses include art galleries and other art related uses such as artist work studios, as well as theaters, performance halls, theater and other creative uses. Low environmental impact urban destination retail prototypes are encouraged in this zone. Additionally, fitness center, bars with live entertainment, and restaurants, hotel and other hospitality uses are encouraged. Ground floor retail is required for a minimum of 70% of the street frontage of new developments on Dorchester Avenue to reinforce Dorchester Avenue as the primary retail corridor. Outdoor cafes and active street front retail are strongly encouraged throughout the area.

Healthcare uses envisioned for the area include, animal hospitals and administrative hospital uses. Hospitals with inpatient services are not encouraged in this area.

Uses east of Ellery Street (New) Street fronting on to the linear open space shall be predominantly residential. Uses fronting on the linear open space may utilize the open space for temporary public programing to activate the space, but not as a permanent extension of the use. Buildings fronting on the linear open space must contribute to activating the space by providing public uses to edge along the park. A minimum of 50% of the building's façade along the park is recommended to have fenestration.

Use Zone 2: Old Colony Avenue to Dorchester Avenue

The vision for this transition and lower-scale area is primarily residential use, with ground floors that support a thriving commercial and retail corridor along Dorchester Avenue. While Dorchester Avenue should be the primary focus of ground-floor commercial uses in the study area, ground floor uses on Old Colony Avenue could include some secondary commercial uses such as corner store retail or professional office

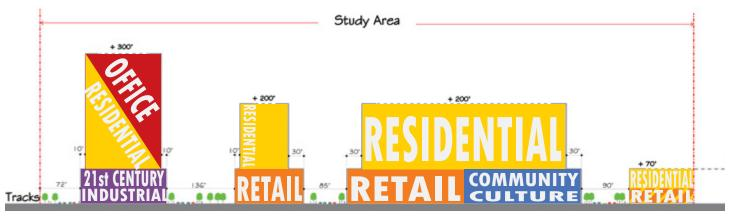


Figure 72. Conceptual district scale section of uses

To activate the street, ground floor uses should be active with employment and retail activity. Residential uses should be above the ground floor. Small scale professional offices should be allowed, but not envisioned as the predominant use in this area.

Cultural, entertainment and recreational uses are encouraged, including art galleries and other art related uses such as artist work studios, theaters, performance halls, theater and other creative uses as well as fitness centers and bars with live entertainment. Neighborhood service uses such as, barber shop, shoe repair and dry cleaning and laundry services and other neighborhood retail amenities are encouraged.

While existing, industrial business will continue to be accommodated and supported in this district, new industrial trade and vehicular uses are discouraged.

Use Zone 3: "Edge Zone" East of Old Colony Avenue, Along **Dorchester Street**

The vision for this zone is a buffer and transition zone to the lowerscale adjacent residential neighborhood.

Residential uses in this zone are allowed on ground floor, with some commercial uses on the ground floor. Commercial uses should be limited to neighborhood-serving uses, including smaller-scale retail, and professional offices such as insurance or real estate agent office. Fitness centers and other neighborhood commercial amenities are also appropriate. New industrial uses, hotel, hospital, and heath care uses are all strongly discouraged. New vehicular uses and surface parking are also strongly discouraged.

Use Zone 4: Existing H 1-50 residential Zone

This residential area will allow for small scale residential infill development consistent with the existing residential scale and character. Further changes to the zoning of this area will be addressed through the South Boston Rezoning Initiative.



Figure 73. Land Use zone diagram









Figure 76. Wework co-working space, Boston, MA



Figure 74. Harvard Innovation Lab (iLab), Allston, MA



Figure 75. Bantam Cider brewery, Somerville, MA



Open Space Framework

While individual parks may vary in design, each space must be designed to create a continuous public experience and contribute to the seamless experience of a series of connected spaces, oriented north south along Ellery Street (New) and ultimately linking Fort Point Channel to Moakley Park via Dorchester Avenue to the north and Preble Street to the south.

Linear Open Space

- It will be required for developers to adhere to lot coverage requirements, creating a series of linear parks fronting on the Ellery Street (New), as well as disbursed public pocket parks, to create a range of passive to active recreational opportunities.
- Open space fronting on Ellery Street (New) comprising the • linear park (see Figure 79 on page 93) must be a minimum of 50 feet not including the sidewalks.

Recreational Path

Create a linear open space along the tracks that serves as a bicycle and pedestrian recreation path.

Large Open Space

- One large (1-2 acre) open space, in a location yet to be determined, is envisioned that connects Dorchester Avenue to the Ellery Street (New) Linear Park.
- Large parcels are encouraged to consolidate their open space requirement (for bonus density) and create a larger open space that conforms to the illustrative site plan.

Neighborhood Open Space

Smaller scale plazas and open spaces accessible to the public are encouraged adjacent to the new development. Special attention should be paid to designing physical and visual connections to larger the public realm seeded by the new network of sidewalks, open spaces, and pathways proposed in the plan. These neighborhood open spaces should also relate to privatelydeveloped social spaces, such as lobbies and ground floor retail that serve as shared public spaces, but offered through private investment and management.



Figure 77. Conceptual drawing of "Linear Open Space" along future Ellery Street (New)



Figure 78. Conceptual drawing of active "Large Open Space"



Figure 81. Conceptual diagrams illustrating open space connectivity and retail corridors





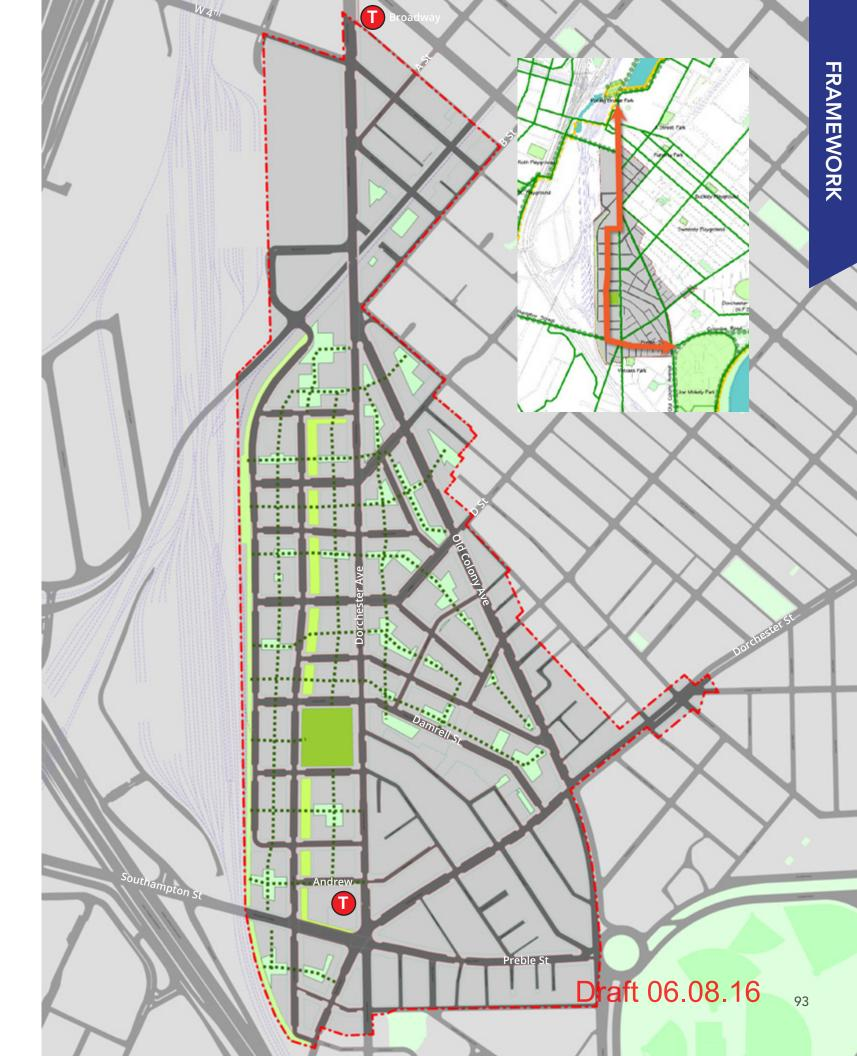
Figure 79. Opposite: Conceptual diagram of future open space network as it relates to Green Links and Boston Bike Network

Figure 80. Opposite Insert: Study area to become a connector of Fort Point channel to Moakley Park and Harborwalk



Neighborhood Open Space

•••• Pedestrian Paths Network



HEIGHT & DENSITY GOAL

Increase density in the study area to provide much needed middleincome housing for the City and provide opportunities for an economically sustainable district with a bustling street-life to serve South Boston neighborhood needs.

OVERVIEW

Encouraging a high level of density and activity is important in achieving a sustainable, complete district where people can live, work, shop, and play. Because there is no publicly owned land in the study area to devote to public amenities, such as parks and squares, new public spaces will need to be provided for on private land. This Plan proposes to create a district within South Boston that is built around the concept of increased height and density in return for a range of public benefits leveraged from the bonus height and density to be used and enjoyed by existing residents and new neighbors.

To achieve the public benefits the community has prioritized in this process, it is proposed that a density bonus zoning tool be used to create additional value for private development in order to compensate developers that dedicate portions of their property for public uses.

Density bonus is a zoning tool that permits developers to build more height and floor space than otherwise allowed under base "as-of-right" zoning in exchange for the provision of defined public benefit, such as an increased percentage of affordable housing units, open space, affordable retail, innovation space, and others.

Two height/density concepts were reviewed at community workshops: the "Bar Bell" and "Stepped". Through feedback during the process, elements of these two concepts were combined, resulting in a hybrid. The "Hybrid" concept has bonus heights starting at 60 and 70 feet east of Old Colony Avenue and up to 300 feet along the railroad tracks. In order to take advantage of the close proximity of transit at these locations, the community wanted to see a greater intensity of uses and heights appropriate at the "north and south gateways" along Dorchester Avenue. See Figure 84 on page 97 for the exact boundaries of these zones as they further describe where building height has been distributed throughout the district. 6 – 8 M sf of residential uses

6,000 - 8,000 Residential units

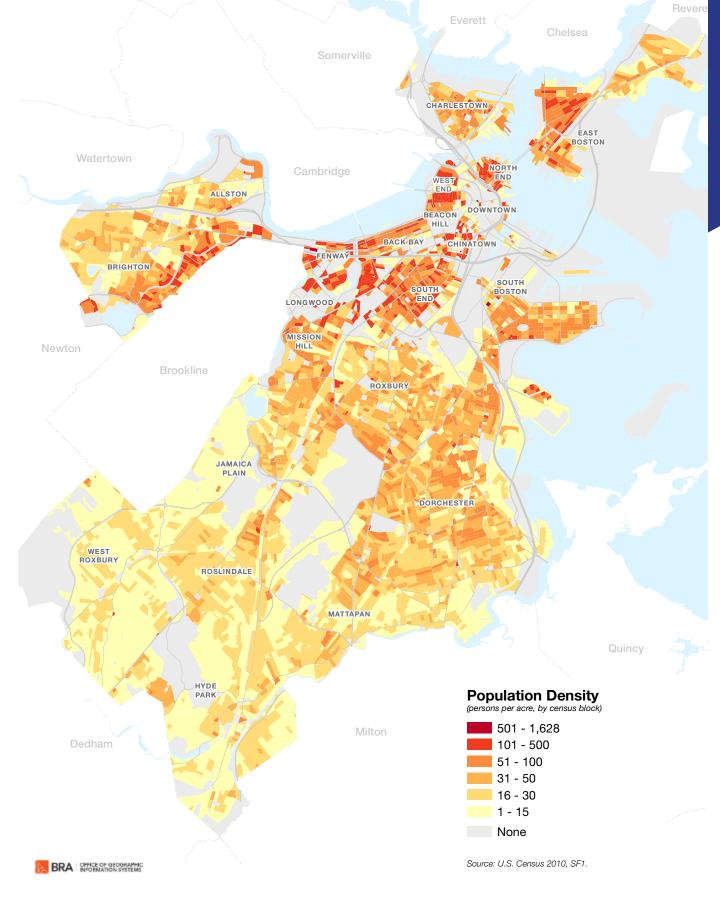
2.3 persons per household



Figure 82. Opposite: Population

Density Map of Boston. Source

U.S. Census 2010



FRAMEWORK

RECOMMENDATIONS

Increased height and density within the district will not only allow for much needed affordable middle-income housing for the neighborhood and the City, but also spur economic development, creating new employment opportunities and local investment. Allowing for new development opportunities through new zoning is one tool to that can enable the Plan to come to fruition. Residential and commercial development will act as a catalyst for new local amenities such as retail shops, restaurants, open space and more, which will be accessible to the residents and employees.

Proposed Building Height

As a result of this planning process it is proposed that as-of-right height for future development be set to 45 feet throughout the district. In addition, six density bonus height zones will be created. The allocation of these zones is based on the aforementioned hybrid massing concept developed through the community process. The bonus heights vary from 60 feet to 300 feet, depending on the zone. Building heights will vary considerably throughout the district, with lower rise buildings ranging from 45 feet to 70 feet, and taller buildings ranging from 120 feet to 300 feet.

Conforming to these parameters will encourage a variety of building designs and the sculpting of buildings so that they create a dynamic streetscape and distinctive skyline. There is a parallel rezoning process underway for H-1-50 that will bring the rezoning in line with existing conditions. Until that rezoning is complete this Plan will maintain the current H-1-50 zoning. (See Figure 84 on page 97)

Proposed Urban Design Recommendations

The diagram shown in Figure 84 on page 97 describes the overall bonus height limits allowed in the district, and a second layer of Urban Design Recommendations (page 144) will further control the overall size and scale of new buildings built in the study area. It is anticipated that Urban Design Guidelines will be part of future zoning.

Building Façade Setback Requirements along public streets

This requirement will ensure developers will set their building facades back where they front on public streets in order to reduce the overall scale of the building. Once a building reaches a height of 70 feet, a 30 foot setback will be required for buildings along Old Colony Avenue, Dorchester Avenue, and a 15 foot setback will be required on all other public streets. See Figure 85 on page 98 for illustrations of the Façade Setbacks

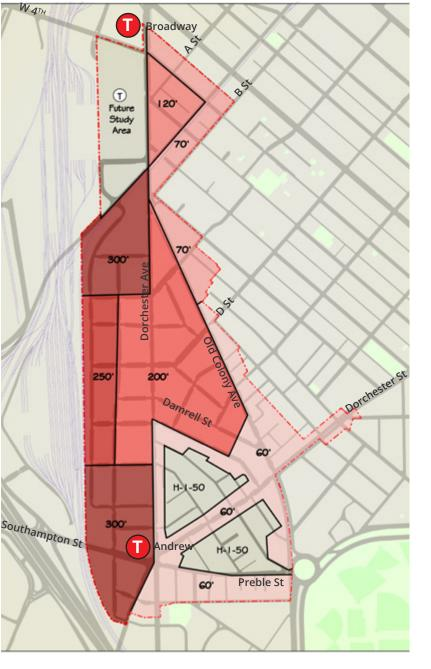


WATH

Figure 83. As-of-right height diagram

Figure 84. Density bonus height zones diagram

Draft 06.08.16



FRAMEWORK

150' Between Buildings above Podium

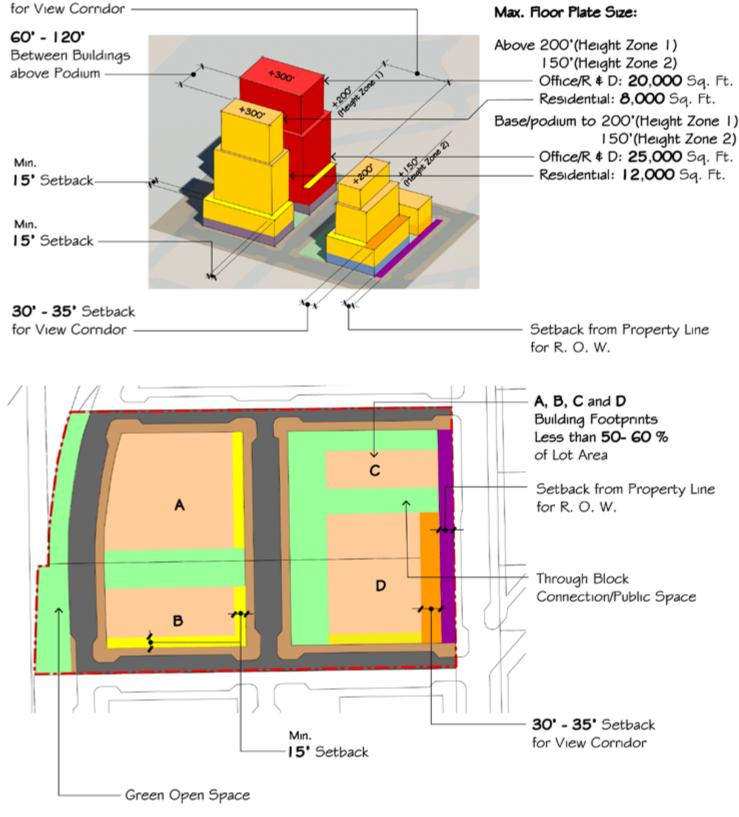


Figure 85. Urban design diagram illustrating an example of lot coverage, lot set back and building step backs are for information purposes only

Building Floor Plate Limitations

The building floor plate requirement limits the overall area of the floors above 70 feet in new buildings. While the limits vary depending on location and use, the general concept will achieve additional setbacks from the lower building façades, ensuring taller buildings taper as they get higher, casting less substantial shadows, allowing for more day light to reach the street and creating a distinctive skyline. (see Urban Design Recommendations page 144)

Building S (towers)

This requirement will ensure a minimum spacing between taller portions of buildings. Where a building exceeds 70 feet in height, the portion of the building 70 feet and higher (the tower) must have a minimum setback from adjacent buildings between 60 and 120 feet. (See Figure 85 on page 98.) This requirement does not apply to the portion of the building below 70 feet (podium).

Building Setback Requirements between Taller Buildings Within View Corridors.

This requirement is the same general requirement as that described in the above *"Building Stepback Requirements between taller Buildings"*, but the stepback standards between towers is increased to 150 feet within view corridors. The Plan has recognized both Dorchester Avenue and D Street as being oriented to take advantage of exceptional views of the downtown skyline and South Boston Waterfront respectively. These are both key connections which will be well traveled, increasing their importance within the public realm. (See Urban Design Recommendations page 144)

Lot Coverage Limitations

A lot coverage requirement affects more than just the size and scale of new buildings, it will have an important impact on the built environment. Limiting lot coverage will restrict the size of building footprints to 50-60 % of the overall lot area of parcels in the majority of the study area. (See Figure 88 on page 101.) Not only will this restriction ensure that there will be more space in between buildings allowing for better daylighting conditions and a finer building scale, but this space will be devoted to public amenities such as open/green space, wider public sidewalks, and streets with public parking. The lot coverage requirement will only apply to projects that exceed a FAR 2 and 45 feet in height. (See Urban Design Recommendations page 144)

Building Stepback Requirements between Taller Buildings

Front Yard Setbacks

While the lot coverage limitations are not specific to a building's relationship with the street, front yard setbacks cover this aspect of design. More generous public sidewalks, bike lanes and street trees will all be made possible by widening the right of ways along Dorchester Avenue, Old Colony Avenue, and providing generous street widths for new major streets as well. Allowing for wider streets is a key aspect to allowing for taller buildings. The overall scale of larger buildings can be significantly diminished by providing for wider streets, and when combined with the building setbacks mentioned previously, pedestrians will have a comfortable street experience. (See "Mobility & Connectivity" on page 112 and "Placemaking & Character" on page 128.)



Figure 87. Conceptual buildout of the district



Figure 86. Conceptual view corridors diagram

Primary View Corridors Secondary View Corridors

Figure 88. Lot coverage zones diagram



HOUSING & ECONOMIC DEVELOPMENT **RESIDENTIAL DEVELOPMENT** FRAMEWORK

Mayor's Martin J. Walsh's "Housing a Changing City 2030" plan recognizes that in order to address the pressure on housing costs, in South Boston and citywide, an increase in housing units is required. One of the tools for meeting this need is to up-zone underutilized industrial land near transit corridors to add housing supply. The South Boston/Dorchester Avenue corridor is an area where a large % age of the new development is expected to include residential uses.

One of Mayor Martin J. Walsh's top priorities is to ensure that people from all incomes and backgrounds can afford to call Boston home. The goal is to make this priority a reality in the district, and the Boston Redevelopment Authority and the City of Boston Department of Neighborhood Development are committed to applying inclusionary development tools and tapping into city, state, and federal affordable housing resources in order to succeed. While the final number of housing units developed in the district will depend on the action of private property owners and developers, the district is likely to support 6,000 – 8,000 new units of housing, with approximately 23% of those units income restricted to low-, moderate-, and middle-income households. The income distribution of restricted units reflects community input: there was a preference for middle-income units, in addition to those who would also like to see opportunities for low-income housing.

Low-Income Housing

Households with incomes of less than \$50,000 are generally considered to be low-income, and roughly corresponds to less than 60% of Greater Boston's Area Median Income (AMI), depending on household size. In order to create housing for these households, traditional sources of affordable housing finance managed by the City of Boston Department of Neighborhood Development and the State of Massachusetts are used, sometimes in combination with public land. The City is committed to working closely with area nonprofit housing providers in order to make 6%% of all new housing units affordable to low-income households. Recognizing that the City does not own land in the district that can be committed to



Figure 90. Diagram illustrating market share of affordable rental and ownership housing

INCOME	Max Affordable Rent (at 35% of Income)	Max Affordable Purchase Price (using conventional financing)*
\$125,00	\$3,646	\$550,000
\$80,000	\$2,333	\$371,000
\$60,000	\$1,750	\$268,000
\$40,000	\$1,167	\$165,000
\$20,000	\$583	n/a

income on housing. *Purchase prices are estimates, as varying, interest rates, insurance costs, condo fees, other debts, and the down payment amount can all change the amount affordable.

	Maximum Rents			Maximum Sales Prices		
Bedrooms	60% AMI	70% AMI	100% AMI	80% AMI	100% AMI	120% AMI
Studio	\$913	\$1,065	\$1,521	\$141,800	\$191,300	\$236,000
One-Bedroom	\$1,065	\$1,242	\$1,774	\$175,900	\$228,500	\$280,800
Two-Bedroom	\$1,216	\$1,419	\$2,027	\$206,100	\$265,800	\$325,500
Three-Bedroom	\$1,369	\$1,597	\$2,281	\$236,000	\$303,100	\$370,200

Figure 91. Income Limits (2016), Income-Restricted Units



Figure 89. Households are considered cost-burdened if they are spending more than 35% of their pre-tax

Draft 06 08 16

affordable housing, the City and the BRA will work together to devise new ways of securing some of the needed, more deeply affordable units from private developers.

Moderate-Income Housing

Households with incomes between \$50,000 and \$75,000 are generally considered to be moderate-income, and roughly corresponds to between 60% and 80% of Area Median Income (AMI), depending on household size. The City of Boston's Inclusionary Development Policy addresses households at these and somewhat higher incomes by requiring that 13 % of housing units in projects with ten or more units require a zoning variance be income restricted. For rentals, the maximum income is set at 70% of AMI. For condos, half of the income restricted units are available to households with incomes up to 80% of AMI, and half are available to households with incomes between 80% and 100% of AMI. Both the rentals and one-half of the condos generated through this tool will be affordable to moderateincome households, and depending on private development activity, are likely to make up 10 % of all new housing in the district.

Middle-Income Housing

Households with incomes between \$75,000 and \$125,000 are generally considered to be middle-income, which roughly corresponds to greater than 80% and less than 140% of AMI, depending on household size. Given current market conditions and the ability to create significant levels of density in certain zones of the district, some developers will create market rate units that are affordable to households at the top of this income range, but to assure that more middle-income households are able to afford to live in the district, one-half of the condo units created through the inclusionary development mechanism will be affordable to households with incomes between 80% and 100% of AMI. In

Household Size	60% AMI	70% AMI	80% AMI	100% AMI	120% AMI
1	\$41,250	\$48,100	\$54,950	\$68,700	\$82,450
2	\$47,100	\$54,950	\$62,800	\$78,500	\$94,200
3	\$53,000	\$61,850	\$70,650	\$88,300	\$105,950
4	\$58,900	\$68,700	\$78,500	\$98,100	\$117,750
5	\$63,600	\$74,200	\$84,800	\$105,950	\$127,150

Figure 92. Typical Sales Prices and Monthly Rents (2016), Income-Restricted Units

addition, the BRA will be applying a new zoning tool, referred to as a "density bonus" within the district that would provide rental units for households with incomes up to 100% AMI, and condos for households making up to 120% of AMI. Through these two tools, up to 7 % of new housing units will be income restricted to middle-income households.

Compact Living



Figure 93. 3D compact unit design for 360 sf residential unit in Watermark, South Boston Waterfront



Figure 94. 360 sf residential unit in Watermark, South Boston Waterfront

Compact living refers to units that are smaller than what has been allowed traditionally. Small studios, also known as microunits, are one form of compact living, but so are units with bedrooms that are smaller than the norm. Buildings with such units often are paired with added common areas and amenities. The City of Boston Housing Innovation Lab is looking at models for compact living that could be used to provide housing units at a lower cost than is usually expected, allowing the private market to provide units that are more affordable than today, further meeting the needs of middle-income households.



Economic Development Framework

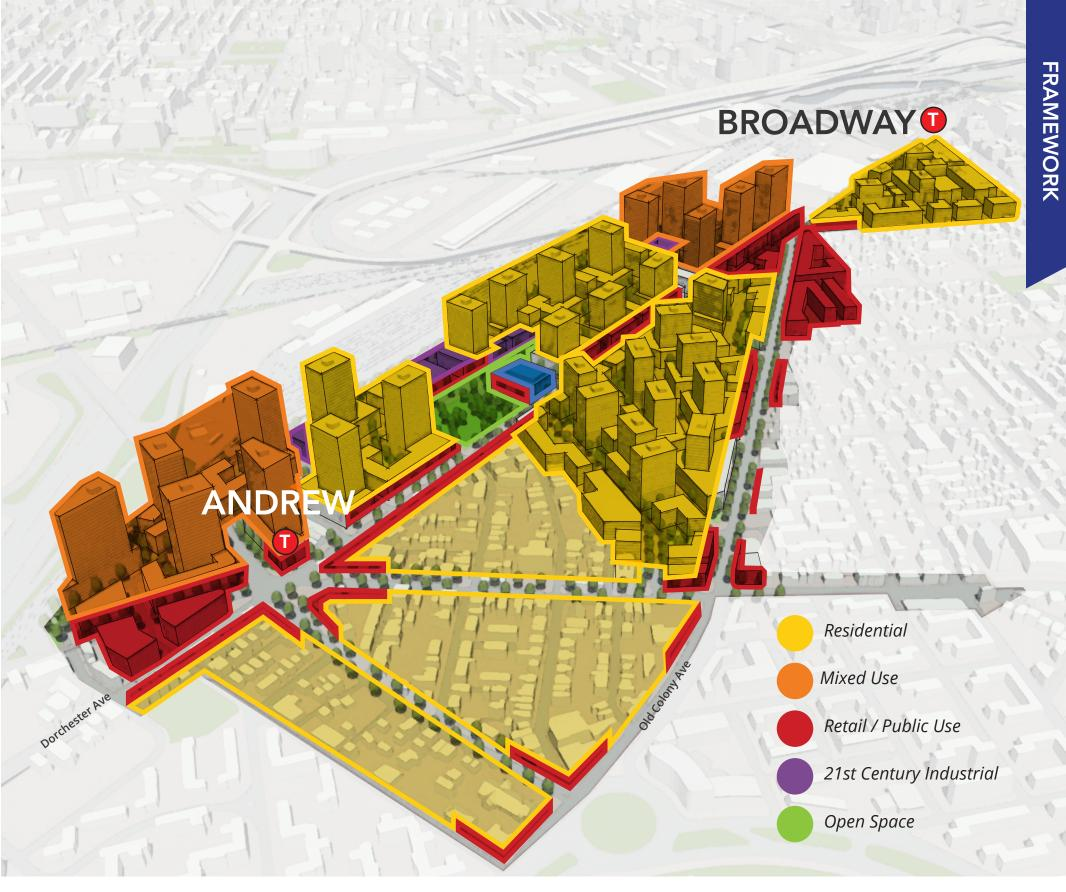
The Plan is a guide to respond to market driven pressure to transition of predominately heavy commercial and industrial land uses to a transit-oriented mixed-use district that contains significant new residential opportunities and 21st century industrial/maker space, is anchored by neighborhood retail, and provides accessible economic opportunity for Boston residents.

The study area benefits from a location in close adjacency to Boston's downtown core and is large enough in scale to accommodate significant new development to help advance the City's housing goals while also creating economic opportunity for both the existing community and new residents.

Regarding economic development, the Plan aims to:

- Deliver a range of 6,000 8,000 units of new housing both income restricted and market rate to meet the Mayor's housing plan for 2030.
- Introduce new flexibility in zoning that allows for 21st century industrial uses, such as maker spaces, microfabricators, and live/work/sell opportunities;
- Provide a density bonus to facilitate the creation of additional economic development benefits such as affordable retail space, innovation space, and subsidized 21st century industrial space;
- Strengthen the vitality of neighborhood businesses by improving the aesthetics of public places, spaces, and commercial streets;
- Focus increased density and greater development closer to transit stations;
- Retain industrial and commercial office uses until there is market potential or desire from the property owner to convert to a fiscally beneficial residential use.
- Provide a development process that is fair, transparent and predictable in order to address the high cost of development in the city; and
- Create a development process that is transparent to both

Figure 95. Conceptual district scale build-out with a varied mix of uses



communities and developers.

The new zoning that will result from the Plan will:

- 1. Promote beneficial residential and commercial development within the South Boston community;
- 2. Improve awareness and access to funding resources within workforce training; and
- 3. Encourage the use of best practices for job creation and small business growth.

The economic development strategy for the new district is guided by place-based and people-centric planning approaches. The aim of the people-centric planning approach is to improve the capacity of residents and business owners through workforce assistance and training programs. The goal is to lead to better jobs and opportunities for both residents and existing business owners. This in turn, will increase local spending power and create greater investment in the community. People-centric programs also seek to grow entrepreneurs locally - who will create new jobs.

Place-based planning aspires to create a set of comprehensive improvements and development strategies that will encourage investment in the new district. The goal is to advance the quality of the physical environment by increasing density and to spur the creation of new streets, blocks, 21st century industrial space, and open space through development. As a result of investment in new buildings and places, tax revenues increase, new jobs are created, and the quality of life improves for residents as new services, amenities and resources come on-line.

While Boston's economy is growing at a healthy pace, not everyone in the city is benefiting from this transformation. Economic inequity is one of the greatest threats to Boston's growth because it impacts the whole ecosystem of the economy. We must harness this growth to create a Boston that is inclusive and provides ladders of opportunity for all- women, minorities, veterans, new Bostonians, youth, individuals with disabilities, and seniors.



Figure 96. Existing businesses *in the district*

Three themes guide the economic development recommendations. These are Support, Regulate, and Include. Each theme is informed by the City of Boston's 2016 Small Business Plan and its Economic Inclusion+Equity Agenda.

Support for Existing and New Businesses

The Plan must build upon the goals contained in the Boston's Small Business Plan to make the small business community thrive; to enhance neighborhood vibrancy, and to foster economic and social inclusion and equity.

Apply recommendations that align with the Small Business Plan to focus on increasing available, affordable space for small businesses and improve coordination and navigation of small business real estate market.

Support and enhance existing businesses, especially local businesses within the district and explore the possibility of legacy leaseholds for existing small businesses. Identify and share best practices of small businesses that are Boston grown and are thriving.

Attract new businesses to the district, especially those that complement and support existing businesses. As new businesses open up, explore establishing a South Boston Main Street District for Dorchester Avenue (along with West and East Broadway districts).

Recommendations

Provide workforce training & technical assistance. Increase awareness of the Workforce Training Fund, a grant program managed by the Commonwealth Corporation, to ensure more local businesses are informed of funding resources to support training of incumbent employees. Coordinate with Boston Private Industry Council (PIC) to provide grant writing and other technical assistance for local businesses to access the Workforce Training Fund to train incumbent employees.

Regulate New Development

Continue to review and update zoning especially in Neighborhood Shopping and Local Convenience zoning districts to allow for easier entry into the market.

Require affordable commercial space in new or existing development in return for increased density.

Update industrial land use policy to protect viable, productive uses and allow for the transformation of other uses. Create 21st century mixed-use zoning standards, to pair collaborative uses that preserve, enhance, and grow existing industrial and commercial uses, retain industrial manufacturing, and attract advanced and new tech manufacturing jobs.

Explore proposing a policy or a practice for local Tax Increment Financing (TIF) or similar agreements intended from property owners or small businesses seeking to make new investment and create jobs in the new district.

Include: Economic Inclusion and Equity

To attain a healthy economy that is generating more resources for the City and attracting diverse populations we must build an inclusive city with economic opportunity for all. The Plan must use tools to reach those who currently face barriers to participation; lack of qualifications for highly skilled jobs, lack of access to resources and capital for businesses, and rising living expenses which put housing security out of reach.

This Plan's ability to guide physical development is the mechanism by which economic development can be driven, shifting the paradigm from a reactive approach to one that creates an inclusive economy.



Figure 97. Peter Welch's Gym on Dorchester Avenue



Figure 98. GrandTen Distilling, an existing business on Dorchester Avenue

MOBILITY & CONNECTIVITY GOAL

Plan a street network that connects to the existing street network that will form the framework for new land uses, increased options for mobility, and people-centric public realm throughout the study area.

OVERVIEW

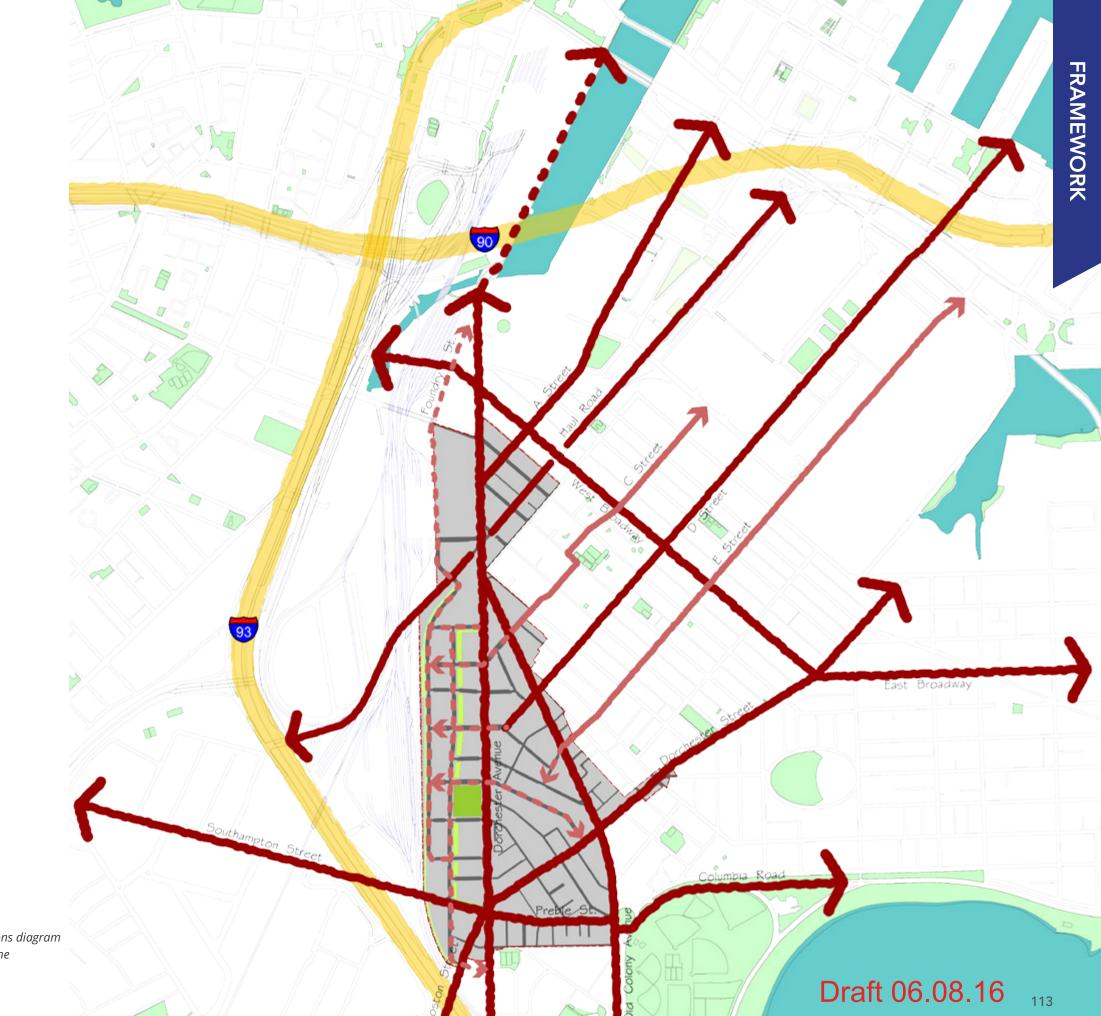
The study area's existing network is centered around two major streets, Dorchester Avenue and Old Colony Avenue. Between Old Colony Avenue and Dorchester Avenue, as well as around Andrew Square, there is a network of neighborhood streets. The northern section between Old Colony Avenue and Dorchester Avenue has fewer streets and larger parcels. West of Dorchester Avenue, except near Andrew Square, there are site access driveways but no formal street network exists.

As a result of its predominantly industrial history, the study area today has several large disconnected parcels and a minimal network of existing streets. Comparable sections of Back Bay, South End or South Boston have on average 35 % dedicated to streets and sidewalks. The study area has 20 % of its acreage dedicated to streets and sidewalks. The proposed street network is flexible enough to allow for a future diverse mix of uses and will provide the need for interconnectivity and network capacity to accommodate the proposed density of uses.

The street network as shown is conceptual, and will be realized over time in conjunction with private development. The main concepts of this street network will allow for the coordinated evolution of individual development projects. Dimensions for new street connections will be realized mainly through the additional space created by limiting lot coverage to a maximum of 50-60% on Residential Development Area (RDA) (1/2 acre) and Planned Development Area (PDA) (1 acre) parcels.



Figure 99. Opposite: Major and secondary connections diagram showing desired new connections in a dashed red line



Mobility Trends




Figure 100. Bicycle sharing - Boston's Hubway



Figure 101. Making cycling safer in the City -Commonwealth Avenue, Boston




Figure 102. Creating shared recreation amenities -Superkilen, Copenhagen, Denmark



Figure 103. Re-purposing street as temporary public activity space

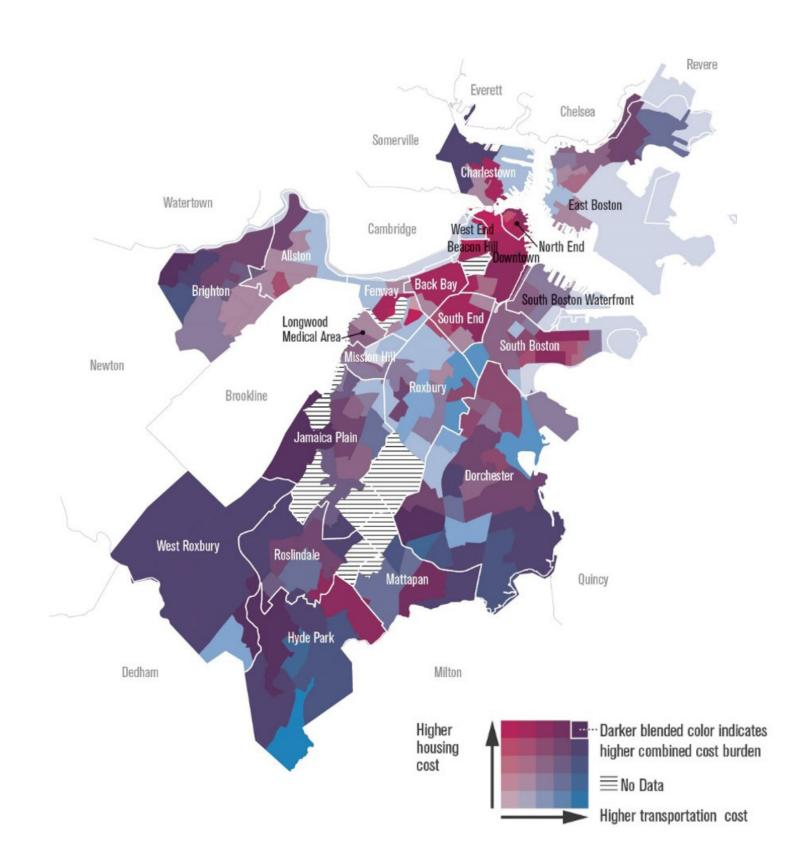


Figure 104. GoBoston 2030 Equity Map - Some neighborhoods closer to downtown have low transportation and high housing costs, while neighborhoods with more affordable rents have high transportation costs.

Space needed for improvements to existing streets will be made available through dimensional setbacks specified in zoning. More exact locations and the layout of streets will be defined over time and through detailed capacity analysis provided by a proposed transportation study and through the Article 80 development project review process. While proposed streets (see Figure 112 on page 121) may be built in multiple phases, the R.O.W.s identified must be set aside for streets and sidewalks. Anticipated dimensional needs for critical roadways and their conceptual cross-section designs are discussed in the Frameworks section Placemaking and Neighborhood Character of this Plan.

The network allows for a range of mobility and connectivity opportunities that serve more than just the study area. For example, proposed connectivity to D Street and E Street would allow for better connectivity to and from the rest of South Boston. Additionally, improvements to existing network issues are contemplated by the new proposed network allowing traffic to bypass Andrew Square west of Dorchester Avenue as well as adjusting the geometry of the existing difficult intersection such as Dorchester Avenue, D Street, and Damrell Street. These new roadways and improvements to existing ones will accommodate all modes as is consistent with the City's Complete Streets policies.

Pedestrian Network – Existing Overview

While residential side streets in the study area are often quite pleasant, most of the major roadways are not pedestrian friendly due to narrow sidewalks or unsafe cross-connections (see Figure 105 on page 117.) This is particularly true of Old Colony Avenue, Dorchester Avenue, and Southampton Street. The traffic circle at Old Colony Avenue and Columbia Road is particularly difficult to navigate as a pedestrian.

In addition to the challenges created by these streets, the combination of the rail lines and the highway to the west creates a major barrier to accessing the South End to the west and Dorchester and Moakley Park to the south.

Bicycle Network – Existing Overview

While Dorchester Ave, D Street and A Street have on street bike lanes or share the lane pavement markings ("sharrows"), most main roadways do not provide bicycle accommodations. This includes the important connecting roadways of Old Colony Ave,



Figure 105. Existing street network



Figure 107. Conceptual future street network with open space and pedestrian connection in green dotted lines



Figure 106. Conceptual future street network



Figure 108. Conceptual future street and open space network

Southampton St, and Boston St. The traffic circle at Old Colony Ave and Columbia Rd is a particularly difficult location for cyclists. As with the pedestrian network, the bridges connecting over the rail lines and the highway are constrained and provide challenging conditions for bikers.

Transit Network – Existing Overview

The Red Line has the highest ridership in the MBTA, with 34% of all mass transit trips, and 21% of all MBTA trips of any kind. Broadway and Andrew stations bookend this study area, and have the least capacity on the Red Line.

The MBTA is replacing its aging 218 Red Line car fleet with at least 74 new train cars that will be delivered starting in 2019; this includes an option for another 58 cars. According to the MBTA's, Focus 40 State of the System Report: Rapid Transit before service can be added to the Red Line *"a more significant investment in signal technology will be needed."*

As for bus service, there are 10 routes that run through the study area with most providing connections to Andrew and Broadway MBTA stations. None currently link Andrew and Broadway or provide north to south connectivity. Three of the routes, the 9, 16 and 47, are amongst the top 25 routes in boardings in the system. The bus network, however, cannot be expanded significantly without additional bus facilities to serve the system since all are at full capacity.

Vehicular Network - Existing Overview


Old Colony Avenue, the northern section of Dorchester Avenue, Dorchester Street and Southampton Street have the most vehicular lane capacity in the study area, with two lanes in each direction. The remaining roads mostly have one lane in each direction.

Southampton Street provides important regional connectivity to I-93 as well as connections to Lower Roxbury and residential South Boston. Dorchester Avenue and Old Colony Avenue provide vital north/south connections, and Old Colony Avenue in particular with its lane capacity is utilized as a regional downtown connector via Morrissey Boulevard to the south. Figure 109. Opposite left: Existing barriers to expansion of bicycle network

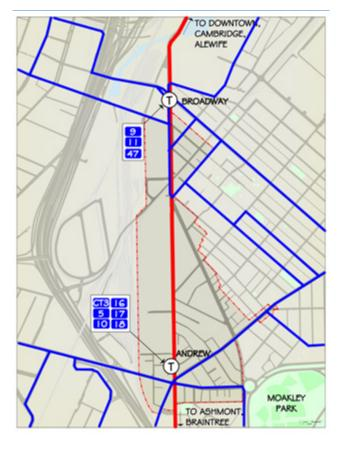
Figure 110. Opposite right: Existing public transportation network

Figure 111. Opposite: Commuter on a

bicycle on Old Colony Ave



FRAMEWORK





BUS

The Andrew Square intersection with its convergence of multiple arterials results in a six-leg intersection that experiences significant peak period demands. Other intersections that process significant traffic include Dorchester Avenue/Old Colony Avenue and Broadway/Dorchester Avenue that provides connections over the railroad tracks to I-93 and the South End.

Parking Regulations

The parking regulations within the study area are complex and vary by geography and project size. It is important to note that for all new developments that are "large projects" under Article 80 (>50,000 s.f.), will have their parking supply determined through the Article 80 development review process. Also in effect within zoning for areas west of Dorchester Avenue is the Restricted Parking Overlay District, which designates on-site parking for commercial uses (i.e. retail, office, etc.) as a "conditional" use, thereby requiring Zoning Board of Appeal approval. The zoning requirements for residential uses and commercial uses east of Dorchester Avenue varies by the allowable FAR (which in the study area currently varies from 0.5 – 2.0). Below are the current parking ratios for residential and commercial uses:

Residential:

0.7 – 1.0 spaces per unit

Commercial (retail/office):

- 2 3 spaces per 1,000 s.f. on 1st floor
- 1 1.5 spaces per 1,000 s.f. above 1st floor

The other important factor within the study area is the South Boston Parking Freeze. The Freeze is a requirement of the State and its Federal Clean Air Act commitments from the Central Artery/Tunnel project. Areas east of Dorchester Avenue are within the Residential Zone where the Freeze prohibits the construction of commercial parking spaces for users outside of the zone. Areas west of Dorchester Avenue are within the Industrial/ Commercial Zone, which requires permits for all parking spaces serving commercial uses and any spaces serving residential uses in excess of 1 space per dwelling unit. The total number of spaces available are limited by a "bank", of which most properties west of Dorchester Avenue already hold permits for their existing spaces. As of March 2015, there were 1,260 spaces available in the bank which includes a total of 30,389 spaces.



Figure 112. Illustrative Site Plan of conceptual future built-out, streets and open space

RECOMMENDATIONS

Aspiration

GoBoston 2030 established a progressive goal of reducing drive alone trips in the city by half and replacing these trips with the more efficient modes of public transit, walking and biking. The study area vision and recommendations are intended to accommodate this aspiration, which means prioritizing public transit, walking, and biking over driving.

The study area is going to develop over a 15-20 year period, during which best practices and the way we get around will continue to evolve. It is vital that the recommendations here are seen as a living document that will need to adapt over time. The Implementation section of this Plan provides a complete list of the transportation recommendations developed with the community. The following sections provide an overview of these recommendations and the aspirations that were derived from the community process.

Proposed Transportation Network

The future network envisions two new north/south roadways between Dorchester Avenue and the rail lines. Running through the middle of this area would be a new neighborhood connecting roadway that extends in the general alignment of the existing Ellery Street which now runs behind Andrew Square. In addition a second north/south roadway would run along the western edge and would be a more service oriented roadway providing access to loading, parking and operational needs of commercial uses. This road would also be able to provide along its western edge a continuous uninterrupted bike/pedestrian trail connection for much of the length of the study area.

Proposed Pedestrian Network Improvements

Walking to, from and within the study area must be pleasant and safe as well. This includes connections across the railroad tracks and highway infrastructure to South Bay Center in Dorchester

Between Old Colony Avenue and Dorchester Avenue, and west of Dorchester Avenue, proposed new streets will create a dense, walkable, bikeable, human-scaled network. Existing streets throughout the network are proposed to be made safer, more pedestrian and bicycle friendly, and will incorporate the City's Complete Streets improvements throughout. Targeted additions to vehicular capacity at existing streets are recommended only where absolutely necessary, and should generally be limited to adding turning lanes at high demand intersections.

and the South End. The experience of walking to and from Moakley Park must be improved, and this coincides with the City's recommendations in its Green Links planning process. Pedestrian access to downtown and South Station can be drastically improved via a reopened Dorchester Avenue between the United States Boston South Station Postal Annex and the west side of the Fort Point Channel.

Finally, access to the rest of South Boston should be easy, pleasant and safe. This means making pedestrian improvements to Dorchester Street and D Street so they are pleasant to walk along, and also making sure streets such as Dorchester Avenue, Old Colony Avenue and Broadway are easy and safe to cross.

Proposed Bicycle Network Improvements

Bicycling around the study area must be easy, pleasant and safe. The entirety of the proposed transportation network will be developed according to the City's Complete Streets policies. Therefore a network of safe and exclusive bicycle accommodations is proposed with "protected intersection" design approaches at major intersections. In keeping with the City's Green Links program, Boston's Bike Network Plan, as well as the Boston Parks and Recreation Department's vision for better connecting the City's parks, the first bicycle network priority will be to create protected cycling facilities on Old Colony Avenue and the northern segment of Dorchester Avenue to connect Moakley Park to the future South Bay Harbor Trail at the Broadway Bridge.

Bicycling to and from the study area must be pleasant and safe as well. This means making streets such as Broadway and D Street pleasant to bike along, but also making sure streets such as Dorchester Avenue, Old Colony Avenue and Broadway are easy, pleasant and safe to cross. Cycling connections to downtown and South Station can also be improved via the previously mentioned reopening of Dorchester Ave between the United States Boston South Station Postal Annex and the west side of the Fort Point Channel. Hubway, the City's bike share program, should be expanded in the area as demand rises with new development.

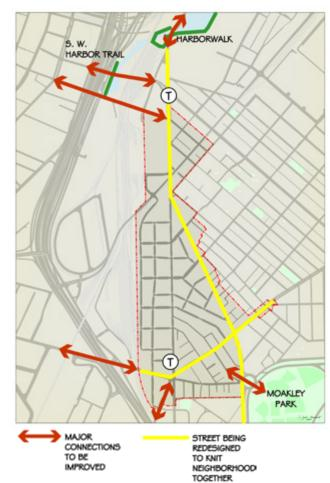
Transit Improvements

As this area grows and changes, the transit system must adapt and grow in order to meet demand and the mode share goals established through GoBoston 2030. The highest priority is making improvements to the MBTA's Red Line so that it can add more capacity. Second, there should be better transit service and more connectivity to neighboring areas that do not require transfers Figure 115. Opposite: Conceptual drawing of future Old Colony Ave that will include a designated bicycle lane and wider sidewalks

> *Figure 113.* Opposite left: diagram of potential future pedestrian connections

Figure 114. Opposite right: diagram of potential future transit connections







ROUTE

downtown. This means realizing past transit ideas such as bus service to the South Boston Waterfront (perhaps via D Street), and passenger rail service on Track 61 which would provide connections from the study area to the Back Bay and South End in addition to the Waterfront.

While the MBTA Red Line provides north/south connectivity for this area there are no stops in between. As this area becomes denser with new uses, bus service should be provided throughout the study area – either along Dorchester Avenue or one of the new north/south streets envisioned in the future street network.

As mobility needs in this area evolve and become better understood, potential corridors for exclusive bus lanes, transit signal priority, and que-jump lanes should be explored. This could include north/south corridors such as Dorchester Avenue or one the new roadways, and to corridors that connect to the Waterfront. One short-term option, and as a precursor to rail service, could be to introduce bus service along the Track 61/South Boston Bypass Road corridor.

Access to Broadway Station should also be improved. A second headhouse, as far south as possible would help improve access to the study area.

People living or working in the study area should have transit be as easy a choice as possible. Therefore larger developments should provide generous employee and resident transit pass/fare subsidies.

At Andrew and Broadway stations "mobility hubs" should be created that co-locate bike-share, car-share and shared-van parking spaces adjacent to Red Line access.

Considering the MBTA's capacity and financial constraints, other privately subsidized solutions may need to be pursued. Instead of each major employer or property owner running their own duplicative shuttle services a shared, unified, publicly accessible private system should be created.

Vehicular

The proposed street network will allow vehicular access throughout the study area as well as efficient and improved connections to existing roadways. The streets will have the minimum lanes necessary to process traffic demand. Figure 116. Opposite: Conceptual drawing of future Dorchester Ave with protected bicycle lanes and wider sidewalks

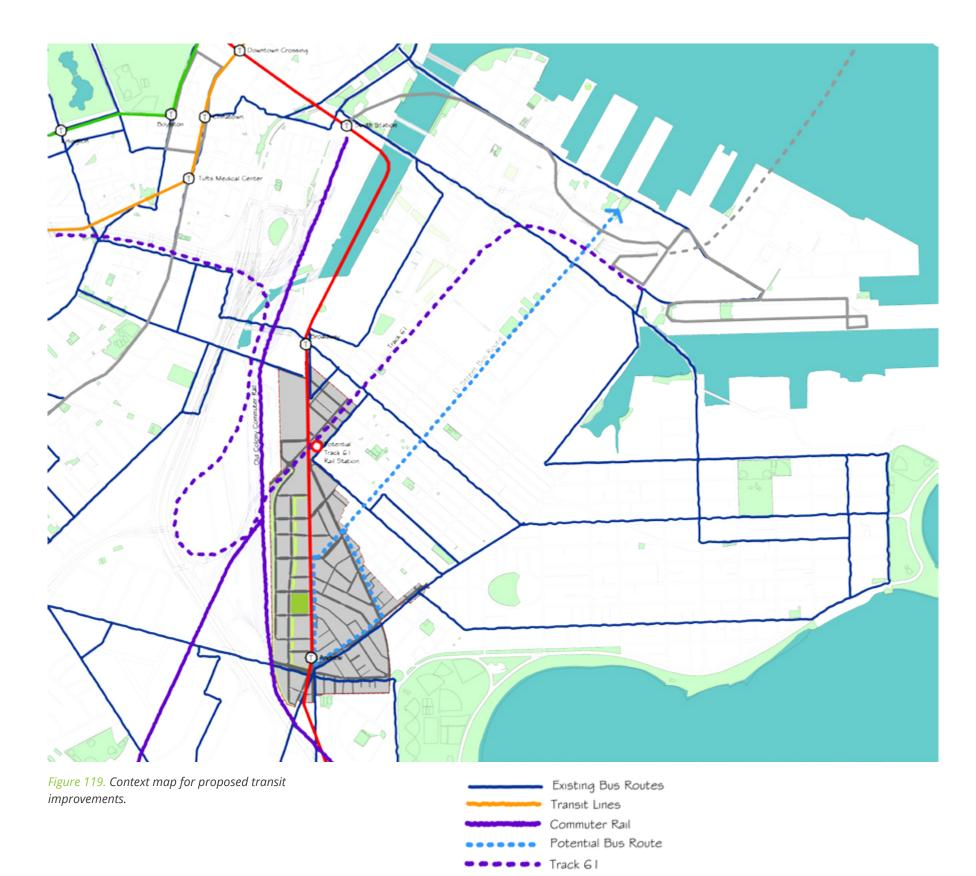




Figure 117. Diagram of potential future protected bicycle lanes



MINIMUM PROTECTED CYCLE TRACK NETWORK



Potential Rail Station

The street system will be designed to encourage regional traffic to use regional facilities (i.e. I-90 instead of Dorchester Avenue or Old Colony Avenue).

Signals should be timed to allow efficient traffic flow as well as moderating speeds to provide a safe, activated and vibrant urban condition. New signals should utilize the latest signal equipment technology and be interconnected with the City's Traffic Management Center (TMC), to allow real time adjustments to be made to signal operations.

Parking

ratio:

Residential:

1.0 space per unit Commercial (retail/office): 1.0 space per 1,000 s.f.

The community with assistance from the City and other stakeholders should explore the idea of creating a Transportation Management Association (TMA). TMAs are non-profit organizations that provide transportation services in a particular area. TMAs provide a variety of services that encourage people to select the kind of travel that is right for their trip – walking for short trips, biking or buses for longer trips, trains if they are available, sharing cars for the longest trips. They also help to manage parking more efficiently. They are good at coordinating transportation plans, shared use services, and demand management strategies for a district.

Next step

Conduct a comprehensive transportation study of the area to identify mobility needs within and connectivity beyond the area for all travel modes. This will help further define network needs and design requirements to meet capacity demand on the roadway network.

As detailed above, the study area's parking will continue to be regulated by the South Boston Parking Freeze, the Restricted Parking Overlay District, and zoning regulations. Considering the intent of these regulations, the available spaces in the "bank", and more importantly to meet the mode share goals and mobility vision outlined above, we recommend the following maximum parking

Transportation Management Association (TMA)

PLACEMAKING & CHARACTER

GOAL

Create a public realm of streets and open spaces that builds a neighborhood of distinct and diverse places.

OVERVIEW

The future character of the new district will be defined as much by the character of the streets and public realm as it will by the dimensions of new buildings and mix of uses. This district offers an opportunity to build a new public realm of streets and open spaces, defining distinct and memorable places that will be inviting to all.

Boston's household size has trended lower for many decades. Its population, however, has been steadily increasing and is projected to continue on its growth path. Workers of all ages continue to seek shorter commutes to work and better proximity to the attractions the city offers. New companies, particularly those in the technology and biomedical industries are continuing the trend by following their employees and relocating from suburban office parks into urban centers. General Electric's headquarters relocation to the Fort Point Channel area is just one recent example. Businesses like Uber ride services and car sharing services such as Zip Car are changing the ways people get around. The near future promises innovation, including cars that can drive themselves and be summoned remotely via smart phones. These and other trends require us to be nimble and flexible in visualizing a future district.

In order to transform existing streets into more complete streets, dimensional setbacks at maximum lot coverage will be specified through zoning, so additional space can be made available for these improvements. By ensuring new and existing streets become wider, we can provide more generous sidewalks, bike lanes, sidewalk cafes, all of which will contribute to making streets more inviting. Not only will the more significant streets become

destinations in and of themselves, but they will facilitate new connections from new open spaces to the existing network of open space throughout the city. New development will bring the opportunity to create a neighborhood that attracts all Bostonians to come shop, play and browse on new streets and in new open spaces. Zoning will preserve the existing stock of 2-3 family homes within it, thereby adding to the diversity of experiences and options. New zoning will also encourage 21st industrial uses that promotes local incubator and "maker" spaces and entrepreneurship mixed with commercial and residential uses.

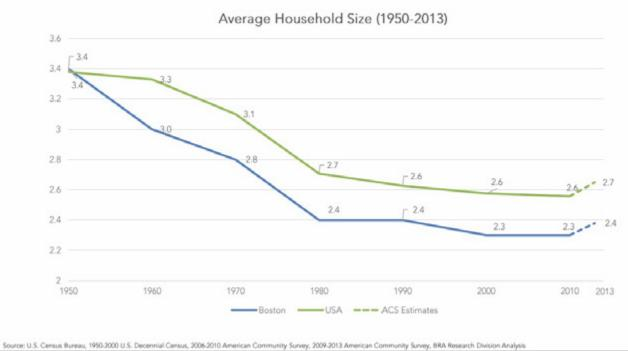


Figure 120. Average household size from 1950 -2013

While these and other socio/techno/economic trends will continue to shape the development envelopes of these new buildings, the quality of our public realm that surrounds these buildings will ultimately define the everyday experience of the district.

Draft 06 08 16

RECOMMENDATIONS

Streets as Places

Build streets to be active, vibrant places, attractive places where people want to be. Build a diverse group of distinct streets, each with a unique use and feel that together create a complete district. While Damrell and D streets will also become key connections from the existing neighborhood to this new district, these four major streets will take on new identities and sense of place as part of this Plan:

- Dorchester Avenue will be designed as a street that serves . as the retail anchor to the district, yet it will still serve as key multimodal thoroughfare as well. As a designated view corridor, generous building setbacks will ensure an open horizon and good natural light, making for an attractive pedestrian shopping experience.
- Ellery Street (New) will be memorable for its linear park, creating the widest right of way in the district. The opportunity to host special events, street fairs and the like will allow this street to vary from a busy destination at times, to a place where more passive recreation can be found. Because buildings will have less substantial setbacks here, it will be important that these buildings effectively frame this space and address the park with an active program that compliments the park
- The Edge Street running along the railroad tracks will be a mixed street that will provide service and loading to residential and 21st century industrial uses; also, it will have a continuous walking/bike trail along the west side, providing the only continuous bike route free of intersection crossings in the area
- Old Colony Avenue will be reprogrammed from its current • use as a regional auto-oriented arterial to a neighborhood connector, allowing for easier access for pedestrians and bicyclists, and more local convenience oriented retail to serve immediate residents. Lower building heights along Old Colony Avenue will give it smaller scale while still providing an important connection within the district and beyond.

Squares and Parks

Create squares and parks that serve as multi-use destinations, providing passive and active recreation, and programming to add ever-changing seasonal events to appeal to a broad and




Figure 121. Public art installation in Montreal, Canada



Figure 123. Union Square farmers market, Somerville, MA



Figure 122. SOWA market food trucks, Boston, MA



Figure 124. Memorial Drive temporary closure for pedestrian use, Cambridge, MA

diverse group of residents. A larger open space (see "Open Space Framework" on page 93) that occupies a central block between Dorchester Ave and Ellery St (New), could serve the heart of the district and create an important visual connection between the two, and enhancing views of the Back Bay skyline and sunsets.

Public Art and Culture

Incorporate temporary and permanent public art as an integral part of the public realm. While some parts of the district will have more space available for art than others, the relatively low requirements for many art installations and significant foot traffic make places like Andrew Square a great candidate for public art.

Building Design and Character

- Buildings should create well-defined public spaces and maintain a human scale at the ground level. Whether it's a courtyard, a through-block pedestrian connection, or a landscaped dog run, carving these spaces out of building footprints not only reduces building scale, but provides the secondary network of access and places that good building blocks rely on for success.
- Bold and inventive site design should incorporate public art, innovative landscape design, and community focused uses to enliven the public realm across the district.
- Distinctive, place-specific design, durability and long-term sustainability should drive architectural character of all new construction.
- Architecture that is expressive of the new trends in housing and derived from the unique mixed-use nature of this district is encouraged.
- Façade materials and expressions must be rich with detail and scale-giving elements to contribute to a distinctive skyline on Boston.
- Higher profile buildings located in the north and south gateways (300 foot height zones) where the district's tallest buildings will be built will have the added responsibility of not only scaling building massing in a way that is sensitive to pedestrians, but also be designed to take advantage of the more distant views, creating a beacon that helps establish these important nodes, making them readily identifiable from both near and far.



Figure 126. Opposite: Diagram depicting zones for creation of

people-centric street-scape

Figure 125. Institute of Contemporary Art, South Boston Waterfront

Streetwall: active and transparent street wall with retail or other public uses

Frontage Zone: provides space for outdoor activities and

cafes

reserved for

unrestricted pedestr movement and

accessible to all

Greenscape/Furnishing Zone: provides space for trees, lights, signage, and bike racks, etc. Cycle Track: bicycle C facility physically s separated from s traffic and pedestrians



Figure 127. Ice cream shop in Davis Sq, Somerville, MA



Curb Zone: provides barrier between traffic and sidewalk activities, can accommodate some signage, meters, bike racks.

Conceptual Street Section Layouts

In order to transform existing streets into more complete streets, dimensional setbacks will be specified through zoning so additional space can be available for these improvements.

Following a more comprehensive transportation/traffic study of the area, more clarity on the functional design needs of the roadway network will be available. The total space needed for existing and future streets has been planned to be flexible enough to accommodate several alternative layouts, all which fit into the same standard City dimensions. The presented conceptual street section layouts and renderings include existing roadways where additional space is needed, and important new streets that are part of the future envisioned network. It is important to note that the term "right-of-way" (ROW) refers to sidewalks, bicycle facilities and streetscape/landscape areas, not just the vehicle travel lanes.

Dorchester Avenue

By providing 20' setbacks on the west side of the street and 10' on the east side, the Dorchester Ave right-of-way can increase from 60' to 90' wide. This extra dimension will allow for generous sidewalks, streetscape/landscape elements, curbside parking, and public spaces such as sidewalk cafes. Protected bicycle tracks can be provided in each direction and this added dimension will allow for the addition of turning lanes for vehicles as the corridor redevelops and if capacity demand dictates.

Old Colony Avenue

By providing 5' setbacks on both sides of the street, the Old Colony Ave right-of-way can increase from 80' to 90' wide. This extra dimension will allow for wider sidewalks and streetscape/ landscape elements. It will also allow for the Boston Bike Network Plan's recommendation to provide protected bicycle tracks in each direction and enough flexibility to maintain the vehicular lane capacity if absolutely necessary.

D Street

By providing 15' setbacks on both sides of the street, the currently constrained D Street right-of-way can increase from 50' to 80' wide. This extra dimension will allow for wider sidewalks and streetscape/ landscape elements. It will also allow for bicycle accommodations, curb-side parking and the flexibility to add turning lanes for vehicles if necessary as the neighborhood grows (this includes the envisioned extension of D Street west of Dorchester Avenue into the new network of streets).

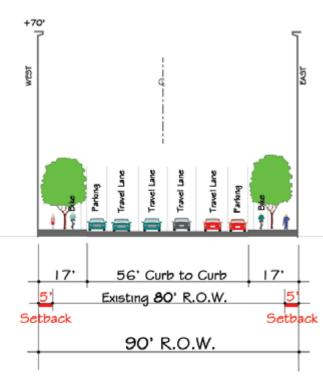


Figure 128. Old Colony Ave Conceptual *R.O.W. Section*

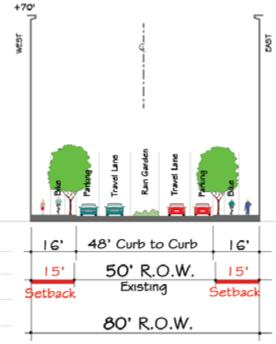


Figure 130. D Street Conceptual R.O.W. Section

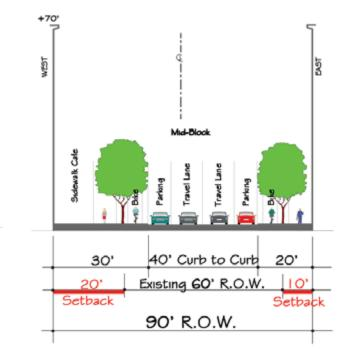


Figure 129. Dorchester Ave Conceptual *R.O.W. Section*

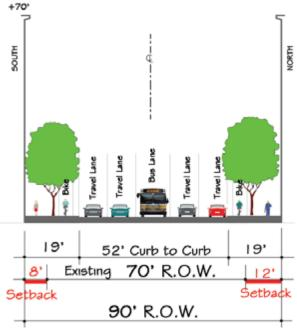


Figure 131. Southampton Street Conceptual R.O.W. Section

tual

Draft 06.08.16

FRAMEWORK

135

Southampton Street

By providing 8' setbacks on the south side of Southampton Street and 12' on the north side, the right-of-way can increase from 70' to 90' wide. This extra dimension will allow for generous sidewalks, streetscape/landscape elements and protected bicycle tracks in each direction. Also this dimension will allow for the addition of bus priority lanes while maintaining the existing vehicular lane capacity if needed.

Boston Street

By providing 10' setbacks on the west side of the street, the Boston St right-of-way can increase from 60' to 70' wide. This extra dimension will allow for widened sidewalks, streetscape/ landscape elements and protected bicycle tracks in each direction.

Ellery Street (New)

Ellery Street (New) extends from Dexter Street at the southern end to a new east-west cross street midway between Dorchester Avenue and Old Colony intersection and the C Street Extension (see Figure 69 on page 80). The roadway elements of this new north/south street will require an 80' dimension and would include generous sidewalks, streetscape/landscape elements, curbside parking, and protected bicycle tracks in each direction. One lane in each direction is assumed with the flexibility to add turning lanes for vehicles if absolutely necessary. Also envisioned for this corridor is a linear north/south park that would require up to an additional 60' of width.

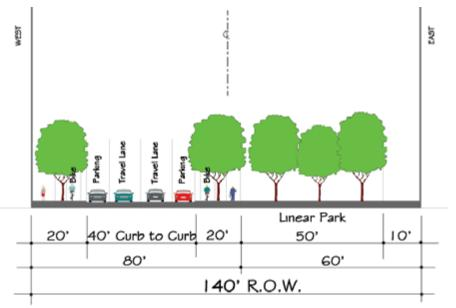



Figure 132. Ellery Street (New) "Green Corridor" Conceptual R.O.W Section

Figure 133. Opposite: Conceptual drawing of public realm along "Green Corridor" Ellery Street (New)



FRAMEWORK

Figure 134. South Boston Street Festival



Western Edge/Service Road

The roadway elements of this new north/south street running along the rail lines on the west side will require a 70' dimension. This roadway is envisioned to provide both capacity and an organizing element for site access for loading and parking. Since the western edge is uninterrupted with cross streets, a continuous north/south bike/pedestrian trail connection could be provided.

Connecting Roadways

Other new connecting east/west roadways (including those between Old Colony Avenue and Dorchester Avenue), should be a minimum of 50' wide. This dimension will allow for sidewalks, streetscape/landscape elements, bicycle accommodations and one vehicular lane in each direction. Curb-side parking would require additional width, but should be determined by future land uses and at the discretion of private development teams, and will not be considered a public benefit.

Service Access

Service access shall not be off Dorchester Avenue or the east side of Ellery Street (New) Street. Secondary service streets and service access parallel to Dorchester Avenue and Ellery Street (New) Street or on streets perpendicular to Dorchester Avenue (see Illustrative Plan) are encouraged. Service entries and areas may not occupy more than 25 % of the frontage of any building along the west side Ellery Street (New) Street. Service Access for 21st century industrial uses are envisioned along West Edge/Service Road.

Figure 135. Below: Conceptual drawing of Service Road along the tracks



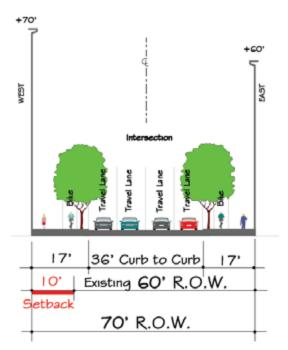


Figure 136. Boston Street Conceptual R.O.W. Section

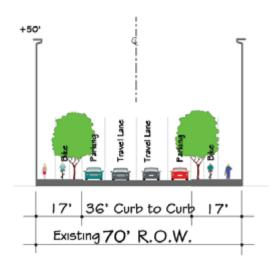


Figure 138. Preble Street Conceptual R.O.W. Section

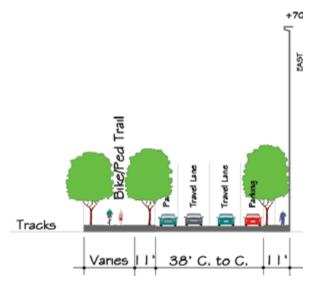


Figure 137. Western Edge Road along the Tracks (Service Road) Conceptual R.O.W. Section

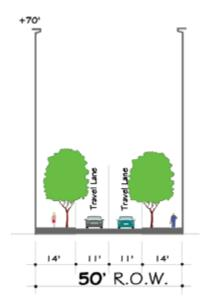


Figure 139. Typical East/West Conceptual R.O.W. Section

SUSTAINABILITY GOAL

Establish Boston's first carbon-free/climate-ready district. The new projects and buildings in the PLAN: South Boston Dorchester Ave study area offer an unprecedented opportunity to show case the next generation of high performance green buildings. The limited existing infrastructure and large tracks of land available for development offer an equally unprecedented opportunity to show case neighborhood scale sustainability and climate change ready practices including "green infrastructure", district energy, and area wide flood proof elevation.

OVERVIEW

Interwoven into Boston's "Innovation leader" brand are an ever growing cohort of high performance green buildings. Driven by market demand, LEED Gold and Platinum buildings are becoming the norm for new construction. For developers, owners, and occupants alike, green buildings are paying dividends far beyond reduced energy and water expenses. Likewise resiliency strategies are delivering benefits beyond infrastructure and buildings and now include both short and long term social and economic benefits.

RECOMMENDATION

- Establish a sustainability leadership position and brand of carbon-free/climate-ready development for the study area and subdistricts.
- Support Boston's 2050 greenhouse gas (GHG) emissions reduction goal of carbon neutrality by setting progressively increasing building and area carbon reduction standards so that all new construction is net carbon neutral by 2030.

Sustainable Development

- Set LEED for Neighborhood Development Gold as a minimum standard to ensure comprehensive sustainability at the district and neighborhood scale.
- Set LEED Platinum as the goal and LEED Gold as the minimum standard for all new buildings.
- All new buildings should include innovative strategies and technologies for building-integrated and on-site renewable

Preparedness and Resiliency

- uses



energy and, at a minimum, must include some on-site solar renewable energy.

• All new street configurations and buildings should be sited to optimize building solar orientation

• Through building and site design, ensure preparedness for the effects of climate change including sea-level rise, heat waves and severe storms.

• All new and significantly renovated residential buildings must include passive survivability features and practices that allow extended resident sheltering in place including resilient energy supply (e.g., solar PV, energy storage, combined heat and power systems), cool/warm community rooms, and emergency supplies.

Green Infrastructure

 Limit the pollution and disruption of natural hydrology through individual site and larger-scale green infrastructure to manage stormwater through structural controls and non-structural means including landscaping, groundwater infiltration and vegetated roofs.

• Minimize heat island effect with open space, vegetated roofs, cool roofs and hardscape materials with a solar reflectance index (SRI) of at least 29.

• Minimize the area of paved surface so that it is no greater than necessary to meet the needs of existing and new

District Energy Infrastructure Planning and Development

• Explore creation of a district energy plan among utilities and city entities that can showcase a new way of building and sustaining a district over time

...in progress

Draft 06 08 16

INPLEMENTATION



URBAN DESIGN RECOMMENDATIONS

The urban design recommendations that follow are intended to inspire inventive and creative ways to sculpt the form of the buildings, add character and place making opportunities both at the street level and above.

These guidelines are intended to promote the future form of the district to be creative and of human scale. While they define limits of size and form they are not intended to prescribe a predetermined massing outcome. Inventive design solutions that add vitality to the streetscape and variations to the buildings are encouraged. In both the streetscape as well as building design, individual projects should strive to create a district that is cohesive as a whole and not simply the sum of the parts.

Any dimensional inconsistencies that arise from these recommendations shall be resolved through Article 80, RDA, and PDA processes. The recommendations are not intended to create uniform, predictable formulaic architecture.

Maximum Lot Coverage

Only the projects that go above the base zoning will be required to build the new public realm through a combination of streets, sidewalks and open space at ground level based on a maximum lot coverage (see Figure 140 on page 145.)

- Zone 1: up to 100 % lot coverage allowed, set back requirements will still apply
- Zone 2: up to 60 % lot coverage allowed, set back requirements will still apply
- Zone 3: up to 50 % lot coverage allowed, set back requirements will still apply

In all zones, the remainder of the site (un-built portion) must be used for creation of streets, sidewalks, open space, through block connections as described in the *Conceptual Street Section Layouts* in the Placemaking Section (p 128) of this document.

Streets, Sidewalks and Building Setbacks

All projects are required to meet setbacks from property lines to

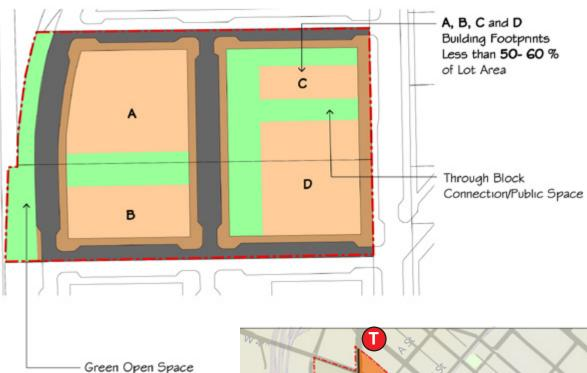
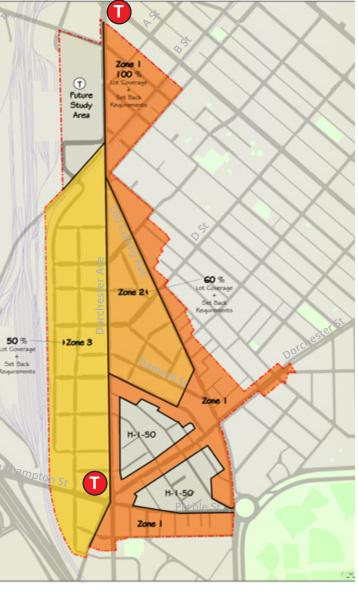


Figure 141. Lot coverage recommendations for creation of open space, streets, sidewalks, and through-block connections

Figure 140. Lot coverage recommendation zones



accommodate appropriate R.O.W for new and expanded streets and sidewalks and to meet Complete Street standards and open space as described in the Placemaking Section of this document (see Figure 142 on page 147).

Minimum setbacks from property lines to accommodate streets and sidewalks requirements apply to all parcels. See Figure 142 on page 147 for dimensions for each street frontage.

- 1. Minimum set back of buildings above 45 feet or podium height, for frontage along (see Figure 144 on page 149:
 - Dorchester Ave: minimum 30 feet
 - Old Colony Ave : minimum 30 feet
 - All other streets: minimum 15 feet
- 2. On large development parcels, additional north/south service streets parallel to Dorchester Ave are encouraged to create an intermediate scale of block sizes as well as reduce the traffic load on Dorchester Ave. and Old Colony Ave.
- 3. No curb cuts shall be granted on Dorchester Ave. All service, parking, drop off, and other uses requiring vehicular access must be off new interior streets.
- 4. Adjustments to street network in Illustrative Plan (page 80) may be requested of the BRA and BTD through Article 80 review and shall be granted for parcels where current alignment can be demonstrated to result in an undue hardship and an unbuildable lot, and if the realignment is demonstrated not to produce an adverse pedestrian, bicycle, vehicular traffic flow.

Building Street Edge

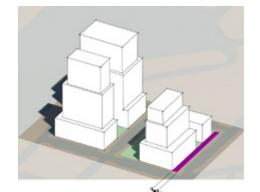
Building street edges must contribute to reinforcing the land use character and, placemaking character of the street as described in the Land Use and Placemaking sections of this document.

Street edges must contribute to street level activity and engage the public realm through programming and design.

Even in service areas and service streets, attention must be paid to the design of building edges and ensure their positive contribution to the public realm.

Street Wall

 Blocks longer than 300 feet are strongly discouraged. Projects with a street frontage that is three hundred (300) feet or longer shall include a publicly accessible through block connection. The connection may be indoors or outdoors.

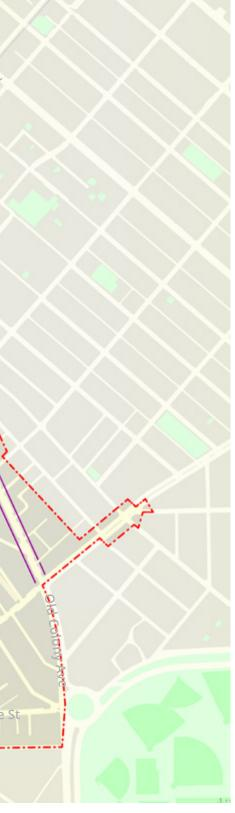


Building setback from property line for creation of R.O.W.



Figure 142. Property line setback requirements for creation of R.O.W.s

IMPLEMENTATION



Setbacks for Additional R.O.W. for Existing Streets

R.O.W Dimensions for New Streets

Through block corridors are encouraged to coordinate with existing corridors and open space. Open to sky public through-block connections may be used as part of the calculation of the lot coverage and count towards open space requirements.

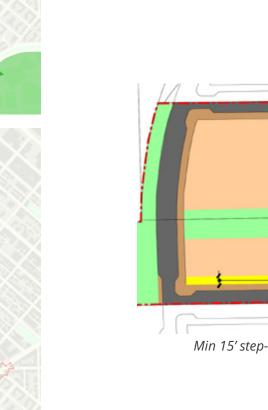
- The continuous building face of taller elements of a building above 70 feet must not exceed 200 feet.
- 1/3 of a street wall up to a maximum of 60 feet width may include the taller building element coming down to the street level.
- Proposed Projects shall infill at least 75% percent of the street frontage to achieve a continuous ground level experience for pedestrians.
- Proposed Projects shall maintain 50–60% percent transparency of ground floor street wall along Dorchester Ave, Old Colony Ave and Ellery Street (New). Transparency calculations do not include garage entrances, loading docks, egress doors, utility vaults, and service areas.
- Curb cuts should be minimized in locating service and parking access points. A maximum entrance width of 30 feet and a minimum distance between entrances of 60 feet are preferable. Careful consideration should be given to evening illumination levels of parking garage entries. Service doors, when not in use, should be closed to maintain the street wall.

Open Space & Public Realm

- All projects will be required to adhere to set-back requirement for creation of R.O.W. Only the projects that go above the base zoning will be required to build the new public realm through a combination of streets, sidewalks and open space at ground level based on a maximum lot coverage (see Figure 140 on page 145.)
- Innovative approaches to providing additional open spaces will be encouraged. Balconies, terraces, accessible roof tops and other means of providing above grade amenities are encouraged.
- All projects in this district must provide a minimum of 12.5 % of the site area devoted to publicly accessible open space, but not in lieu of at-grade open space.
- Projects that cannot provide the required open space on site due to limitations of site configuration or site constraints that make it impractical may provide additional public benefits described in "Public Benefits" section in lieu of the open space. This determination shall be made by the BRA.

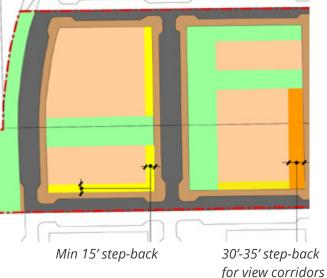






Minimum 15' step-back

Minimum 15' step-back



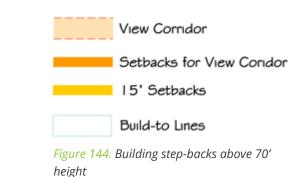
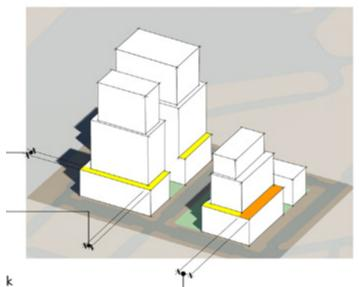


Figure 143. Conceptual diagrams illustrating open space connectivity and retail corridors

Commercial ground floor corridor
Connections to existing open space
Green space



30' - 35' step-back for view corridor



Bonus Height: Architecture

In all cases, the maximum bonus heights shall only be granted, if it is shown to add to a variety of heights and massing in relationship to adjoining parcels, as well as the overall views of district skyline.

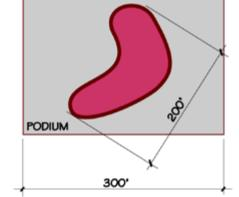
Buildings in the bonus height zone are expected to be innovative in their architecture, use of quality materials and slender massing to

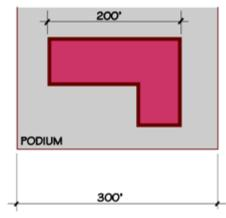
- Create a distinctive character to each block and overall district
- Create an inventive building design that respects the districts distinctive character
- Create a neighborhood character of a high quality.

Podium Design Guidelines

The building podium (45 -70 foot) in all zones is defined by the following guidelines:

- Create a base that allows for a non-habitable zone that is more resilient to climate change and sea-level rise.
- Allow for a flexible zone with large floor plates that can • accommodate a wide variety of uses.
- Provide a more pedestrian scale to taller buildings at street level.
- Provide a transition of heights to surrounding neighborhoods.
- Provide a "shelf" to reduce wind impacts at street level.
- Use podium to create varied street wall heights between 45-70 feet.
- Allow taller tower elements to occupy no more than 1/3 of the street wall along any street frontage.
- Ground level must have a minimum of 60% active non parking related uses that are located along the street frontage, and must be public uses such as retail, lobbies, civic/cultural/retail/ industrial uses (in accordance with use sub-areas).
- Ground level uses must maintain a minimum of 60% transparency of street wall, to achieve a continuous, engaging urban ground pedestrian experience.
- Podiums may accommodate full floor plate garage above the . first level above street level.





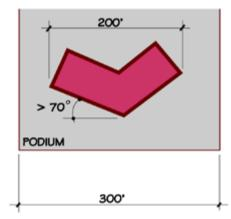


Figure 145. Maximum dimension of podiums and towers above the podium

- - accessible 24/7.

• In Use Zones 1 and 2 podium may accommodate housing on second floor and above, and is allowed on the first floor in Use Zones 3 and 4.

• May accommodate a wide range of mix of uses that contribute to the overall mixed use district character and contribute to the overall development goals of the district.

Along the western edge, may include a mix of R&D, incubator uses, low impact industrial uses and other future uses that have low environmental and traffic impact and potential for new employment opportunities.

Where the podium includes structured parking, the above grade parking must be clad with the same or similar cladding system as the rest of the buildings and make the garage portion indistinguishable from the rest of the building in terms of its exterior appearance (materials, fenestration pattern, and overall design).

Must accommodate the required setback for streets, sidewalks, open space as defined in Figure 142 on page 147

• Where the podium has a continuous street frontage of 200 feet or more, a publicly accessible through block connection must be provided of a minimum 50feet in width. Such a connection may be indoor or outdoor but remain publicly

• Through block connections that are open to the sky may be excluded in calculating lot coverage.

For every 50,000 gross square feet of ground floor leasable retail space, a proposed project must provide up to 2,000 gross square feet of leasable space for a small retail business.

Draft 06 08 16

Building Form and Design

Building massing, heights, setbacks, floor plate sizes, are all elements that contribute to defining the form of an individual building as well as district. All are equally important to consider while designing a high-rise building. Building form also defines the environmental impacts that a building has on the public realm. The form based recommendations are intended to address both. This new district is going to be defined as much by the quality of its public realm as it is by its mix of uses and overall imageability as a new place in the city both at the street level as well as above.

200 FEET HEIGHT ZONE	BLDG HT	AVERAGE FLOOR PLATE
Commercial/R&D/Lab/ Industrial*	70-150 ft	25,000 sqft
Commercial/R&D/Lab/ Industrial*	150-200 ft	20,000 sqft
Residential	70-150 ft	12,000 sqft
Residential	150-200 ft	8,000 sqft

Figure 146. *see use zones diagram Figure 71 on page 85

> 200 FEET HEIGHT ZONE	BLDG HT	AVERAGE FLOOR PLATE
Commercial/R&D/Lab/ Industrial*	70-200 ft	25,000 sqft
Commercial/R&D/Lab/ Industrial*	200-300ft	20,000 sqft
Residential	70-200 ft	12,000 sqft
Residential	200-300 ft	8,000 sqft

Figure 147. *see use zones diagram Figure 71 on page 85

Setback of Taller Building Elements

Spacing Between Taller Building Elements (Above 70 Feet)

- •

• Setbacks may be defined by view corridors, heights of buildings, floor plate sizes, frontages on streets, spacing between buildings etc.

Building elements taller than 70 feet must be set back minimum of 25 feet from the abutting property line.

• All building elements above the podium height of 45-70 feet must be set back a minimum of 15 feet.

1. To the extent possible, taller portions of building should not be aligned north/south to avoid creating a "perceived wall" as seen from the adjoining residential neighborhood.

2. Tall elements should be shaped/aligned to maximum energy efficiency and also minimize uniformity of architecture and massing between adjoining buildings and blocks.

3. Taller portions of buildings above 70 feet should not exceed a maximum 200 feet length of continuous face of building element above podium.

4. The taller tower portions of the building must be sculpted to create a varied and distinctive building design.

5. Spacing between building elements taller than 70 feet must follow the following guidelines in order to provide sufficient daylight at street level and reduce the perception of a "wall"

• Buildings perpendicular without overlapping faces: min 60 feet spacing

• Buildings perpendicular with overlapping faces: min 80 feet spacing

• Buildings with longer faces parallel to each other, less than 1/2 the longer faces overlapping each other: min. 80 feet spacing

• Buildings with longer faces parallel to each other with more than 1/2 of one longer face overlapping the other: min 120 feet spacing

Buildings not parallel to other: min spacing 80 feet between the closet points of the two buildings

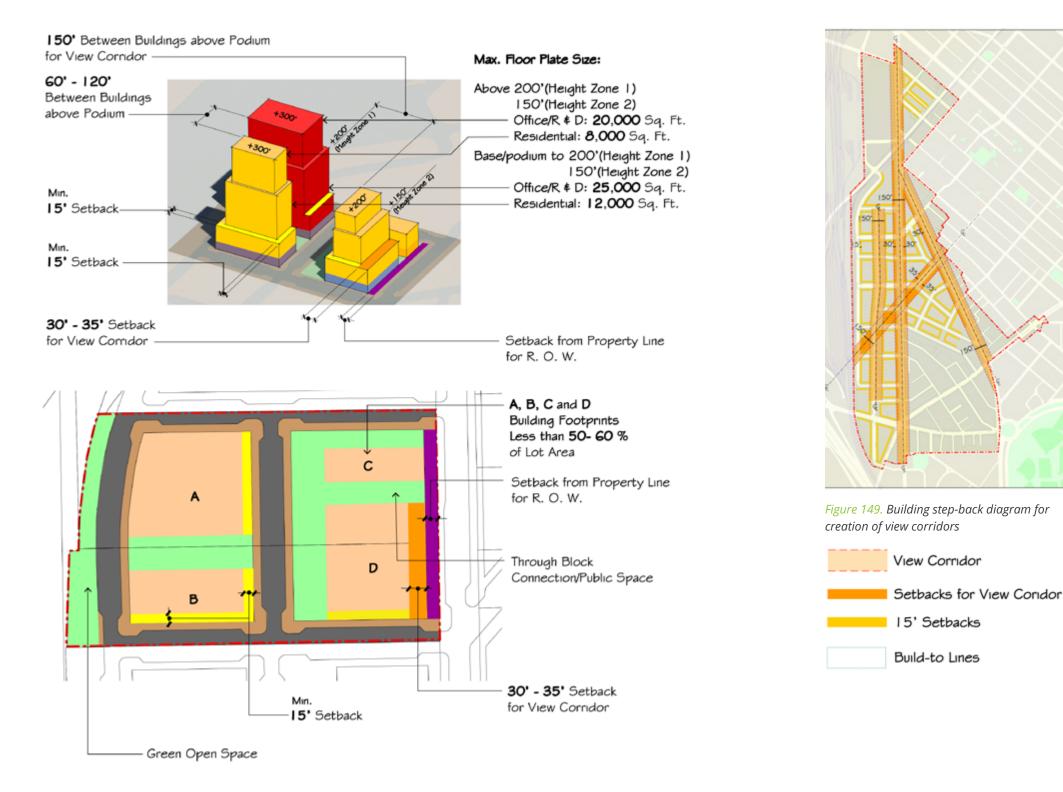


Figure 148. Dimensional regulations for creation of R.O.W., open space network, and view corridors

> Figure 150. Spacing between buildings for creation of view corridors

View Corridors

- . R.O.W

.

.

- R.O.W
- R.O.W

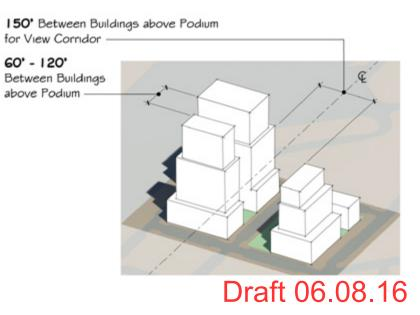
View corridors are identified along the four primary mobility corridors and help orient people by framing key views beyond the district. Buildings within the four identified view corridors must follow property line setback (see Figure 149) and must not exceed 70 feet in height. The four view corridors are as follows:

D Street View Corridor: 75 feet from center line of R.O.W

Old Colony Ave View Corridor: 75 feet from center line of

Dorchester Ave View Corridor: 75 feet from center line of

Ellery St (New) View Corridor: 75 feet from center line of



COORDINATION OF DEVELOPMENT AND BENEFITS

GOAL

Using the base as-of-right Floor Area Ratio (FAR) of 2 and a 45 feet height, distinct zones will be created that allow for added density, though still limited by height restrictions, set-backs, streets, and sidewalks.

OVERVIEW

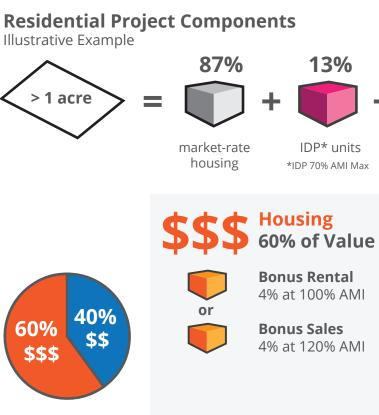
Using a formula where 60% of the benefits from the added density are used for middle-income housing, and 40% of the benefits are used for other benefits including open space, affordable retail/amenities, civic/cultural/art space, 21st century industrial for artists/entrepreneurs, highly energy efficient buildings a development project would be able to provide 4% of the total units to middle-income housing (in addition to the required 13% of total units dedicated to moderate-income housing under the Inclusionary Development Policy), and 18% of the first floor space as affordable to a local retailer or 21st century industrial uses, or 13% of the first floor space provided as cultural/community space.

Rationale

Using the zoning tool of bonus density, the goal is to create a new district that has a distinctive mix of uses, built around the concept that an increase in height and density is allowed in return for a wide range of public benefits, provided in a predictable way. While it is anticipated that much of the new development will be housing, the two gateway zones likely will be developed with more of a mix of commercial, office/R&D, retail, cultural uses, in addition to housing. Retail will be focused primarily on Dorchester Avenue with smaller nodes along Old Colony Avenue. Industrial and other uses will be concentrated along the rail tracks. In all zones, residential uses would be allowed above the base height of 45 feet.

Density Bonus

Allocation of Value Capture to Benefits



HH Size/ Bedrooms	IDP Rental 70% AMI Income Max	IDP Sales 80% AMI Income Max	IDP Sales and Density Bonus Rental 100% AMI Income Max	Density Bonus Sales 120% AMI Income Max
Studio	Income < \$48,100 Max Rent = \$1,065	Income < \$54,950 Max Sales = \$141,800	Income < \$68,700 Max Rent = \$1,521 Max Sales = \$191,300	Income < \$82,450 Max Sales = \$236,000
1-bedroom	Income < \$54,950 Max Rent = \$1,242	Income < \$62,800 Max Sales = \$175,900	Income < \$78,500 Max Rent = \$1,774 Max Sales = \$228,500	Income < \$94,200 Max Sales = \$280,800
2-bedroom	Income < \$61,850 Max Rent = \$1,419	Income < \$70,650 Max Sales = \$206,100	Income < \$88,300 Max Rent = \$2,027 Max Sales = \$265,800	Income < \$105,950 Max Sales = \$325,500
3-bedroom	Income < \$68,700 Max Rent = \$1,597	Income < \$78,500 Max Sales = \$236,000	Income < \$98,100 Max Rent = \$2,281 Max Sales = \$303,100 Draft (Income < \$117,750 Max Sales = \$370,200 06.08.16 157



streets & on-site open space

or

or

or

\$\$\$\$\$

additional value capture

+



Local Retail Space 18% of 1st floor

21st-century industrial 18% of 1st floor

Cultural/Community Space 13% of 1st floor

Additional Open Space for the district

RECOMMENDATIONS TABLE

Overview

Implementing the recommendations from this Plan will be an ongoing process that will happen over the next 15 to 20 years. Over this time period best practices will continue to evolve. It is vital that the recommendations presented here are seen as parts of a living document that will adapt over time. No single City department can implement the Plan on its own, but through current guidelines and policies the work to implement the framework will begin.

The following recommendations table is organized by topic, paralleling the framework outlined in the Plan. For each recommendation, the chart indicates the time frame in which implementation can be expected to occur, the department(s) that will be involved, and whether the recommendation is a policy or a guideline. Many of the medium- and long-term recommendations in the Plan will be dependent upon availability of funding as well as coordination and cooperation with other City and state agencies, private property owners, resident stakeholders, and advocacy groups. The BRA will help to coordinate the implementation of this Plan.

The recommendations chart provides the community, the City, State, and the BRA a guide and a framework for how the elements of the Plan can be accomplished through coordination with other departments.

Definitions

Underway - already in process Short-Term - 0-3 years

Policy (P) – a course or principle of action adopted by the City of Boston, the Commonwealth of Massachusetts or the federal government. Policies listed in the chart may be existing or new.

adopted.

Development-Specific – guidelines or policies with direct relevance to the Article 80 Review Process.

- Medium-Term 3-10 years
- Long-Term 10-20+ years

Guideline (G) – a general rule or principle that the City will follow while guiding the Plan's implementation, but which has not been formally

Acronyms and Abbreviations

- AAB Architectural Access Board
- ADA Americans with Disabilities Act
- ADAAG Americans with Disabilities Act Accessibility Guidelines
- Assessing Assessing Department
- **BPHC** Boston Public Health Commission
- **BPRD** Boston Parks and Recreation Department
- BRA Boston Redevelopment Authority
- **BTD** Boston Transportation Department
- **BWSC** Boston Water and Sewer Commission
- DCR Department of Conservation and Recreation
- DND Department of Neighborhood Development
- **EEOS** Environment, Energy and Open Space Cabinet
- **Elderly Comm. Elderly Commission**
- **ENV** Environmental Department
- MassDOT Massachusetts Department of Transportation
- MassPort Massachusetts Port Authority
- MBTA Massachusetts Bay Transportation Authority
- MOAC Mayor's Office of Arts & Culture
- OED Mayor's Office of Economic Development
- ONS Mayor's Office of Neighborhood Services
- PIC Public Improvements Commission
- PWD Public Works Department
- Treasury Treasury Department
- USPS United States Postal Service

Draft 06 08 16

TOPICS	TIME FRAME	RESPONSIBILITY	STRATEGY
LAND USE			
Use Types			
Create new zoning for land use, dimensions and design as defined in PLAN: South Boston Dorchester Avenue Strategic Plan.	Underway	BRA	Р
Coordinate the creation of a "complete district" over time that allows for multiple uses, a variety of connections and open space, and a diversity of populations.	Underway	BRA & all City depts.	Ρ
Create a range of housing typologies for live/ work, micro and compact living, and family sized units.	Underway	BRA, DND	Ρ
Create ground floor amenities that are accessible to general public activating street edges.	Development- Specific	BRA	Ρ
Establish, within various corridors, a variety of uses and employment opportunities.	Development- Specific	BRA, OED	Р
Allow for 21st century industrial/maker space along tracks.	Underway	BRA (MOAC assist)	Р
Create a land use category flexible enough to encompass all of the "maker" uses.	Underway	BRA (MOAC assist)	Р
Define gateway zones to encourage TOD with higher FAR and heights allowed.	Underway	BRA	Р
As land uses change, preserve space for the creation of additional access points to Andrew and Broadway Stations with new headhouses on the surface.	Long	MBTA/BRA	G
Density Bonus Tool			
Create new zoning that provides predictable entitlements at base and bonus density levels.	Underway	BRA	Р
Create a 60/40 split for bonus density benefits that will be targeted 60% for middle-income housing and 40% for other benefits (to include open space, affordable commercial space, civic/cultural/art space, 21st century industrial space for artists/entrepreneurs, affordable neighborhood retail and amenities).	Underway	BRA (MOAC assist)	P/G

TOPICS	
Commit to a variety of implementation strategies (both existing and yet to be create that can realize public benefits identified through the planning process.	d)
HOUSING	
Housing Affordability & Equity	
Accelerate housing production to address tremendous demand and escalating costs.	
Devise ways to include higher levels of affordablility in private market developments	5.
Ensure all as-of-right projects achieve afforda housing goals for the Inclusionary Developm Policy by incorporating this policy into zoning	ent
Encourage building affordable units on-site instead of off-site.	
Support the Housing a Changing City goal to ultimately achieve 23% districtwide income- restricted housing by incentivizing developer to build beyond Inclusionary Development requirements through voluntary programs, s as density bonuses and compact units.	
Work closely with community development corporations and other non-profit housing developers to identify and fund affordable housing developments.	
Provide case management and policy support tenants threatened by displacements throug the Office of Housing Stability.	
Help existing low income, disabled, and elde home owners remain in their homes with the assistance of the Boston Home Center home repair programs and property tax assistance	e
Housing Typology	

Support greater diversity of housing types through a robust buildout of residential units that vary in size and configuration and support different ways of living and working. Achieve this through deed restrictions for middle income affordable units and density in exchange for additional deed restricted middle income units.

	TIME FRAME	RESPONSIBILITY	STRATEGY
	Underway	BRA	P/G
	Underway	BRA/DND	Р
	Short	BRA/DND	Р
le nt	Short	BRA	Ρ
	Development- Specific	BRA/DND	Р
ch	Underway	BRA/DND	G
	Underway	DND	Ρ
to	Underway	DND	Ρ
,	Underway	DND	Ρ
ne s.	Underway	BRA/DND	Ρ
		Draft 06	.08.16

161

TOPICS	TIME FRAME	RESPONSIBILITY	STRATEGY
Balance middle, moderate, and lower income affordable units with market rate housing to develop a range of housing for rental or sale. This will be achieved through a combination of inclusionary zoning (targeting moderate income), density bonuses and compact living incentives (targeting middle income) and affordable housing development projects (targeting lower income).	Underway	BRA/DND	Ρ
OPEN SPACE			
Open Space Network and Design			
Work with developers to achieve a goal of creating open space in the district of at least 8-12 acres.	Underway	BPRD, BRA	Ρ
Encourage a mix of quality parks, including linear, pocket, and large open spaces: allow for a variety of spaces/uses, such as children's plays, community gatherings, and public art venues aligned to the "maker" spaces proposed for the district.	Underway	BPRD, BRA	Ρ
Ensure minimum open space per project by drafting bonus zones with 50-60% lot coverage requirements to have each private project provide 12.5% of site for publicly accessible open space.	Underway	BPRD, BRA	G
Create a Linear Park one mile long and 50' wide along Ellery Street (New) through a continuous north/south series of park segments fronting on Ellery Street (New) through required zoning lot coverage.	Underway	BPRD, BRA	Ρ
Explore creation of a Neighborhood Park for more passive and gathering-focused activity.	Underway	BPRD, BRA	G
Explore an expanded right-of-way along the rail corridor to accommodate a continuous Recreational Path extending north/south through the new district. Create separated paths for pedestrian and bicycle traffic. Allow for sufficient space to establish a landscape buffer on both sides.	Underway	BPRD, BRA	G
Site open spaces to link & contribute to the larger open space network.	Underway	BPRD, BRA	G

TOPICS	TIME FRAME	RESPONSIBILITY	STRATEG
Connect Moakley Park and the Fort Point Channel & Harborwalk through new public realm and wayfinding.	Short, Medium	BPRD, BRA	Р
Ensure public park designs meet BPRD's goals for all public parks per the Goals and Objectives of the City's Open Space and Recreation Plan 2015-2021.	Short	BPRD	Ρ
Create Moakley Park design master plan and conduct a needs assessment to reflect the current needs of the neighborhood.	Short	BPRD	G
Work to ensure development along Recreational Path addresses windows, secondary entries, passive amenities (seating) and bicycling amenities (water fountains, bike maintenance stations) as well as way-finding signage to contribute to corridor functionality.	Development- Specific	BPRD	G
ECONOMIC DEVELOPMENT			
Existing Business Preservation			
Support and enhance existing businesses, especially local businesses, within the district.	Underway	OED	Р
Attract new businesses to the district, especially those that complement and support existing local businesses and those of the future.	Short	OED	Р
Explore legacy leaseholds for existing small businesses.	Short	OED	G
Ensure existing businesses have access to career services such as training, and funding so they can continue to be viable enterprises.	Underway	OED	Ρ
Coordinate with the Boston Private Industry Council (PIC) to provide grant writing and other technical assistance for local businesses to access the Workforce Training Fund to train employees.	Underway	OED	G
Increase awareness of the Workforce Training Fund, a grant program managed by the Commonwealth Corporation, to ensure more local businesses are informed of funding resources to support training of incumbent employees.	Short	OED	Ρ

PLAN: South Boston Dorchester Avenue | Planning Report 162

TOPICS	TIME FRAME	RESPONSIBILITY	STRATEGY
Work with Boston-grown small businesses to identify and share best practices.	Short	OED	G
Job Creation			
Recommend certain business categories be "allowed" in all Neighborhood Shopping, Local Convenience, and Community Commercial Districts: laundry, local retail, barber/beauty shop (with appropriate licensing), outdoor sale of garden supplies, public art display space, restaurant with seating for 49 and under, theater with seating 49 and under, music store, music repair store, photocopying establishment, open space recreational building, museum, etc.	Short	BRA/OED	G
Explore proposing policy or a practice for local Tax Increment Financing (TIF) or similar agreements intended for property owners or small businesses seeking to make new investment and create jobs in district.	Short	OED	G
Apply recommendations that align with the Small Business Plan to focus on increasing available, affordable space for small businesses and improve coordination and navigation of small business real estate market.	Short, Development- Specific	OED	G
Explore establishing a South Boston Main Street District for Dorchester Avenue (and along West and East Broadway).	Short	OED	Р
Encourage affordable commercial space in new or existing development.	Short, Development- Specific	BRA	Р
Encourage artist and maker space in new developments.	Short, Development- Specific	BRA, MOAC, OED	G
MOBILITY & CONNECTIVITY			
Multimodal Network			
As redevelopment occurs, ensure that new streets form a dense, walkable, bikeable, human-scaled network between Old Colony Ave and Dorchester Ave.	Medium, Long	BRA, BTD, PWD	G

TOPICS
In conjunction with new development, plan for a connected grid of new streets to create a dense walkable, bikeable, human-scaled network west of Dorchester Ave.
Apply the City's Complete Streets guidelines to all new streets in new district.
As opportunities arise through new development, make changes to existing streets throughout the network according to the City's Complete Streets guidelines, so they are safer and more pedestrian and bicycle friendly.
Define setbacks to accommodate Complete- Street improvements for all major roads in the new district.
Support and provide the ability for protected cycle tracks on Old Colony Ave continuing on to Dorchester Ave connecting Moakley Park to South Bay Harbor Trail.
Support and provide the ability for bicycle accommodations throughout the study area and create protected cycle tracks on major corridors
Explore the creation of geometric and safety improvements for all users at the intersection o Old Colony Ave and Dorchester Ave, particularly for pedestrians and cyclists.
Explore improved safety options for all users at Andrew Square, particularly for pedestrians and cyclists.
Pursue improved ADA access and improved pedestrian and bicycle connections on both sides of the Dorchester Avenue Bridge over the Bypass Road.
Where appropriate, explore the possibility of raised intersections.
Pursue improved pedestrian and bicycle conditions on Southampton Street Bridge, 4th Street Bridge, D Street, Broadway Bridge, Broadway, and Boston Street.

	TIME FRAME	RESPONSIBILITY	STRATEGY
a e, st	Medium, Long	BRA, BTD, PWD	G
	Medium, Long	BRA, BTD	Р
5	Short, Medium	BTD, PWD	Ρ
	Short	BRA	Ρ
	Medium	BTD, PWD	G
nd rs.	Medium, Long	BRA, BTD, PWD	Ρ
of y	Medium	BTD, PWD	G
t d	Medium	BTD, PWD	G
9	Medium	MassDOT, BTD, PWD	G
	Medium	BRA, BTD, PWD	Р
	Medium	BTD, PWD, MassDOT	G

TOPICS	TIME FRAME	RESPONSIBILITY	STRATEGY
Improve multimodal connectivity to Summer Street/downtown by continuing to work with MassDOT on the reopening of Dorchester Ave between the Post Office and Fort Point Channel.	Underway	BTD, PWD, MassDOT, USPS	G
Pursue improved pedestrian and bicycle connections across Old Colony, Broadway, Dorchester Ave, Dorchester St and Moakley Circle.	Medium	BTD, PWD, MassDOT, DCR	G
Where appropriate, explore the possiblity of "protected intersections" for pedestrians and cyclists.	Medium	BTD, PWD	G
Support improved multi-modal connections along Southampton/Preble Streets per City GreenLinks program recommendation.	Underway	BTD,PWD	Ρ
Conduct a comprehensive transportation analysis by hiring a consultant to study transportation issues, and identify mobility needs within & connectivity beyond the area for all travel modes.	Short	BRA, BTD, MBTA	G
In line with Vision Zero and Complete Streets policies, explore possible traffic calming measures to manage vehicular speeds while promoting active transportation.	Underway	BTD, PWD, BRA	Ρ
Advocate for modernizing and improving capacity and efficiency of MBTA Red Line service.	Underway	МВТА	G
Advocate for the addition of direct, frequent public transit service to Waterfront from new district along D Street and/or within South Boston Bypass Road corridor.	Medium	MBTA, BTD, MassDOT	G
Advocate for assessment of non-diesel alternatives for all transit modes with a specific recommendation that electric multiple units (EMUs) be evaluated for use on Track 61.	Long	BRA/BTD/ EEOS	G
Advocate for additional mass transit service via Track 61 to create connections to the Waterfront, South End and Back Bay that avoid downtown.	Long	MBTA, MassDOT	G
Explore opportunities for extending or adding service to existing bus routes throughout study area – either along Dorchester Ave or one of the new north/south roads.	Underway	MBTA, BTD, BRA	G

	TOPICS
lanes, tr as mobi corridor roads, a term op	potential corridors for exclusive bus ransit signal priority, and que-jump lanes lity needs evolve; include north/south rs such as Dorchester Ave or one the new nd travel to the Waterfront. One short- tion could be along the Track 61/South Bypass Road corridor.
second	e access to MBTA Broadway Station. A headhouse, as far south as possible elp improve access for the new district.
provide	commercial developments should transit pass subsidies for employees dential tenants.
improve	and implement public realm ements to the sidewalk along Dorchester adjacent to Cabot Yard.
Vehicu	lar Network
teams to an exter new lan serve as that byp	velopment occurs, require development o construct an appropriate segment of nded and improved Ellery Street to serve d uses west of Dorchester Avenue; and a an alternative north/south connection basses Andrew Square; explore one-way ernatives with Boston Street.
realignn to facilit As redev develop	nction with redevelopment, pursue the nent of D Street with Dorchester Ave ate improved intersection operations. velopment takes place, require ment teams to extend D Street west of ster Ave to connect with the envisioned work.
	minimum street lanes necessary to traffic demand.
traffic to instead and limi	the street system to encourage regional o utilize regional facilities (i.e. I-93 of Dorchester Ave or Old Colony Ave) t cut-through traffic on residential orhoods.

Allow for efficient traffic flow as well as moderate speeds to provide a safe, activated and vibrant urban condition by appropriately timing signals.

	TIME FRAME	RESPONSIBILITY	STRATEGY
2S 2W -	Medium	MBTA, BTD, MassDOT, MassPort?	G
	Medium	MBTA, BTD	G
	Short	BRA, BTD	Ρ
er	Short, Medium	MBTA/BRA/ BTD	G
it /e bn y	Medium	BRA, BTD, PWD	G
2	Medium	BRA, BTD, PWD	G
	Medium	BRA, BTD	G
1	Medium	BRA, BTD, MassDOT, DCR	G
	Medium	BRA, BTD	Р

TOPICS	TIME FRAME	RESPONSIBILITY	STRATEGY
Shared Transportation			
Determine how privately subsidized transit can be publicly accessible.	Underway	BRA, BTD	Р
Provide on-street parking spaces for car share services by extending the Boston Drives program along Dorchester Ave.	Medium	BTD	Ρ
Create "mobility hubs" at Andrew and Broadway Stations by co-locating bike-share, car-share and shared-van parking spaces adjacent to MBTA headhouses.	Medium	BRA, BTD, MBTA	G
Expand the city's Hubway program in coordination with new development.	Short	BRA, BTD, PWD, Hubway	Р
Parking			
Promote shared parking concepts.	Underway	BRA, BTD	Р
Lower parking requirements for large project developments that commit to vehicle trip reduction strategies.	Underway	BRA, BTD	G
Work within the context of the South Boston Parking Freeze to define parking recommendations and revise regulations within zoning.	Short	BRA,BTD, ENV	Ρ
Establish a maximum parking ratio of 1.0 space per commercial 1,000 sf for large projects.	Short	BRA	Р
Establish a maximum parking ratio of 1.0 space per residential unit to remain consistent with the South Boston Parking Freeze.	Short	BRA	Р
Continue to support the possibility of charging for residential on-street parking permits as a method to limit parking demand and permit misuse.	Underway	BTD	G
Continue to explore smart parking sensors to provide real time availability information for all public parking.	Underway	BTD	G
Pursue variable, demand-driven pricing for all public parking.	Short	BTD	G
Continue to explore smart parking sensors for all public parking to provide real time availability information.	Underway	BTD	G

TOTICS
All developers that include parking must include carshare parking spaces. If carshare companies are unable to provide service for these spaces, large developments should provide their own carshare system.
Require future developments to separate ("unbundle") the costs of housing and parking spaces.
Require employers who provide free parking to any employees to provide parking cash-out for those who do not want a parking space.

TODICS

Transportation Management Association

Explore with the community the creation of a Transportation Management Association (TMA) to provide efficient transportation demand management services.

PLACEMAKING, ARTS & CULTURE

Encourage and introduce public art using local artists within existing infrastructure, in public rights-of-way, and in areas of privately-owned parcels that are accessible for public use to provide an intervention, beautify, and/or activate a space by creating "place."

Support temporary artist ("pop up") uses that can later become permanent in same location of elsewhere when they thrive.

Bring public art into the development (budget) discussion early on so it can create long-term neighborhood successes (as opposed to decorative afterthought).

Allow for 21st century industrial/maker space along rail tracks.

Use density bonus to require additional public benefits including affordable housing, open space, affordable retail/cultural/art space, and 21st century industrial space.

Create land use category flexible enough to encompass all of the "maker" uses.

	TIME FRAME	RESPONSIBILITY	STRATEGY
le s	Short	BRA, BTD	G
	Development- Specific	BRA, BTD	Р
)	Development- Specific	BRA, BTD	G
)	Medium	BRA, BTD	G
	Underway	MOAC, BAC, PWD, BRA	Ρ
or	Short	BRA (MOAC/ BAC)	G
	Underway	BRA (MOAC/ BAC)	Ρ
	Underway, Development- Specific	BRA (MOAC assist)	Ρ
	Development, Specific	BRA (MOAC assist)	Ρ
	Underway	BRA (MOAC assist)	Ρ

ΤΟΡΙϹϚ	TIME FRAME	RESPONSIBILITY	STRATEGY
Encourage more space for artists and/or artist live/work space.	Underway	BRA (MOAC)	Р
Work with developers and real estate agencies/ agents to activate any temporarily vacant space as well as build permanent shared arts production space in partnership with strong existing local arts organizations.	Short	BRA (MOAC/ BAC)	G
SUSTAINABILITY			
Establish a sustainability leadership position and brand for the new district that is carbon-free/ climate ready development.	Short	BRA/EEOS	G
Support Boston's 2050 greenhouse (GHG) emissions reduction goal of carbon neutrality by setting progressively increasing building and area carbon reduction standards in order to reach net carbon neutrality for all new construction by 2030.	Underway	BRA/EEOS	Ρ
Sustainable Development			
Set LEED for Neighborhood Development Gold as a minimum standard to ensure comprehensive sustainability at the district and neighborhood scale.	Short	BRA/EEOS	Ρ
Support Boston's sustainable development goals, all new building should strive to meet the USBGC's requirements for achieving LEED Platinum and, at a minimum, achieve LEED Gold. All new buildings should, at minimum, meet the USGBC's requirement for achieving LEED Gold and Greenhouse gas emissions reduction goals.	Short	BRA/EEOS	G
Include efficient building practices for reducing energy demand to at leasts 30% below the ASHREA standard in effect at time of construction for all new or significantly renovated or expanded buildings.	Short	BRA	G
Include innovative strategies and technologies for building-integrated and on-site renewable energy and, at a minimum, include some on-site solar renewable energy for all new buildings.	Short	BRA/EEOS	G/P
Guide all new street configurations and buildings to be sited to optimize building solar orientation.	Short	BRA/EEOS	G

Preparedness and Resiliency
Ensure preparedness for the effects of climate change including sea-level rise, heat waves and severe storms through building and site design
Include passive survivability features and practices that allow extended sheltering in place for all new or significantly renovated or expanded buildings, particularly residential one (i.e. resilient energy supply- PV/battery Storage combined heat and power (CHP)-, cool/warm

community rooms, emergency supplies.

TOPICS

Ensure long term viability of district by establishing an area wide base flood elevation that adapts to, at a minimum, 5' of sea level rise by the year 2100. All new public way infrastructure and building ground floors should be constructed above elevation 18.0' BCB and 19.0' BCB, respectively. Sea-level rise forecasts should be periodically updated and base-flood elevations recalibrated as necessary Elevation calculations should be verified before finalization of project design.

Green Infrastructure

Limit the pollution and disruption of natural hydrology through individual site and larger-scale green infrastructure to manage stormwater through structural controls and non-structural means including landscaping, groundwater infiltration and vegetated roofs.

Minimize heat island effect with open space, vegetated roofs, cool roofs and hardscape materials with a solar reflectance index (SRI) of at least 29.

Minimize the area of paved surface so that it is no greater than necessary to meet the needs of existing and new uses.

District Energy Infrastructure Planning and Development

	TIME FRAME	RESPONSIBILITY	STRATEGY
d 1.	Underway	BRA/EEOS	Ρ
es e,	Short	BRA/EEOS	Ρ
y.	Short	BRA/EEOS	Ρ
	Short	BRA/EEOS/ Others	Ρ
F	Short	BRA/EEOS	Ρ
; of	Short	BRA/EEOS	Р
nd			

TOPICS	TIME FRAME	RESPONSIBILITY	STRATEGY
Explore creation of a district energy plan among utilities and City entities that can showcase a new way of building and sustaining a district over time.	Short	BRA/EEOS	G
Environment and Quality of Life			
Address predictable noise levels from sources including existing uses, anticipated sound generating equipment, ground traffic, South Station, traffic from helicopters, seaplanes, and Logan Airport flights through integration of acoustic expertise into building planning and design.	Short	BRA/EEOS	G/P
Through Article 80 review, assess wind in conjunction with shadow with particular attention to parks, plazas, other open space, areas where pedestrians are likely to congregate (ex. historic resources or other tourist destinations), heavily used pedestrian areas, waiting areas, bus stops and building entrances. When wind speeds are in the uncomfortable for walking or dangerous categories, mitigation measures should be proposed and modeled, mitigated wind speeds identified and implementation mandated in an enforceable manner.	Short	BRA/EEOS	Ρ
Through Article 80 review, assess shadow in conjunction with wind with particular attention to parks, plazas, other open space, areas where pedestrians are likely to congregate (ex. historic resources or other tourist destinations), heavily used pedestrian areas, waiting areas, bus stops and building entrances; of particular importance from an historic resources perspective is the potential for shadow to create perpetual damp conditions that can harm historic structures over time.	Short	BRA/EEOS	Ρ
Install landscaping with trees and vertical green infrastructure along the main highway, haul road and rail lines to aid in mitigating noise and air quality impacts.	Short	BRA/EEOS	G
Design open space, to the greatest extent possible, for both active and passive recreational use and where children and athletes congregate, away from the main highway, haul road and rail lines.	Short	BRA/EEOS	G

TOPICS

Locate building intake air vents both vertically and horizontally as far as possible from pollutic sources - the main highway, haul road and rail lines. Best practices, such as the use of MERV 14 filters, should be incorporated into ventilation systems and into operation and maintenance protocols.

AGE & DISABILITY

Elderly

Build housing that is both affordable and accessible to allow new and longtime residents to age in place and stay in community. Support Complete Streets and Vision Zero initiatives in laying out new street network and designing intersections Apply components of the Age-Friendly Boston Action Plan and Dementia-Friendly Action Plan (Plans to be completed Fall 2016) to inform ongoing development projects of the study area Increase age-friendly walking including wellmarked cross walks, longer crossing times, smooth sidewalks, walking paths, trees and benches. Create short-term, day time parking for home health aides and friendly visitors. Create Age-Friendly Business designation including the Purple Angel program (training for businesses to serve people with Dementia). Attract and support small local stores where residents can buy necessities and obtain essential services. Encourage new developments to include public community space for meetings, cultural and fitness opportunities that can be utilized by everyone, including seniors.

	TIME FRAME	RESPONSIBILITY	STRATEGY
on I 4	Short	BRA/EEOS	G
5	Underway	DND/Elderly Comm.	Ρ
	Underway	BTD/Elderly Comm.	Р
ea.	Medium	BRA/Elderly Comm.	Ρ
	Underway	BTD/Elderly Comm.	Ρ
	Medium	BTD/Elderly Comm.	Ρ
or	Short	Elderly Comm.	Ρ
	Short	OED/OBD	Ρ
С	Short	BRA/Elderly Comm.	Ρ

TOPICS	TIME FRAME	RESPONSIBILITY	STRATEGY
Allow for flexible zoning to include in-law apartments, accessory dwellings and smaller apartments for seniors within developments; Partner with Boston Senior Home Repair to add affordable units for seniors in existing underutilized properties.	Medium	DND/BRA/ Housing Innovation Lab Elderly	Ρ
Stabilize property taxes for seniors.	Medium	Assessing/ Treasury	Р
Recommend a percentage of affordable units earmarked for seniors, including those with dementia.	Short	DND/BRA/EC	Ρ
Formalize the Article 80 review process to include Elderly Commission guidelines for housing.	Underway	BRA/EC	G
Explore creation of housing with community- based support services such as PACE (Program of All-inclusive Care for the Elderly).	Medium	DND/BRA/EC	Ρ
Work with the Boston Home Center minor repair program for dementia and age-appropriate modifications.	Short	DND/Elderly Comm.	G
Work with MBTA and possibly, private partners, to build bus shelters and benches.	Short	MBTA/Elderly Comm.	G
Create signage in the new district with large lettering.	Short	BTD/DPW	G
Disability			
As redevelopment occurs, require the construction of accessible and wider sidewalks as a universal improvement for all residents.	Underway, Development- Specific	PWD/BTD/PIC	Р
Create accessible housing units that are also affordable and will allow longtime residents to remain in the community.	Short, Medium	DND	Р
Where appropriate, explore the possiblity of installing raised crosswalks at intersections to create safer and more accessible crossings.	Medium	PWD/BTD/PIC	Р
Assess parking lots and on-street parking for increased and conveniently located HP accessible parking spaces.	Underway	BTD	R

	TOPICS
	accessible transit that would allow for onnectivity within the community.
to creat	e City's Complete Streets guidelines e streets that are "multi-modal" for ians, cyclists, and people with disabilities.
Departr Rehabil 2014), v	ne "City of Boston Public Works nent Sidewalk Construction and tation Standards" (Revised January hich details the requirements for k and pedestrian ramp reconstruction.
	sidewalk cafes to meet accessibility es both inside cafes and on the sidewalk.
accessit	e all traffic and crossing signals to be ble (APS - Accessible Pedestrian Signals) ble with disabilities.
show de	n Article 80 review, developers must etailed accessibility in project plans, g housing units, sidewalks, ped ramps, king.
codes for requirer in build	age developers to view State building or accessibility as minimum design ments rather than goals, which will result ngs, housing, and open spaces that are clusive of people with disabilities.
codes for requirer in build	age developers to view Federal building or accessibility as minimum design ments rather than goals, which will result ngs, housing, and open spaces that are clusive of people with disabilities.
PUBLIC	HEALTH
Recrea	tion
spaces ·	that all residents have access to public Include access to open and green space, nd recreation facilities and programming.
	equitable access to active and passive onal spaces across the city.

	TIME FRAME	RESPONSIBILITY	STRATEGY
	Medium, Long	MassDOT/ MBTA	G
es.	Underway	BTD	Ρ
	Underway	PWD	P/G
ılk.	Underway	Boston PIC	Р
)	Medium, Long	BTD	Ρ
,	Development- Specific	BRA	P/G
ult e	Development- Specific	MA 521CMR, AAB	P/G
g ult e	Development- Specific	Federal ADAAG, ADA	P/G
ce, ng.	Underway, Development- Specific	BPRD, BRA	Ρ
	Underway, Development- Specific	BPRD, BRA	Ρ

TOPICS	TIME FRAME	RESPONSIBILITY	STRATEGY
Design parks, open spaces, and public and private recreational facilities and programming to complement the cultural preferences of the local population, and to accommodate a range of activities and age groups.	Underway, Development- Specific	BPRD, BRA	G
Connect neighborhood parks and trails to neighborhood centers and major public facilities.	Long	BRA	G
Health & Fitness			
Provide convenient access to healthy, affordable food for all residents - Locate food distribution and retail facilities equitably among neighborhoods and dense centers.	Underway	OED	Р
Promote active transportation - Promote alternatives to car use.	Underway	BTD/BRA	G
Balance affordable, moderate and market rate housing to develop a more equitable distribution of mixed-income housing types across neighborhoods.	Short, Long	DND/BRA	G
Safety			
Enhance neighborhood safety and perceived safety - Require design elements that promote social cohesion, visibility and eyes on the street.	Development- Specific	BPD/ONS	G
Design accessible, pedestrian friendly streets with high connectivity to increase physical activity and reduce injury risk - Adjust traffic patterns and include features that promote pedestrian visibility.	Short, Development- Specific	BTD/BRA	G
Ensure that parks are well lit into the evening, include features that support social connection.	Underway, Development- Specific	BPRD, BRA	Р
Implement measures to protect indoor air quality in developments near high-traffic roadways, rail yards, and other specific sources of air pollution, including locating ventilation intakes as far away from high-traffic roadways and other pollution sources as possible and include filtration devices on all intakes.	Underway, Development- Specific	EEOS	Ρ

TOPICS Utilize best practices to mitigate ambient air an noise pollution caused by high-traffic roadways rail yards, and other specific sources of air pollution. These best practices include barriers such as sound walls and tree plantings.

Position outdoor spaces and amenities on each development site as far away from high-traffic roadways as possible.

Resiliency

Ensure preparedness for the effects of climate change including: sea-level rise, heat waves and more severe storms.

Ensure that buildings are designed for "passive survivability" in emergency situations, and make buildings more energy efficient.

Ensure that the design of buildings takes account of projected changes in the environment for the likely lifetime of the building, and that buildings in current and projected flood zones have taken steps to reduce vulnerability for projected flood levels.

	TIME FRAME	RESPONSIBILITY	STRATEGY
nd s, s	Development- Specific	EEOS	Ρ
h	Development- Specific	EEOS	Ρ
d	Development- Specific	BRA/EEOS	Ρ
e ke	Development- Specific	BRA/EEOS	G
	Development- Specific	BRA/EEOS	Ρ

