

# Welcome

# **Technology & Tips**

Jason Ruggiero, Community Engagement Manager Kelly Sherman, Planner I



### **Agenda: Land Use Over Time**

- Boston Parks & Recreation Department: Parcel Priority Plan (open space)
- Boston Planning & Development Agency: built environment
- Question and Answer
- Online Feedback: Open Until the End of October
- If you have a follow up item, please reach out to Jason Ruggiero (Jason.Ruggiero@boston.gov) and we will be in touch as soon as possible.



### **Meeting Format**

- During the presentation, attendees should submit written questions to the hosts (Kelly and Jay) via the question and answer function, to be addressed after the presentation.
- During the question and answer session, participants may also use the "Raise Hand" function of Zoom. When you hit the "Raise Hand" button a staff moderator will know to unmute your computer. Please be mindful of background noise.
- Following the meeting, the online feedback tool will be available until the end of the October.



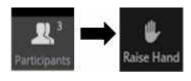
### **Zoom Tips**

Welcome! Here are some tips on using Zoom for first-time users.

Your controls are at the bottom of the screen



Use the chat to type a comment or ask a question at any time – Members of the PLAN: Charlestown team will moderate the chat



To raise your hand, click on "Participants" at the bottom of your screen, and then choose the "Raise Hand" option in the participant box



Mute/unmute – Participants will be muted during the presentation – the host will unmute you during discussion if you raise your hand and it is your turn to talk



Turns your video on/off



### **Meeting Recording**

At the request of community members, this event will be recorded posted on the PLAN: Charlestown project webpage at

### http://bostonplans.org/PlanCharlestown

for those who are unable to attend the Zoom event live.

Also, it is possible that participants may be recording the meeting with their phone cameras or other devices. If you do not wish to be recorded during the meeting, please turn off your microphone and camera.

If your camera and microphone are off, you can still participate through the text chat feature.



### 2020 Census Update and Reminder

#### **Quick Facts:**

- As of 7/7, 52.2% (about 175,800) of Boston's households have responded.
- In 2010, the final response rate was 64.4%.

# The Census has never been more accessible. You can respond:

- Online (my2020census.gov)
- Over the phone, or by mail.
- 13 different languages available.

**Boston depends on your household to respond.** For every person not counted, **nearly \$2,400** per year for the next ten years is **lost** in federal funding.



### **COVID-19 Resources**

Stay up-to-date with COVID-19 related announcements, City of Boston reopening plans, and resources for you and your community at:

boston.gov/coronavirus



Content available in 16 languages.



## For meeting all content:

http://www.bostonplans.org/plancharlestown



# PLAN: Charlestown

Ted Schwartzberg, AICP, Senior Planner




Moment of silence in honor of Bill Lamb

#### What is Imagine Boston 2030?


Begun in 2015 and completed in 2017, Imagine Boston 2030 (IB2030) is the first citywide plan in 50 years.

It created the guiding principles and framework to guide all growth in the City of Boston. In partnership with the BPDA, the City of Boston can ensure that priorities are carried out through creative and thoughtful land use regulations and guiding principles.





### **Overview**



- 2019
- January 2020
- August 2020
- Tonight
- Oct. 13th, 2020

Pre-process engagement events

Kick-Off Open House: all planning topics

Open Office Hours: *planning for tonight* 

Land Use Over Time

Open Office Hours: feedback tools assistance



### 2019 - Fourteen Engagement Events



The core of Charlestown is historic in nature: we must preserve this existing fabric.

BPDA staff members attend a meeting hosted by the Charlestown Preservation Society, one of 14 engagement events held in late 2019 in preparation for today's launch of PLAN: Charlestown

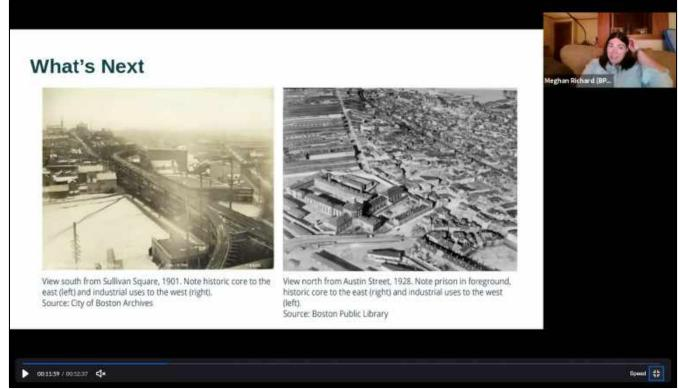


### January 31, 2020 - Open House





### August 27, 2020 - Open Office Hours





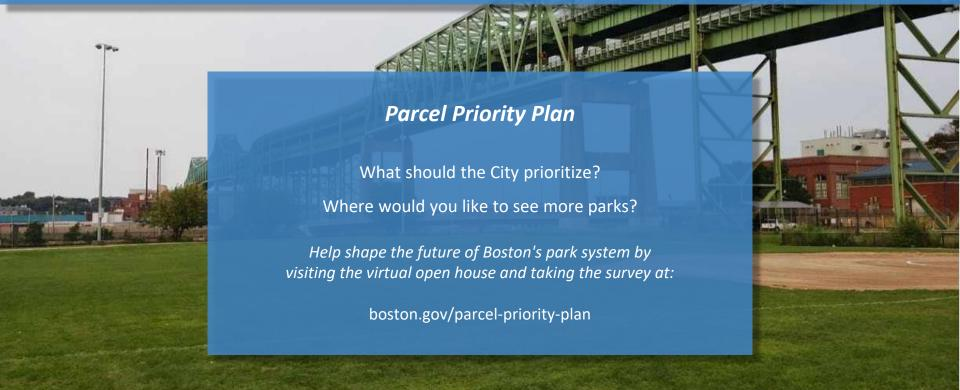
# **Parcel Priority Plan**

Maggie Owens
Planner, Boston Parks and Recreation Department



### PLANNING FOR FUTURE PARKS





# History and the Built Environment


Ted Schwartzberg, AICP, Senior Planner II
Meghan Richard, Preservation Planner & Urban Designer II



# **Understanding Place**

Kevin Lynch's methods - historic areas

- How do we take in information about our surroundings?
- How do we process that information to build mental maps?
- How do we orient ourselves to know where we are?
  - O How do we identify different parts of a city or neighborhood?





## I know I'm somewhere historic...





### **Putnam Street**





## I know I'm somewhere industrial...





### **Boston Sand & Gravel and MBTA Portal**





# I'm at an edge of a residential area...





## **Lost Village & Sullivan Square Station**



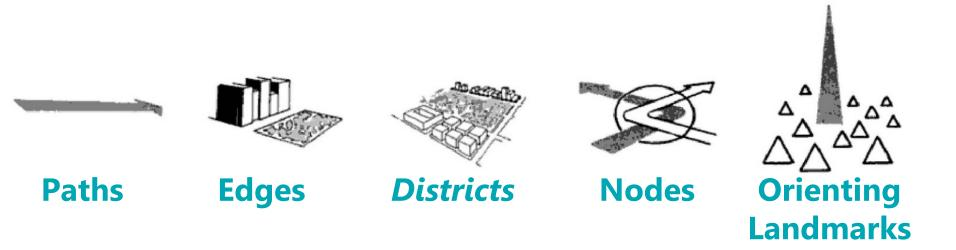


## **Mental Maps Put it All Together**





# **Kevin Lynch's Five Elements of Place**






# **Paths**





# **Paths**






Austin Street Bridge (2018)

# **Paths**













Bunker Hill Monument (1973)









Bunker Hill Monument in background (1925)






Bunker Hill Monument and Roughan Hall (1950's)




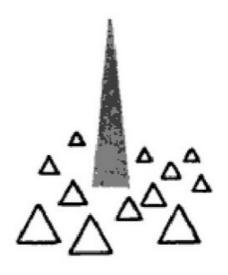






Roughan Hall (1899)









## **Orienting Landmarks**















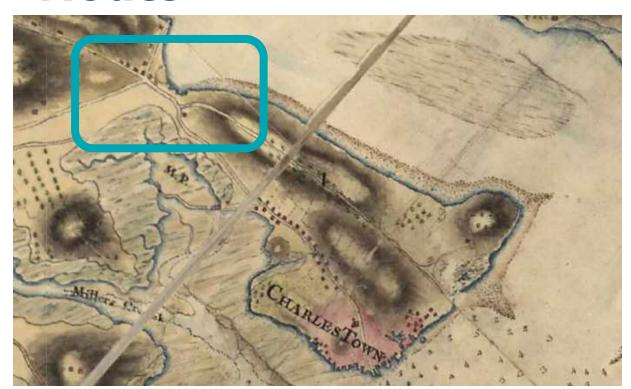
Training Field (1965)















The Neck: 1770 Boston Harbor Map













Medford Street (1965)








Chelsea Street (2020)







Rutherford Avenue (2020)







Figure Ground Representation










From Sullivan Square (1901)









#### **Paths**






#### Orienting Landmarks
























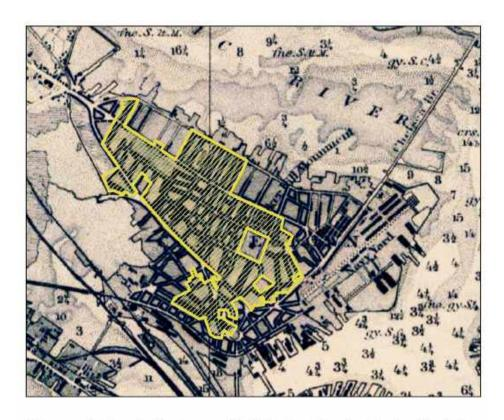


### 





#### **NDOD**





This map depicts the Charlestown Neighborhood Design Overlay District in yellow, over the National Oceanic and Atmospheric Administration's 1878 Boston Harbor Chart

### **Current NDOD Boundary Map**





# **Your Turn**

Kelly Sherman, Planner I



### **Historic Area Identification**

- Online input tools will be available through October 31st
- No need to do it tonight (a lot of information to take in!)
- Video of tonight's presentation will be posted online, as a guide
- We'll meet again remotely on October 13th in case of technical difficulties
- For links to the historic area feedback tool & the Parks Parcel Priority tool:



www.bostonplans.org/plancharlestown



# Thank you!

for more information about this planning process visit: bostonplans.org/PlanCharlestown