

Welcome

Jason Ruggiero, Community Engagement Manager



boston planning & development agency

Meeting Recording

At the request of community members, this event will be recorded posted on the PLAN: Charlestown project webpage at **http://bostonplans.org/PlanCharlestown** for those who are unable to attend the Zoom event live.

Also, it is possible that participants may be recording the meeting with their phone cameras or other devices. If you do not wish to be recorded during the meeting, please turn off your microphone and camera.

If your camera and microphone are off, you can still participate through the text chat feature at the end of the presentation.



Zoom Tips

Welcome! Here are some tips on using Zoom for first-time users. Your controls are at the bottom of the screen



Use the chat to type a comment or ask a question at any time – Members of the PLAN: Charlestown team will enable the chat at the end.



To raise your hand, click on "Participants" at the bottom of your screen, and then choose the "Raise Hand" option in the participant box



Mute/unmute – Participants will be muted during the presentation – the host will unmute you during discussion if you raise your hand and it is your turn to talk



Turns your video on/off

boston planning & development agency

Zoom Etiquette

- Please remain muted until called on. If you'd like to speak during this time please use the "Raise Hand" function in Zoom.
- The chat function will be enabled during the discussion agenda item. (In keeping with convention from in-person meetings.)
- Please be respectful of each other's time.
- We ask that participants limit their questions so that others may participate in the discussion. If you have more questions, please wait until all others attending have an opportunity to ask questions.
- If we are unable to get to your question at this meeting please put them in the Chat at the end or email **Jason.Ruggiero@boston.gov**



- Welcome (5 min)
- PLAN: Charlestown and Development Process: South Boston Dot Ave Case Study (40 min)
- April Workshop Recap and Next Steps (40 min)

If you have a follow up item, please reach out to Jason Ruggiero (Jason.Ruggiero@boston.gov) and we will be in touch as soon as possible.



PLAN: Charlestown

PLAN: Charlestown is a neighborhood-wide planning initiative in Charlestown. Guided by Imagine Boston 2030, the planning process will build on earlier planning initiatives and will assess their stated goals for Charlestown. The process will produce a framework to predictably shape the future of Charlestown, and identify opportunities to preserve, enhance, and grow.

Specifically, PLAN: Charlestown will:

- Recommend updates for Charlestown's zoning (Article 62)
- Produce Urban Design Guidelines
- Provide regulations to guide contextually appropriate growth



For all meeting content:

http://www.bostonplans.org/plancharlestown



PLAN: Charlestown Team

Planning



Ted Schwartzberg Senior Planner II



Anna Callahan Planner II

Engagement



Jason Ruggiero Community Engagement Manager

Urban Design



Meghan Richard Preservation Planner and Urban Designer II



Kelly Sherman *Planner I*



Chris Breen Urban Renewal Manager



Natalie Punzak Urban Designer I

Advisory Group Members

Ex-officio Members

Representative Dan Ryan Senator Sal DiDomenico Councilor Lydia Edwards Councilor Annissa Essaibi George Councilor Julia Mejia Councilor Michelle Wu




Melissa Brennan Brian Callahan Mary Chippa Amber Christofferson Sarah Coughlin Elaine Donovan James Donovan Karie Everett Shannon Fitzgerald Anda French Tina Goodnow Julie Hall Intiya Isaza-Figueroa

Nancy Johnsen Chris Kuschel Joanne Massaro Mary McCarthy Ryan McCarthy Lisa McGoff-Collins **Zaire Richardson** Niko Skiadas Phil Smith Paul Sullivan Karson Tager Stephanie Ward Amanda Zettel

PLAN: South Boston Dot Ave A Case Study

Anna White, PLAN: South Boston Dot Ave Advisory Group Member Mary Knasas, Senior Planner III Mark McGonagle, Community Engagement Manager





PLAN Dot Ave Process

July 2015

House Kickoff

October 2015

Workshops

May 2016

PLAN: Dot Ave Open

Visioning and Planning

PLAN: Dot Ave Drafted

Development Review Process

2010

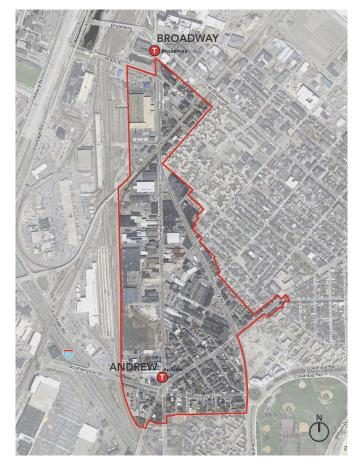
Washington Village Community Process Began

October 2015 Washington Village PDA Filed

August 2016 Washington Village PDA Approved

December 2016 PLAN: Dot Ave Approved





PLAN: South Boston Dot Ave Site Area boston planning &

development agency

Industrial Residentia Retail/Services Civic Space Offices Open Space Open space + Residential Ground Floor Retail + Residential Lite-production with public exhibition space, public maker Residential + Civic space space Ground Floor Retail + Office Offices + Industrial

PLAN: South Boston Dot Ave Community-generated District Build-Out and Use Mix





PLAN: South Boston Dot Ave Community-generated District Build-Out and Use Mix

boston pianning & development agency



PLAN: South Boston Dot Ave Concept, Build-out, and Use Mix



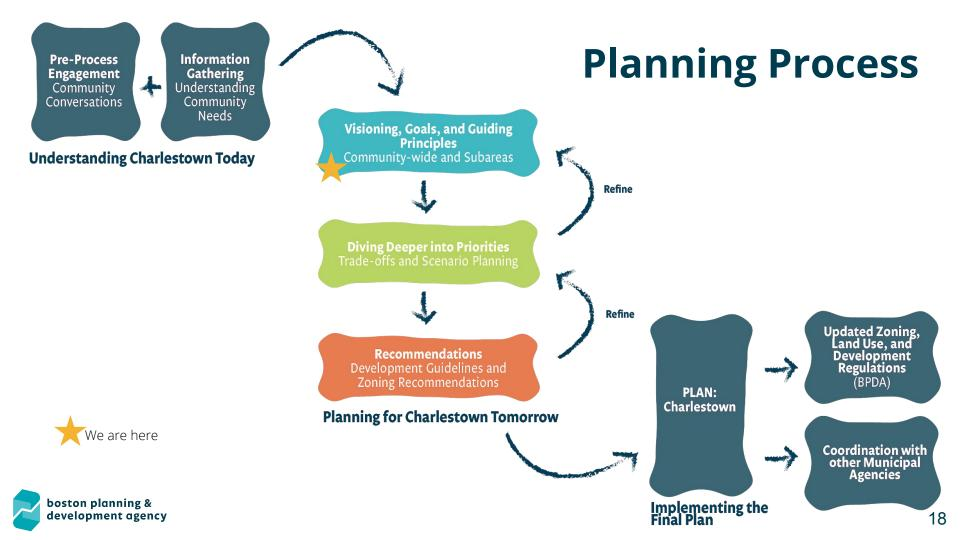
Land Use Through Time Part II

Anna Callahan, Planner II



Did you attend April 7th Workshop? (Land Use Through Time Part II)

Zoom Question



At the last workshop....

- **Reviewed feedback** from Land Use Through Time Part I (Paths, Edges, Nodes)
- **Began imagining a collective vision** for the future of Charlestown and discuss how these districts can help achieve this vision (hopes and concerns for 2040)
- **Reached initial consensus** on subareas/districts for PLAN: Charlestown (Breakout rooms)

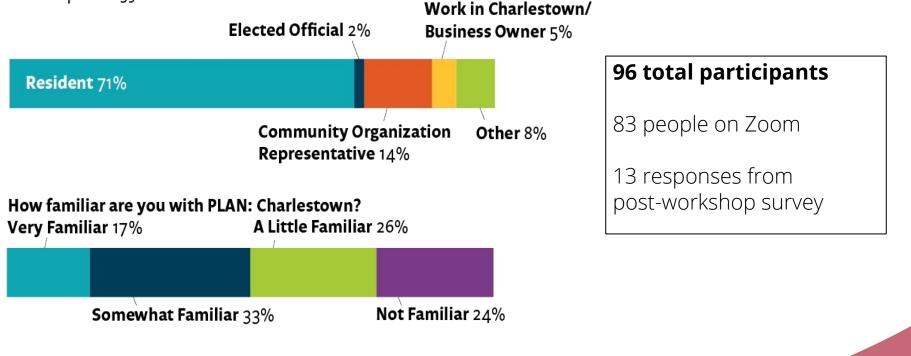




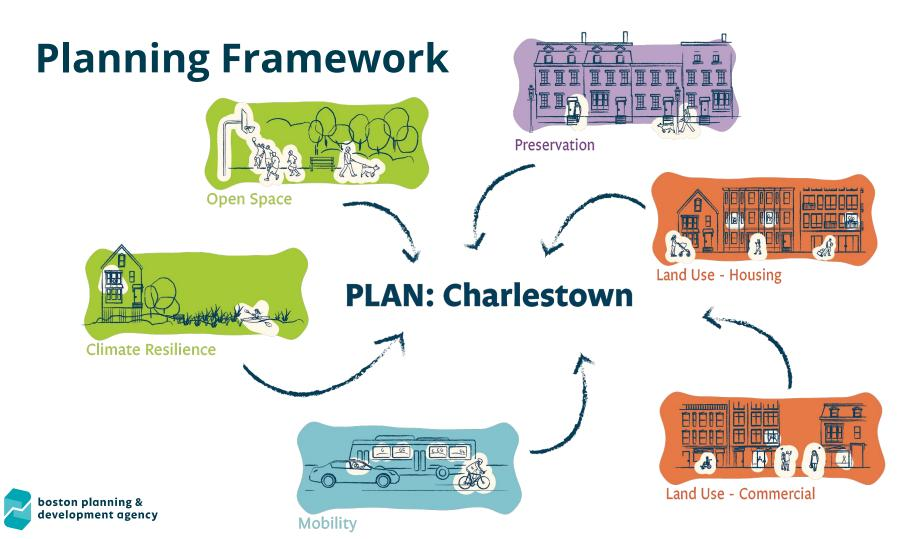
Who was in the room?

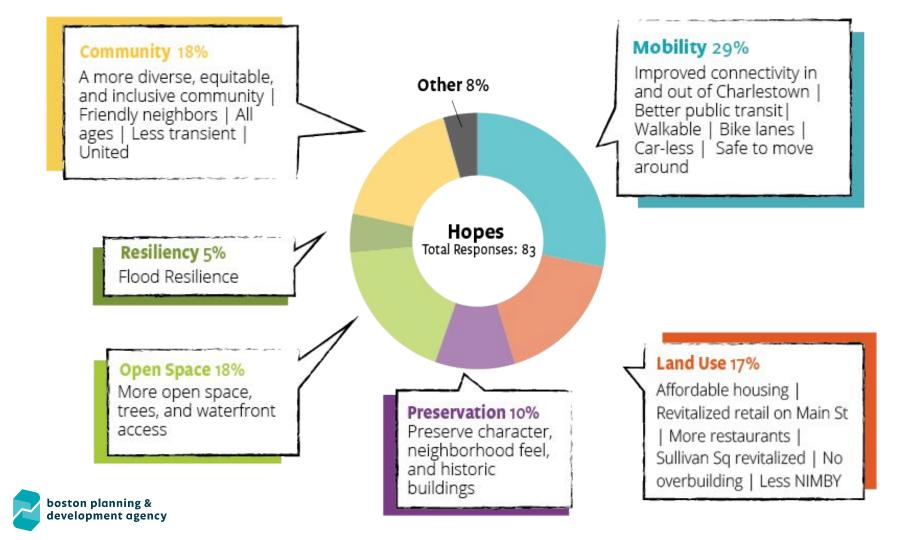
What primary hat are you wearing?

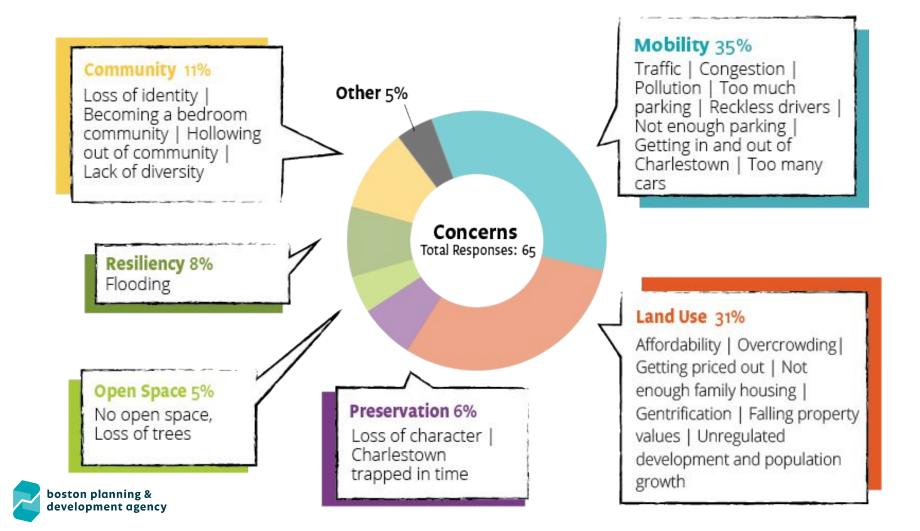
Total Responses:59











Districts

Defined areas with shared characteristics that people move into and through







Why divide into <u>draft</u> subareas?

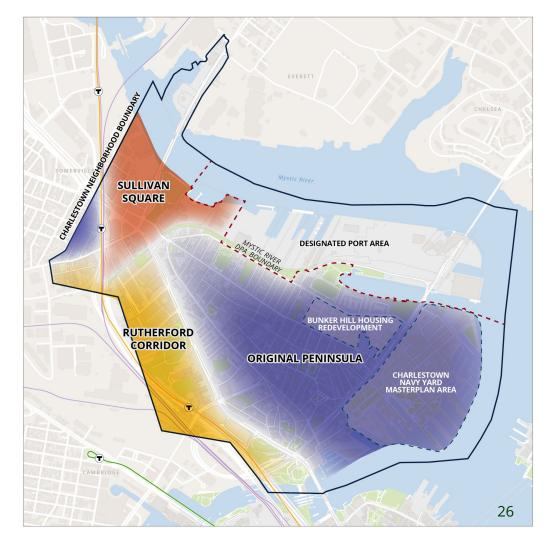
- Most people **already think of their community in districts** and nodes.
- Some areas may have **different needs or concerns for the future** (i.e. flood resiliency, new growth, preservation of historic character).
- **Provides a framework** to drill down into these specific issues and priorities
- Allows for **a more customized approach** to addressing the varying priorities of different subareas.



<u>Draft</u> subareas for discussion

What information did we use?

- Current use and restrictions
- Community input on future use from previous activities and plans
- Public v. private land ownership
- Past and present development proposals





What did you say?

Yes, I think about Charlestown [as] these sub areas (ex. Original Peninsula, Sullivan square, Rutherford corridor.) These areas have distinct needs and distinct challenges from each other; however each subareas' development impacts one another so needs to be given equal importance.

Response from post-workshop survey





What did you say?

- **Consider renaming Original Peninsula to Breed's Hill.** Sullivan Square and the Lost Village were both parts of the original Charlestown peninsula. The current draft subarea names take away from that history.
- **Create additional subdistricts around commercial corridors and areas,** such as Bunker Hill Street, Main Street, and Washington Street, to highlight that they have different goals than the residential areas.
- Identify the Lost Village as its own subarea. Participants also want to bring this area into the rest of Charlestown.
- Consider incorporating the Neck into the Original Peninsula subarea.

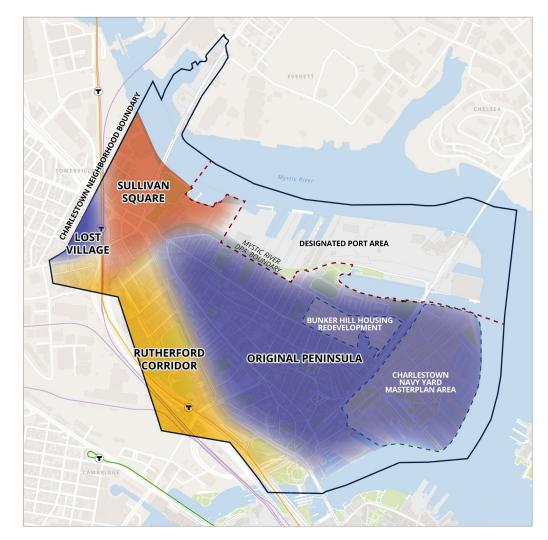


What did you say?

- **Consider renaming Rutherford Corridor.** Corridor suggests a place to pass through rather than a destination. Rutherford Avenue should become the "new front door" to Charlestown.
- **Redevelop and improve Sullivan Square into a gateway.** This should be the main focus of the planning initiative. It is currently perceived as primarily commercial with significant vacancy.
- **Consider separating Rutherford Corridor into two subareas**: Bunker Hill Community College/Hood Park and Sullivan Square.
- Consider including the Designated Port Area (DPA) in this planning process as a way to retain good jobs.

boston planning & development agency

<u>Draft</u> subareas for discussion -*Revised*





What did we change?

- Shifted subarea boundaries to better represent a continued focus on connections and impacts between subareas.
- Add Lost Village as Subarea

To be addressed at later workshops / public meetings:

• Further districts within these three main subareas





Questions for the Advisory Group:

- Should the Original Peninsula be renamed to Breed's Hill?
- Should Rutherford Corridor be renamed? (to Rutherford District, Rutherford Avenue, or something else!)
- Is "Lost Village" the appropriate name for this area?
- Is the Neck more appropriate to include within in the Original Peninsula?





Next Steps



boston planning & development agency

Save the Date

Next Advisory Group Meeting: July

Next Workshops: Planning Places May 26th (Rutherford Avenue & Sullivan Square subareas) June 23rd (Original Peninsula and Lost Village subareas)

- "What do we want these areas to look like?"
- "What type of development(s) do we need to accommodate our goals and priorities?"
- "How do we preserve the elements of the historic peninsula that we really love?"

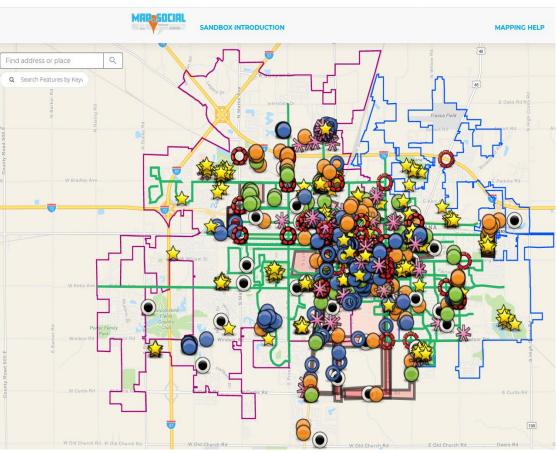


Coming Soon

Where are there **placemaking and public realm** opportunities?

Where would you like to see **open space**?

Where would you like to see improved **street and pedestrian connections**?



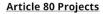






boston planning & development agency

Development Proposals



- Letter of Intent
- Under Review
- Board Approved
- Under Construction

Small Project

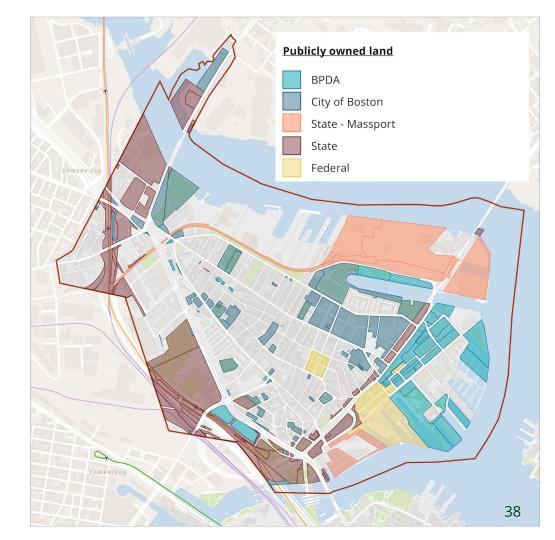
Large Project

Planned Development Area (PDA) / PDA Masterplan



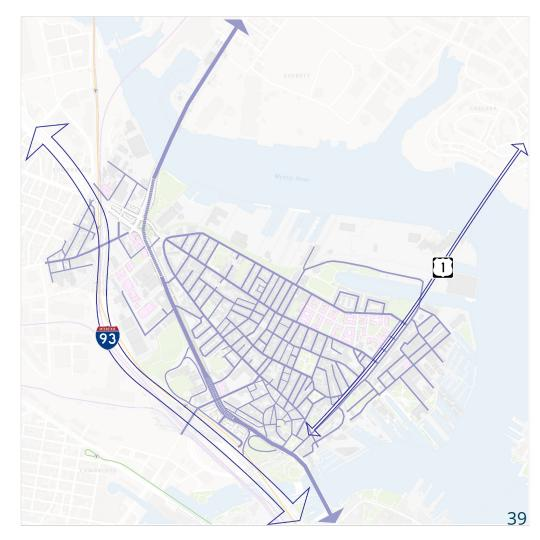


Public Ownership





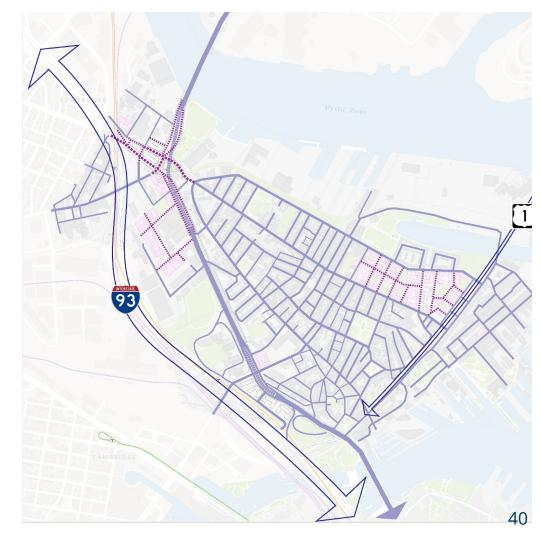
Current Network





Planned Network

- Includes:
 - Sullivan Square & Rutherford redesign
 - New streets in Hood Park and Bunker Hill Housing





Future Network?

Future workshop discussions:

- Extend the grid?
- What infrastructure investments (bridges, public parks, etc.) would be needed to significantly increase development capacity?
- Where should development go?

