

Welcome

Jason Ruggiero, Community Engagement Manager



Meeting Recording

At the request of community members, this event will be recorded posted on the PLAN: Charlestown project webpage at **http://bostonplans.org/PlanCharlestown** for those who are unable to attend the Zoom event live.

Also, it is possible that participants may be recording the meeting with their phone cameras or other devices. If you do not wish to be recorded during the meeting, please turn off your microphone and camera.

If your camera and microphone are off, you can still participate through the text chat feature at the end of the presentation.



Zoom Tips

Welcome! Here are some tips on using Zoom for first-time users. Your controls are at the bottom of the screen



Use the chat to type a comment or ask a question at any time – Members of the PLAN: Charlestown team will enable the chat at the end.



To raise your hand, click on "Participants" at the bottom of your screen, and then choose the "Raise Hand" option in the participant box



Mute/unmute – Participants will be muted during the presentation – the host will unmute you during discussion if you raise your hand and it is your turn to talk



Turns your video on/off



Zoom Etiquette

- Please remain muted until called on. If you'd like to speak during this time please use the "Raise Hand" function in Zoom.
- The chat function will be enabled during the discussion agenda item. (In keeping with convention from in-person meetings.)
- Please be respectful of each other's time.
- We ask that participants limit their questions so that others may participate in the discussion. If you have more questions, please wait until all others attending have an opportunity to ask questions.
- If we are unable to get to your question at this meeting please put them in the Chat at the end or email Jason.Ruggiero@boston.gov

COVID-19 Resources

Stay up-to-date with COVID-19 related announcements, City of Boston reopening plans, and resources for you and your community at:

boston.gov/coronavirus

Content available in 16 languages.





Agenda

- Welcome (5 min)
- Travel to Charlestown 2040: Planning Places Framework (15 min)
- Mapping Priorities with Breakout Room Discussions (60 min)
- Next Steps and Discussion (10 min)

If you have a follow up item, please reach out to Jason Ruggiero (Jason.Ruggiero@boston.gov) and we will be in touch as soon as possible.



Pre-Process Engagement Community Conversations

Information Gathering Understanding Community Needs

Understanding Charlestown Today





Recommendations Zoning Recommendations

Planning for Charlestown Tomorrow



Refine

Updated Zoning, Land Use, and Development Regulations (BPDA)

Coordination with other Municipal Agencies

Implementing the Final Plan

boston planning & development agency

We are here

Planning Places

Ted Schwartzberg, AICP, Senior Planner II Anna Callahan, Planner II



Today in Charlestown...














The built environment is always evolving...









Some areas may change a little.




Image: BPDA

Some areas may change a lot.

Sparsely used land, such as land occupied by large parking lots and single story industrial buildings, is more likely to be redeveloped and can provide public benefits.

Future development capacity is affected by future transportation improvements.

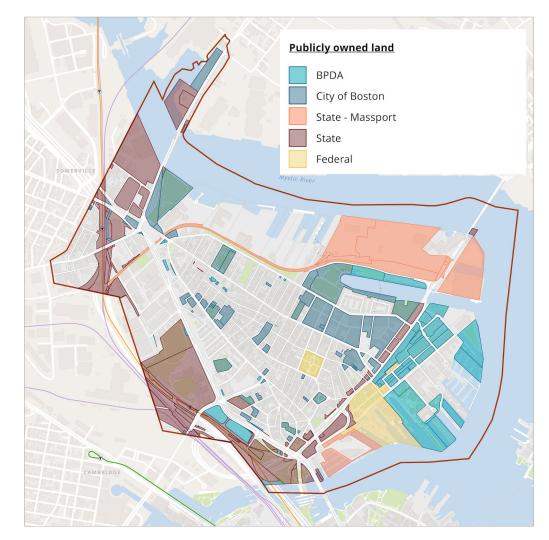
Planning creates a vision and sets the parameters for future development and public improvements.

Image: BPDA






Some areas have more opportunity to change than others.



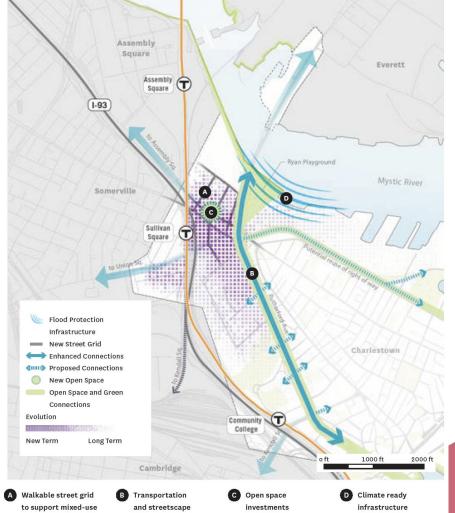


Some areas have the potential to be greater.



growth

investments





Why Plan?

Planning produces a framework to **predictably shape the future of our neighborhoods** and identifies opportunities to preserve, enhance, and grow.

Planning allows us to **think holistically about change in desirable areas**, rather than reacting to individual sites and proposals. We will **map out a path to implement our vision** for the community.

We plan together.

We are the conveners and facilitators, but the planning process requires **meaningful and sustained participation** of all community stakeholders.



Planning Places

The *Planning Places* workshops focus on **guiding contextual and appropriate growth.**

We will answer questions like:

- "What do we want these areas to look like?"
- "What type of development(s) further our goals and priorities?"
- "How do we preserve the elements of our community that we really love?"



Tonight, we will...

- Start the conversation on how to **plan holistically** in Rutherford Avenue and Sullivan Square.
- **Identify and prioritize desired land uses** for these areas to address hopes and concerns for the future of Charlestown.
- Begin to **identify opportunities** for placemaking, open space, and improved mobility connections.



Mapping Priorities

- 1 Mobility
- 2 Climate Resiliency and Open Space
- 3 Public Realm
- 4 Locations for Housing and Businesses



Mapping Priorities - Topic Areas



Mobility



Public Realm





Open Space and Resiliency

Housing & Business Locations

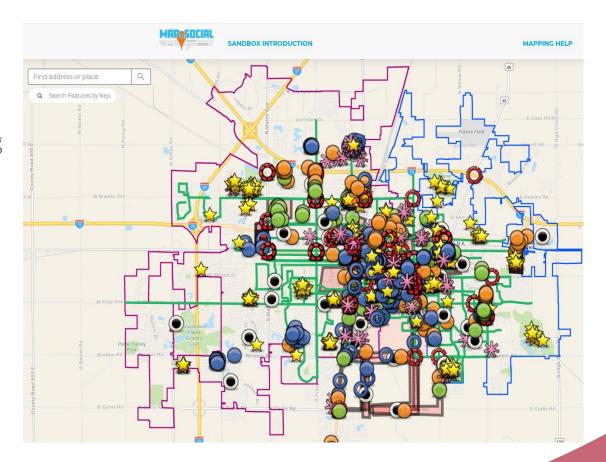


Mapping Priorities

All breakout rooms will be using Map. Social, an interactive mapping tool.

Please just pick **one** breakout room for tonight.

You'll have an opportunity to weigh in on all categories after tonight's workshop through the PLAN: Charlestown Map.Social page: **bit.ly/mapcharlestown**





Mobility



We heard hopes for:

- Increased local public transit service and access
- Better bike infrastructure (i.e. protected bike lanes)
- Better connections to Everett, Cambridge, and Somerville
- Safer pedestrian and vehicular connections across and to Rutherford Avenue (and Paul Revere Park)
- Enhanced water transportation
- Rutherford Avenue public works improvements
- Fewer cars and less traffic/congestion (particularly through Sullivan Square)
- Traffic calming in Sullivan Square

Responses from 4/7 Land Use Through Time Part II Workshop



Current Network





Planned Network

- Sullivan Square & Rutherford Avenue redesign
- New streets in Hood Park and Bunker Hill Housing





Mobility



In this breakout room, you will:

- Discuss why improved mobility options are an important priority for Rutherford Ave and Sullivan Square.
- Identify what locations need to be better served by different mobility modes, including:
 - Bike lanes
 - Roads
 - Bus routes



Open Space and Climate Resiliency



We heard hopes for:

- A climate-ready Charlestown
- Improved flood resiliency
- More parks, trees, and open space free of air, light, and noise pollution
- Safe and accessible connections to the waterfront, such as the Harborwalk
- A dog park
- New public spaces that foster a sense of community
- A green corridor

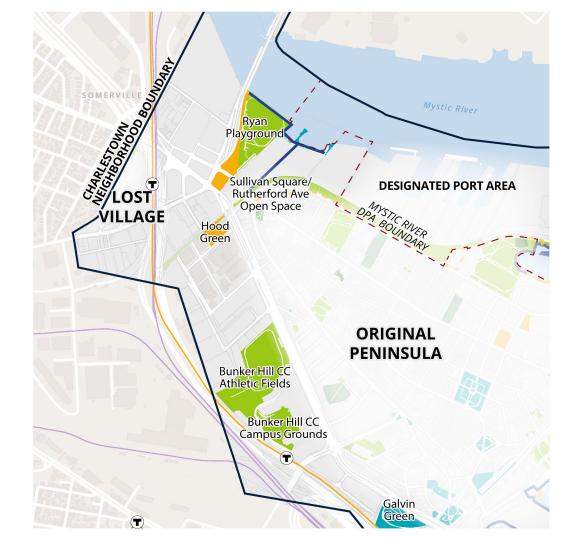
Responses from 4/7 Land Use Through Time Part II Workshop



Open Space

Open space by type

- Completed harborwalk
- Future open space
- Malls, squares, & plazas
- Parks, parkways, playgrounds, & athletic fields





Resiliency

SOMERVILLE Autoport Medford Street / Charlestown Navy Yard CAMBRIDGE BOSTON

Flood Pathway Map: Coastal Resilience Solutions for East Boston & Charlestown (Phase I and II)



Open Space and Climate Resiliency

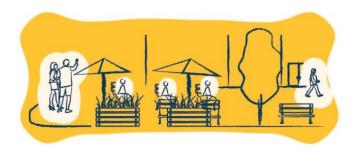


In this breakout room, you will:

- Discuss why open space and climate resiliency are important priorities for Rutherford Ave and Sullivan Square.
- Identify where you see new open space. In the comments, identify any specific open space uses you'd like to see (such as playgrounds, dog parks, ball parks/athletic fields, places to walk/trails)



Public Realm



We heard hopes for:

- A united and welcoming community
- Sullivan Square and Rutherford Avenue as destinations and Charlestown's "gateways"
- Better pedestrian infrastructure (such as wider sidewalks)
- Totally different Rutherford Ave with amazing new public amenities on the "other" side
- Integrate the area on the other side of Rutherford into the rest of Charlestown
- Safer to cross and get to Rutherford Avenue (and Paul Revere Park)

Responses from 4/7 Land Use Through Time Part II Workshop



What is the "public realm"?

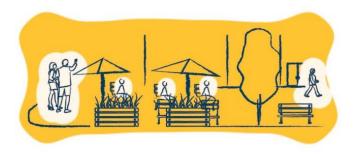
The public realm is a catch-all term for a community's public spaces and the activities that make them inviting. **Think about the places where people interact and come together.**

This could include:

- Sidewalks
- Squares and Plazas
- Public Art and Placemaking
- Parklets
- Outdoor Seating



Public Realm



In this breakout room, you will:

- Discuss why streetscape improvements are an important priority for Rutherford Ave and Sullivan Square.
- Identify what improvements you think would help activate the public realm.

This could include:

- New or Wider Sidewalks
- Squares and Plazas
- Public Art
- Parklets
- Outdoor Seating
- Placemaking



Business Locations



We heard hopes for:

- More retail and restaurants, particularly in and near Sullivan Square
- Fewer chains and coffee shops
- Additional supermarkets/grocery stores
- Draw people to the river through ground-level retail

Responses from 4/7 Land Use Through Time Part II Workshop



Housing Locations



We heard hopes for more:

- Affordable options, particularly ownership opportunities
- Mixed-income housing
- Housing options geared towards families
- Housing options for all-ages
- Residential options in Sullivan Square

Responses from 4/7 Land Use Through Time Part II Workshop

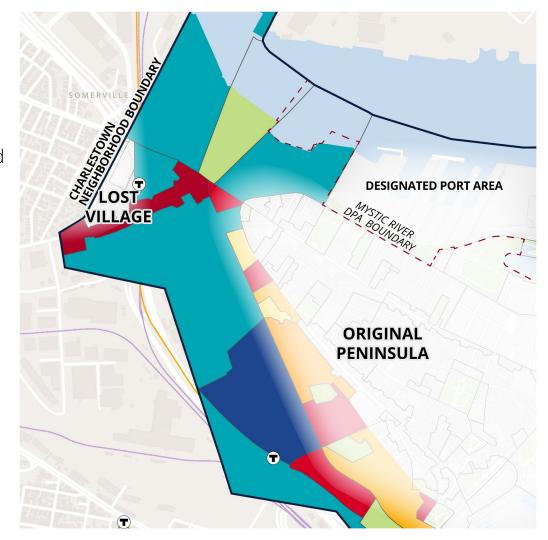


Current Zoning Subdistricts

Zoning determines the types of uses allowed in each subdistrict.

- Residential (RH-1500; RH-2000; 3F-2000; 3F-3000
- Multifamily Residential (MFR)
- Neighborhood Shoping (NS); Local Convenience (LC)
- Community Facilities (CF)
- Local Industrial (LI), Charlestown General Industrial, Mystic River Waterfront Manufacturing, Charlestown Maritime Economy Reserve
- Open Space
- Subdistrict boundary
- Neighborhood boundary



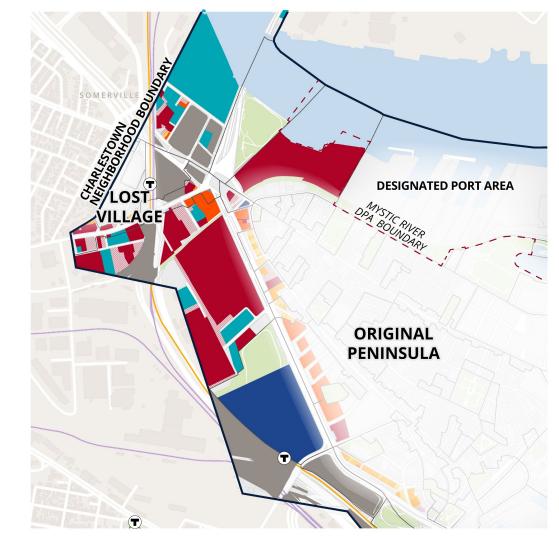


Current Land Use

Land use varies throughout a zoning subdistrict because zoning allows a variety of uses within each zone.

- Residential
- Commercial
- **Commercial vacant**
- Mixed use
- Industrial
- Community facility
- Exempt
 - Subdistrict boundary
- Neighborhood boundary





Housing and Business Locations



In this breakout room, you will:

- Discuss which land uses are important for Rutherford Ave and Sullivan Square.
- Identify areas you think are suited for:
 - Small-scale housing
 - Large-scale housing
 - Mixed-use (typically retail on first floor with housing on top)
 - o Primarily commercial uses



Mapping Priorities

All breakout rooms will use Map.Social, an interactive mapping tool.

After tonight, you can weigh in on all categories through this tool. It will be live throughout the summer.

http://bit.ly/mapcharlestown





Map Social

Click the "Create Your Map" button to start annotating the map.





PLAN: Charlestown

This is the interactive mapping tool for PLAN: Charlestown, a neighborhood-wide planning initiative. Guided by Imagine Boston 2030, the PLAN: Charlestown process builds on earlier planning work



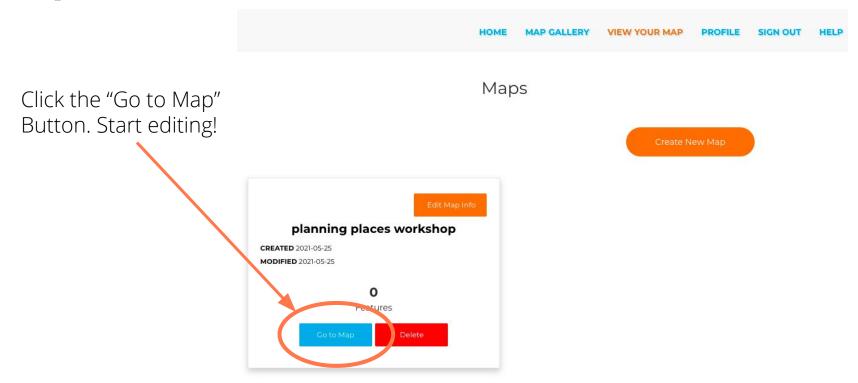
Map Social



After tonight, you will have to sign up and create an account. This allows you to go back and edit your own map after you log out.

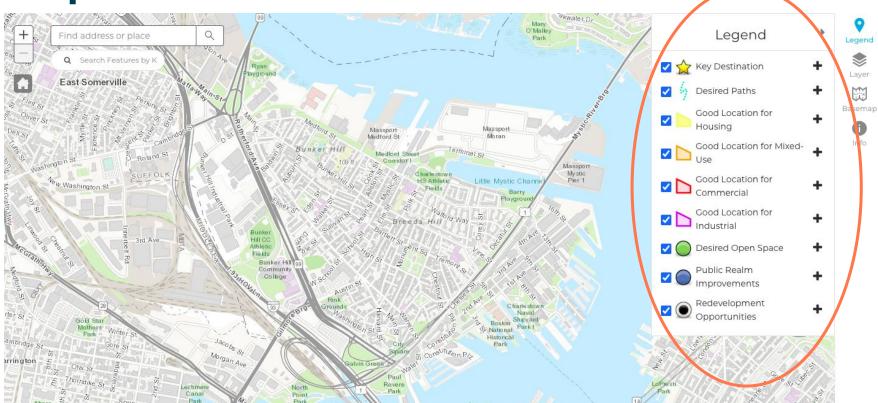


Map Social





Map Social 5-min Tutorial





Breakout Rooms

All Groups: Discuss why this topic is an important priority for Rutherford Avenue and Sullivan Square.

Mobility - What areas should be better served by new and/or improved connections (such as bike lanes, roads, or bus routes)?

Open Space and Resiliency - Where would you like to see new open space? **Public Realm -** Where do you see opportunities for public realm improvements (such as wider sidewalks, public art, plazas, etc)?

Housing and Businesses - What areas are better suited for housing, mixed-use, commercial, or industrial uses?

As a reminder, please just pick <u>one</u> breakout room for tonight. You'll have an opportunity to weigh in on <u>all categories after</u> tonight's workshop through the PLAN: Charlestown Map.Social page!



Breakout Rooms by Topic

1 - Mobility
2 - Open Space and Resiliency
3 - Public Realm
4 - Locations for Businesses and Housing

Next Steps

Jason Ruggiero, Community Engagement Manager



Next Steps

Share your input on Map. Social throughout the summer!

Join us on **June 29th** for Planning Places Part II: Original Peninsula and Lost Village. **New date**

- "What should this area look like?"
- "What elements do we love about our residential areas?"
- "What tools do we have to preserve the elements of the historic peninsula that we really love?"

Next Advisory Group Meeting: Late July/Early August



For those unable to join tonight,

Please share the map.social link! http://bit.ly/mapcharlestown

We will also host a Chat with a Planner on **June 9th** on using Map.Social. Bring any questions you have.

All meeting content available:

www.bostonplans.org/plancharlestown



Appendix



PLAN: Charlestown Staff Team

Planning



Ted Schwartzberg
Project Lead
Senior Planner II



Anna Callahan *Planner II*

Engagement



Jason Ruggiero
Community Engagement Manager

Urban Design



Meghan Richard Urban Design Lead Preservation Planner & Urban Designer II



Kelly Sherman *Planner I*



Chris Breen Urban Renewal Manager



Natalie Punzak *Urban Designer I*

Why PLAN: Charlestown?

PLAN: Charlestown is a neighborhood-wide planning initiative in Charlestown. Guided by Imagine Boston 2030, the planning process will build on earlier planning initiatives and will assess their stated goals for Charlestown. The process will produce a framework to predictably shape the future of Charlestown, and identify opportunities to preserve, enhance, and grow over the next twenty years.

Specifically, PLAN: Charlestown will:

- Recommend updates for Charlestown's zoning (Article 62)
- Produce Urban Design Guidelines
- Provide regulations to guide contextually appropriate growth

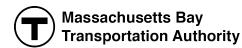


Project Partners

Charlestown Stakeholders

- Individual Community Members
- Elected Officials
- Advisory Group
- Community Organizations

Commonwealth





City of Boston



Boston Centers for Youth and Families



Environment



Landmarks Commission



Neighborhood Services



Parks and Recreation



Public Health Commission



Public Works



Public Facilities



Schools



Transportation



Advisory Group Members

Ex-officio Members

Representative Dan Ryan

Senator Sal DiDomenico

Councilor Lydia Edwards

Councilor Annissa Essaibi George

Councilor Julia Mejia

Councilor Michelle Wu

Melissa Brennan

Brian Callahan

Mary Chippa

Amber Christofferson

Sarah Coughlin

Elaine Donovan

James Donovan

KarieEverett

Shannon Fitzgerald

Anda French

Tina Goodnow

Julie Hall

Intiya Isaza-Figueroa

Nancy Johnsen

Chris Kuschel

Joanne Massaro

Mary McCarthy

Ryan McCarthy

Lisa McGoff-Collins

Zaire Richardson

Niko Skiadas

Phil Smith

Paul Sullivan

Karson Tager

Stephanie Ward

Amanda Zettel



In 20 years, these areas won't look the same.



Medford Street (1965)



Hood Park (2020)



Rutherford





Rutherford Avenue (2020)

