

Welcome

Jason Ruggiero, Community Engagement Manager



Meeting Recording

At the request of community members, this event will be recorded and posted on the PLAN: Charlestown project webpage at

<u>http://bostonplans.org/PlanCharlestown</u> for those who are unable to attend the Zoom event live.

Also, it is possible that participants may be recording the meeting with their phone cameras or other devices. If you do not wish to be recorded during the meeting, please turn off your microphone and camera.

If your camera and microphone are off, you can still participate through the text chat feature.



Zoom Tips

Welcome! Here are some tips on using Zoom for first-time users.

Your controls are at the bottom of the screen



Use the chat to type a comment or ask a question at any time – Members of the PLAN: Charlestown team will moderate the chat



To raise your hand, click on "Participants" at the bottom of your screen, and then choose the "Raise Hand" option in the participant box or dial *6



Mute/unmute – Participants will be muted during the presentation – the host will unmute you during discussion if you raise your hand and it is your turn to talk or dial *9



Turns your video on/off



Zoom Etiquette

- During the presentation, please submit written questions to the hosts via the Q&A function, to be addressed after the presentation.
- During the question and answer session, participants may also use the "Raise Hand" function in Zoom. When you hit the "Raise Hand" button, a staff moderator will know to unmute your computer. Please be mindful of background noise.
- Please be respectful of each other's time.
- We ask that participants limit their questions so that others may participate in the discussion. If you have more questions, please wait until all others attending have an opportunity to ask questions.



COVID-19 Resources

Stay up-to-date with COVID-19 related announcements, City of Boston reopening plans, and resources for you and your community at:

boston.gov/coronavirus

Content available in 16 languages.





Agenda

- Welcome and Introductions (5 min)
- What is PLAN: Charlestown? (15 min)
- Report Back on Land Use Through Time Part I (10 min)
- Charlestown's Districts: What are the needs, priorities, and goals? (60 min)
- Next Steps and Q&A

If you have a follow up item, please reach out to Jason Ruggiero (Jason.Ruggiero@boston.gov) and we will be in touch as soon as possible.



Tonight's Purpose

- Review feedback from previous workshops
- Reach consensus on subareas/districts for PLAN: Charlestown
- Begin imagining a collective vision for the future of Charlestown and discuss how these districts can help achieve this vision
- Begin to identify opportunities for placemaking, open space, and improved mobility connections



PLAN: Charlestown Staff Team

Planning



Ted Schwartzberg
Senior Planner II



Anna Callahan *Planner II*

Engagement



Jason Ruggiero
Community Engagement Manager

Urban Design



Meghan Richard Preservation Planner and Urban Designer II



Kelly Sherman *Planner I*



Chris Breen Urban Renewal Manager



Natalie Punzak *Urban Designer I*



Marcus Mello Urban Designer I

Who is in the room?

Zoom Icebreaker Questions

Project Overview

Ted Schwartzberg, Senior Planner II



Why PLAN: Charlestown?

PLAN: Charlestown is a neighborhood-wide planning initiative in Charlestown. Guided by Imagine Boston 2030, the planning process will build on earlier planning initiatives and will assess their stated goals for Charlestown. The process will produce a framework to predictably shape the future of Charlestown, and identify opportunities to preserve, enhance, and grow over the next twenty years.

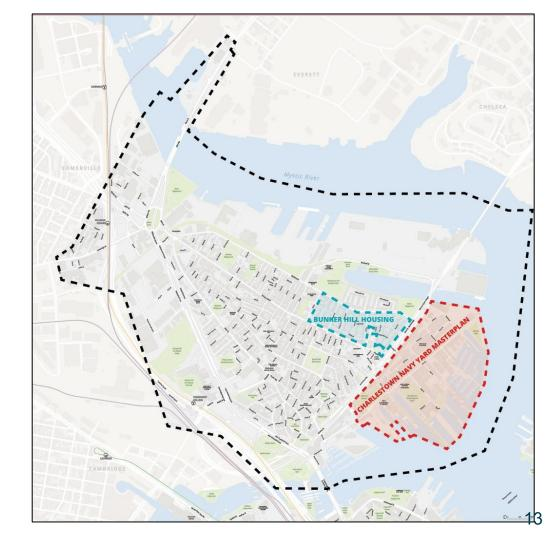
Specifically, PLAN: Charlestown will:

- Recommend updates for Charlestown's zoning (Article 62)
- Produce Urban Design Guidelines
- Provide regulations to guide contextually appropriate growth



Study Area

- _ _ PLAN Charlestown
 Study Area
- Bunker Hill Housing
- Charlestown Navy Yard Master Plan





Planning Framework











Land Use - Housing



PLAN: Charlestown







Land Use - Commercial

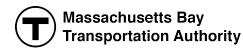


Project Partners

Charlestown Stakeholders

- Individual Community Members
- Elected Officials
- Advisory Group
- Community Organizations

Commonwealth





City of Boston



Boston Centers for Youth and Families



Environment



Landmarks Commission



Neighborhood Services



Parks and Recreation



Public Health Commission



Public Works



Public Facilities



Schools



Transportation



Climate Ready Charlestown

Climate Ready Charlestown is a neighborhood planning process focused on climate adaptation happening concurrently with PLAN: Charlestown.

Once Phase II is complete, PLAN: Charlestown will take the recommendations created by both phases of Climate Ready Charlestown and codify their strategies into zoning and development Review standards.





Pre-Process Engagement Community Conversations

Information Gathering Understanding Community Needs

Understanding Charlestown Today



Visioning, Goals, and Guiding
Principles
Community-wide and Subareas

Refine

Diving Deeper into Priorities
Trade-offs and Scenario Planning

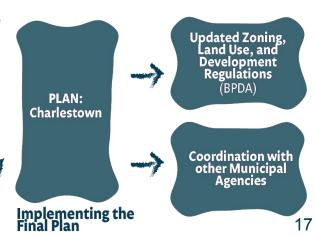
Refine

RecommendationsDevelopment Guidelines and
Zoning Recommendations

Planning for Charlestown Tomorrow







Development Proposals

Article 80 Projects

- Letter of Intent
- Under Review
- Board Approved
- Under Construction



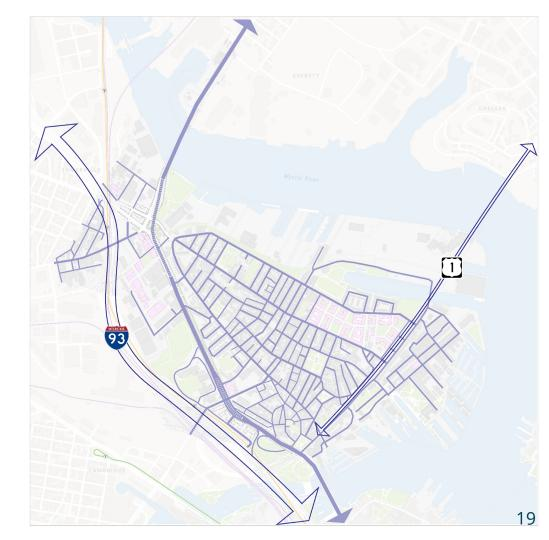
Large Project

Planned Development Area (PDA) / PDA Masterplan





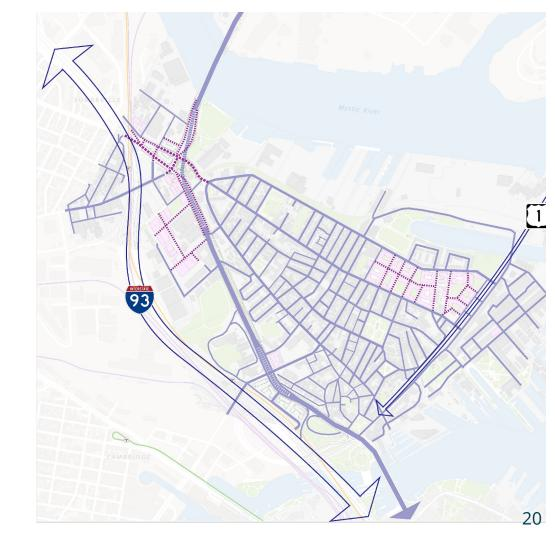
Current Network





Planned Network

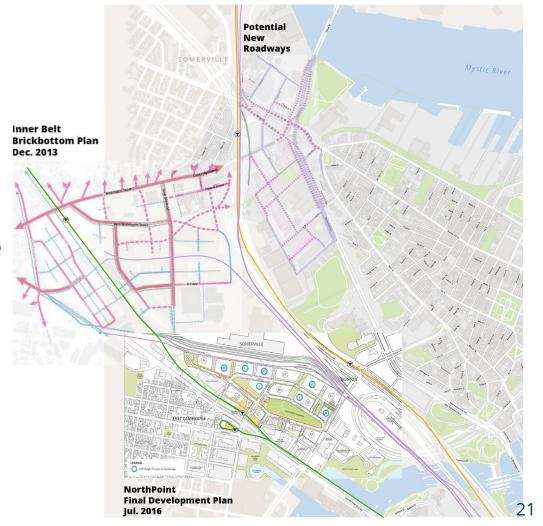
- Includes:
 - Sullivan Square & Rutherford redesign
 - New streets in Hood Park and Bunker Hill Housing



Future Network?

Future workshop discussions:

- Extend the grid?
- What infrastructure investments (bridges, public parks, etc.) would be needed to significantly increase development capacity?
- Where should development go?





Land Use Through Time Part I

Kelly Sherman, Planner I



Did you attend Part I of the Land Use Through Time workshop?

Zoom Question

		Definition	Examples
TO S	Paths	Routes people use to move through space	Streets, sidewalks, trails, bus or transit routes
₽	Edges	Boundaries	Shorelines, major streets, overpasses, walls, buildings
	Orienting Landmarks	Unique or memorable points of reference people use to navigate/orient	Buildings, steeples, signs, stores, mountains
	Nodes	Places in the community where people come together or linger	Squares, parks, main streets or shopping areas
2/	Districts	Defined areas with shared characteristics that people move into and through	Neighborhoods, main streets

Definition

Image source: Kevin Lynch (1960), *Image of the City*

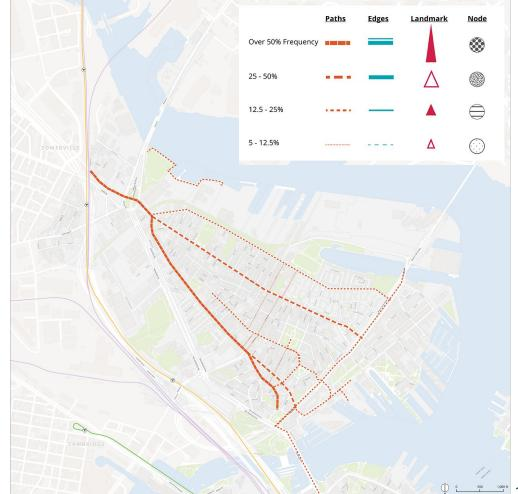


Evamples

Paths

Routes people use to move through space

	Response	Response Frequency
1	Main Street	57%
2	Bunker Hill Street	43%
3	Warren Street	33%

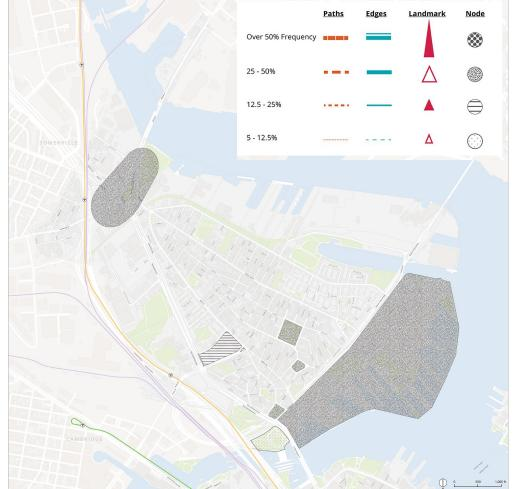




Nodes

Places in the community where people come together or linger

	Response	Response Frequency
1	Monument Square	48%
2	City Square	39%
3	Training Field	35%
4	Navy Yard	28%
5	Sullivan Square	26%



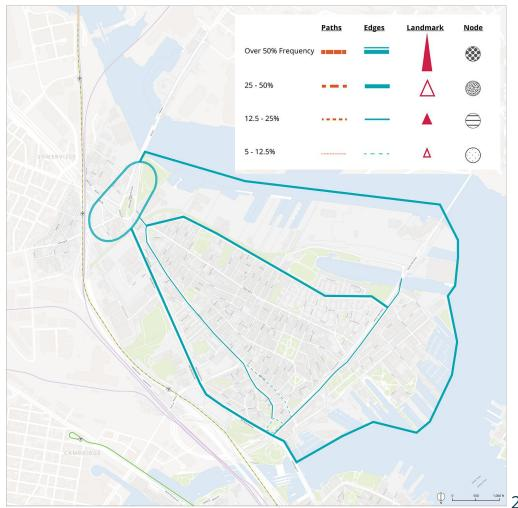


Edges *Boundaries*

	Response	Response Frequency
1	Navy Yard / Waterfront / Harbor	43%
2	Rutherford Avenue	41%
3	Sullivan Square	35%
4	Medford Street	28%
5	Mystic River	26%







District Framework

Anna Callahan, Planner II



Districts

Defined areas with shared characteristics that people move into and through







What area is considered "historic"?

1-7 selections

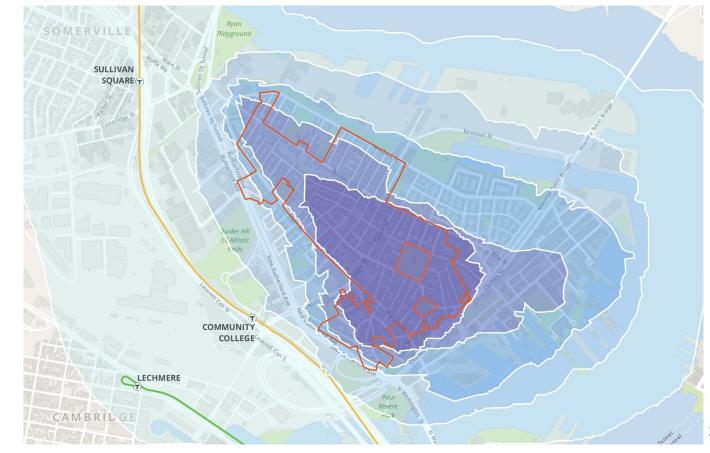
7-13 selections

13-18 selections

18-23 selections

23-33 selections

NDOD area



Land Use Through Time Part I Survey



Why divide into <u>draft</u> subareas?

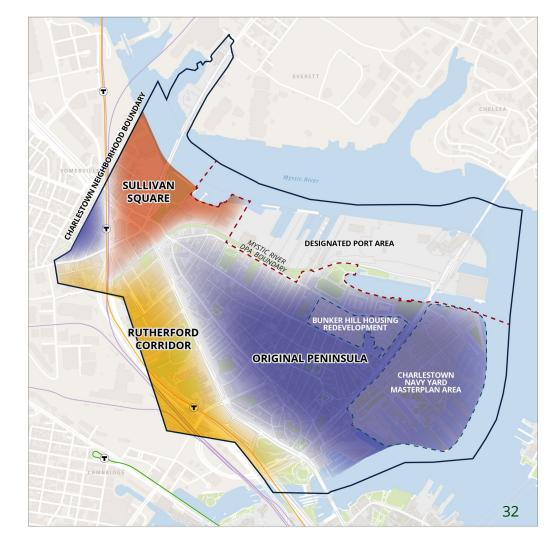
- Most people already think of their community in districts and nodes.
- Some areas may have different needs or concerns for the future (i.e. flood resiliency, new growth, preservation of historic character)
- **Provides a framework** to drill down into these specific issues and priorities



Draft subareas for discussion

What information did we use?

- Current use and restrictions
- Community input on future use from previous activities and plans
- Public v. private land ownership
- Past and present development proposals





Draft Subarea Discussion

Do these draft subareas reflect how you think about Charlestown? Why/Why not? Are there other subareas/districts that you think of? Why? What are their characteristics?

Thinking about the needs of each individual subarea, what topics do you think are important to discuss as part of PLAN: Charlestown?



Envision Charlestown's Future

Jason Ruggiero, Community Engagement Manager Anna Callahan, Planner II



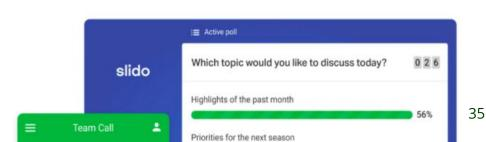
Slido

Slido is an interactive polling feature that will allow for real time feedback

- Go to slido.com
- 2. Type **X566** where it says "Enter code here".



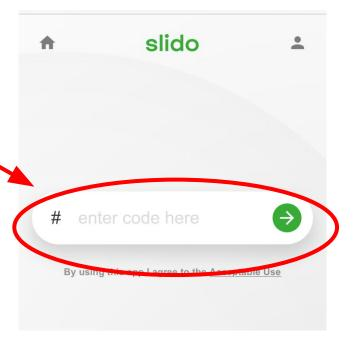
Host meetings people will love



Slido

Slido is an interactive polling feature that will allow for real time feedback

- 1. Go to slido.com
- 2. Type **X566** where it says "Enter code here"





In 2040, I will be ____ years old.*

*Hint: Add 20 years to your current age Type in the chat

slido

What are your biggest hopes for Charlestown over the next 10-20 years

(i) Start presenting to display the poll results on this slide.

slido

What are your biggest concerns for Charlestown over the next 10-20 years

(i) Start presenting to display the poll results on this slide.

slido

For areas that are better suited to change, what type(s) of investment would you like to see?

(i) Start presenting to display the poll results on this slide.

Next Steps



Next Steps

If anyone was not able to attend, please share the online survey available online through April 21st.

The survey and all meeting content: www.bostonplans.org/plancharlestown



Save the Date

Next Advisory Group Meeting: May 12th

Next Workshops:

May 26th (Rutherford & Sullivan sub-areas)
June 23rd (Original Peninsula sub-area)

- "What do we want these areas to look like?"
- "What type of development(s) do we need to accommodate our goals and priorities?"
- "How do we preserve the elements of the historic peninsula that we really love?"

Climate Ready Boston Phase II: April 29th Open House

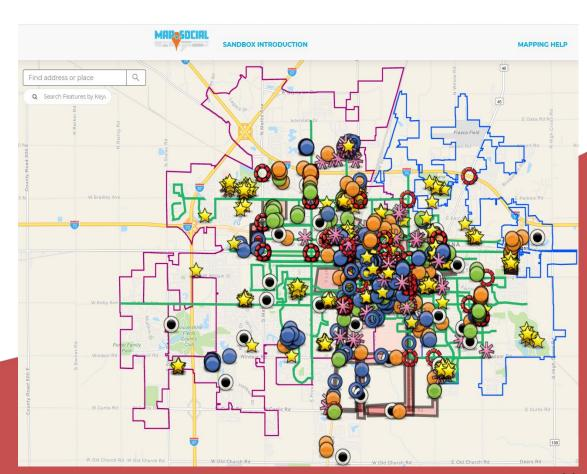


Coming Soon

Where are there **placemaking** and **public realm** opportunities?

Where would you like to see **open** space?

Where would you like to see improved **street and pedestrian connections**?





Appendix



Advisory Group Members

Ex-officio Members

Representative Dan Ryan

Senator Sal DiDomenico

Councilor Lydia Edwards

Councilor Annissa Essaibi George

Councilor Julia Mejia

Councilor Michelle Wu

Melissa Brennan

Brian Callahan

Mary Chippa

Amber Christofferson

Sarah Coughlin

Elaine Donovan

James Donovan

Karie Everett

Shannon Fitzgerald

Anda French

Tina Goodnow

Julie Hall

Intiya Isaza-Figueroa

Nancy Johnson

Chris Kuschel

Joanne Massaro

Mary McCarthy

Ryan McCarthy

Lisa McGoff-Collins

Zaire Richardson

Niko Skiadas

Phil Smith

Paul Sullivan

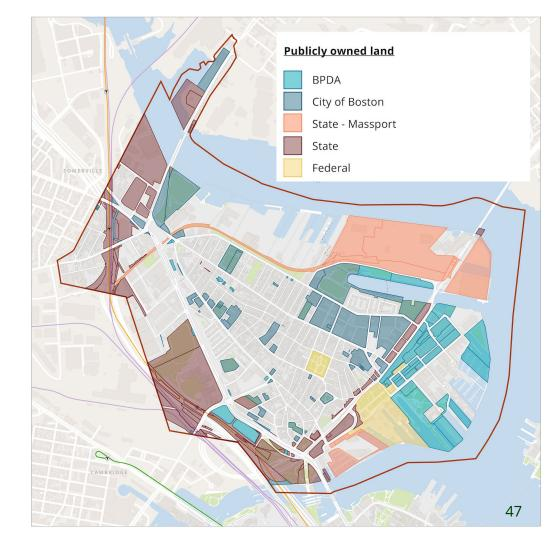
Karson Tager

Stephanie Ward

Amanda Zettel



Public Ownership





What criteria did we consider?

Current use and character

- Parcel size
- Current zoning
- Other regulations such as Designated Port Areas (DPA) or Neighborhood Design Overlay District (NDOD) boundaries
- Existing residential fabric
- Adjacency to edges or major paths (i.e. shoreline, Rutherford Ave., Medford St.)

Previous and ongoing planning studies

- Imagine Boston 2030 identified Sullivan Square and Rutherford Avenue
- Boston Transportation Department's Transportation Study for Sullivan Square and Rutherford Avenue



What criteria did we consider?

Future Opportunities

- Land ownership
- Current development proposals (Article 80)
- Public realm and placemaking opportunities
- Desired open space locations
- Key connections



What criteria did we consider?

- Desired Community Goals and Future Performance
 - What areas are better suited to stay the same versus change?
 - What uses should this area prioritize to address the community's broader needs?
 - What do we want this area to look like? *(focus at the next two workshops)*

