Public Workshop #3

Wednesday, November 5, 2014 6:00 to 8:00 PM Corcoran Mullens Jennison Community Building, 270 Mt. Vernon Street



Why Are We Redesigning the Street?









Meeting Agenda

- 1. Background: How we got here
- 2. Preliminary Design
 - a) Street Vision & Identity
 - b) Roadway Design
- 3. Breakout Group Discussions: Tell us what you think!



EVERNONS REDESIGN PROJECT

Meeting Agenda

- 1. Background: How we got here
- 2. Preliminary Design
 - a) Street Vision & Identity
 - b) Roadway Design
- 3. Breakout Group Discussions: Tell us what you think!



EVERNONS REDESIGN PROJECT







Where are we now?

Since the May 29 meeting

- Preliminary Design Development
- **Public Agency Coordination**
 - Boston Transportation Department (BTD)
 - State Department of Conservation & Recreation (DCR)
 - Boston Parks Department
 - Boston Water and Sewer Department
 - Boston Department of Public Works (DPW)
 - Police, Fire, & Emergency Medical





March 27th Public Workshop





May 29th Public Meeting









"Crosswalks by bus stops would be safer to residents." Ralph, age 17

Better sidewalks and crosswalks

"Mt. Vernon Street could use more plants. It is a long street that is so plain. Make it safer for drivers and students by having something like barriers so students don't jump into the street." Alicia, age 17











Improved Bicycle Accommodations













Better Lighting

"What I want to see change in Mt. Vernon Street is more street lights because at night it is pitch black and you can't see anything."

Paul, Age 15





Safer School Bus and Pick Up & Drop Off Activity









Enliven "dead" Spaces

"[Mt. Vernon Street] is just one long boring road that has nothing going on. I would like to see new buildings and more people..." Diniz, age 17















Gateways







What We Heard From You Identify and Sense of Place

Wayfinding









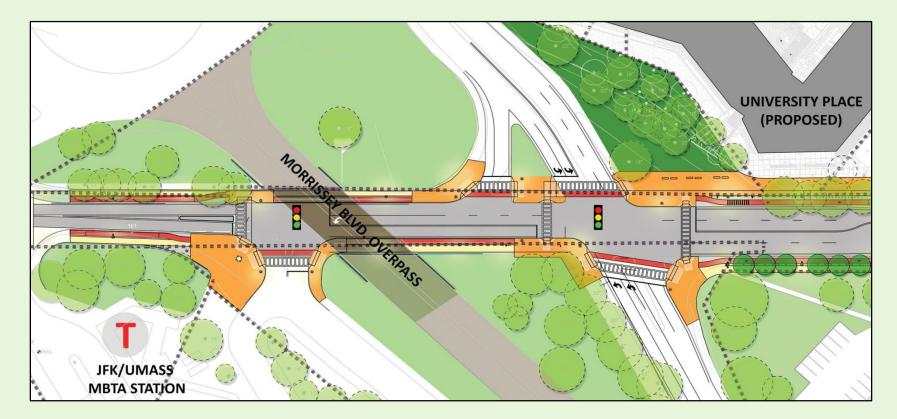






Design Phases

Conceptual Design → 25% and 100% Plans

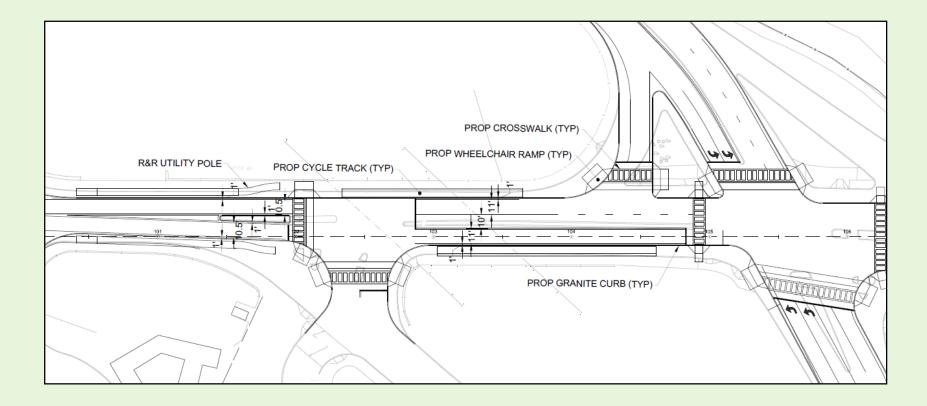






Design Phases

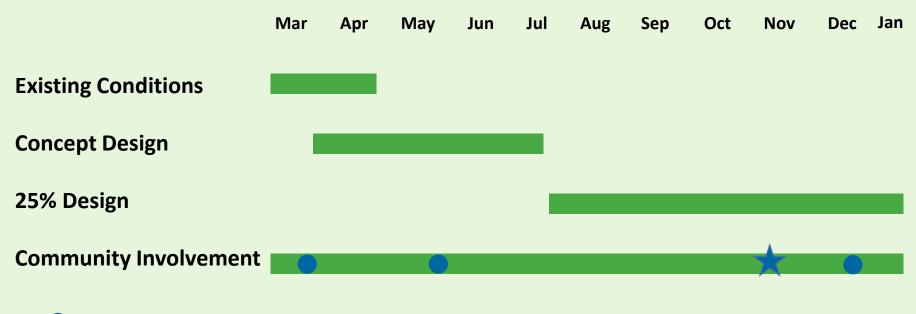
Conceptual Design → 25% and 100% Plans

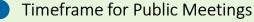






Project Timeline: 25% Design










Short Term Strategies

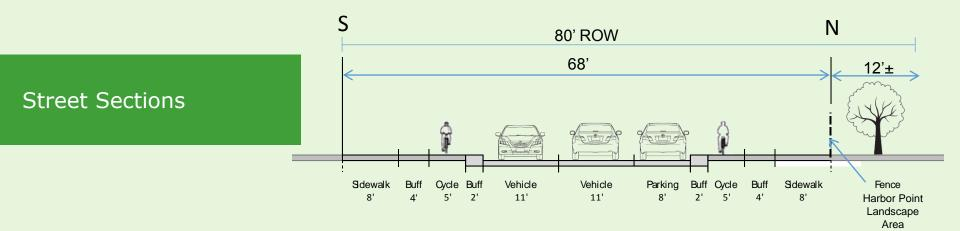


Gateway Art





Long Term Strategies



Lighting







Long Term Strategies

Street Furniture

















Meeting Agenda

- 1. Project Background
- 2. Preliminary Design
 - a) Street Vision
 - b) Roadway Design
- 3. Breakout Groups



EVERNONS REDESIGN PROJECT

Identity & Wayfinding







Identity



Cultural Institutions
University
Destination
Seascape

HarborWalk Beautiful Natural Environment History

Safety Vibrant Eating & Restaurants Retail Activity & Fitness Play & Parks Neighborhood Family-friendly







Orientation + Placemaking

For Enjoyment, Pride, Safety & Growth







Audience and Destinations

Residents Students

Workers

Tourists



for Smarter Citie




















Wayfinding Strategy







History








Environment








Learning & Play







Transit / Motion







Just for Fun









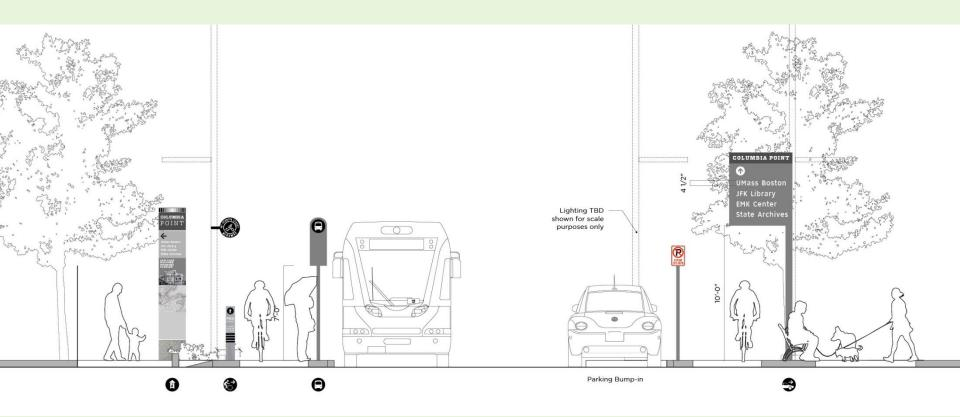








Sign Placement







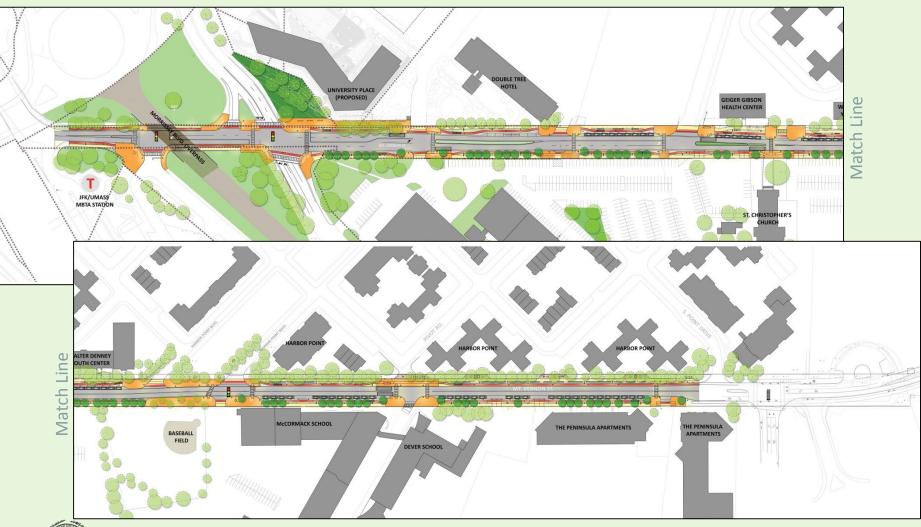
Meeting Agenda

- 1. Project Background
- 2. Preliminary Design
 - a) Street Vision
 - b) Roadway Design
- 3. Breakout Groups



EVERNONS REDESIGN PROJECT

Basic Roadway Plan



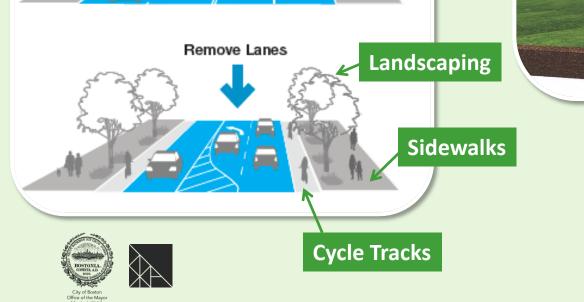






Common Design Elements

- Cycle Tracks
- Landscape Buffers
- Pedestrian Improvements
- Reduced Road Width





VERNON四 Redesign project Columbia point

Roadway Segments

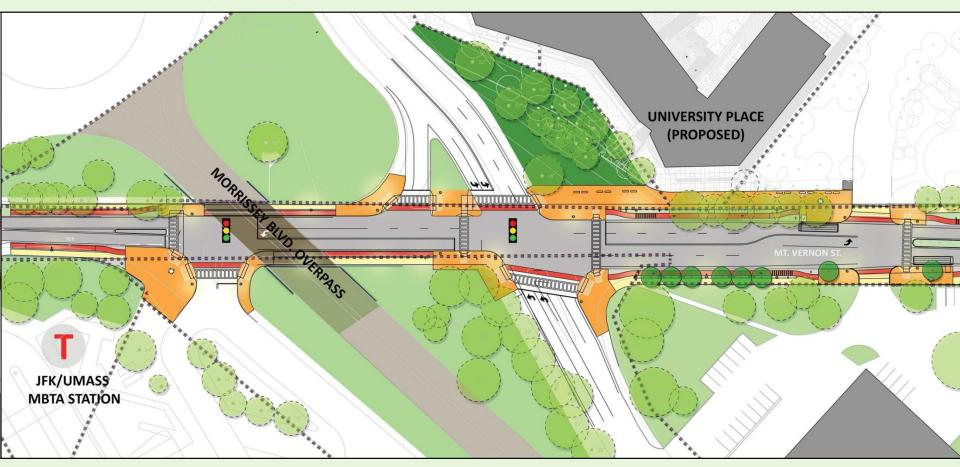








City of Boston Office of the Mayo Martin J. Walsh

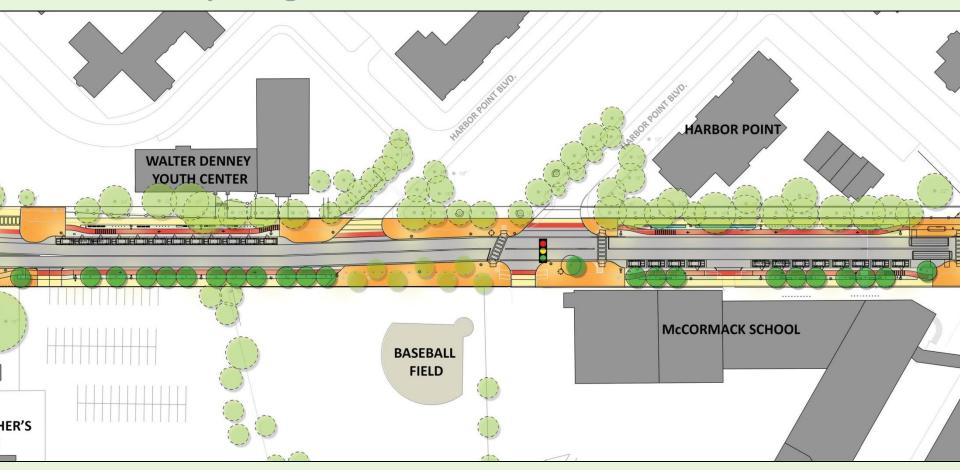












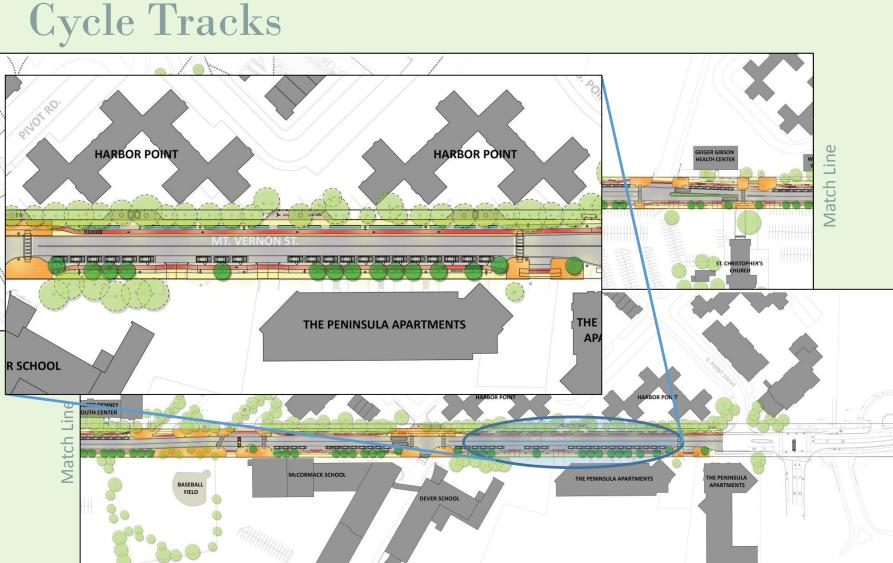
















Cycle Tracks





SIDEWALK PERFORATED -CROSS SLOPE EDGE TO RAIN GARDEN

RAINGARDEN -PLANTING -INFILTRATION SOIL -UNDERDRAIN -OVERFLOW AREA DRAIN

INFILTRATION STRIP







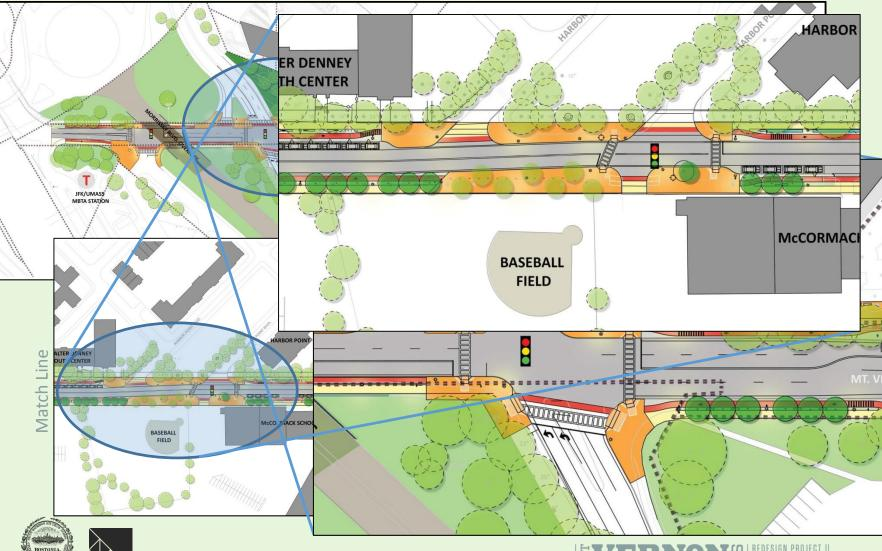






Mixing Zones











Enhanced Crosswalks



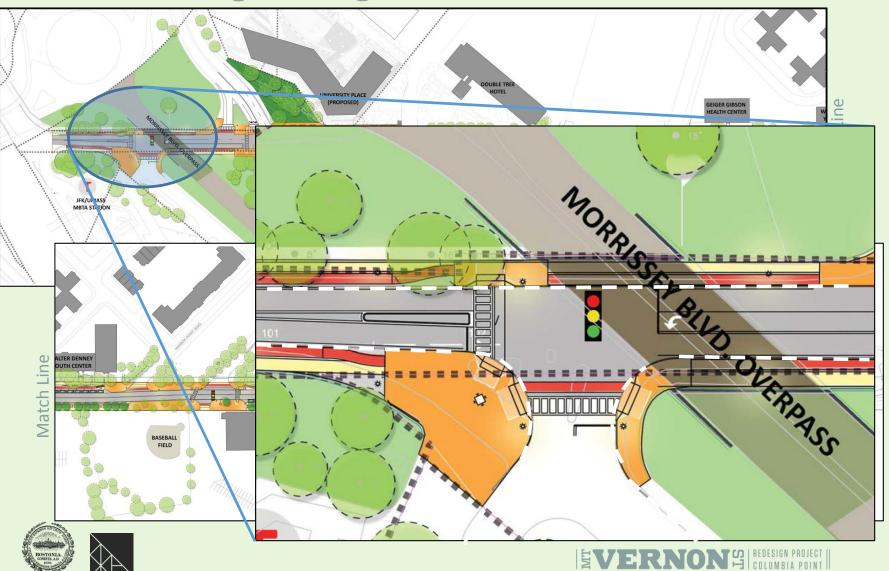
Enhanced Crosswalks



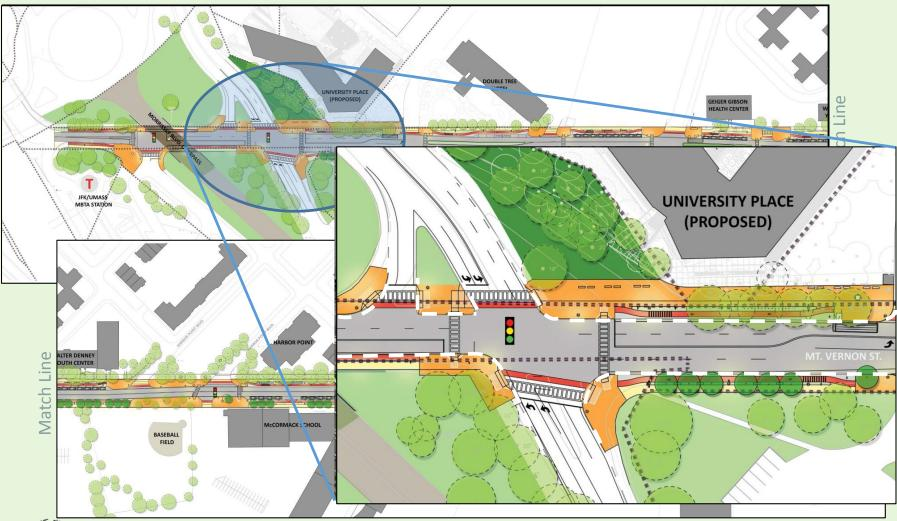




Road Design: Right Turns



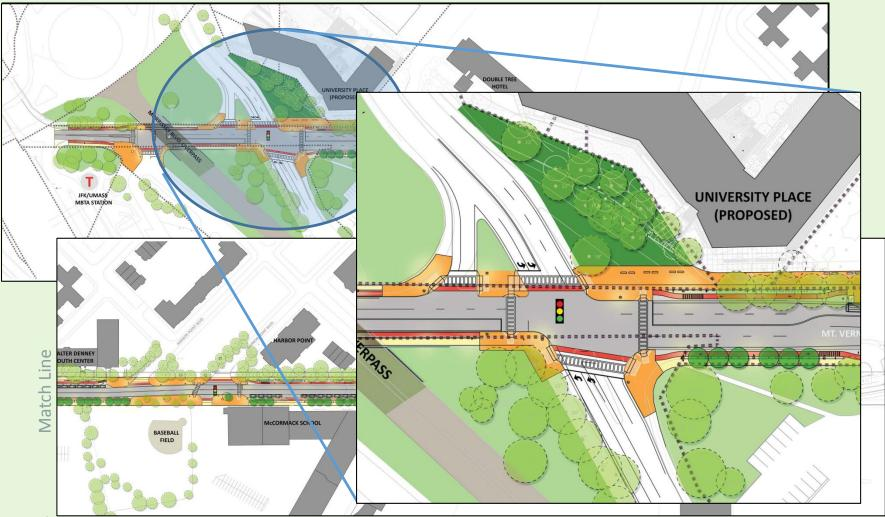
Road Design: Right Turns







Gateway









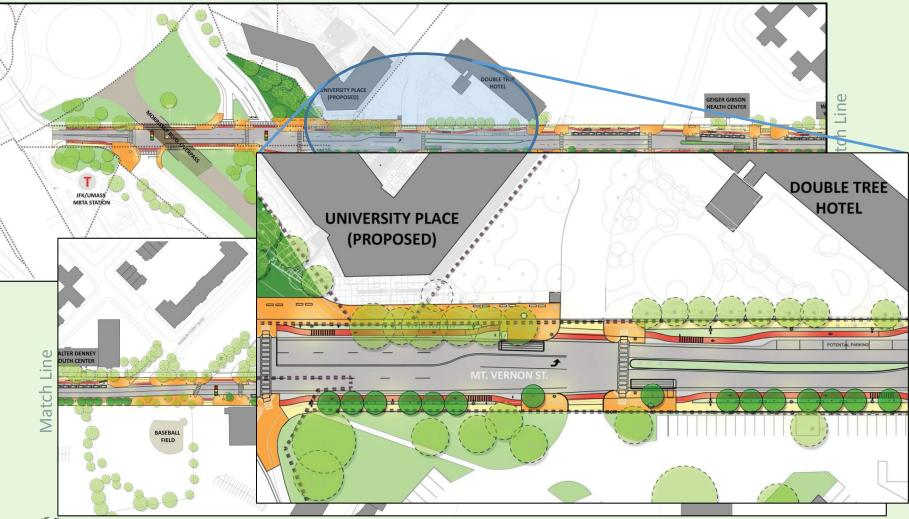
Gateway Landscape







Linear Plaza















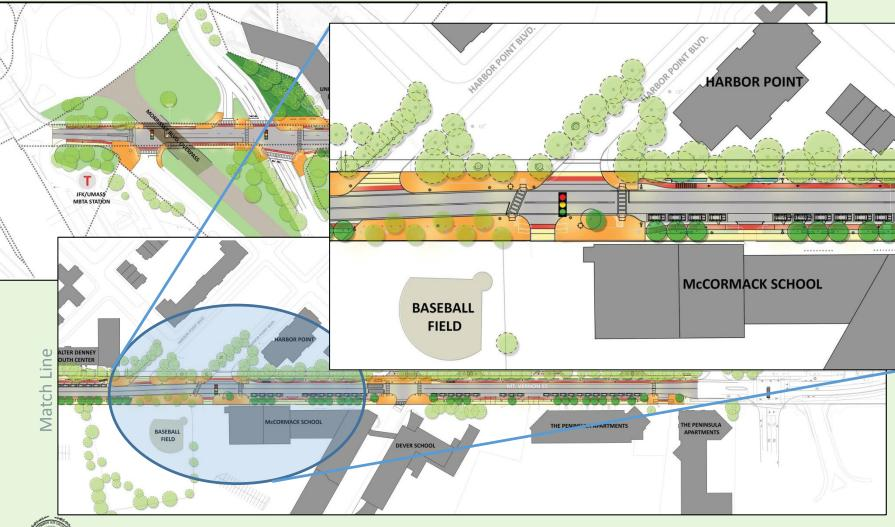









Grove Area





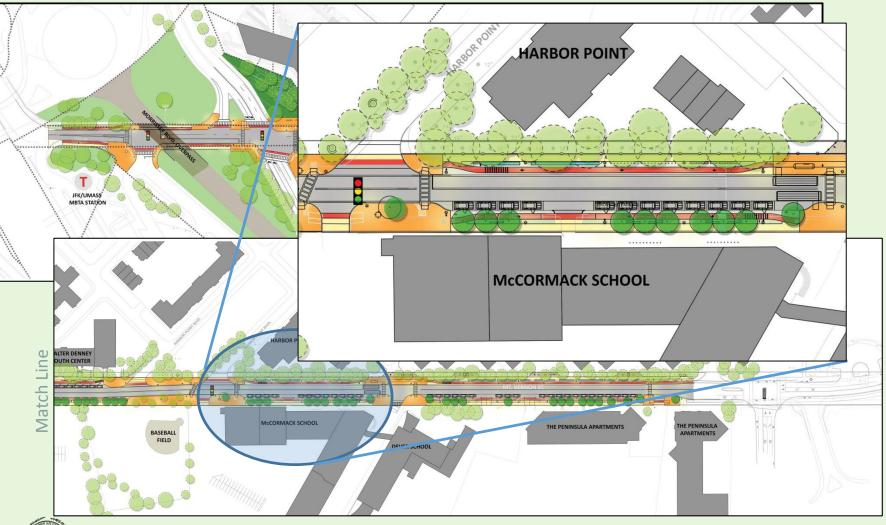
Grove







School Area







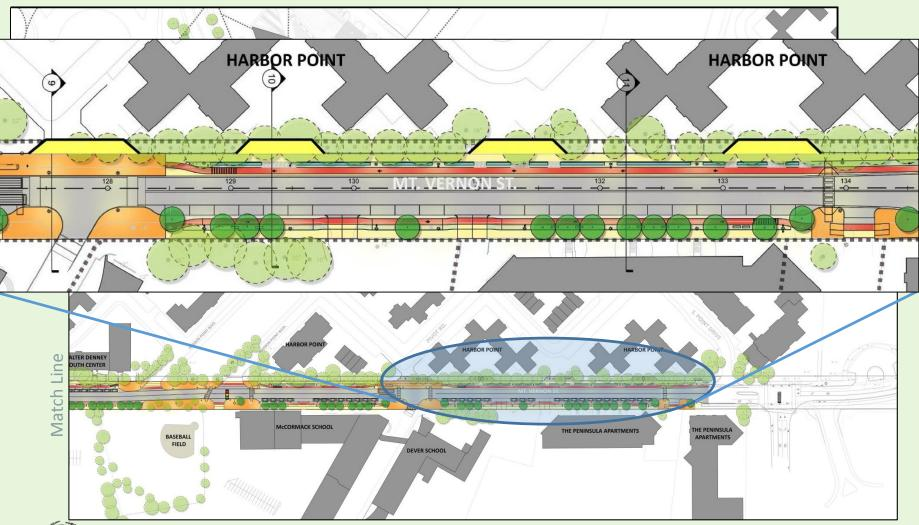
School Entrance







Alcoves







Alcoves













Meeting Agenda

- 1. Project Background
- 2. Preliminary Design
 - a) Street Vision
 - b) Roadway Design
- 3. Breakout Groups



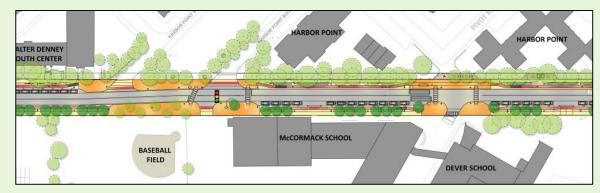
EVERNONS REDESIGN PROJECT

Breakout Groups

#1: Section I – DCR Roadway Section



#2: Section II – Mid Roadway Section







Next Steps

- Final 25% Design
- Final Community Meeting



