

ADVISORY GROUP WORKING SESSION MARCH 10, 2011





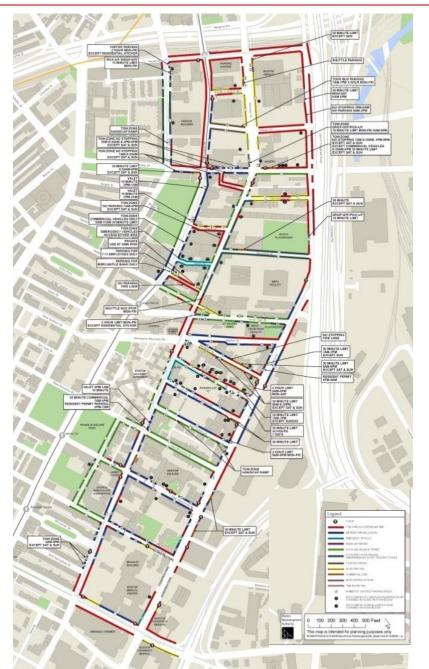


- I-93 CONCEPTUAL ANALYSIS BY CTPS
- PARKING
- COMPLETE STREETS
- PUBLIC TRANSIT
- **BICYCLE MODE RECOMMENDATIONS**
- TRANSPORTATION DEMAND MANAGEMENT (TDM) POLICIES
- MOBILITY HUBS



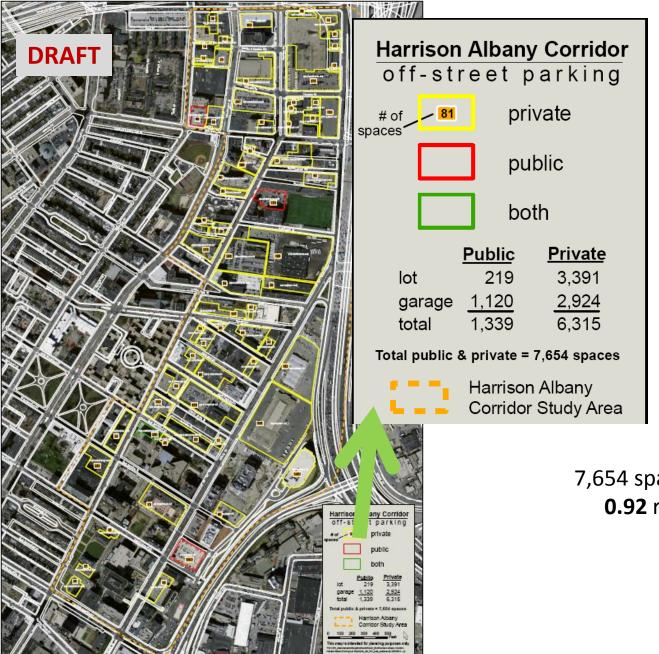
PARKING





INVENTORY OF EXISTING ON-STREET PARKING REGULATIONS



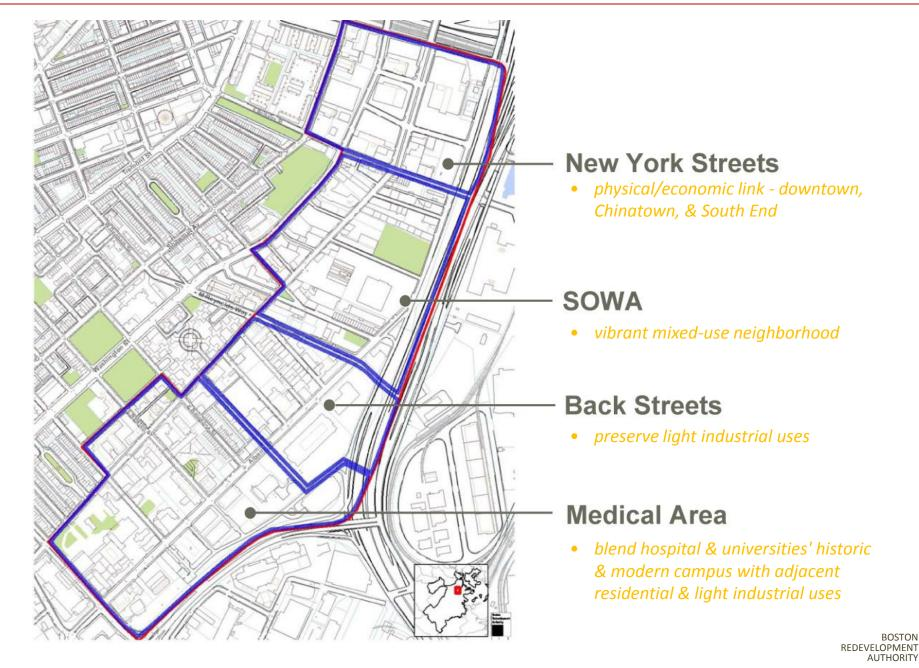


INVENTORY OF EXISTING OFF-STREET PARKING

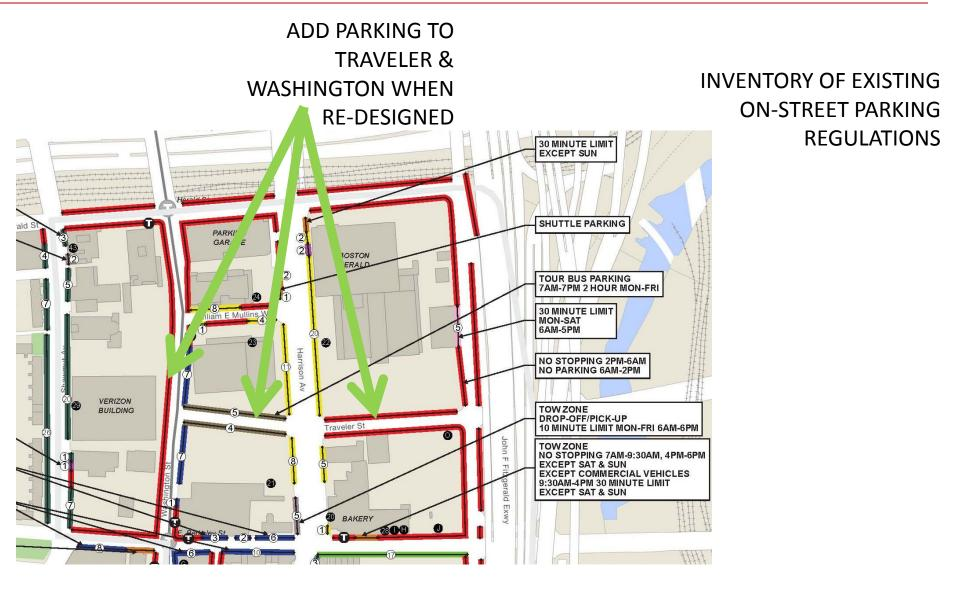
7,654 spaces for 8.3 Million s.f. 0.92 ratio (per 1,000 s.f.)



AX



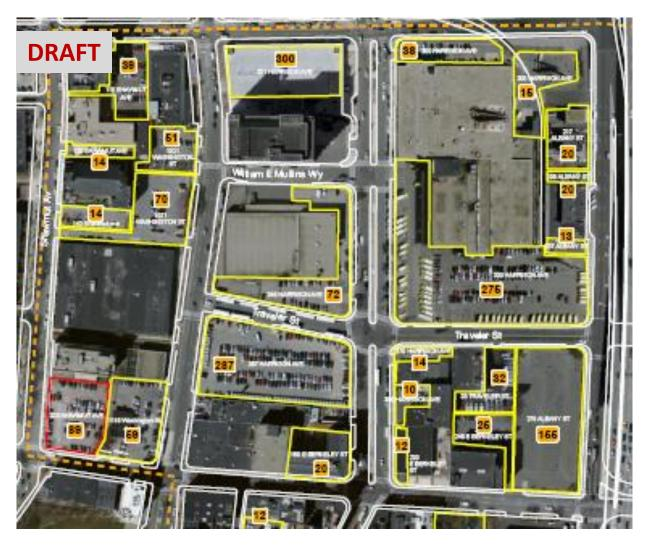






INVENTORY OF EXISTING OFF-STREET PARKING

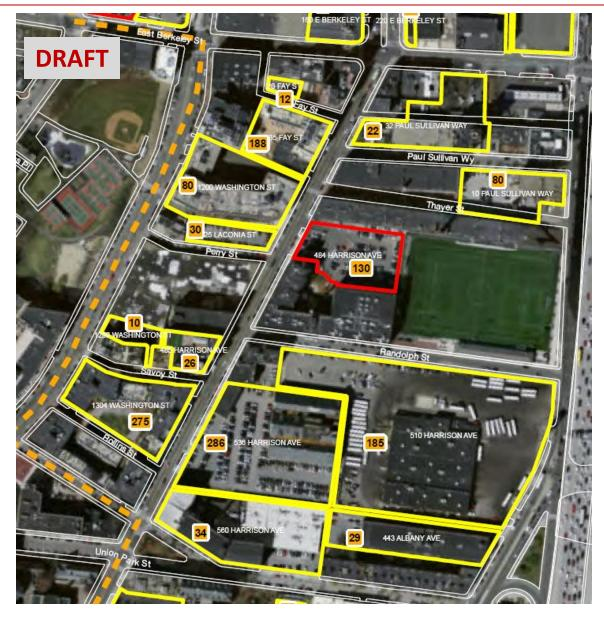
NY Streets 1,644 spaces for 1.3 Million s.f. **1.28** ratio (per 1,000 s.f.) 89 Public Spaces





INVENTORY OF EXISTING OFF-STREET PARKING

SOWA 1,533 spaces for 2.2 Million s.f. **0.70** ratio (per 1,000 s.f.) 130 Public Spaces





INVENTORY OF EXISTING OFF-STREET PARKING

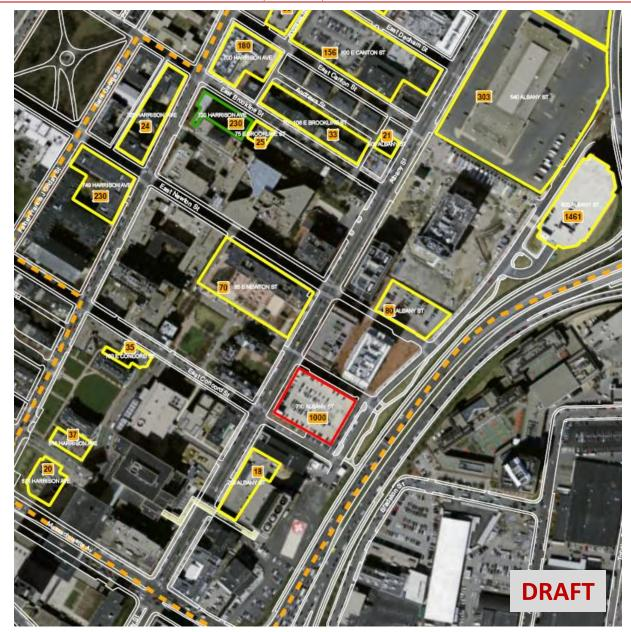


Back Streets 1,003 spaces for 1.2 Million s.f. **0.84** ratio (per 1,000 s.f.) All Private Spaces



ADVISORY GROUP WORKING SESSION, MARCH 10, 2011

TRANSPORTATION

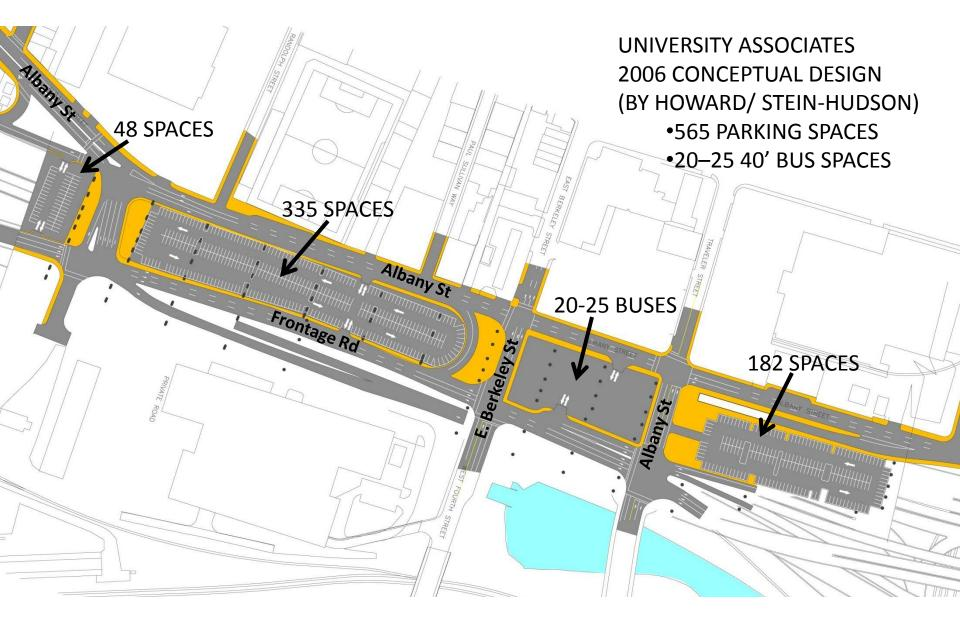


INVENTORY OF EXISTING OFF-STREET PARKING

Medical Area 3,464 spaces for 3.6 Million s.f. 0.95 ratio (per 1,000 s.f.) 1,120 Public Spaces



PARCELS UNDER I-93







PROJECTS and GUIDELINES

BOSTON TRANSPORTATION DEPARTMENT





Boston Complete Streets

Vision

🗴 Multi-modal

- Pedestrians
- People with Disabilities
- Bicycles
- Transit
- Motor Vehicles







Boston Complete Streets

Vision



- Street Trees
- Plantings
- Rain Gardens
- LED Street Lights
- Pervious Sidewalks








Boston Complete Streets

Vision



- Intelligent signals
- Smart meters
- EV Charging
- Remote monitoring
- Interactive spaces

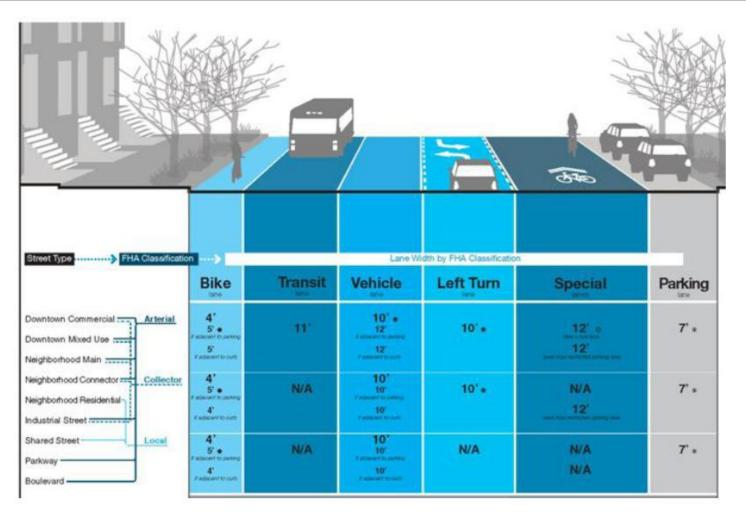






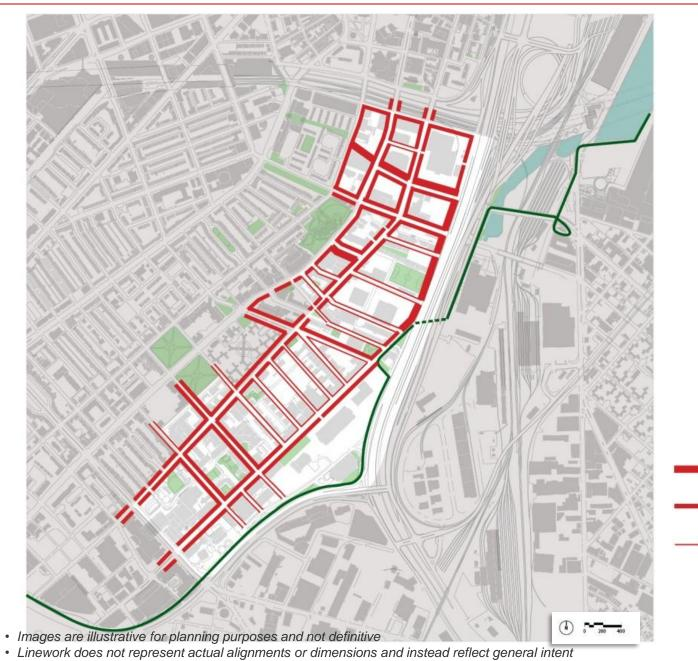


Minimum Lane Widths





STREETSCAPE GUIDELINES



STREETSCAPE TYPES

Type A (16' and Up): Double or Single Row of Trees

Type B (10'-16'): Neighborhood Main

Type C (5'-10'): Neighborhood Local / Back Streets

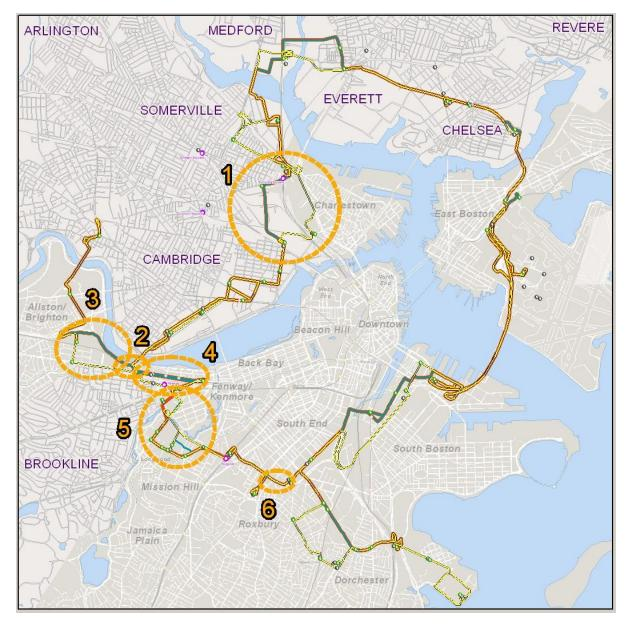




TRANSIT

ALRANY

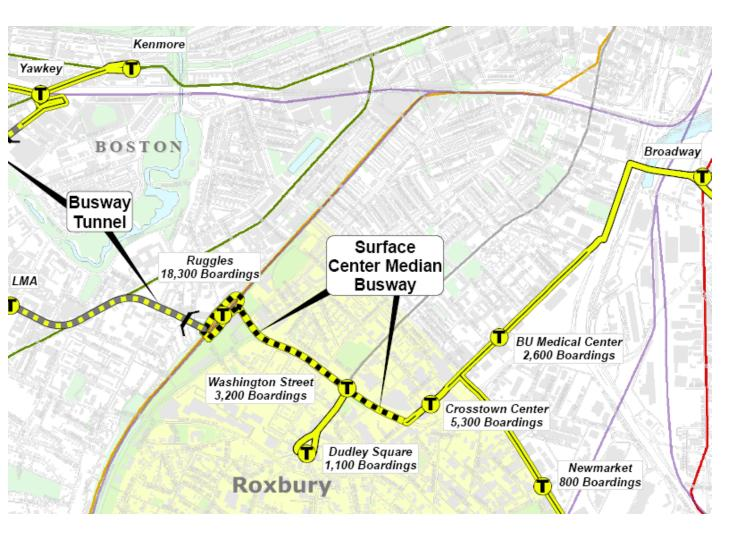
CORRIDOR



URBAN RING

- MassDOT has suspended permitting & design process – project remains in long-range plans
- Individual "stand-alone" components are still moving forward:
 - East Boston Haul Road
 - Melnea Cass Blvd

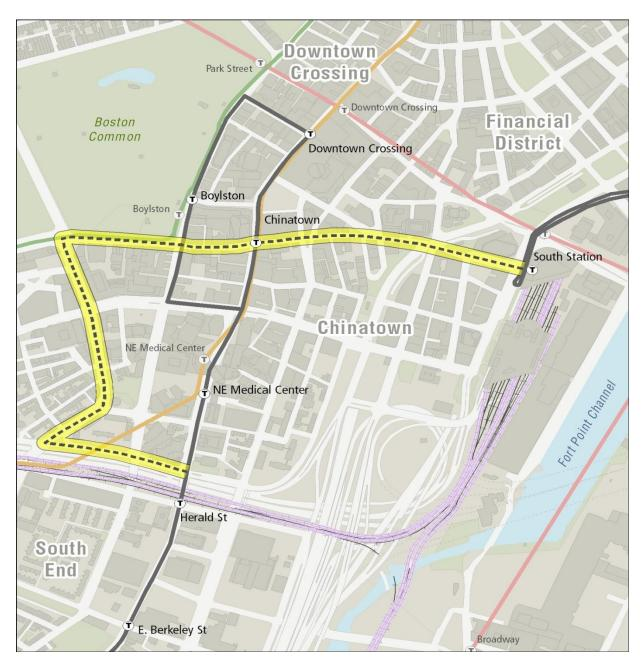




URBAN RING

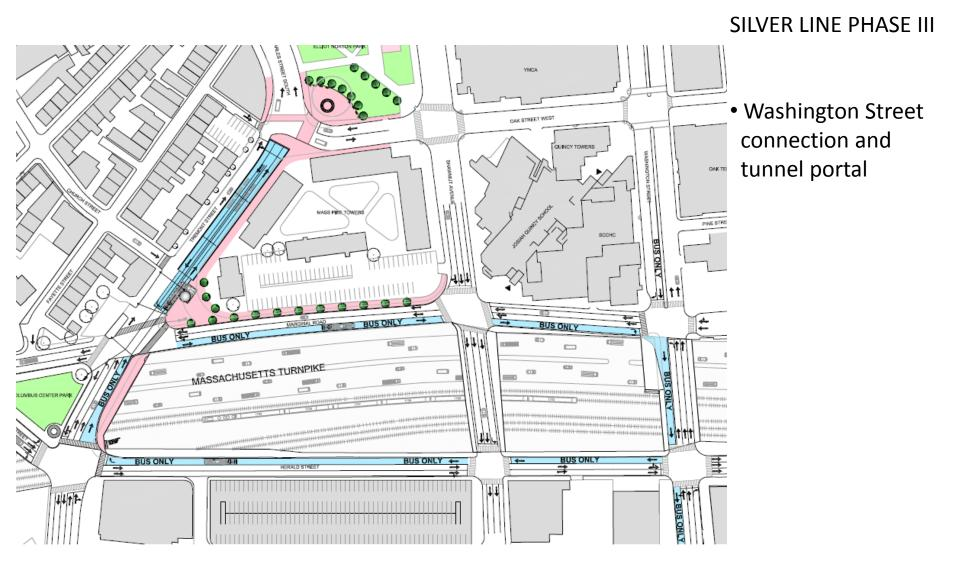
- Albany St alignment
- 2,600 daily boardings projected @ BUMC



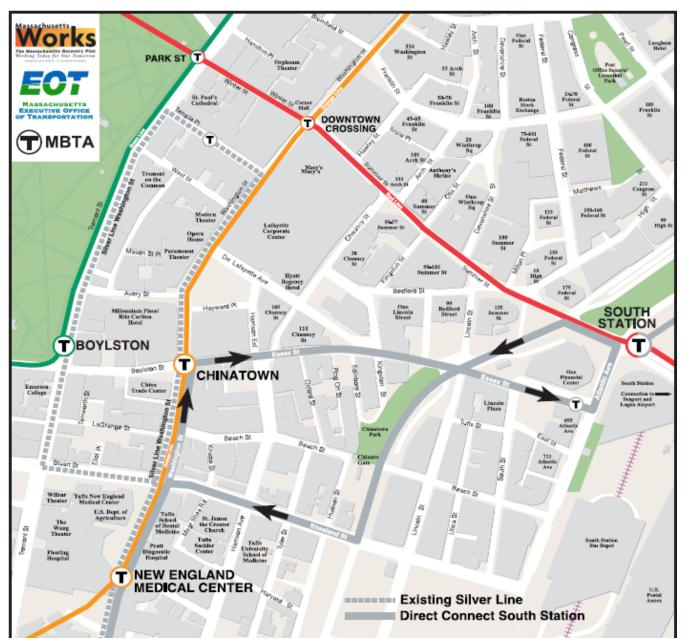


SILVER LINE PHASE III

- MBTA has suspended permitting & design process – project remains in long-range plans
- Direct <u>rapid tunnel</u> connection to South Boston Waterfront
- Better connection from Dudley Square
- Green and Orange line connections to South Boston Waterfront , Logan & Dudley Square
- Phase III 29,300 new daily riders – 1,300 net new daily transit riders
- \$1.1 B 2008 cost estimate








SILVER LINE - DIRECT CONNECT

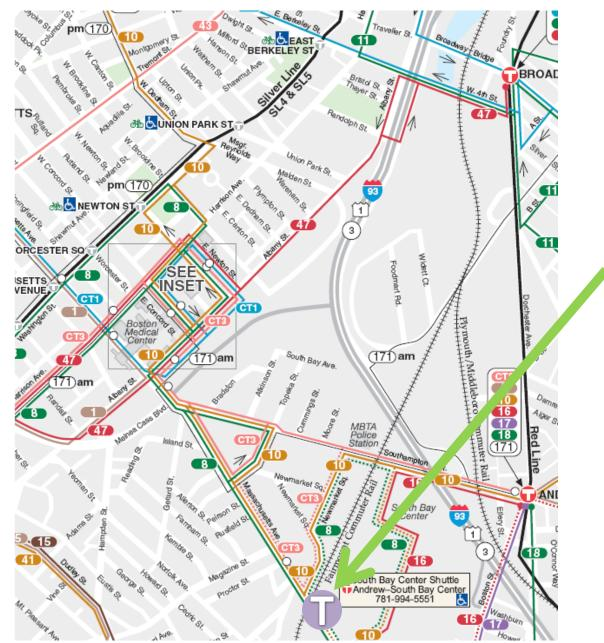




FAIRMOUNT LINE

DECEMBER 2012

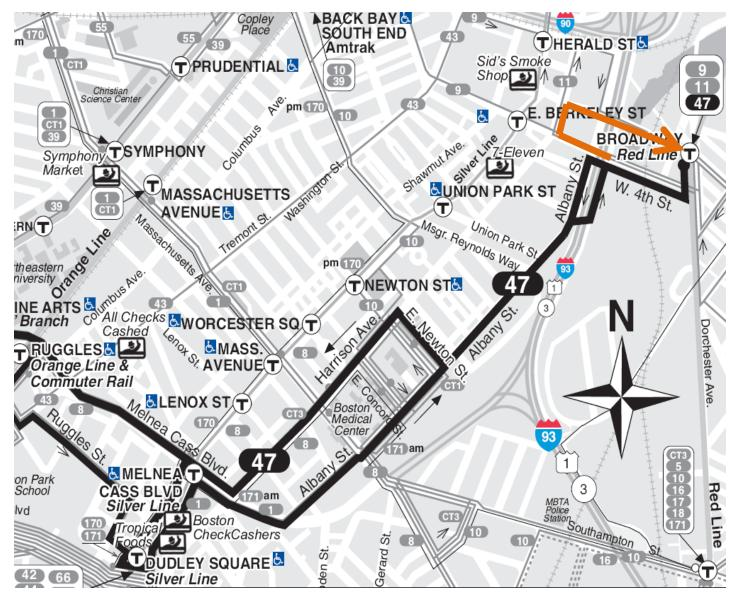




FAIRMOUNT LINE NEWMARKET STATION

- Good Coverage today provided by multiple existing routes
- Increase levels of service on existing routes as needed

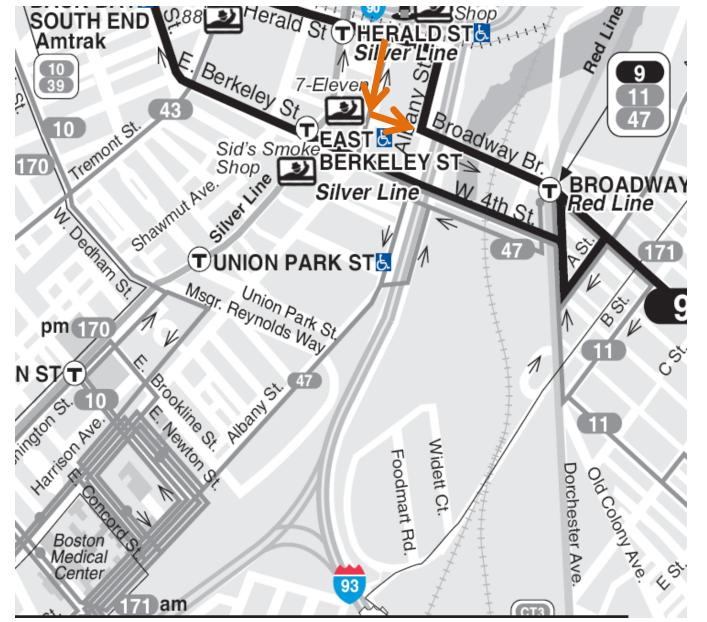




ROUTE # 47

- Potential future routing
- Utilize redesigned Traveler to serve future development

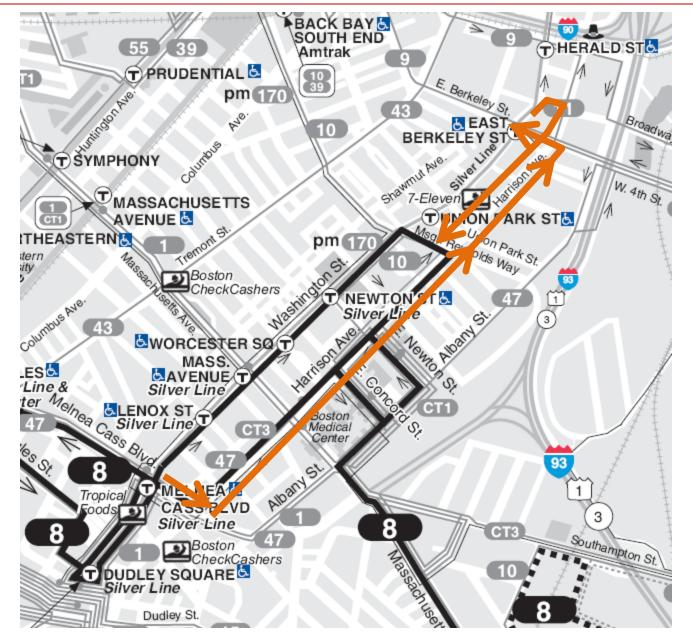




ROUTE # 9

- Potential future routing
- Utilize redesigned Traveler to serve future development





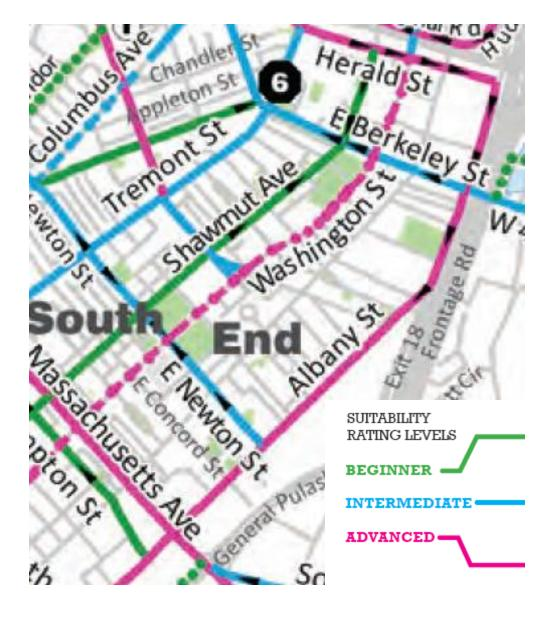
ROUTE #8


- Potential future routing
- Better serve Harrison corridor
- Provide additional intra-connectivity throughout the area including the Medical Area



BICYCLES











POTENTIAL BIKE LANES AND PATHS IN STUDY AREA • BY BOSTON BIKES 2008



HARRISON ALBANY CORRIDOR STRATEGIC PLAN



BIKE SHARE PROGRAM GOALS -61 Stations -600 Bikes -5,000 Members

Transportation Demand Management (TDM)

- Ridesharing/Carpooling
- Transit pass program
- Accommodations for car sharing providers
- Information/promotion of Travel Alternatives
- Bicycle facilities and promotion
- Parking management for optimum utilization
- On-site transportation coordinator
- Trip reduction strategies telecommuting, flex work schedules, local hiring
- Transportation Management Authority (TMA)
 TranSComm expansion?









MOBILITY HUBS

Examples of Physical Components


Criteria for Potential Locations:

- Good transit service
- Density of land uses
- Physical space available due to:
 - Future Redevelopment
 - Roadway re-design
 - Existing/future public space










MOBILITY HUB – LOCATIONS?

Washington/E. Berkeley


- Silver line
- Route #9 Bus
- Potential redevelopment



MOBILITY HUB - LOCATIONS?

Harrison/Traveler


- Re-routed #47 & #9 Buses
- Route #11 Bus
- Potential redevelopment
- Potential public ROW with roadway re-design



MOBILITY HUB - LOCATIONS?

Albany/Frontage Road

- Route #47 Bus
- South Bay Harbor Trail
- Potential public ROW
- Albany Street re-design



MOBILITY HUB – LOCATIONS?

Albany/E. Concord

- Multiple Bus Routes
- BUMC
- Albany Street re-design
- South Bay Harbor Trail
- Potential E. Concord extension