

#### 100 Acres Master Plan



#### 100 Acres Master Plan



Jobs:

12,300 Permanent

8,720 Construction (City)

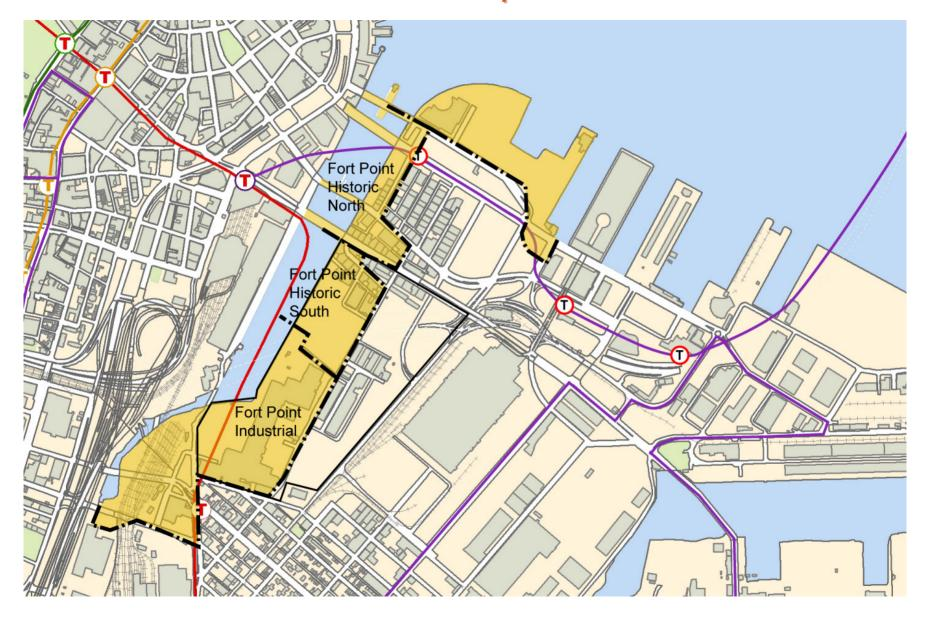
13,350 Construction (State)

Open Space: 11.4 Acres

Housing: 2.3 Million Square Feet

Approximately 2000-2300 Units

## 2000 South Boston Municipal Harbor Plan



#### Secretary's Decision on the 2000 MHP


The Secretary's Approval was conditioned upon more detailed master planning for the 100 Acres in order to:

Protect industrial truck routes;

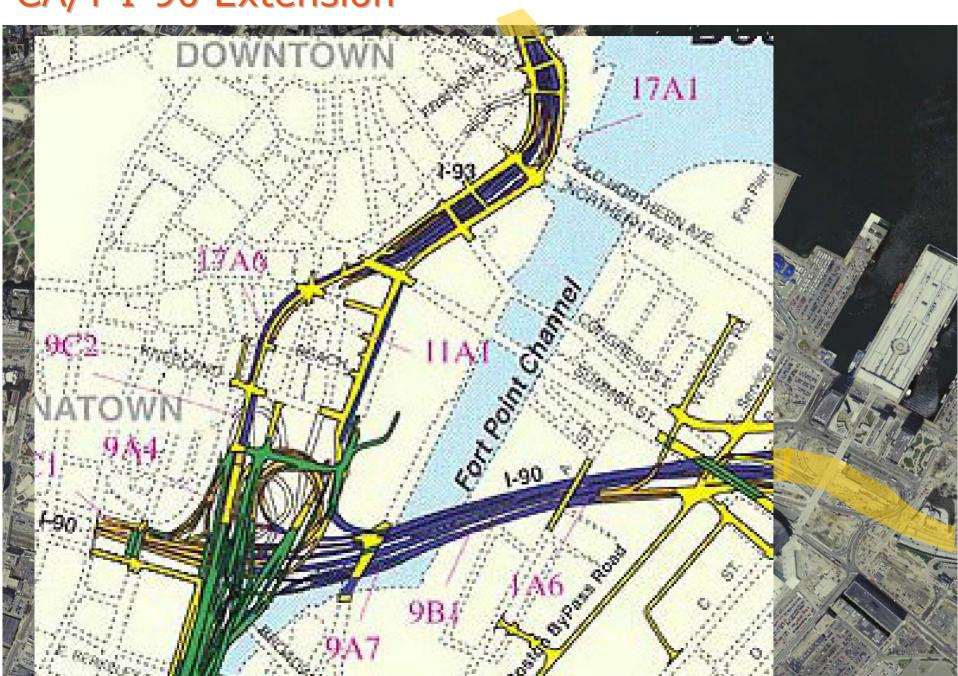
Define buffer zones to prevent conflicts among land uses;

Ensure public access to high-quality waterfront open space along the Fort Point Channel, pedestrian links to the waterfront from inland areas, and;

Ensure compatibility of new development with the existing historic character of the built environment.



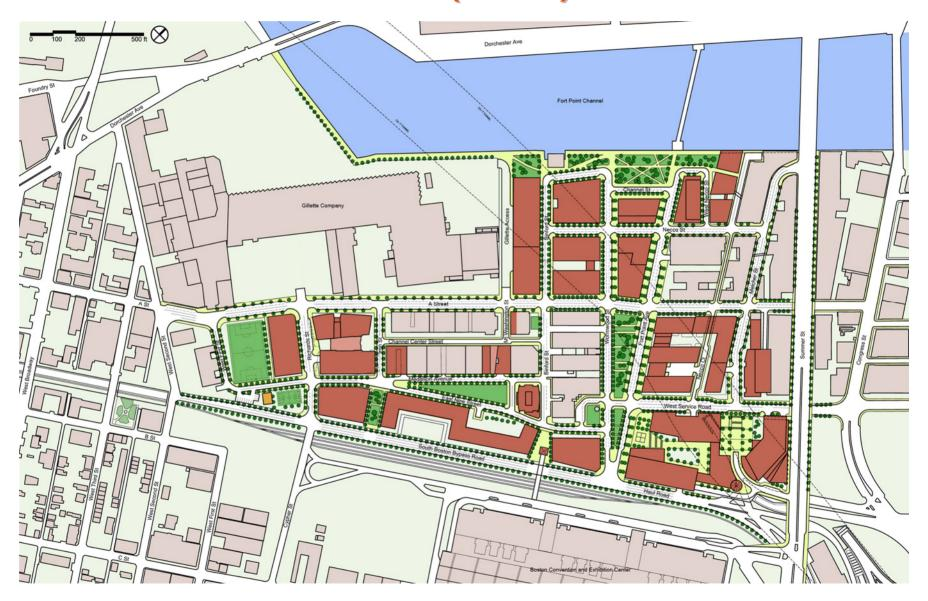
## CA/T I-90 Extension



# 100 Acres Master Plan (2002)



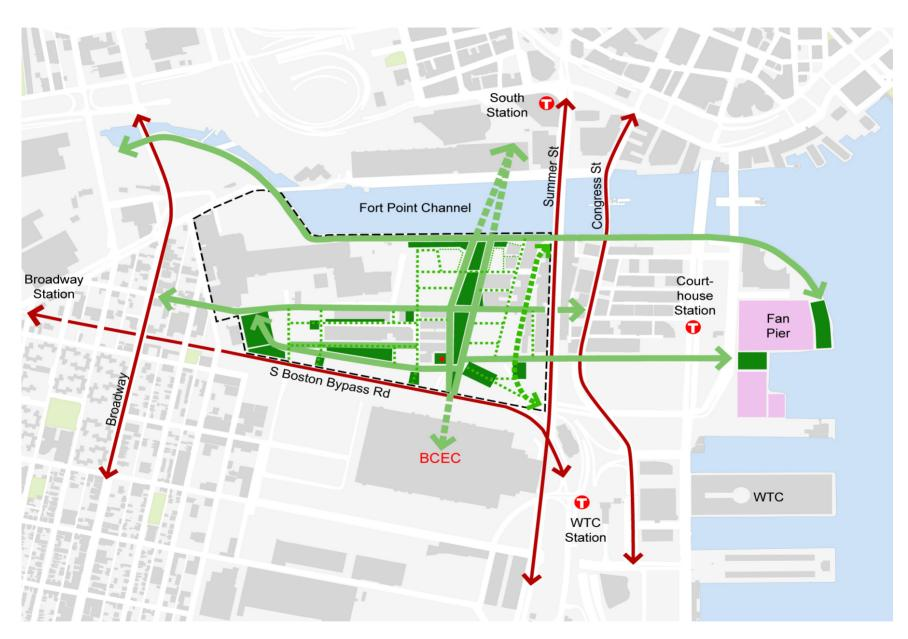
# 100 Acres Master Plan (2005)



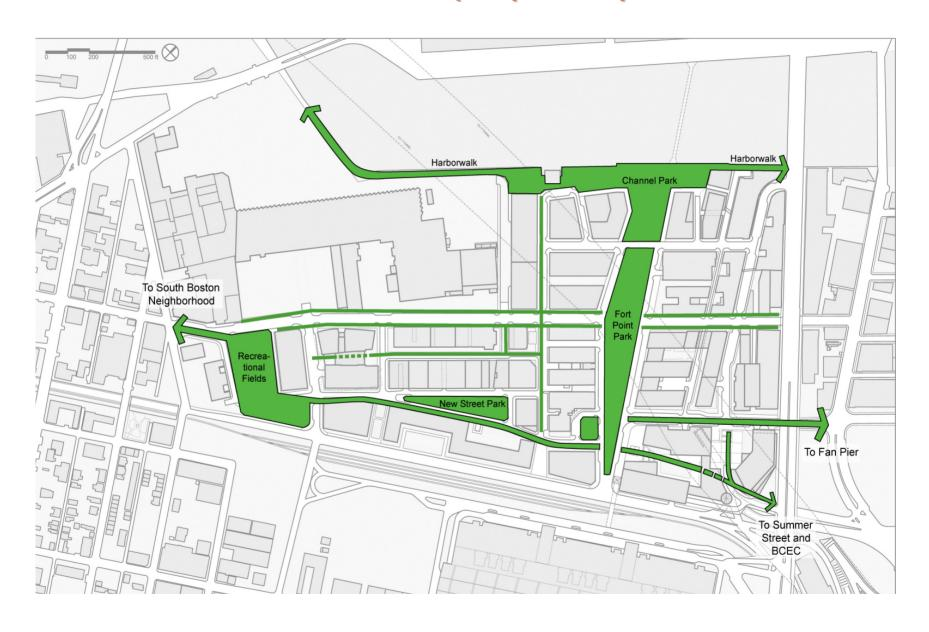
# 100 Acres Master Plan (Current)



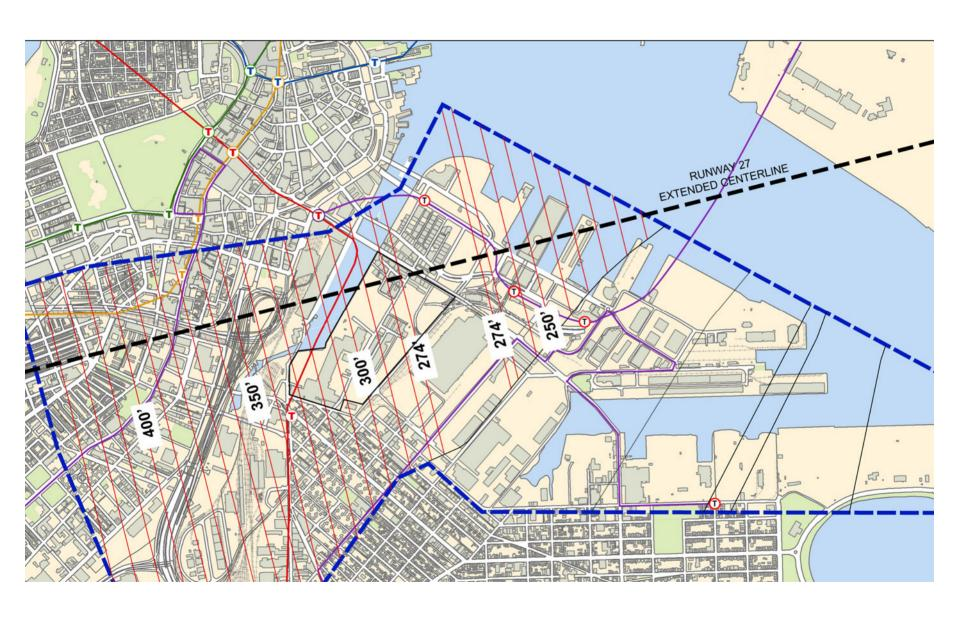
#### 100 Acres Master Plan | Context



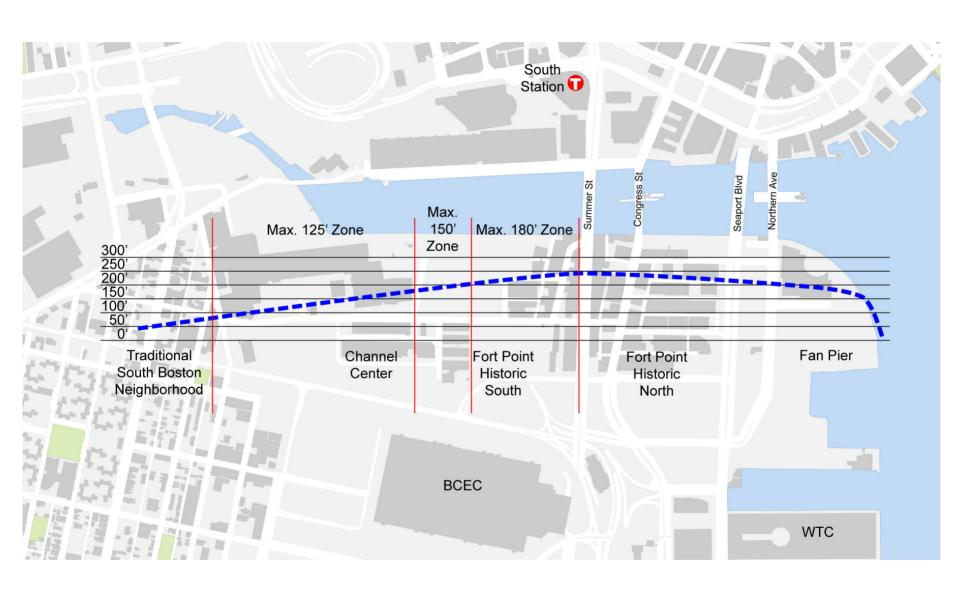
# 100 Acres Master Plan | Open Space



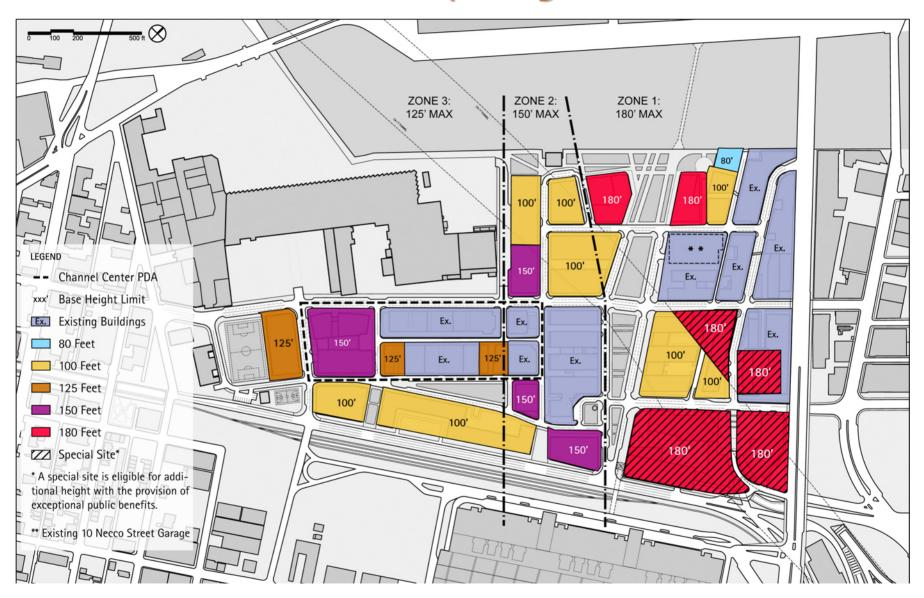
## 100 Acres Master Plan | FAA Restrictions



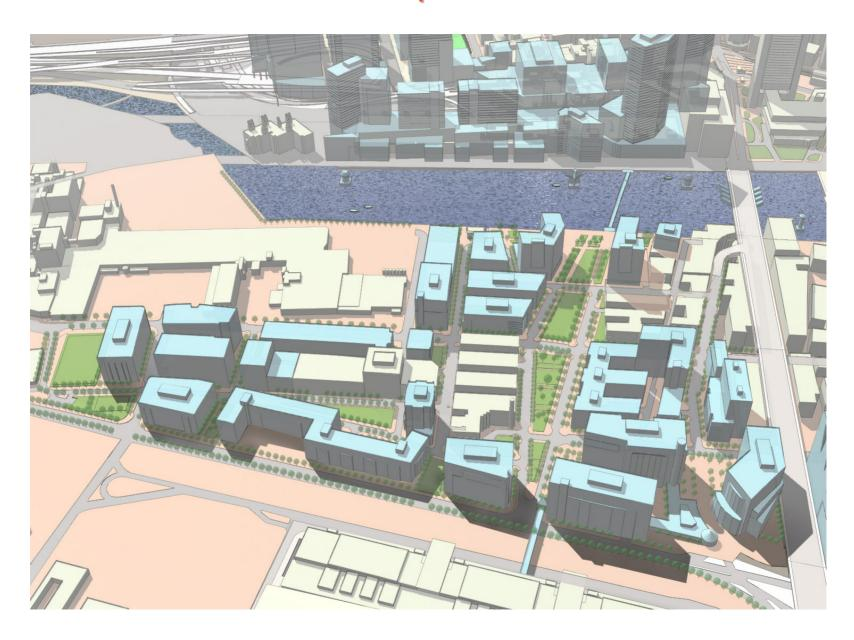
## 100 Acres Master Plan | Height Plan



### 100 Acres Master Plan | Height Plan



## 100 Acres Master Plan | Build Out



#### 100 Acres Master Plan - PDA #69



# 100 Acres | Open Space



PARCELS G1, G2, & G3

- New Street from Necco Street to Fort Point Channel Park.
- Necco Street improvement.
- Construction of open space HW1, partial FT1.



#### PARCEL G6

- Construction of Fort Point Avenue between A Street and Necco Street. Construction of Wormwood Street between A Street and Necco Street.
- Extension of Necco Street to Binford Street.
- Construction of open space FT2.



#### PARCELS G4 & G5

- Extension of Necco Street to Binford Street.
- Construction of Channel Street and connection to Binford Street. Construction of partial FT1.
- Construction of open space HW2, HW3, and HW4.



PARCELS G7 & G8 Construction of open space HW5.

#### INFRASTRUCTURE IMPROVEMENTS ASSOCIATED WITH DEVELOPMENT PARCELS

Mote: Sequence shown is illustrative of one scenario. Parcels may be developed in a different sequence so long as appropriate infrastructure is accomplished with each parcel.

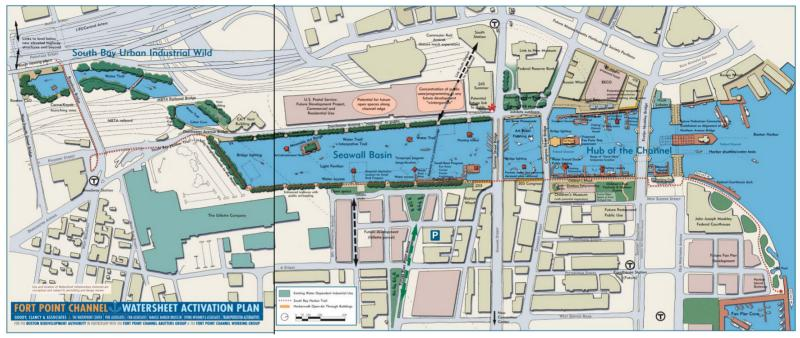
March 2007

## 100 Acres Master Plan – 2/3 Build Out (million sf)



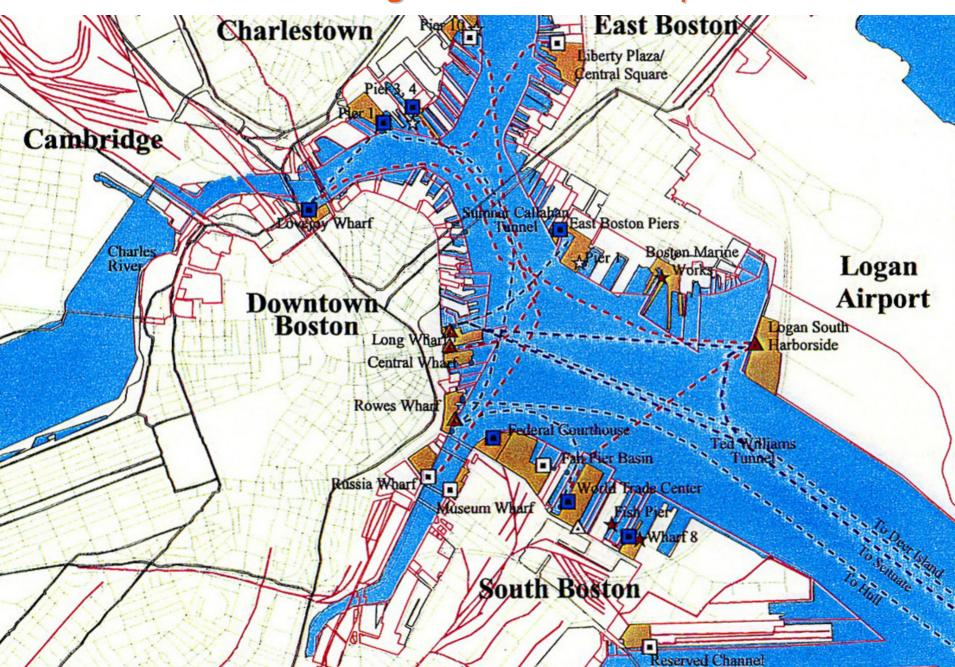
2002	2005	2009	2/3
6.4	6.17	5.9	4.1

#### Fort Point Channel Watersheet Activation Plan

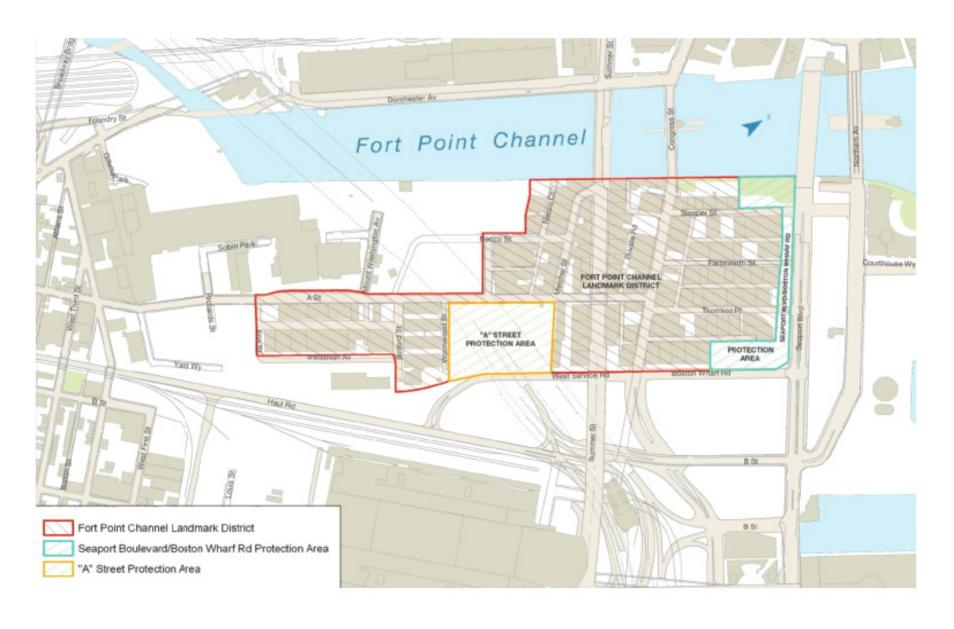




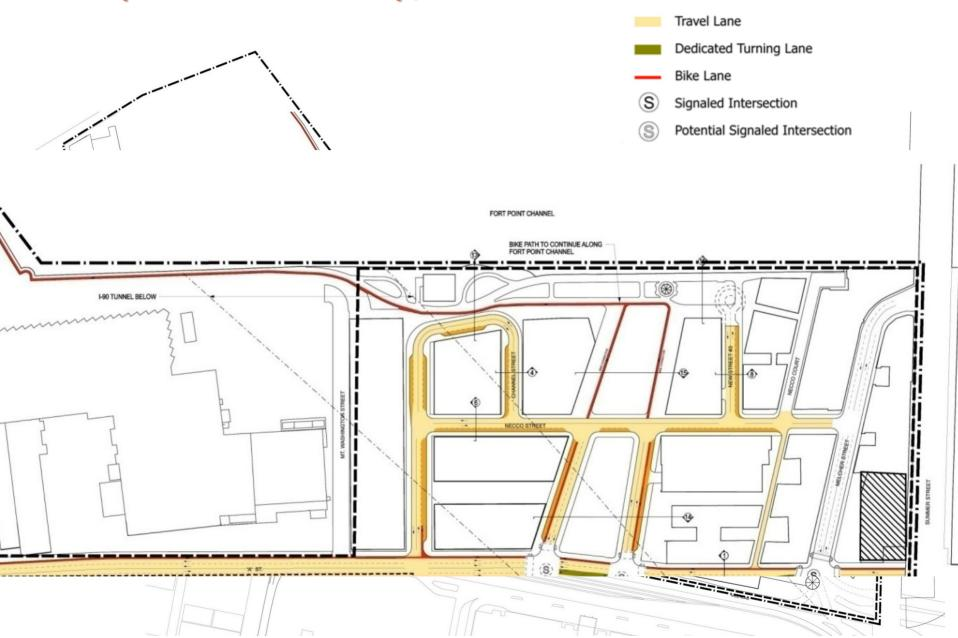
#### Inner Harbor Passenger Water Transportation Plan



#### South Boston Waterfront/Fort Point



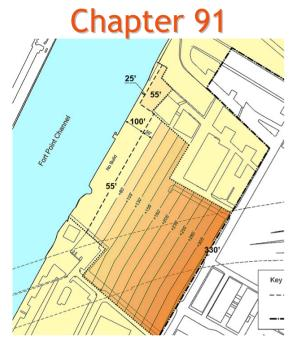
## Transportation Study/100 Acres Roadway Layout

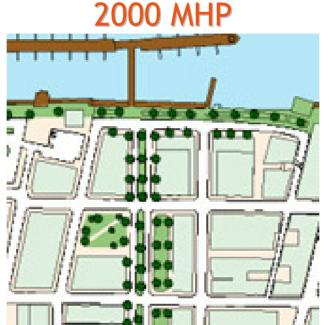


#### South Boston MHP Amendment



### South Boston MHP Amendment | Open Space



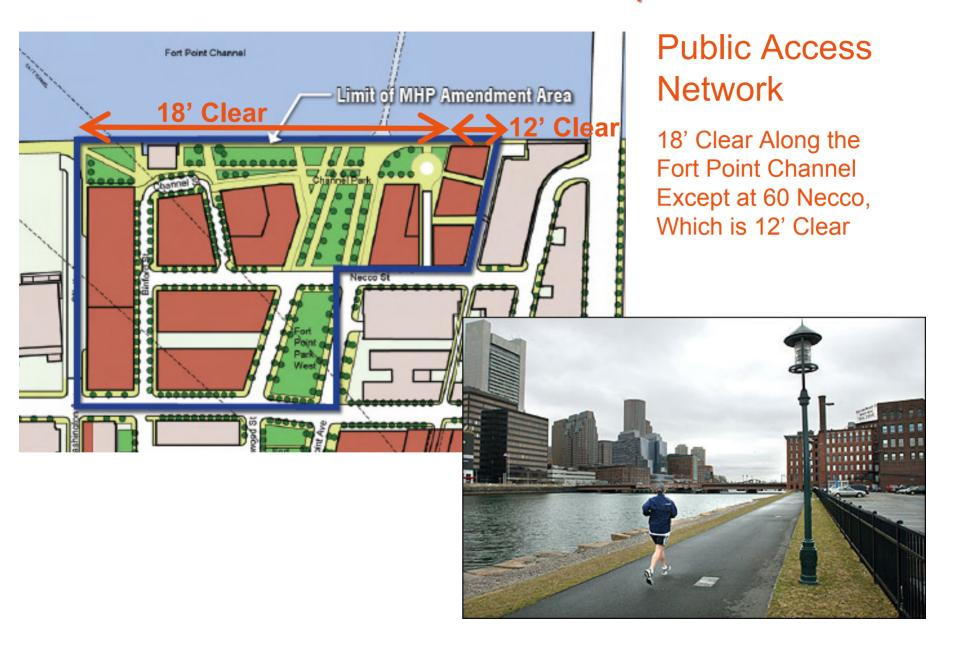


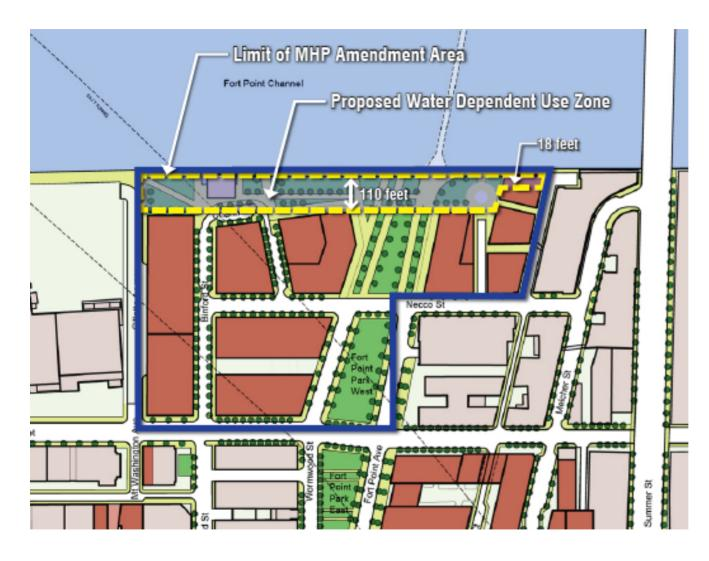
# 2009 Amendment



Open Space:	18 %	<b>36</b> %
Sidewalks:	23 %	11 %
Streets:	20 %	11 %

50 % **TOTAL:** 61 % **58** %





Water
Dependent
Use
Zone

110' Along the Fort Point Channel Except 18' at 60 Necco Ct

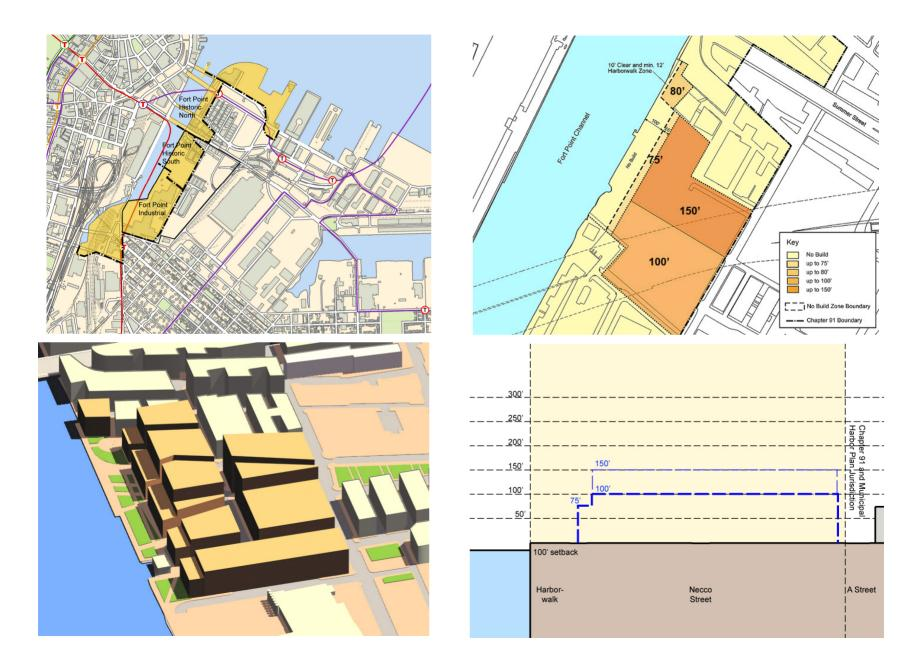


#### Height

Building Heights Ranging from 80' To 180'

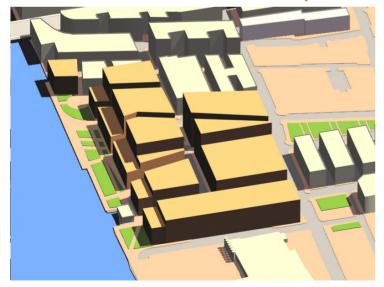
Every 2 SF of Shadow is Offset By 1 SF of Open Space

# 2000 South Boston MHP Height





Chapter 91

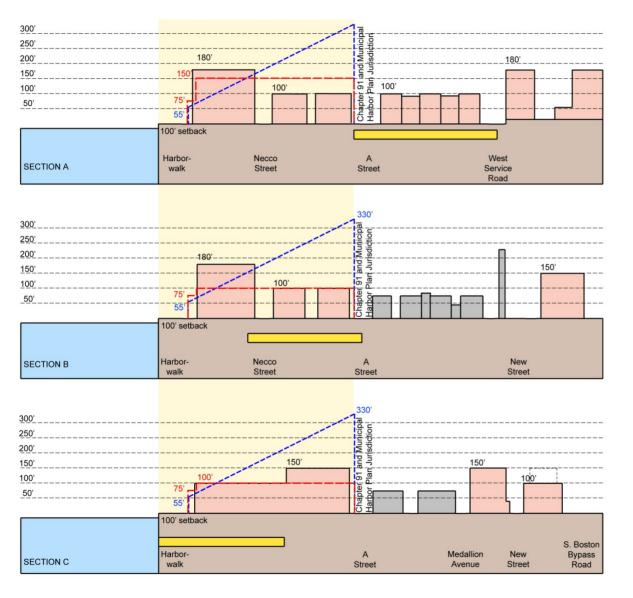


2000 MHP

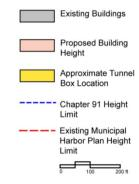
### Height

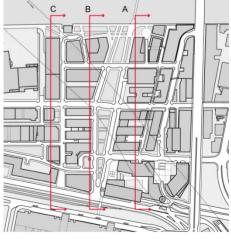


MHP Amendment




#### Height

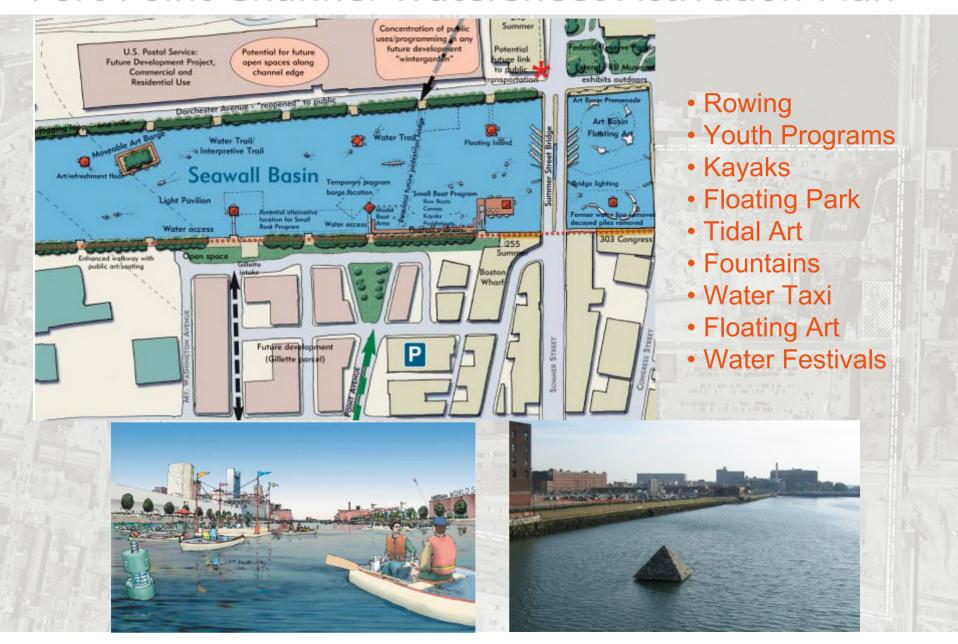




# South Boston MHP Amendment | Buildout



#### Fort Point Channel Watersheet Activation Plan



# South Boston MHP Amendment | Schedule



