

Fairmount Indigo Planning Initiative

Four Corners / Geneva Avenue Working Advisory Group

(WAG) Meeting #2

September 23, 2014 6:00 – 8:00 PM

Location: TBD

Prepared by:

The Cecil Group Team The Cecil Group

The Cecil Group
HDR Engineering, Inc.
Byrne McKinney & Associates, Inc.
McMahon Associates
Bioengineering
SAS Design, Inc.
Shook Kelley



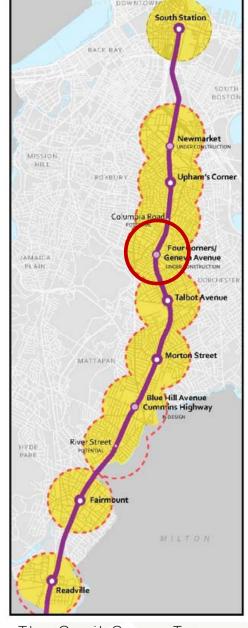


MEETING #3 AGENDA

- 1. Introduction, Roles and Rules
- 2. Transportation Context
- 3. Discussion
- 4. Community Forum Outreach/Prep
- Next Steps



excluding South Station













EXISTING CONDITIONS

Transit Oriented Development (TOD)

Many existing elements can be strengthened to support TOD:

- Compact, walkable communities centered around transit
- Require walkable design to facilitate connections -- the pedestrian given priority, as well as bicycle access
- Higher density development with integrated uses within a 10-minute walk of Four Corners/Geneva Station
- Reduced and managed parking to support transit use & non-motorized transportation
- Create a sense of place















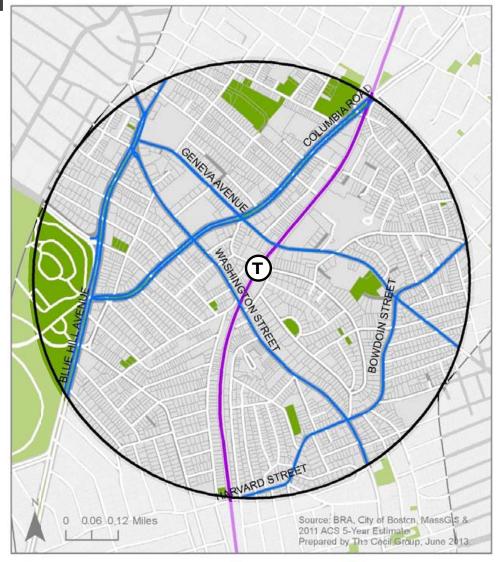
TRANSPORTATION CONTEXT

Primary Streets

- Historic center at crossroads of Washington, Bowdoin and Harvard
- Study Area centered on the rail platform between Washington and Geneva
- Columbia Road and Blue Hill Avenue are major connecting streets in the city within the Study Area

Major Local Streets

Major Streets
Half Mile Four Corners Geneva Ave
Open Space
Fairmount Indigo Line





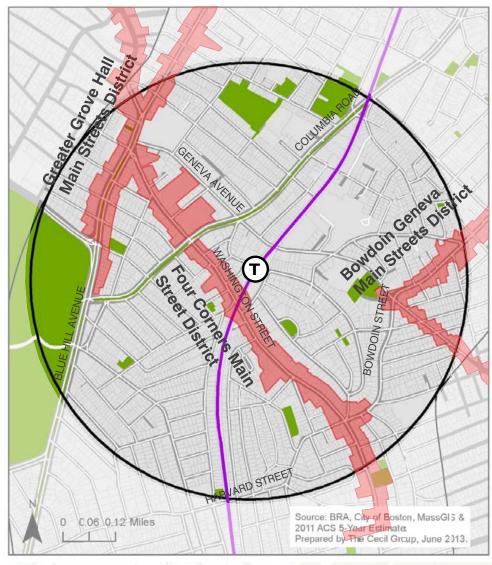
TRANSPORTATION CONTEXT

Main Street Boundary

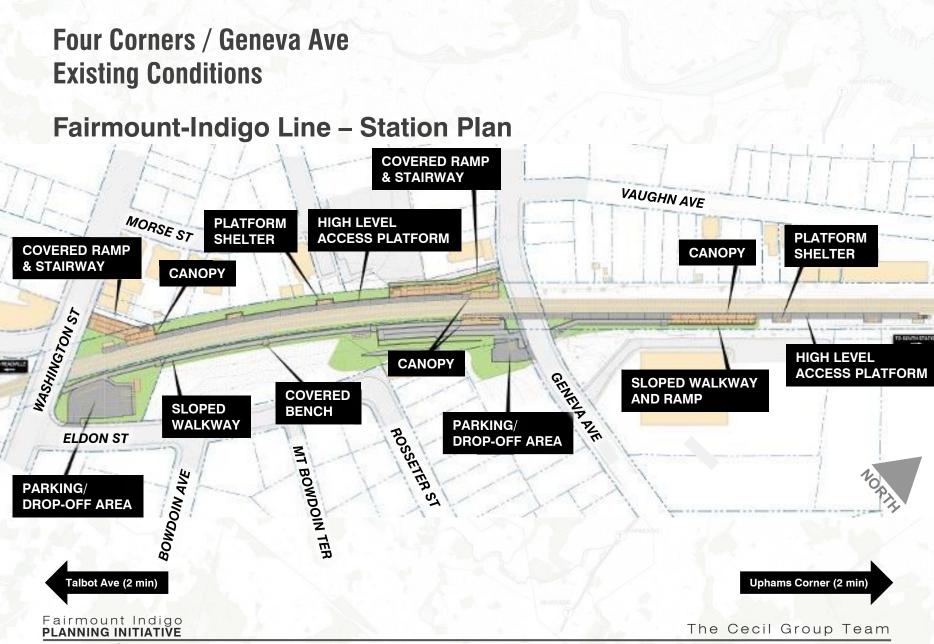
- Study Area includes:
 - Four Corners Main Street District
 - Bowdoin Geneva Main Streets
 District
 - Greater Grove Hall Main Streets District
- (6) Main Street districts within Fairmount Indigo Corridor

Main Street Districts











Rail Station



Accessible pick-up/drop-off area from (Washington St entrance)C



"Coat hanger" style bike rack

Recent Changes









Tactile ramps for crossings



Geneva Street Re-striping

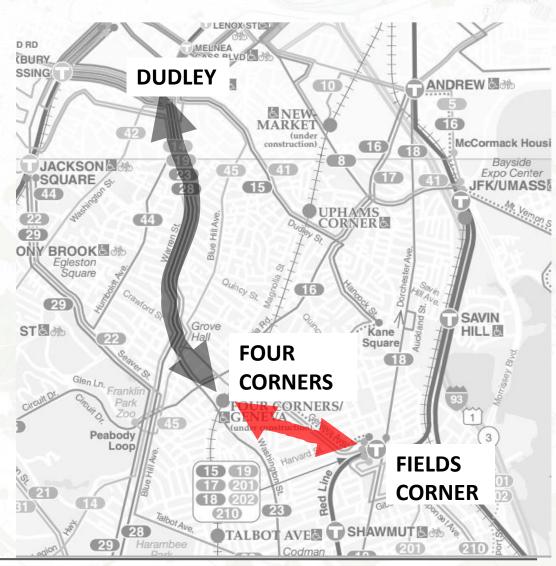


Traffic Signals Washington/Erie

Transportation Connections

Offering connections to:

- Fields Corner (Red Line) –
 5 minutes
- Dudley Square (Silver Line) 14 minutes







Bus Connections at Rail Station on Washington St. and Geneva Ave.

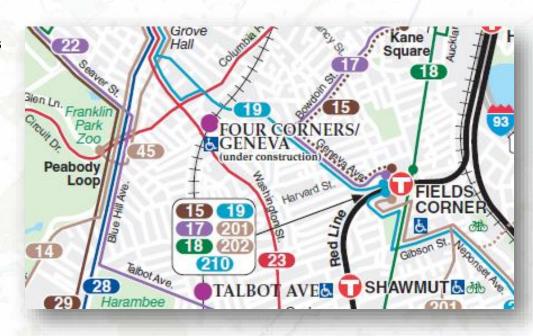
Route 19

Fields Corner <> Ruggles approx. 3,400

Route 23

Ashmont <> Ruggles approx. 11,100

Many other bus routes serving the study area



MBTA Key Bus Route Improvement for Routes 23



- New inbound and outbound bus stops are located at the station, and existing stops in both directions have been consolidated
- New bus shelters, benches and trash cans have been installed.




Fairmount Indigo PLANNING INITIATIVE

The Cecil Group Team

Four Corners / Geneva Ave Complete Streets

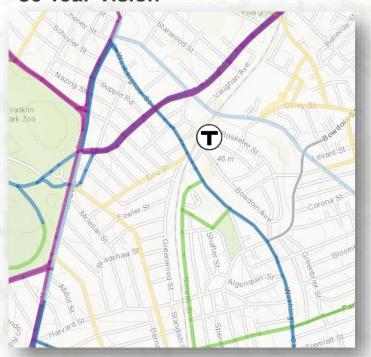
- Supportive of safe access by all modes and users of all ages & abilities
- Transportation elements come together to form a complete street
- Key is balancing needs AND facilitating connections between modes





Bicycle Network Plan

30-Year Vision





5-Year Action Plan



Fairmount Indigo PLANNING INITIATIVE

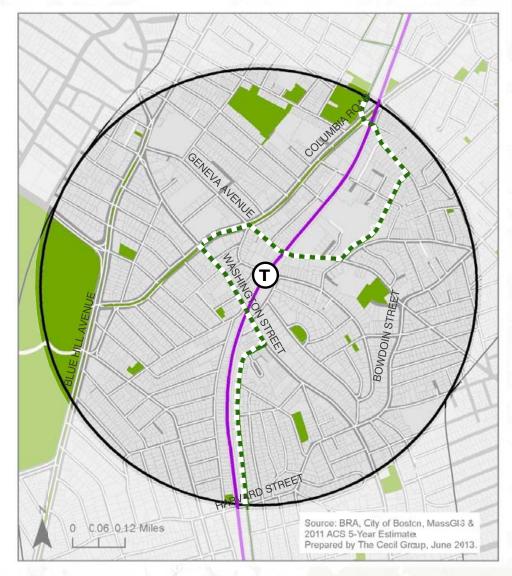
The Cecil Group Team

Fairmount Greenway

- Greenway proposed route up Vorwell Street, Washington Street, Columbia Road, Geneva Avenue and Olney Street
- Neighborhood loop to Bowdoin/Geneva

Proposed Fairmount Greenway









Bicycle Network

- No accommodations on Washington
 St. or Geneva Ave.
- Both streets connect to Columbia Rd.
 bike lanes, and to Blue Hill Ave. bike
 lanes
- Further to the east, Dorchester Avenue has shared lane markings and provides north-south connections.







Pedestrian Network

- New sidewalk construction adjacent to Washington Street station entrance.
- Sidewalks on Washington St. are approx. 9 feet wide near station.
- Some new sidewalk construction adjacent to Geneva Street entrance as well. Sidewalks are approx. 8 feet wide.
- New ramps added throughout study area
- Opportunities to enhance pedestrian experience



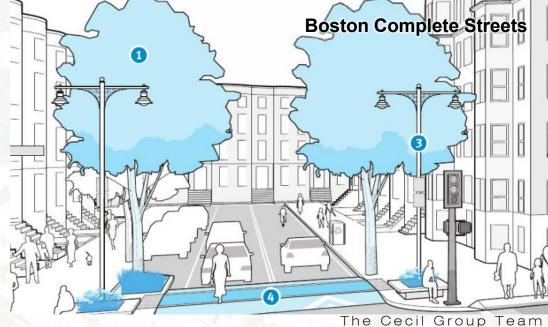




Pedestrian Network Connections

- Crosswalks
- Accessible ramps
- School zones
- Gateways to Main Street Districts










Pedestrian Network Station Connections

- Crosswalks
- Accessible ramps
- Underpass treatments

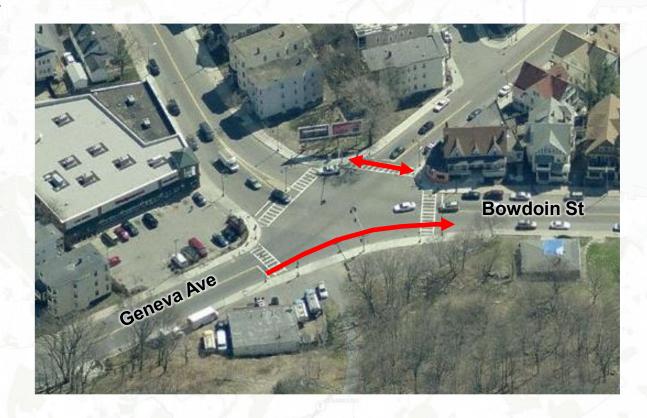




Pedestrian Network

Barriers

- Multiple large intersections within study area
- Longs crosswalks
- Large curves promote higher vehicle speeds

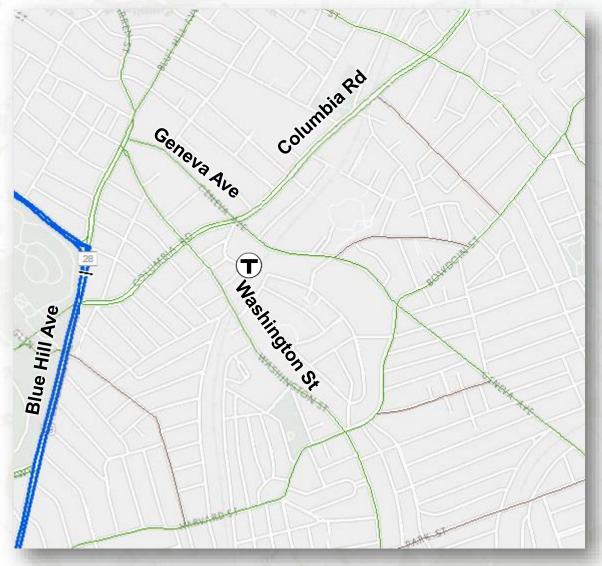


Four Corners / Geneva Ave

Existing Conditions

Vehicle Network

Urban Principle ArterialUrban Minor ArterialUrban CollectorLocal Road



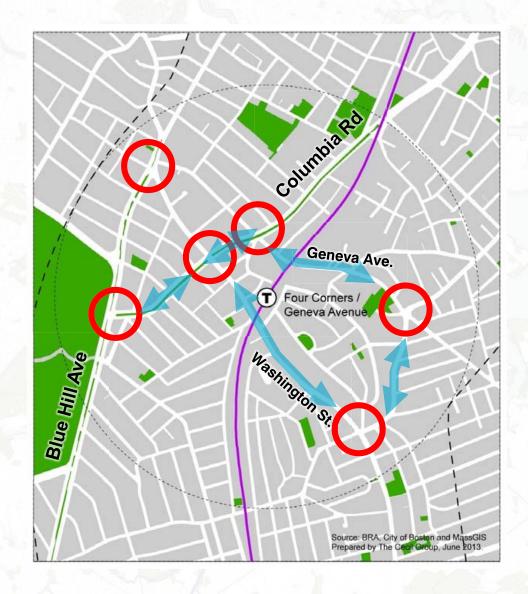
Fairmount Indigo PLANNING INITIATIVE

The Cecil Group Team

Four Corners / Geneva Complete Streets

Key Intersections & Connections

- Blue Hill Ave / Washington Street
- Columbia Rd / Blue Hill Avenue
- Columbia Rd / Washington Street
- Columbia Rd / Geneva Avenue
- Washington St / Bowdoin Street
- Geneva Ave / Bowdoin Street








Vehicle Network

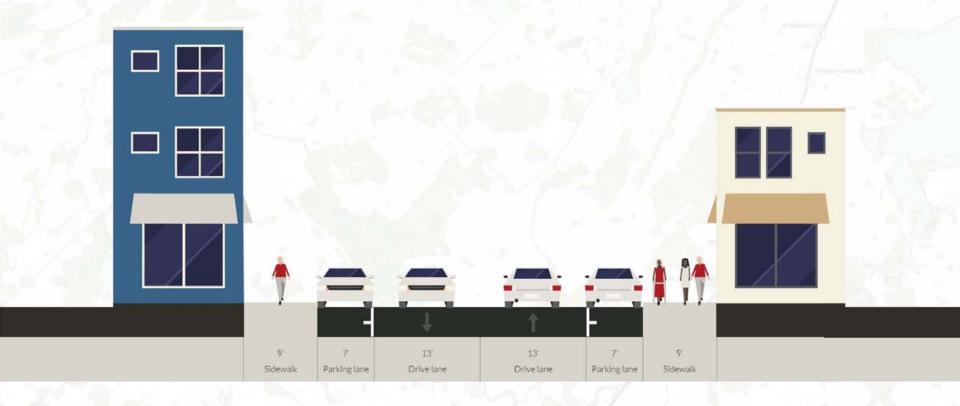
- Washington St. has one travel lane in each direction, with parking on both sides of the street (approx. 40 feet curb-to-curb width).
- Geneva Ave. has one travel lane in each direction, with parking on one side of the street (approx. 32 feet curbcurb-width)
- Columbia Road has two travel lanes in each direction, with parking and bicycle lane.







Washington Street Existing Cross-Section

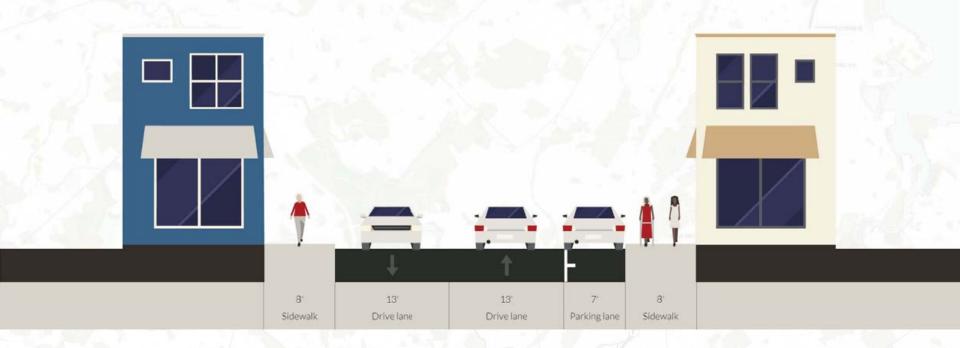


*Dimensions are approximate

Fairmount Indigo PLANNING INITIATIVE



Geneva Avenue Existing Cross-Section



*Dimensions are approximate

Fairmount Indigo PLANNING INITIATIVE

The Cecil Group Team

Bowdoin Street Existing Cross-Section



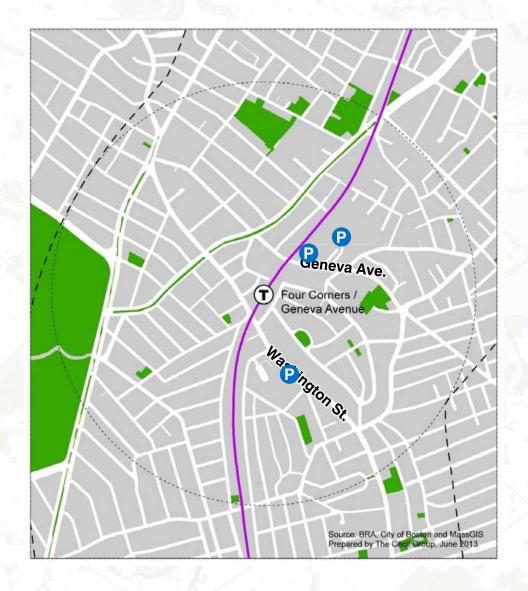
*Dimensions are approximate

Fairmount Indigo PLANNING INITIATIVE

The Cecil Group Team

On- and Off-Street Parking

- On-street parking along Washington St.
 and in front of businesses on Eldon St. is
 2 hour limit
- On-street parking on Geneva Ave. is mostly unregulated.
- Some neighborhood permit parking is by Dorchester Permit. There is limited offstreet parking at residences.
- Surface parking lots concentrated south on Washington St., and with Head Start and Holland School off of Geneva Ave.

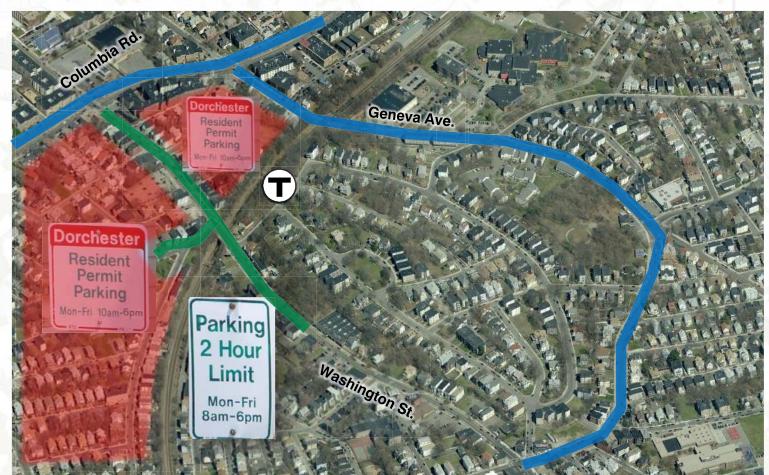


On-Street Parking

Unregulated Parking

Two-Hour Parking

Dorchester Resident Parking (New April 2014)



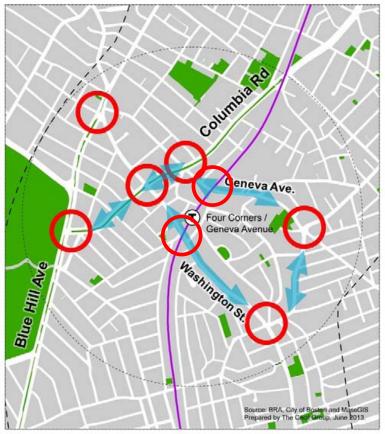
Fairmount Indigo PLANNING INITIATIVE

The Cecil Group Team

Discussion – Areas of Focus

















Fairmount Indigo PLANNING INITIATIVE

The Cecil Group Team







COMMUNITY FORUM

Preparation Topics

1. Forum Purpose

2. Outreach

Flyers

WAG, CDC, Neighborhood Group promotion

3. Forum Logistics and Exercises

4. WAG Participation

Co-chair Welcome

Break-out group WAG leaders

5. POTENTIAL DATES:

11/3, 11/4 or 11/5





Visioning Forum Purpose

1. Inform the community of the Fairmount Indigo Corridor and the FIPI study to create an awareness of the rail station and current service

2. Identify and better understand main issues and opportunities in the station area

3. Create a shared community vision for the future



Visioning Forum Outreach





Agenda of the Evening Forum

- 1. Sign-in and Welcome (5:30-6:00pm)
- 2. Introductory Presentation (6:00-6:30pm)
- Break-out Session 1 Station Area Issues and Opportunities (6:30-7:00pm)
- Break-out Session 2 Shared Vision and Priorities (7:00-7:45pm)
- 5. Forum Concluding Remarks (7:45-8:00pm)



WAG Participation

- 1. Co-Chair Welcome
- 2. WAG Member Liaisons

Distributed in break-out groups





Word Cloud Handout

PLEASE FILL IN YOUR THOUGHTS FOR **BLUE HILL/CUMMINS WORD CLOUDS** (SHEETS WILL BE COLLECTED AT THE END OF PRESENTATION) Please record words that come to mind when you think of Blue Hill Ave/Cummins responses "word ssions. commercial home nice need United Streets developed population Health homes **BLUE HILL AVE/ CUMMINS HIGHWAY** MAKES YOU THINK OF ... BLUE HILL/CUMMINS VISIONING FORUM - BUILDING NEW CONNECTIONS IN YOUR NEIGHBORHOOD





Logistics of the Evening

1. <u>Introductory Presentation</u>

Co-chair Welcome (6:00-6:05pm)

Forum Agenda, Objectives (Co-Chairs) (6:05-6:10pm)

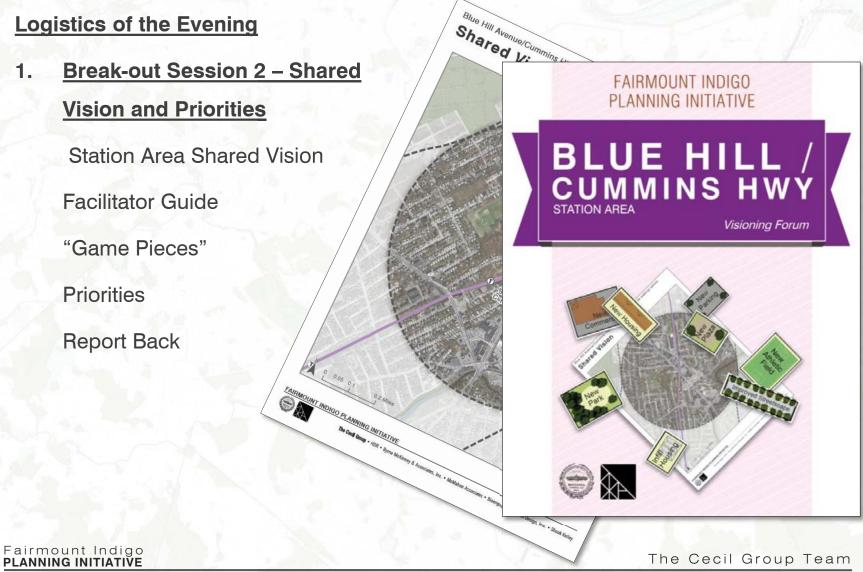
Overview of FIPI Study and Process (Consultant) (6:10-6:15pm)

Station Area Context (Consultant) (6:15-6:30pm)

- Overview of Station Area Geography
- Brief Photo Tour of Station Area
- Break-out Group Instructions



Blue Hill Avenue/Cummins Highway Station Area (1/2 mile walking radius) **Logistics of the Evening** Opportunities and Issues **Break-out Session 1 – Station Area Issues and Opportunities** Mapping Issues and Opportunities **Facilitator Guides with Questions** Marking on the Base Map Report Back Fairmount Indigo PLANNING INITIATIVE the Cecil Group Team





NEXT STEPS

Meeting Agendas:

Community Forum October

- 1. Introduction
- 2. Virtual Station Area Tour
- 3. Break-out Group Discussion 1
- 4. Break-out Group Discussion 2
- 5. Concluding Presentation
- 6. Next Steps

Youth Visioning Workshop

November 1st (tentative) -

St. Peter's Youth Forum

WAG November

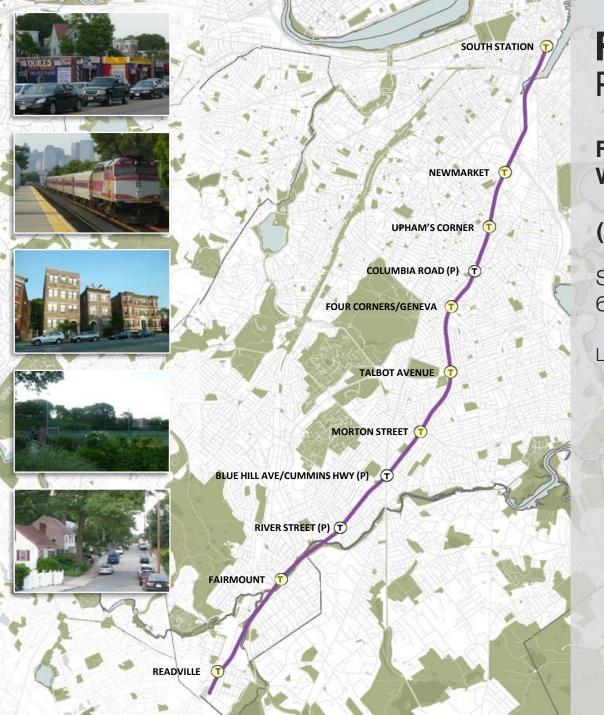
- 1. Introductions, Roles and Rules
- 2. Community Visioning Results
- 3. Discussion
- 4. Priorities, Key Sites and Public Realm
- 5. Discussion
- 6. Next Steps

WAG December

- 1. Introductions, Roles and Rules
- 2. Key Sites and Context
- 3. Development Scenarios and Feasibility
- 4. Urban Design and Zoning
- 5. Discussion
- 6. Next Steps







Fairmount Indigo Planning Initiative

Four Corners / Geneva Avenue Working Advisory Group

(WAG) Meeting #2

September 23, 2014 6:00 – 8:00 PM

Location: TBD

Prepared by:

The Cecil Group Team The Cecil Group

The Cecil Group
HDR Engineering, Inc.
Byrne McKinney & Associates, Inc.
McMahon Associates
Bioengineering
SAS Design, Inc.
Shook Kelley



