Downtown Waterfront and Greenway District Zoning Planning Initiative

PUBLIC MEETING Wednesday, March 13th



Zoning recommendations

1

Zoning recommendations



Downtown Waterfront Municipal Harbor Plan

1

Zoning recommendations



Downtown Waterfront Municipal Harbor Plan



Public Realm and Watersheet Activation Plan

1

Zoning recommendations



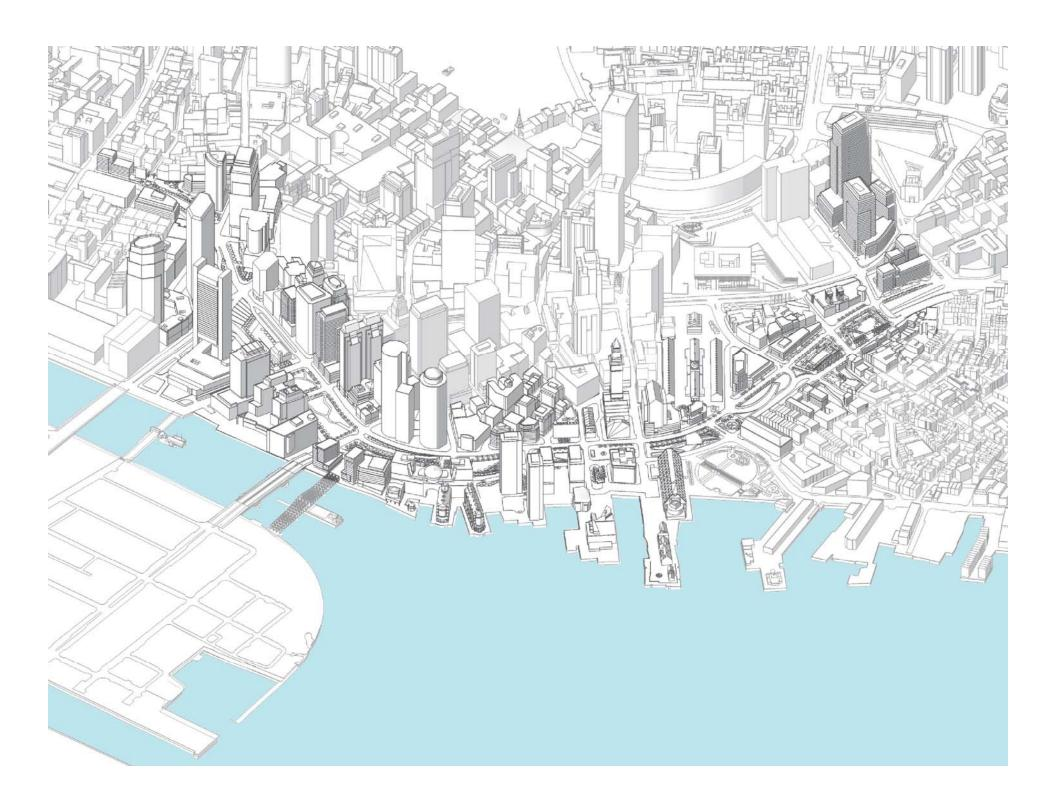
Downtown Waterfront Municipal Harbor Plan

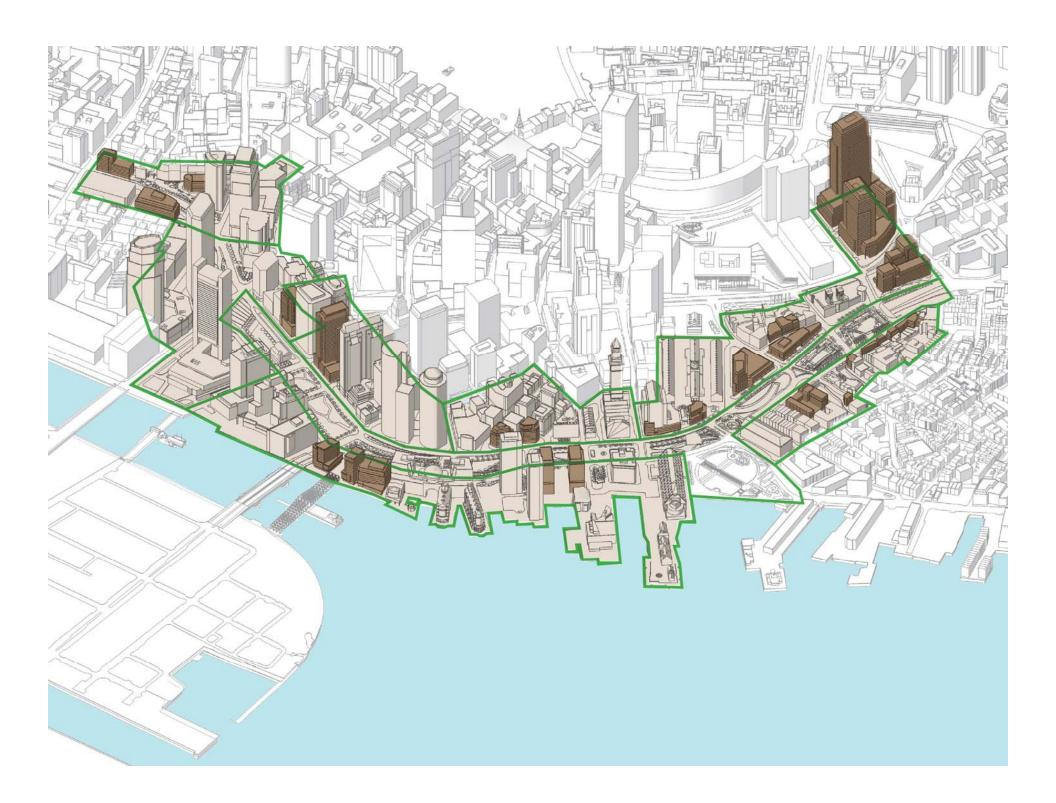


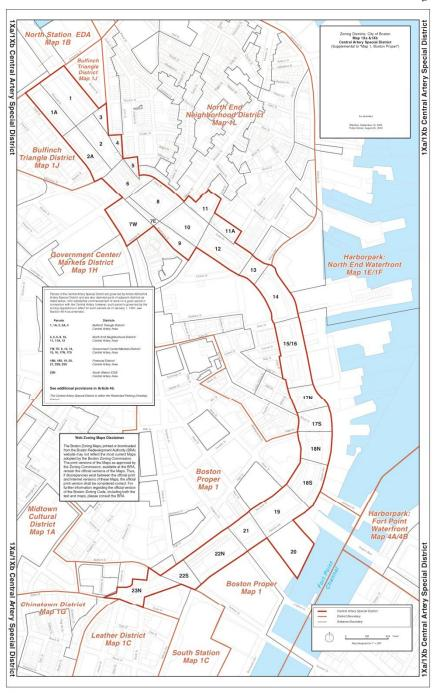
Public Realm and Watersheet Activation Plan

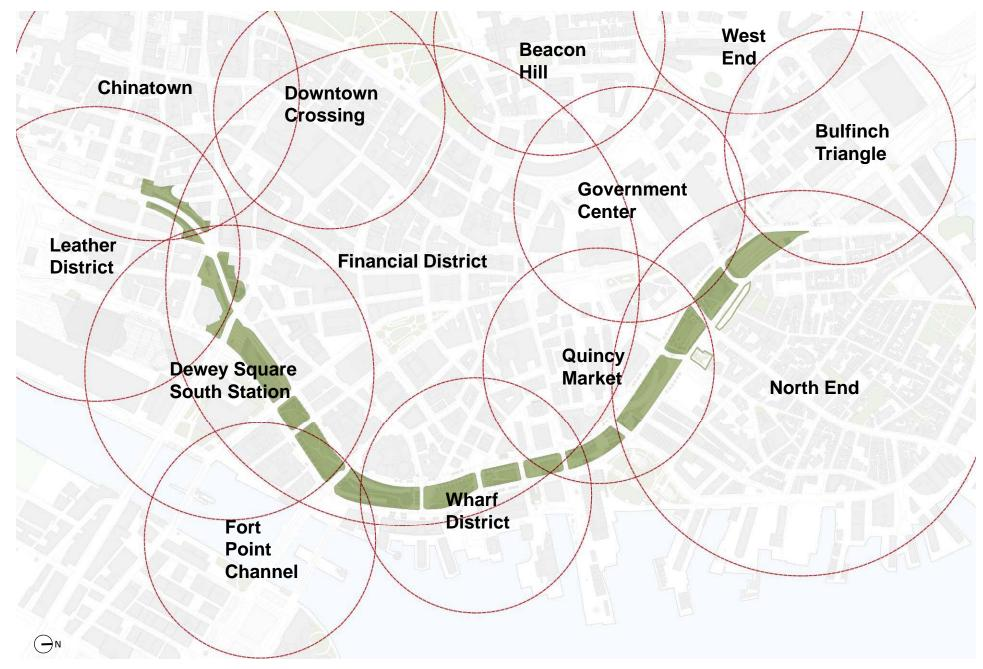


Greenway District Guidelines

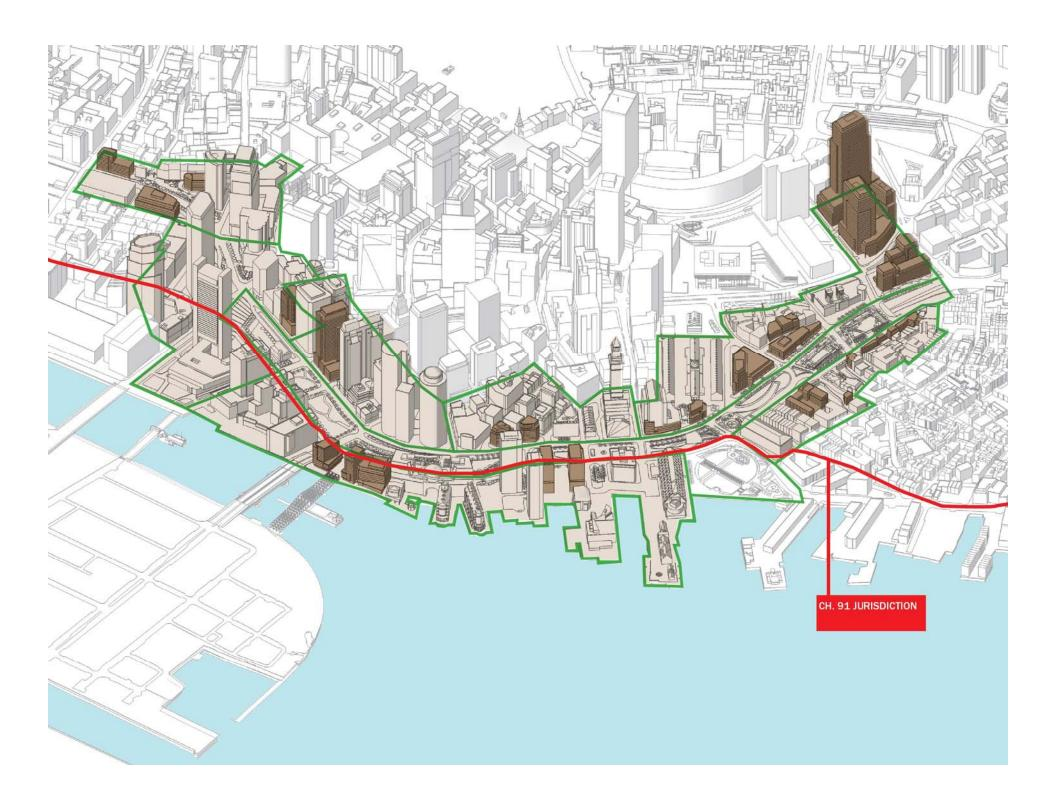


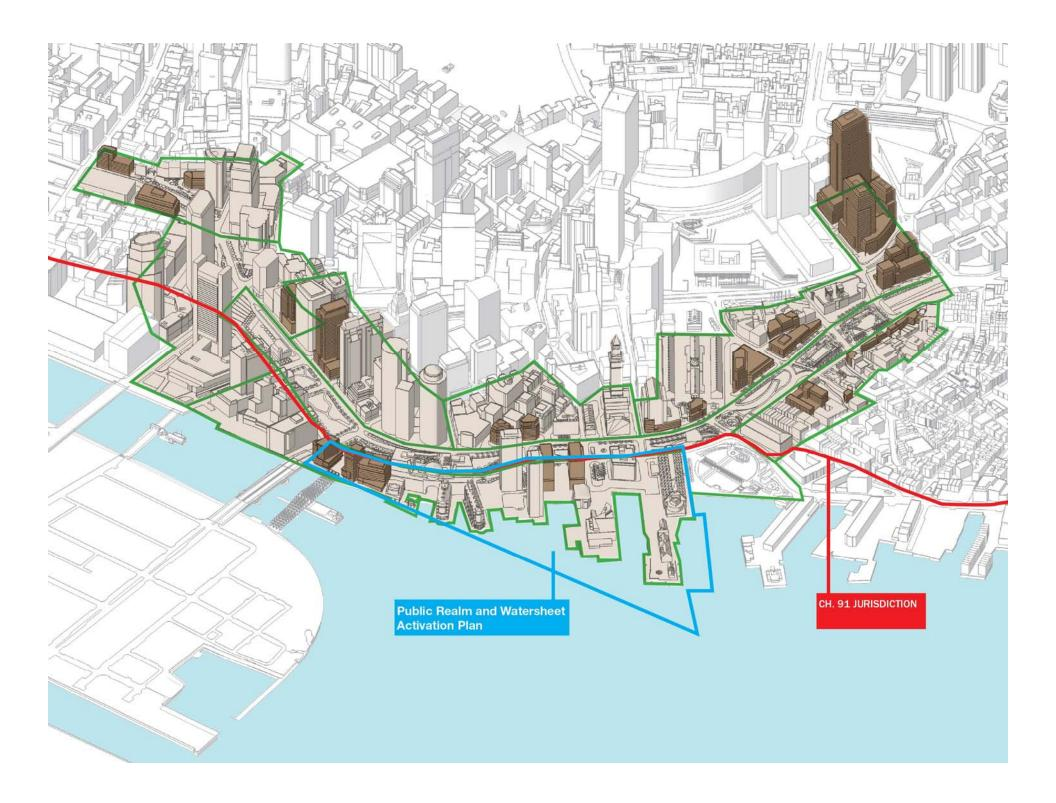


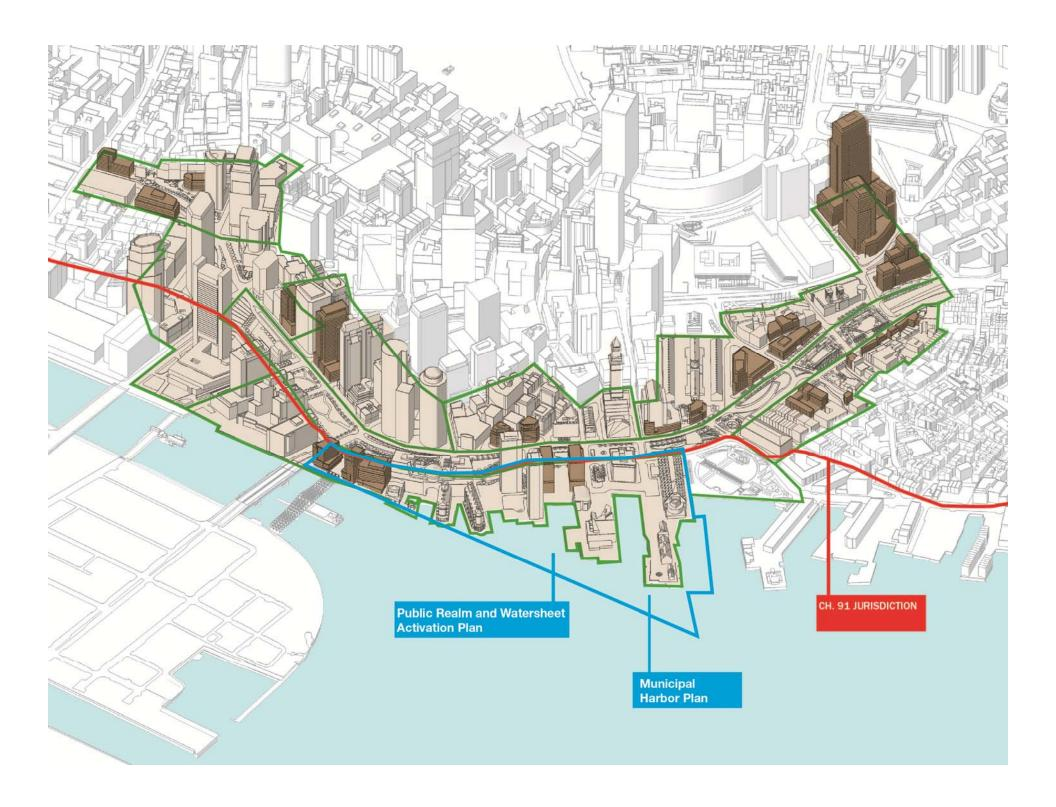




Overlapping Neighborhoods

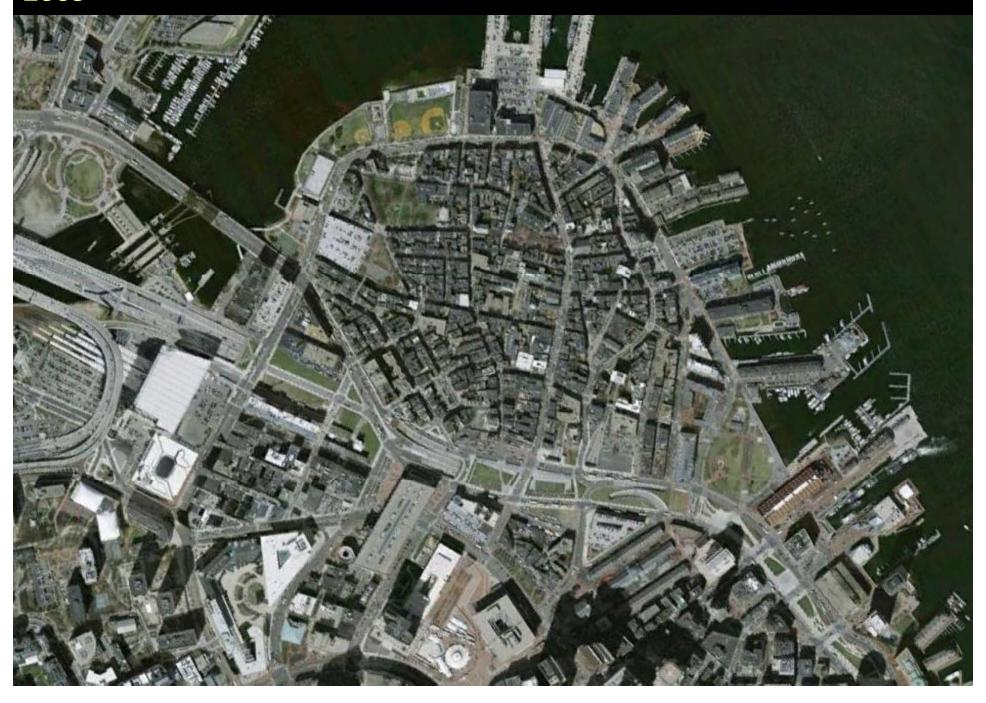






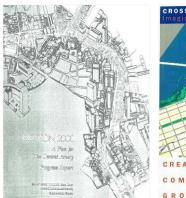


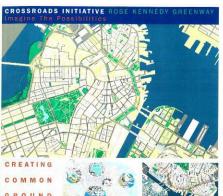
Planning






Planning Context

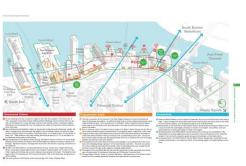

















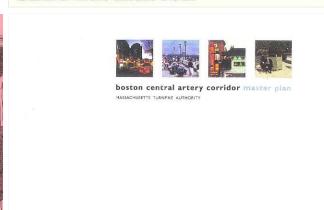






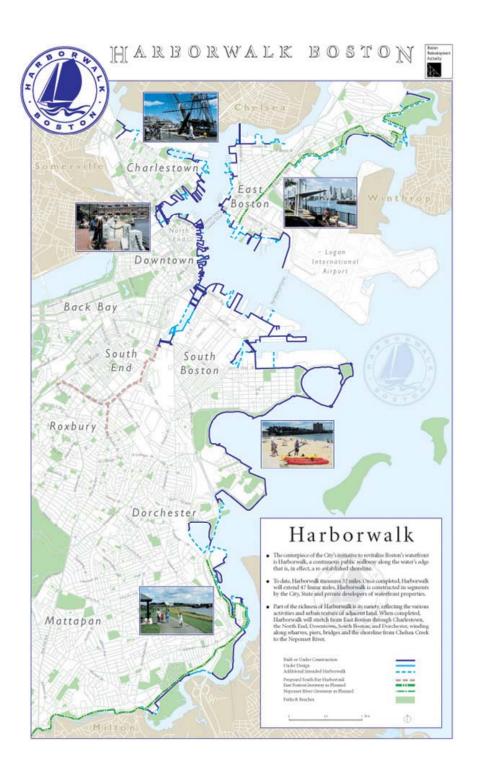






Planning Foundation

Connectivity

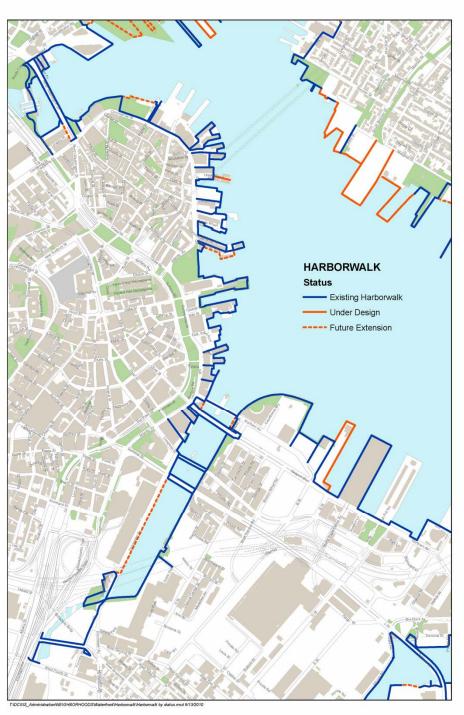


HARBORWALK





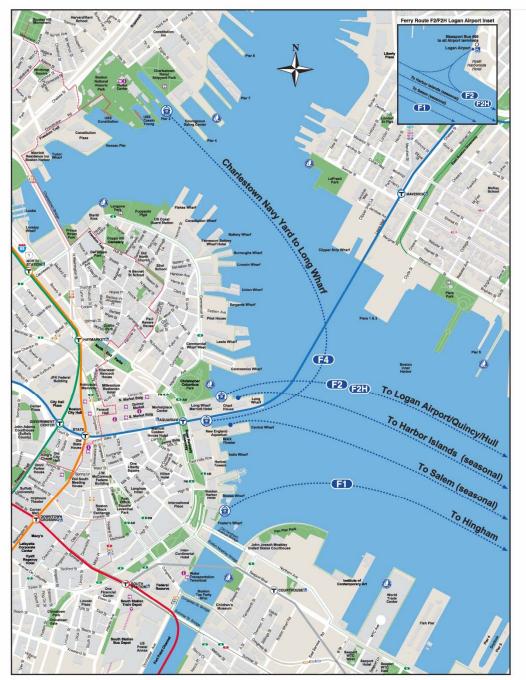















Inner Harbor Passenger Water Transportation Plan






Inner Harbor Passenger Water Transportation Plan





Causeway Street Crossroads Initiative




Broad Street Crossroads Initiative



Broad Street Crossroads Initiative

Urban Rooms, Landmarks & Cross Connections



Property C.
BOSTON REDEVELORMENT AUTHORNY
Library


downtown waterfront | fanewil hall urban renewal project





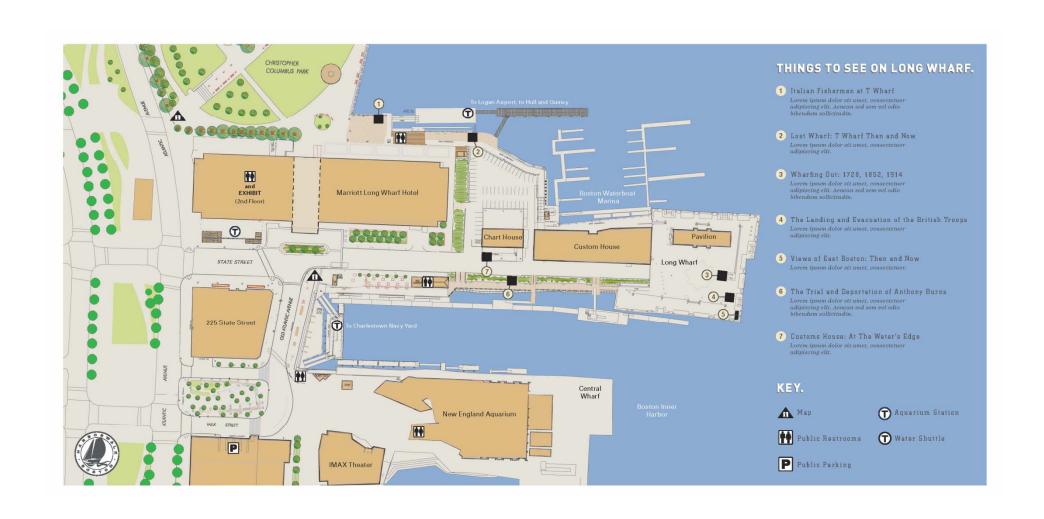
BOSTON REDEVELOPMENT AUTHORITY

Downtown
Waterfront /
Faneuil Hall
Urban
Renewal
Project







Downtown Waterfront / Faneuil Hall



Long Wharf Interpretive Plan



Interpretive Display Panel






Northern Avenue Bridge Rehabilitation








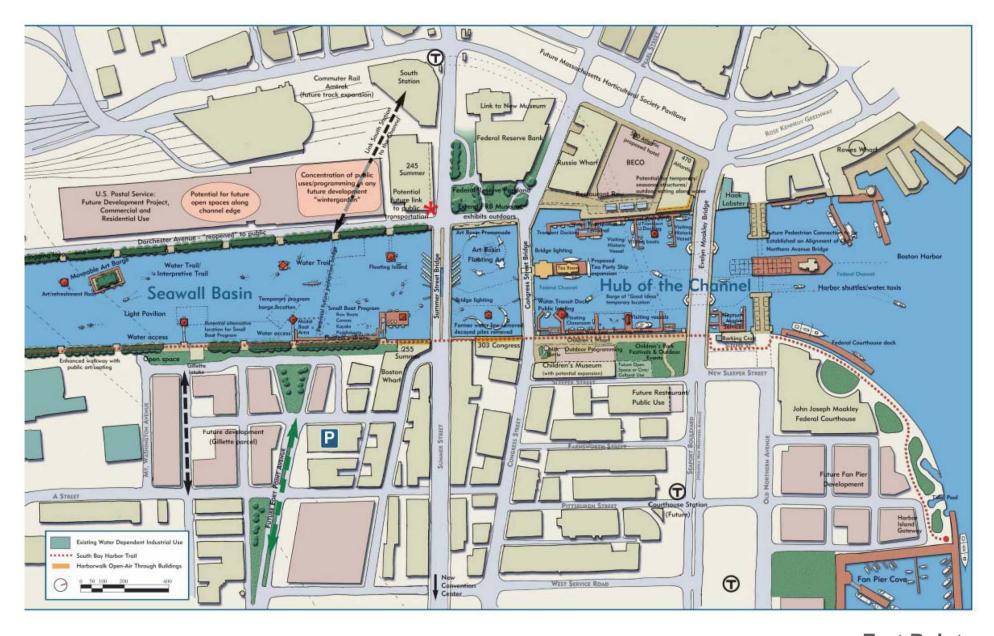
Facilities of Public Accommodation

Urban Edges & Harbor Connections

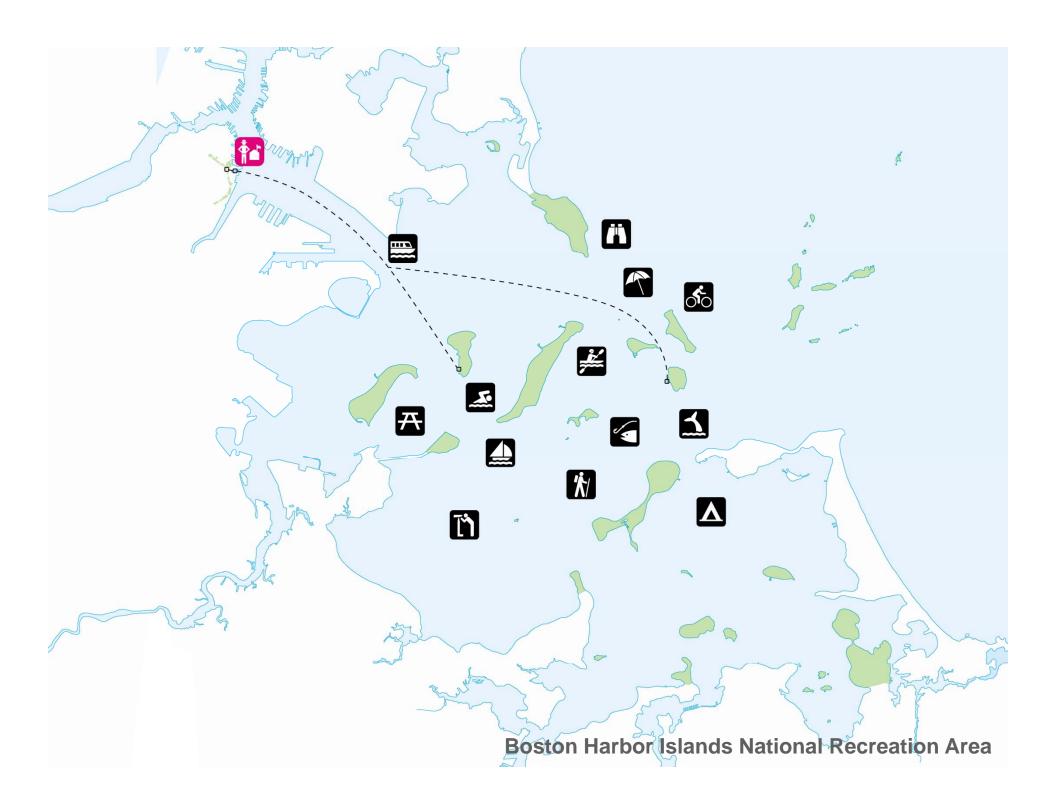




Fort Point Channel Watersheet Activation Plan

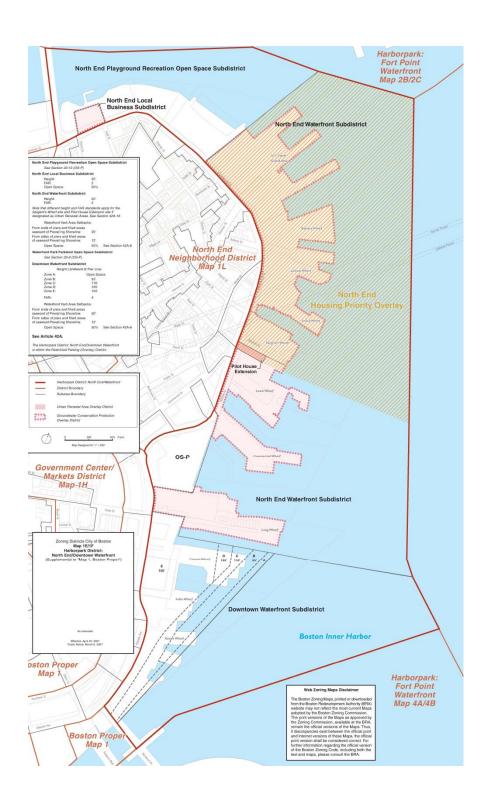


Fort Point Channel Watersheet Activation Plan

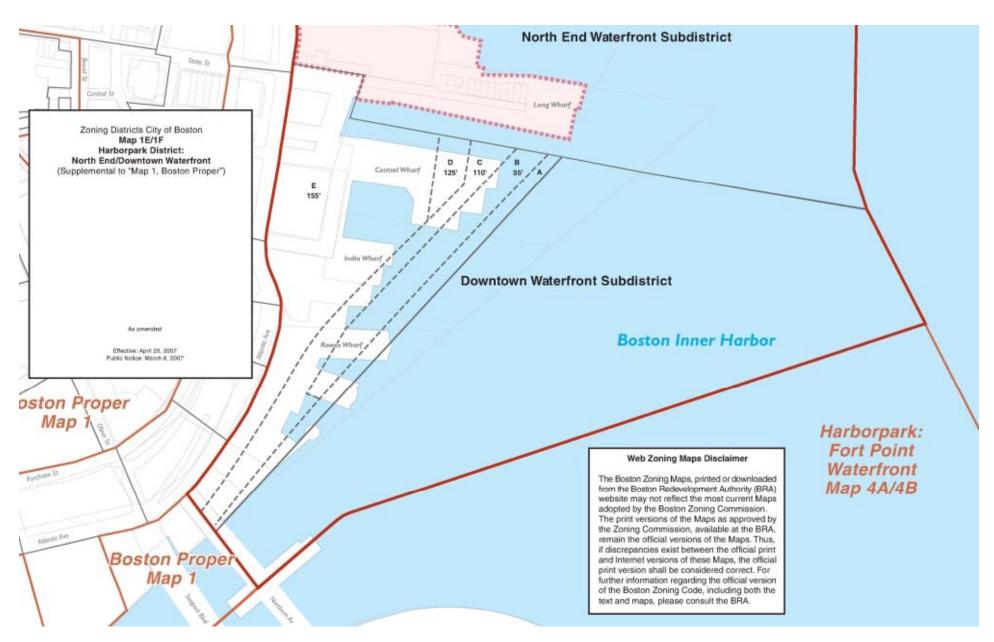




Regulatory & Performance



Harborpark District Plan / Zoning




Harborpark District Plan / Zoning

A Climate of Progress

City of Boston Climate Action Plan Update 2011








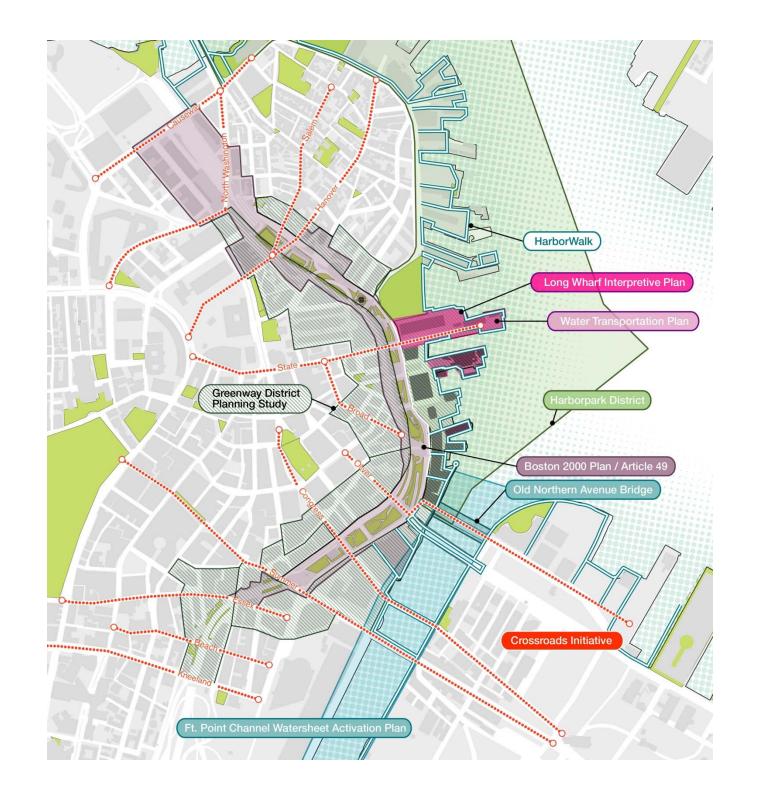

















Greenway District Planning Study






























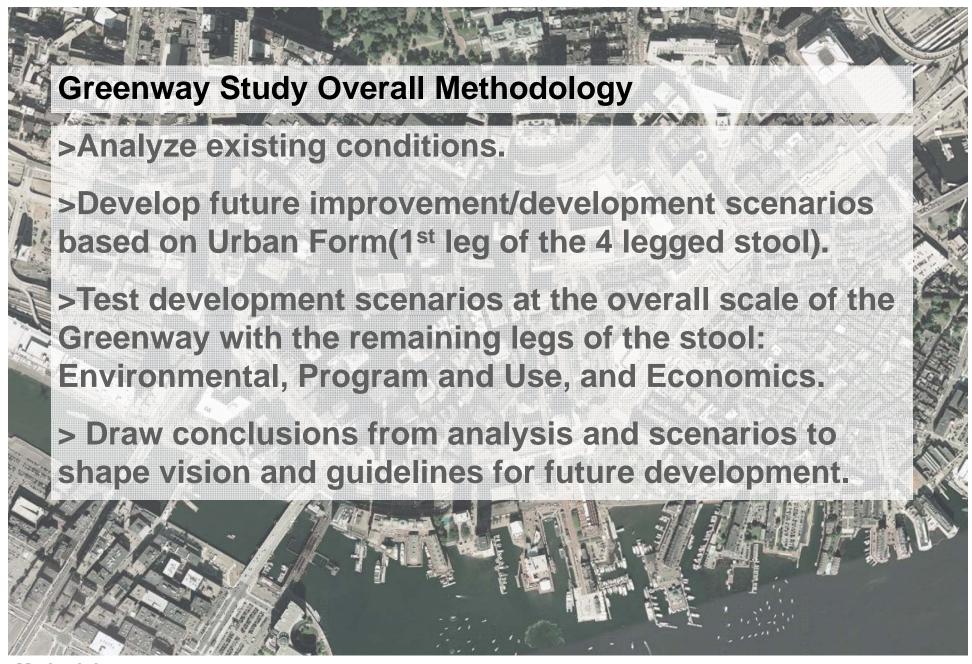


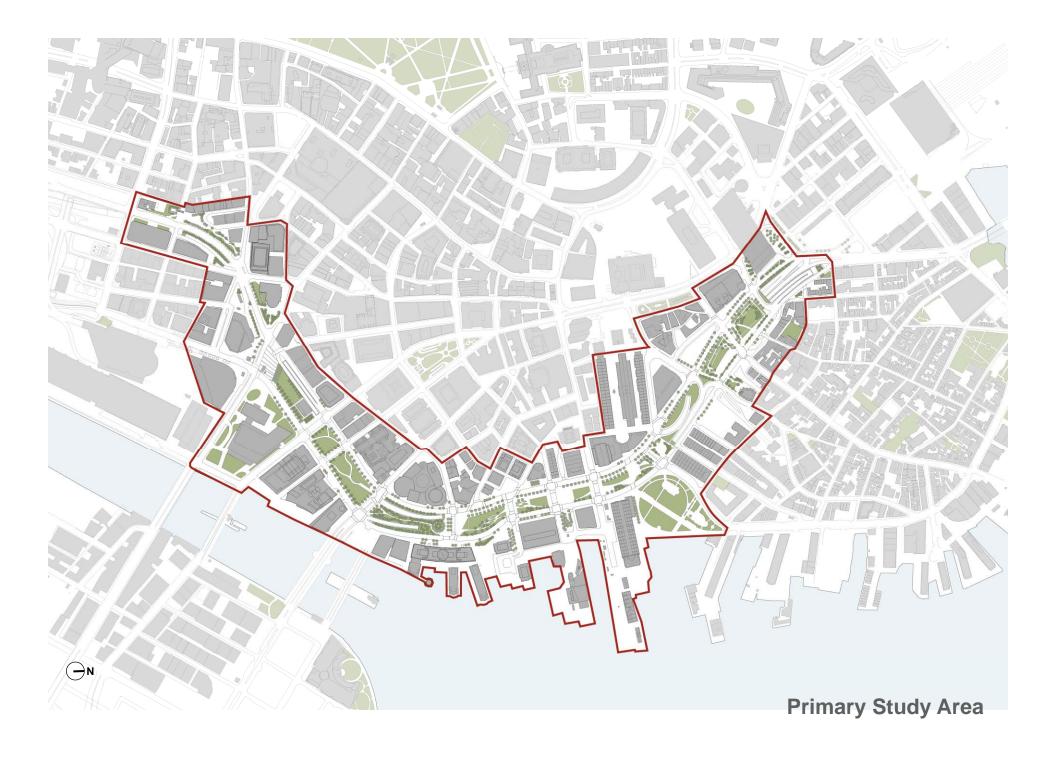


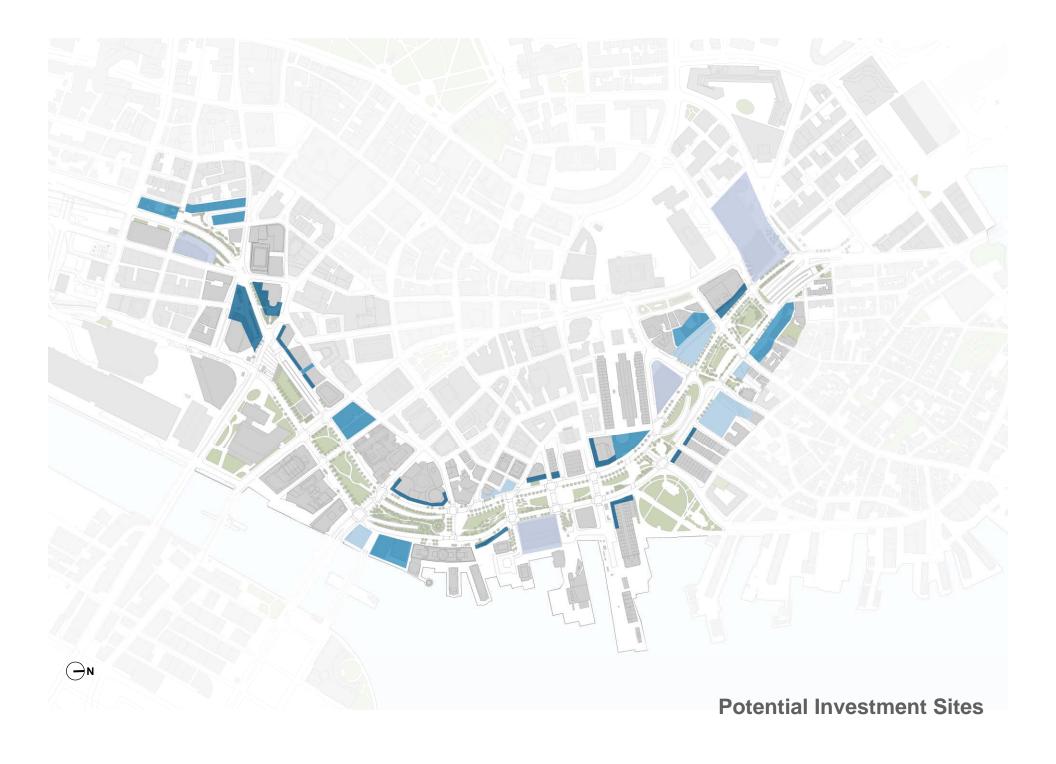


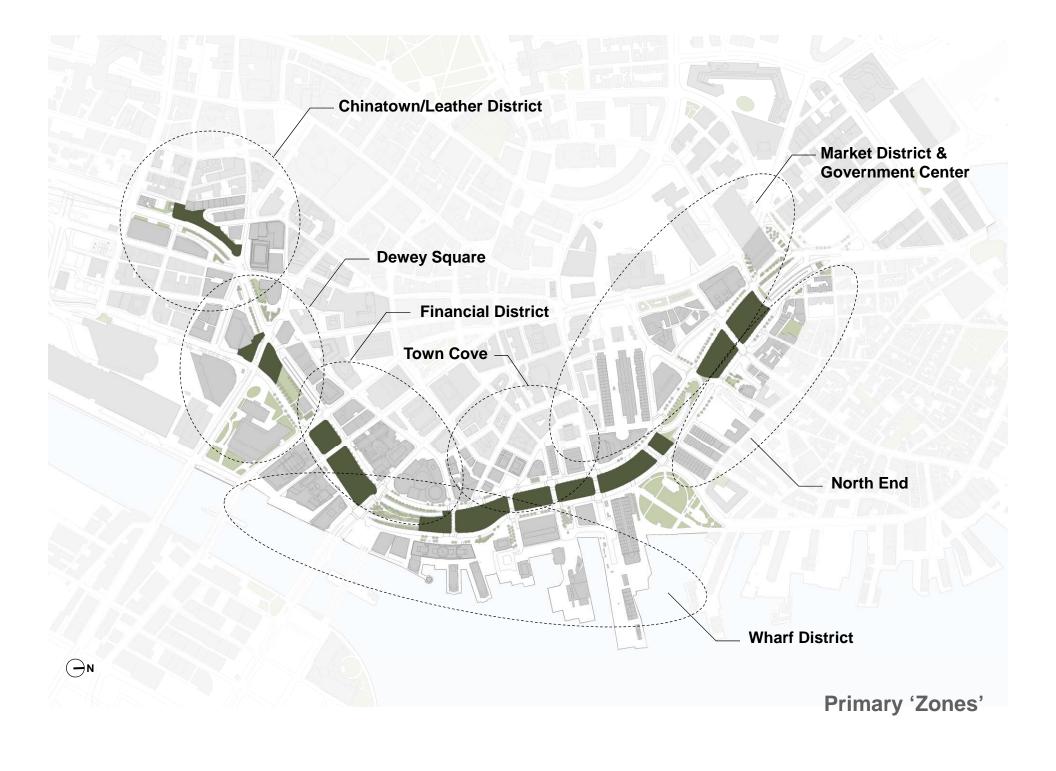
Analysis Methodology





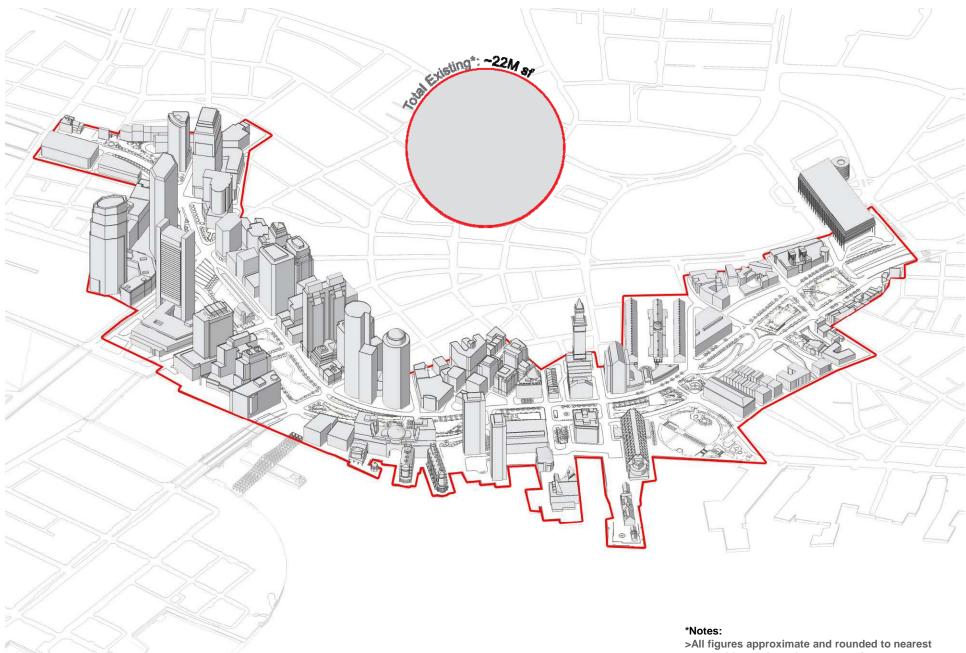






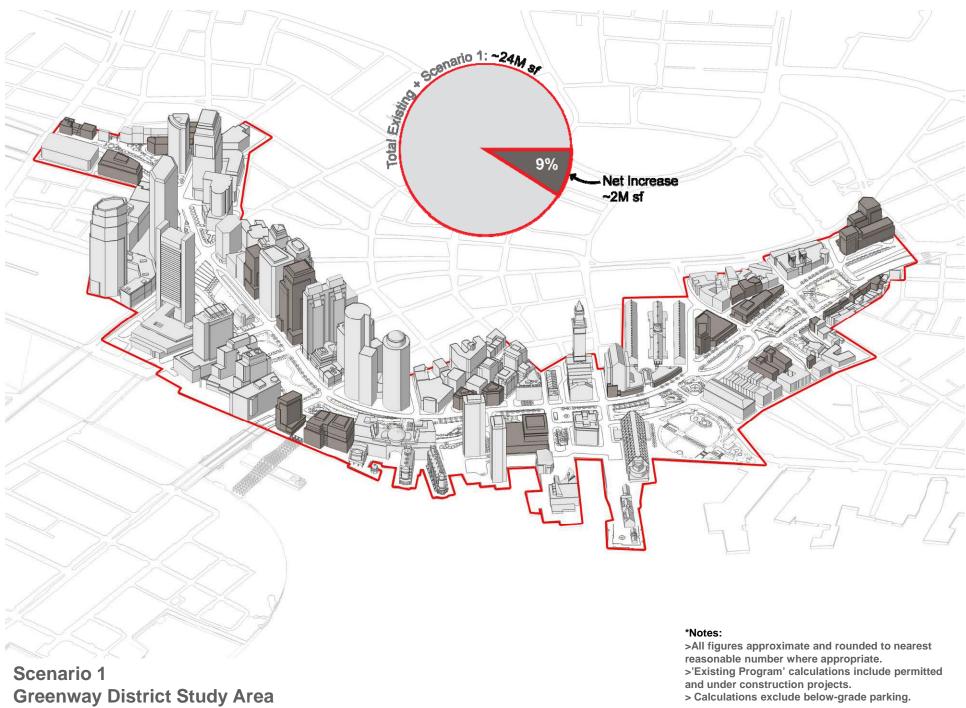




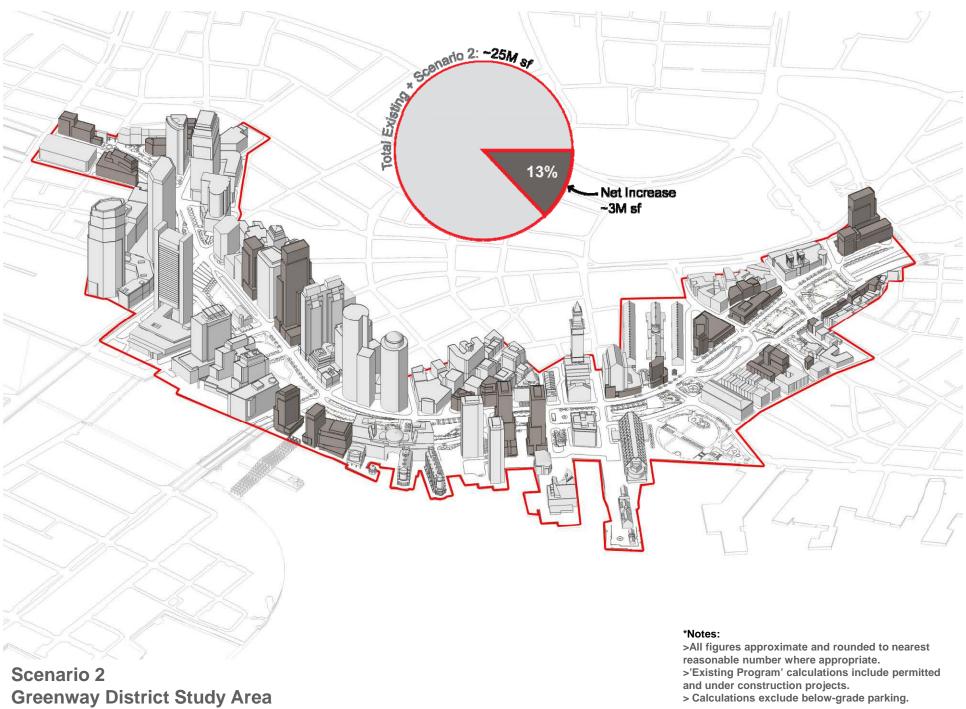


Existing Built Program Greenway District Study Area >All figures approximate and rounded to nearest reasonable number where appropriate.
>'Existing Program' calculations include permitted

and under construction projects.
> Calculations exclude below-grade parking.



Scenario 1 **Greenway District Study Area**



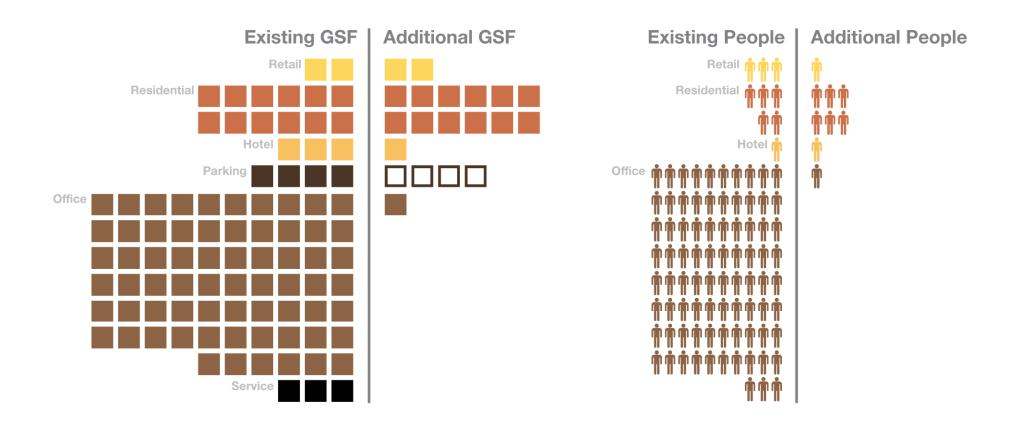
Scenario 2 **Greenway District Study Area**

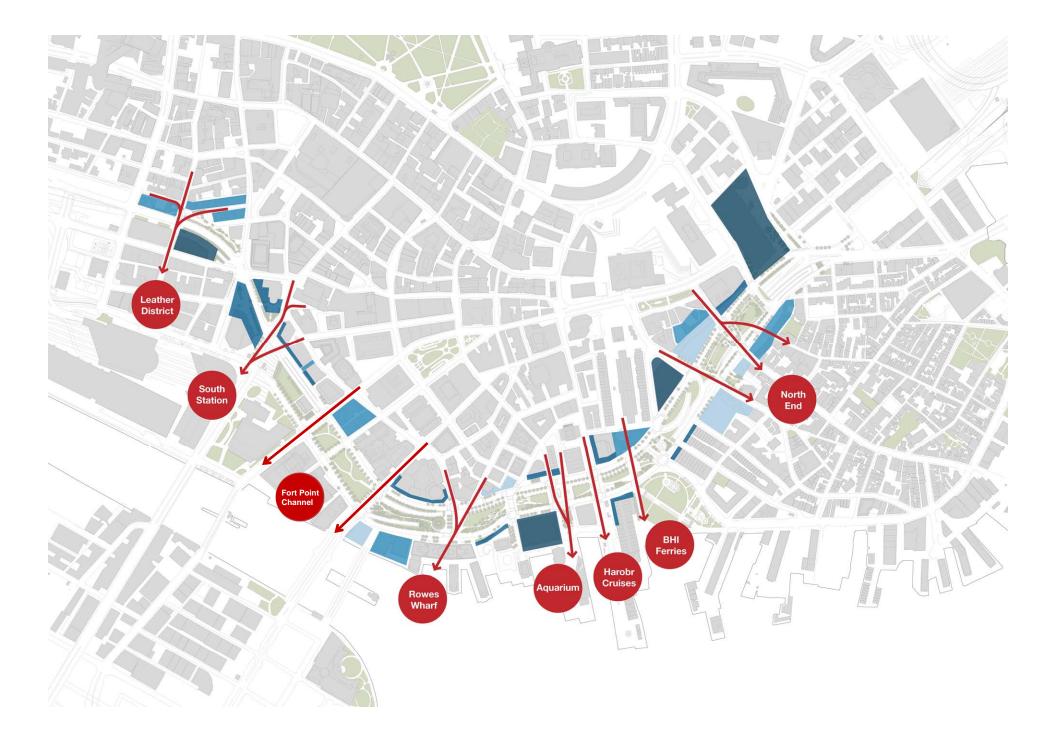




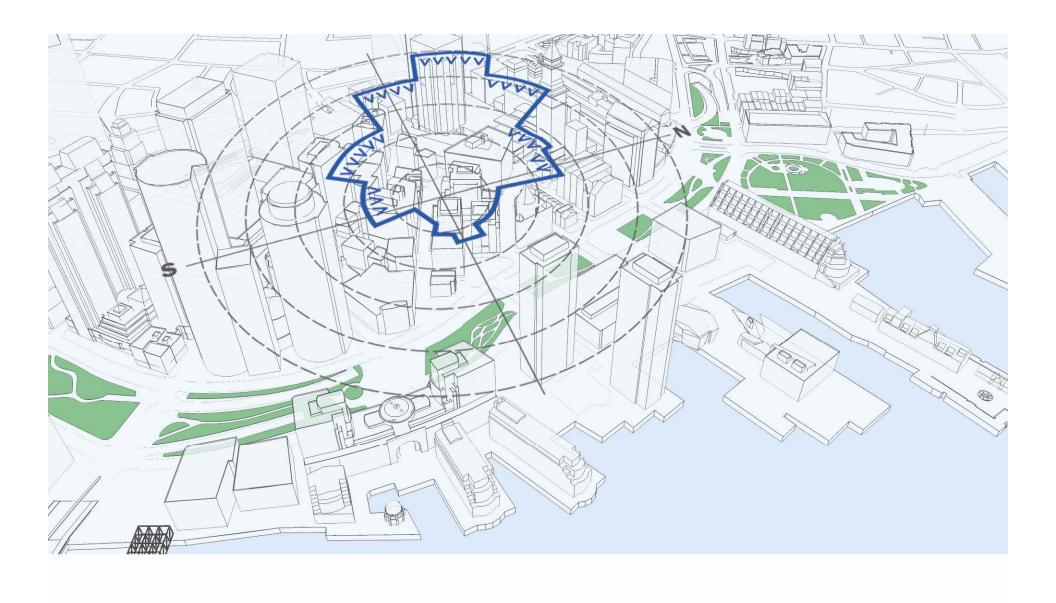
Population and Use Analysis Development Scenario 1





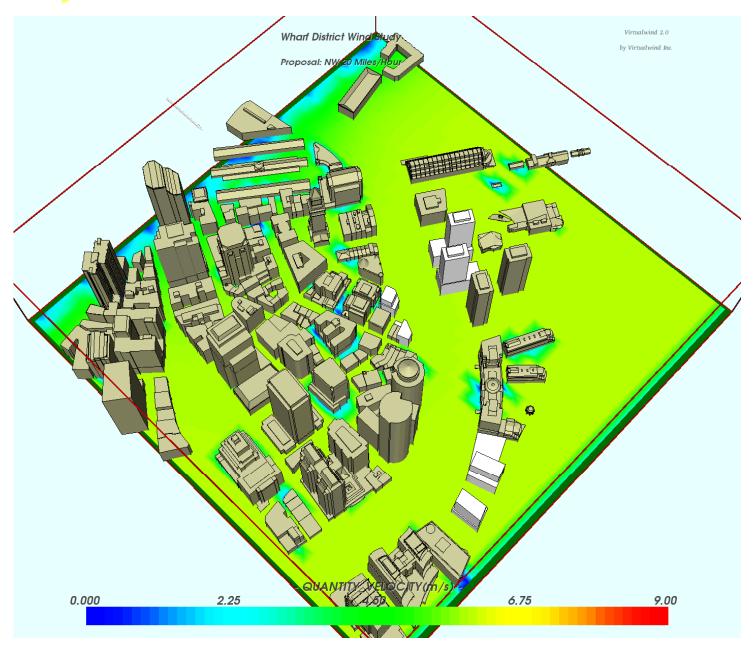


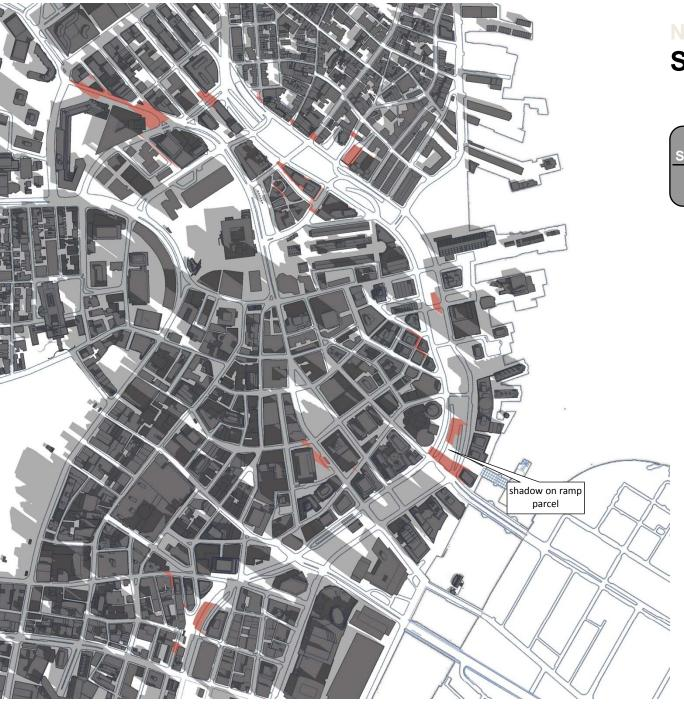




Winter: Directional Distribution of Wind
Environmental Character

Wind Study



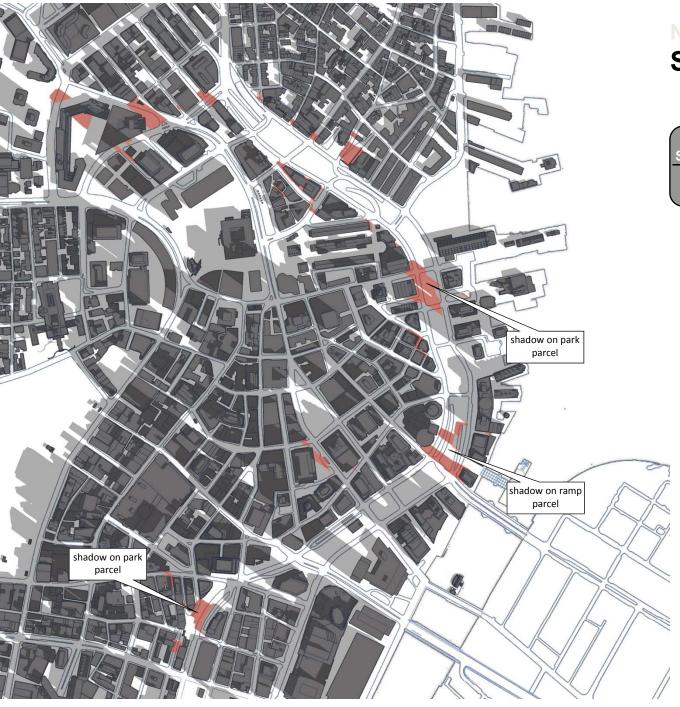


Net New Shadows

Scenario 1





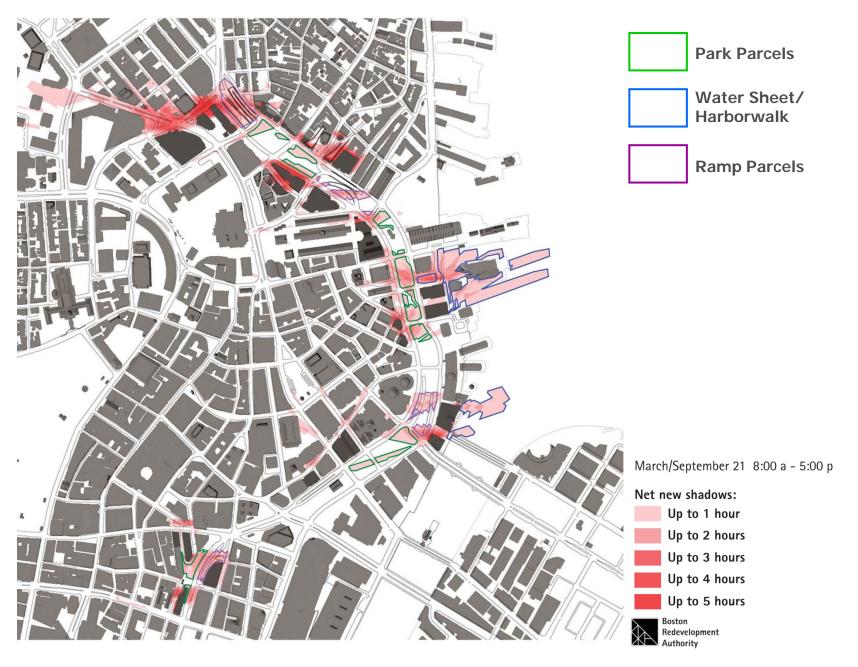


Net New Shadows

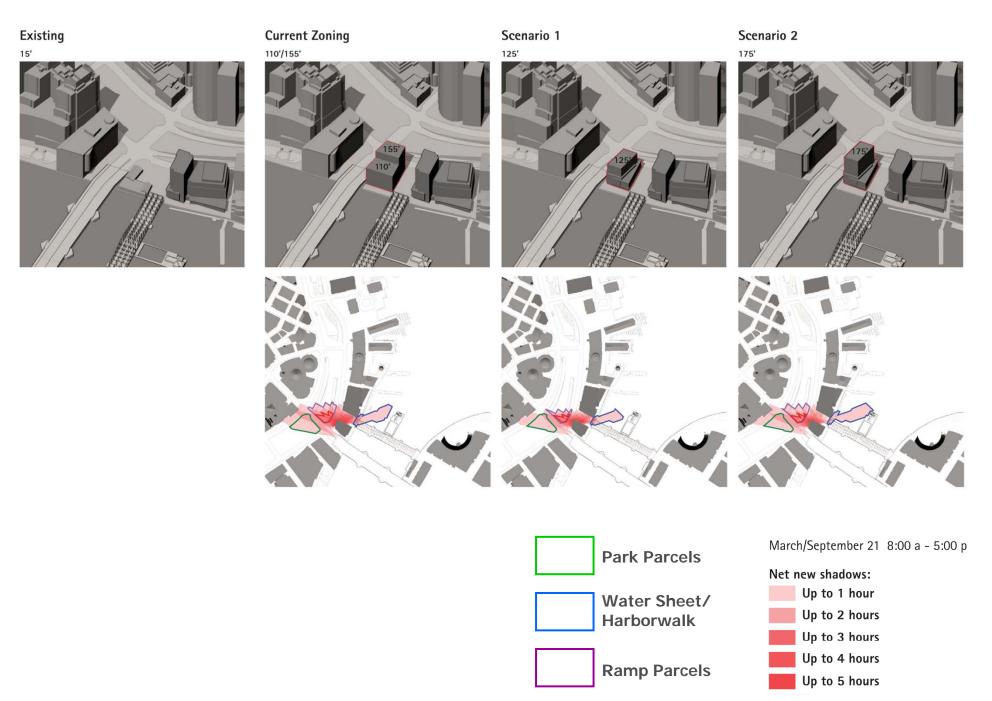
Scenario 2








Massing Study: Public Meeting #5 (September 2009) Scenario 2





Transformation of value is longterm.

Reorientation of development to capture value takes time.





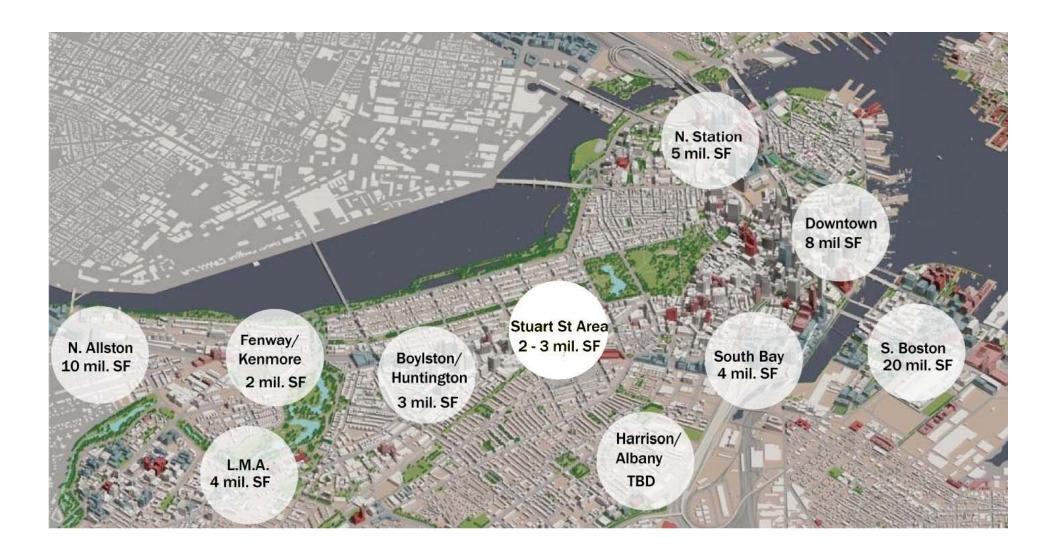




173-176 Perry Street, New York City

Reorientation of development to capture value takes time.





Building Form and Urban Design and Final Recommendations



79 Essex Street Chinatown Dewey Square 🔌 South Station Parcel 24 Dimensional Criteria **Programmatic Goals** Connectivity 1 Edinboro Street sites - Maximum height 175'. Provide a 10' setback at a height aligning with the O Concentrate active ground floor uses at the Beach Street Crossroads intersection. 1 The continuity of the Beach Street Crossroad should be made more legible through the concen-Oxford Place building fronting Essex Street (approximately 125'). 2 Provide transparency and active uses at park edge and locate major building entries facing the tration of active uses along its edges and at the Surface Artery intersection. 2 Edinboro Street sites - Step down to the existing heights at the park-facing side to align with 2 Pedestrian traffic from the Financial District through Edinboro and Kingston Streets should be the step-down at the back sides of Oxford Place and 79 Essex Street. Encourage double street Mitigate the negative impacts on the pedestrian realm created by the I-93 on-ramp. Consider enhanced by redevelopment on the Edinboro Street sites. frontage on Edinboro and Kingston Streets in this location. building over portions of it to bring active uses closer to Surface Artery. 3 Kneeland and Essex Streets provide clear southern and northern boundaries which delineate 3 Lincoln Street Garage Site - 80' height at street edges to align with adjacent buildings, 100' the district. These important throughways also link the area to important points both east and

Chinatown and the Leather District

maximum, to align with 66 Lincoln Street, or as limited by shadow impacts on the parks, with a

6 Hudson Street sites - Step down to the height of the adjacent Chinatown neighborhood scale and the low-rise portion of Parcel 24. Encourage double street frontage on Hudson Street and

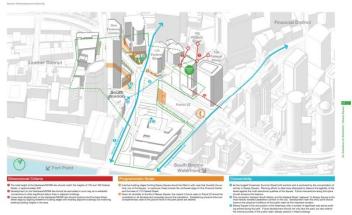
4 Hudson Street sites - 125' maximum height on Kneeland Street.

10' setback.

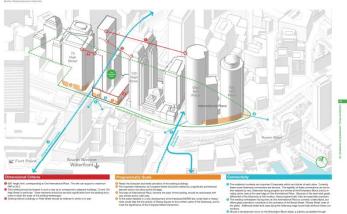
the Surface Artery.



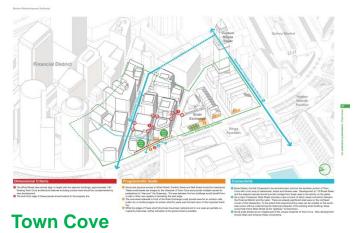
est such as the Common and South Station.

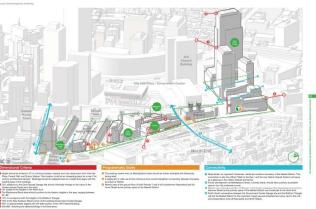


Dewey Square

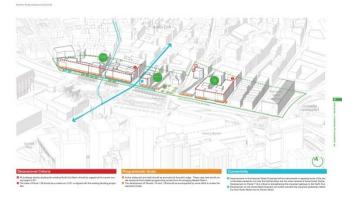


Financial District





Market District / Government Center



North End



- 1 All new buildings will have a maximum height of 200' (with the exception of the Hook site, at 175'), equivalent to the taller portions of Rowes Wharf. Buildings should combine both low-rise and mid-rise elements in a way that takes cues from the existing context. Individual massing alternatives will be evaluated for how the shadows they create will impact the actively used por-
- 2 New buildings should establish a datum at the property's edge facing the Greenway. Ideally, the datum corresponds to and reinforces the heights in the immediate context, including the lower portions of Rowes Wharf, the parapet of 255 State Street, or the tallest portion of Long Wharf, at about 125'. Taller portions of any new building should be set back by 10'-15' at this datum on the Greenway-facing sides of the building.
- 1 New development at the Boston Harbor Garage, 400 Atlantic Avenue, and the U.S. Coast Guard Building should reinforce the Atlantic Avenue street edge by building to it along a majority of its frontage. Significant breaks in that alignment should be in the service of opening connections to
- 400 All sites in the Wharf District, including 400 Atlantic Avenue, should vary in height like Rowes Wharf, where taller masses alternate with lower masses of approximately 125' to allow for intermittent exposure to the sky plane, and to maintain visual access to the water. The lengths of any upper portion of a building over 125' should be limited to 125' on the Greenway-facing portions of the building.
- The lower portions of 400 Atlantic Avenue should align with those of Rowes Wharf.

- The lively occupation of the forecourt to the New England Aquarium should be extended as close the Greenway as possible. An additional ticket kiosk or similar related programming venue might facilitate this goal. New development on the Boston Harbor Garage site should feature active uses at the northwest corner that help anchor this node of activity and enhance enjoyment of the harbor.
- 2 New or replaced uses for the Atlantic Avenue edge of the Boston Harbor Garage should offer as many uses as possible that are complementary to the adjacent parks- restaurants, cafes, retail.
- 10 The ground floor uses at 400 Atlantic Avenue and the Hook site should reinforce the presence of the Oliver Street /Northern Avenue Crossroad with complementary active uses. Concentrations of small cafes will help mark the space between them as an important link over the bridges between the Greenway and South Boston.
- O The southwest corner of the Hook site should acknowledge in its architectural form the importance of the Moakley Bridge "gateway" to the South Boston waterfront. The form and orientation of the building should reflect the important urban morphologies that have created the site and that announce the grid of the adjacent emerging neighborhood.
- 5 The edges of the Long Wharf Marriott site have the opportunity to offer expanded ground level uses complementary to the adjacent Greenway and Christopher Columbus Park.
- The base edge of Harbor Towers is currently defined by a perimeter fence. This location would benefit from an increased residential presence and openness at the ground level.

- 1 State and Broad Streets are two important Crossroads, the only two that terminate at the water's edge. Future development along these axes should enhance these rare direct views to the water from the Financial District, such as those through the arch at Rowes Wharf.
- Development at the Hook site and 400 Atlantic Avenue should enhance the ground plane in such a way as render this most fragile Crossroad connection more legible. Ground floor uses and special attention to landscape design will help in this regard.
- 3 All developments in the Wharf District should enhance the continuity and accessibility of the Harborwalk by providing additional points of connection from the Greenway and by "repairing" breaks in the community caused by grade changes and buildings or other obstructions.
- All developments in the Wharf District, and the Boston Harbor Garage site in particular, should increase visual access to the waterfront, either at the building edges or through-building connec-

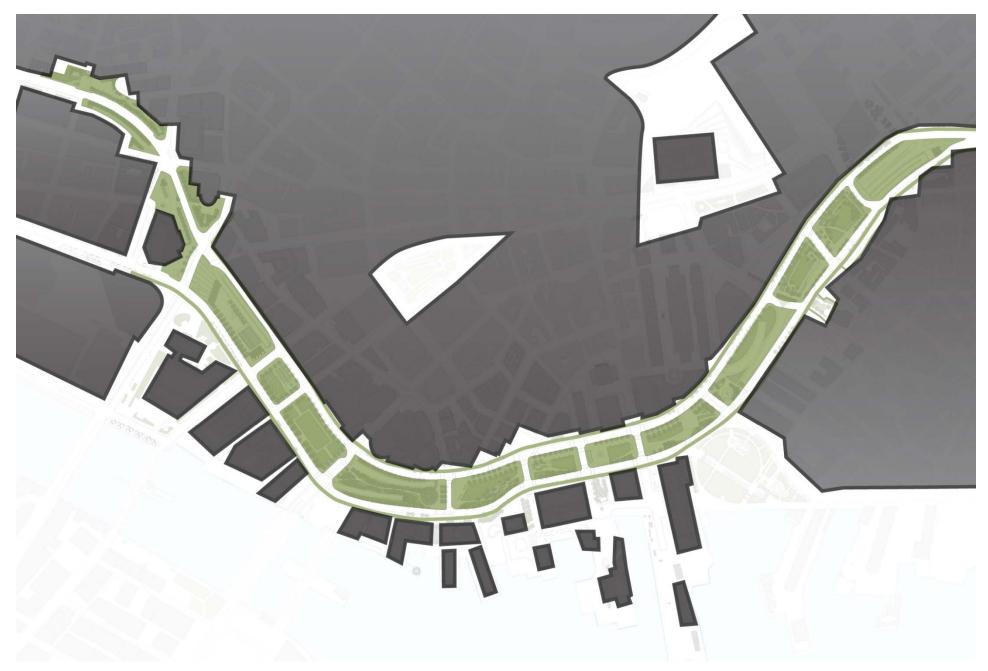








City Fabric vs Waterfront Chads





A Greenway Runs Through It



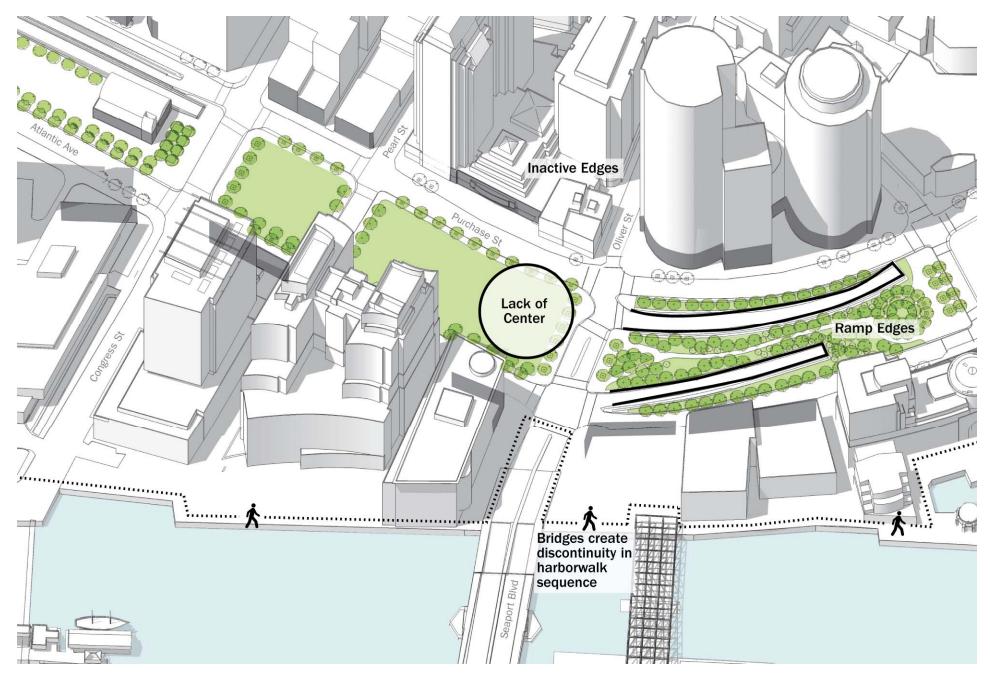
City Fabric vs Waterfront Chads Overall Character



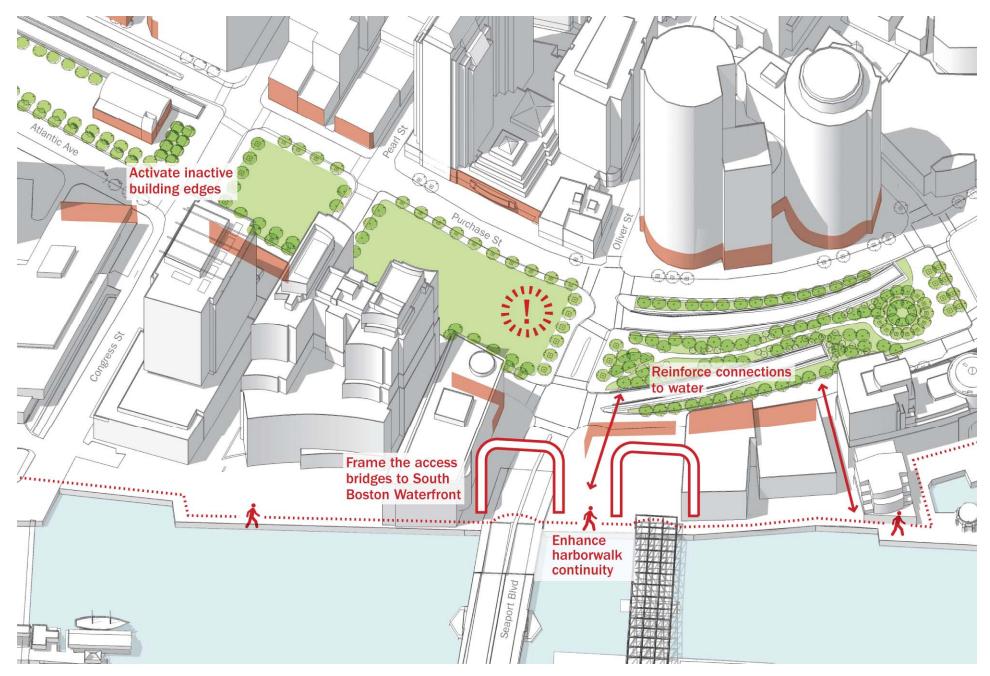
Porosity of Urban Fabric Overall Character



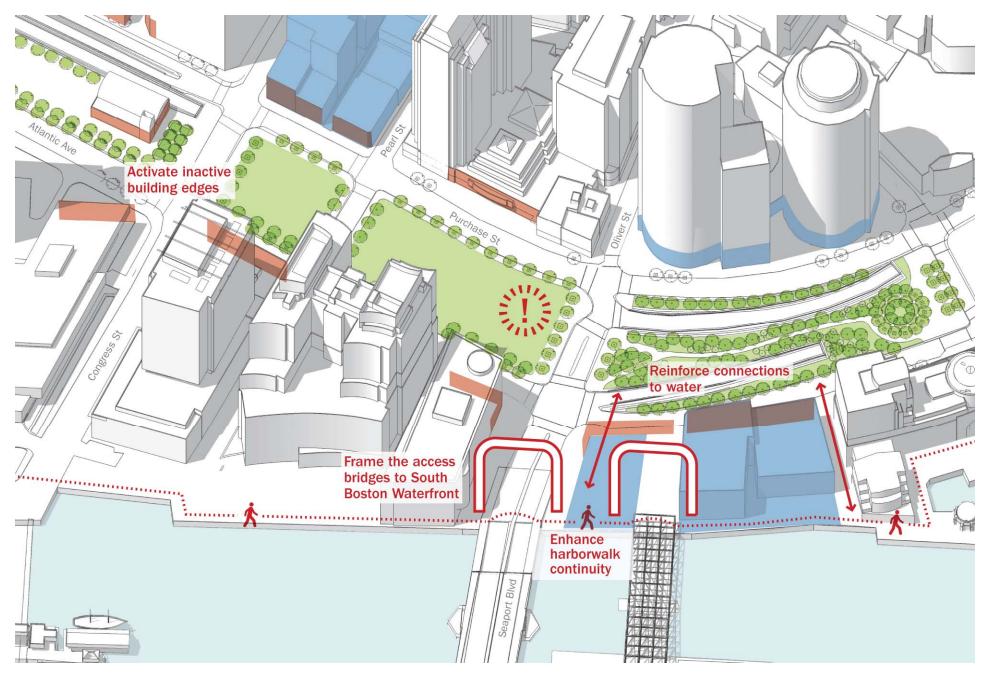
Porosity of Waterfront Fabric Overall Character



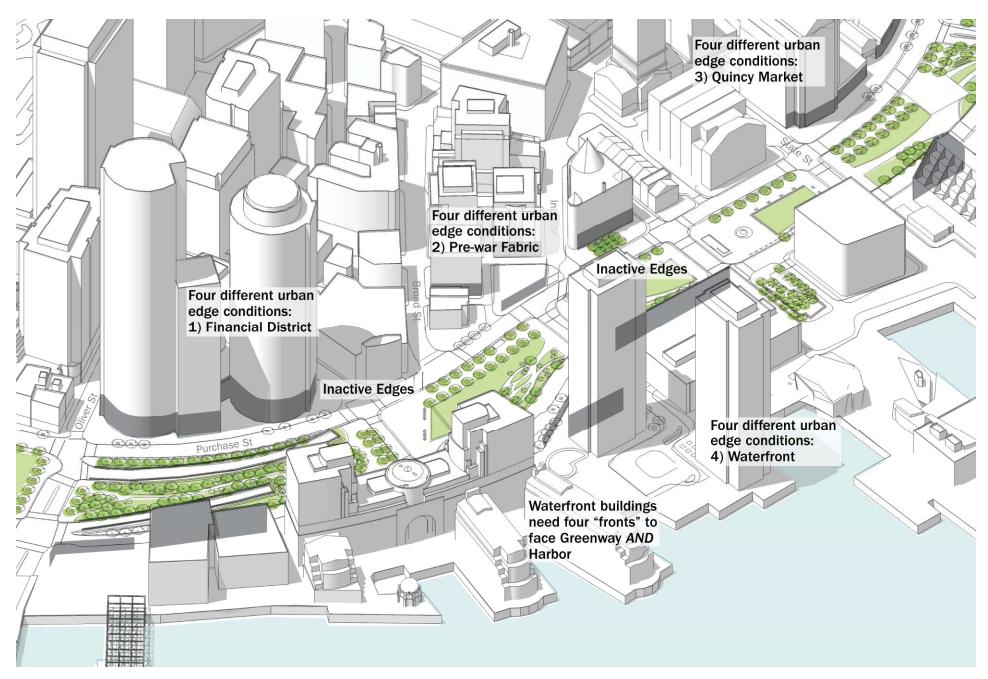
Financial District Area: Challenges



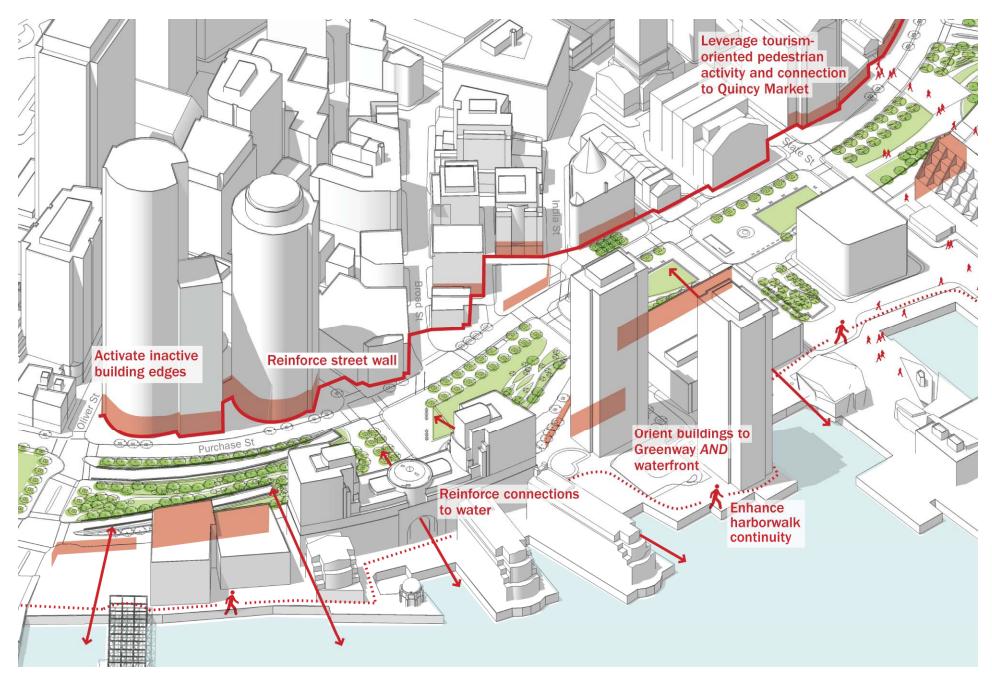
Financial District Area: Opportunities



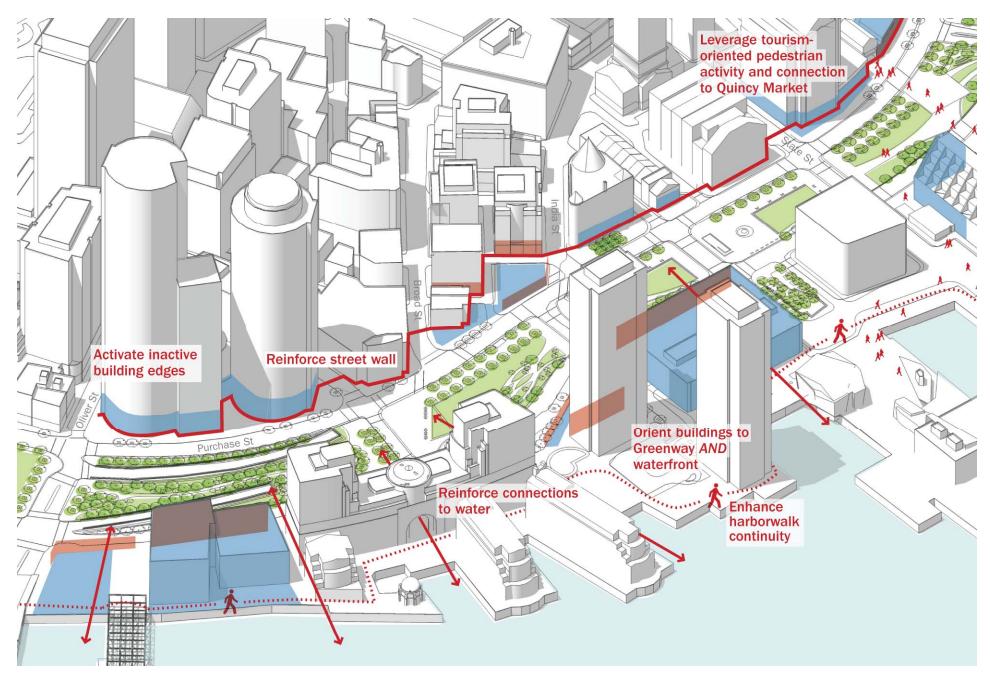
Financial District Area: Potential Investment Sites



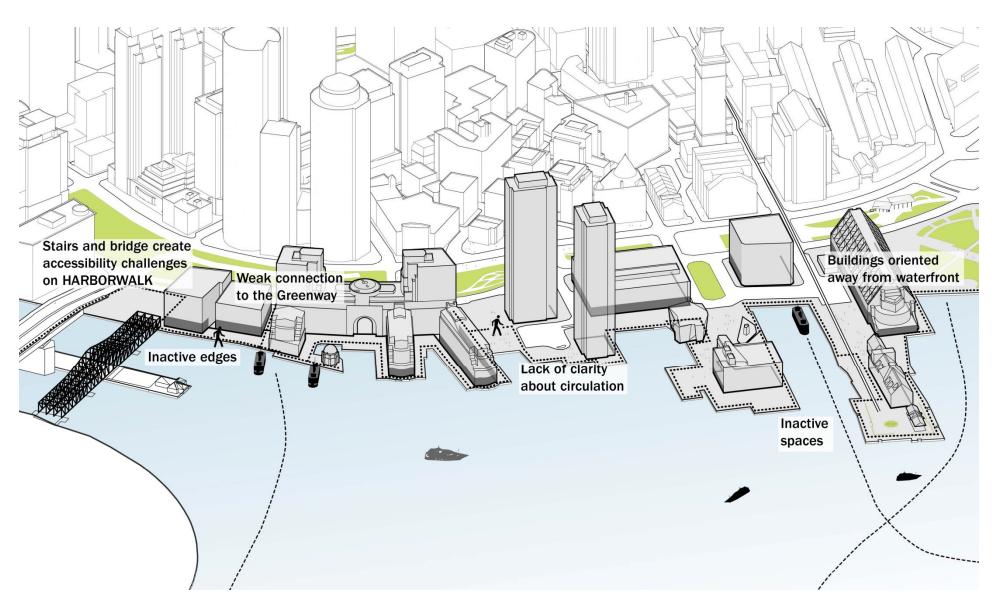
Wharf District Area: Challenges



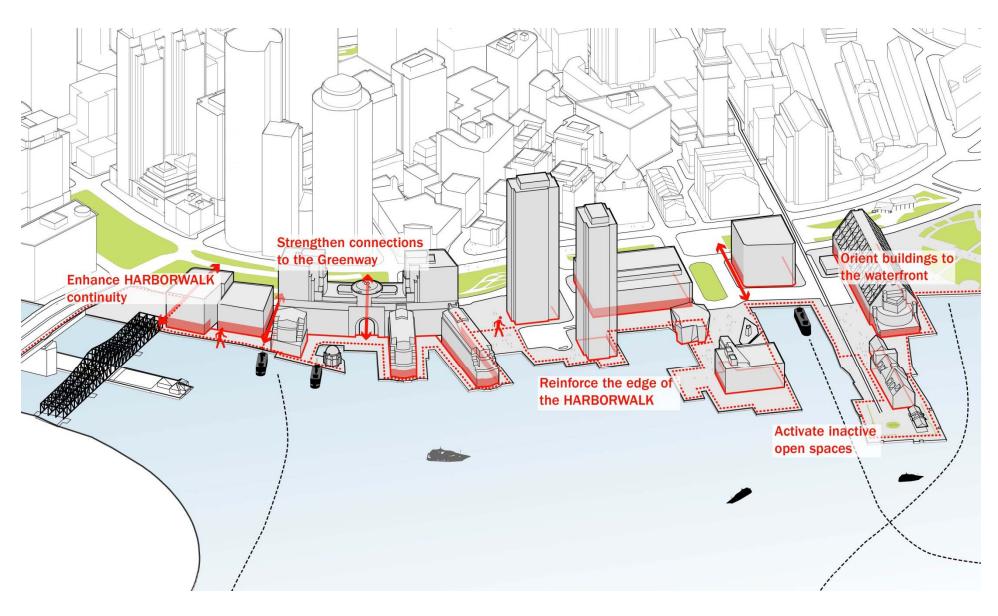
Wharf District Area: Opportunities



Wharf District Area: Potential Investment Sites

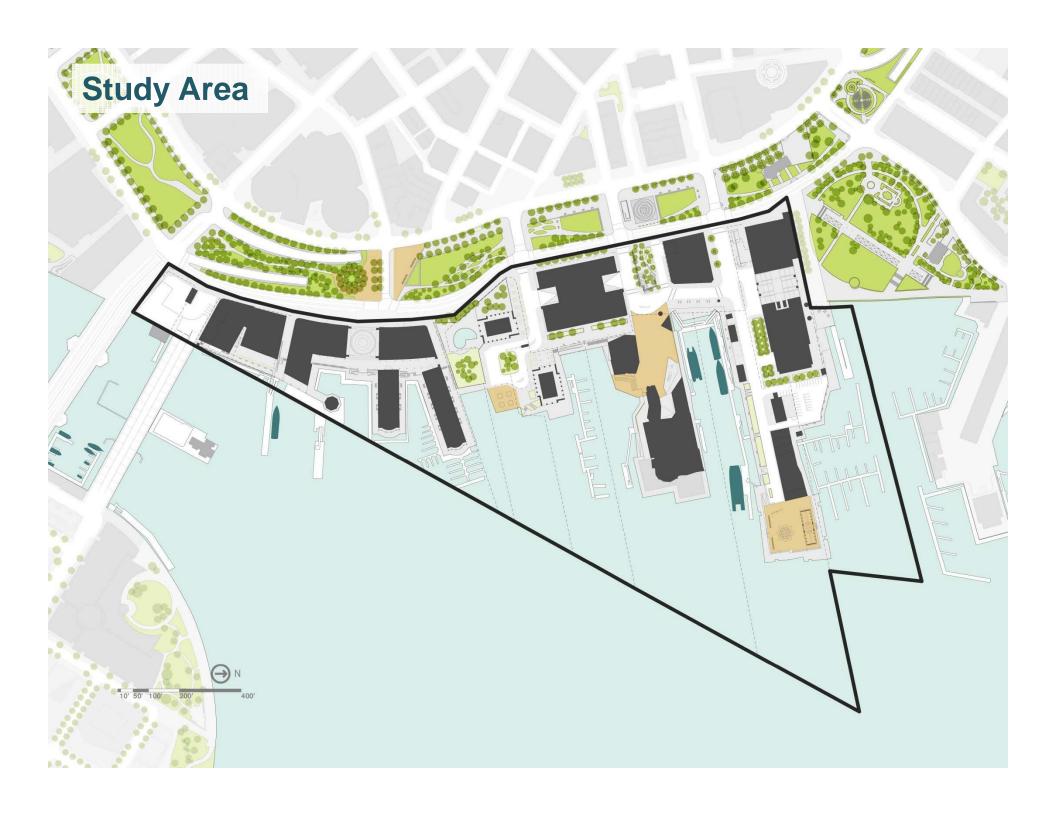


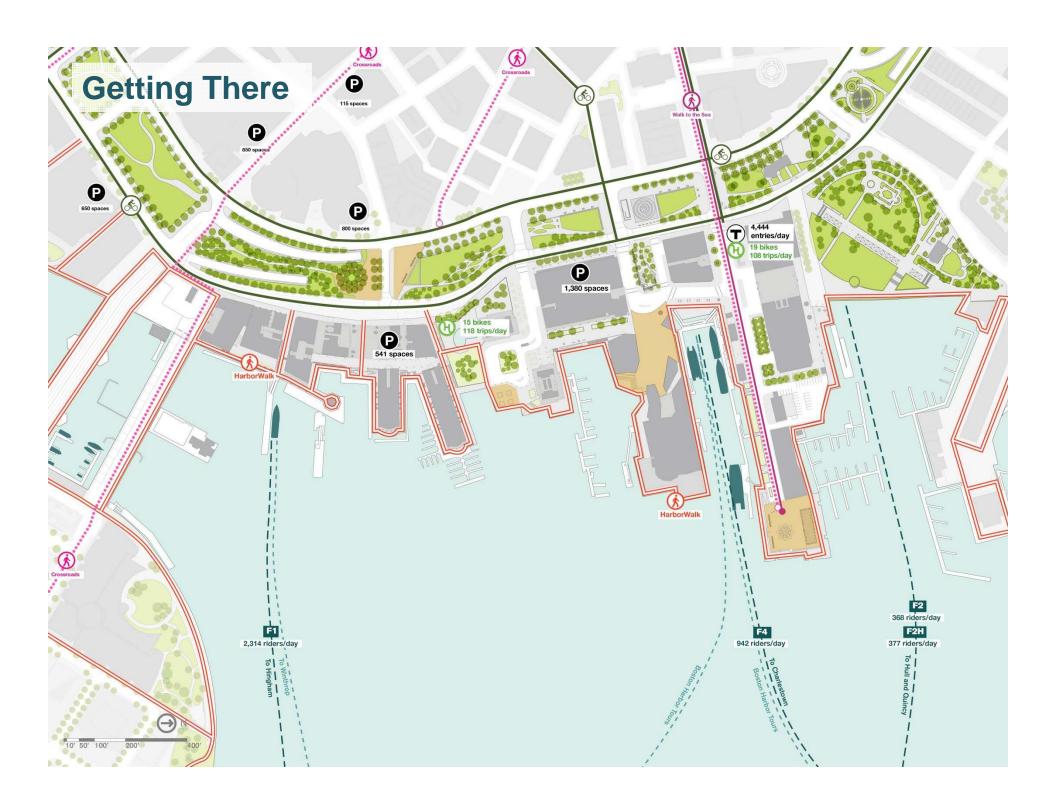
Downtown Waterfront: Challenges

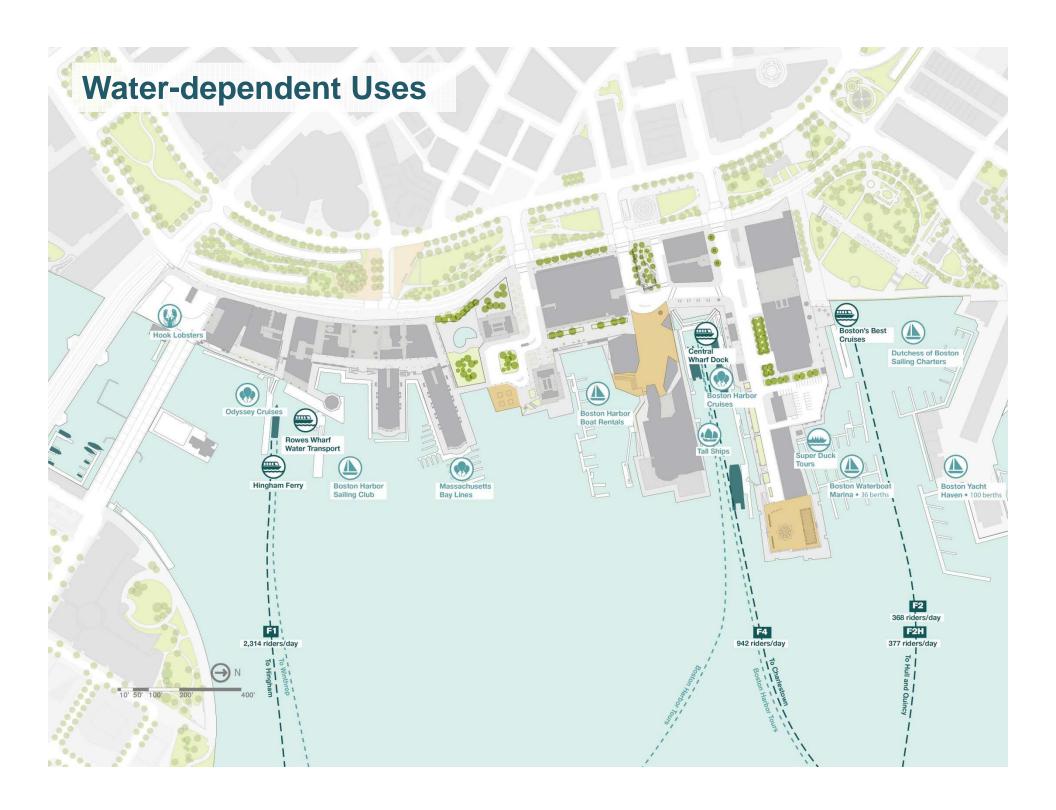


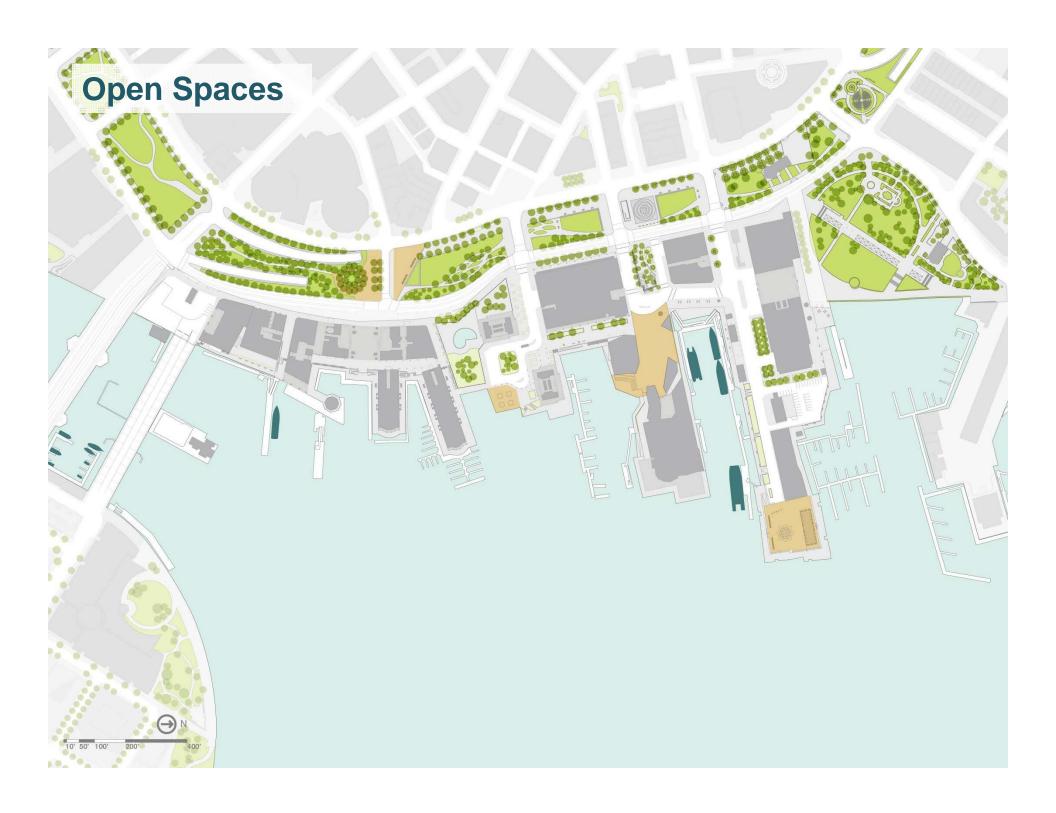
Downtown Waterfront: Opportunities





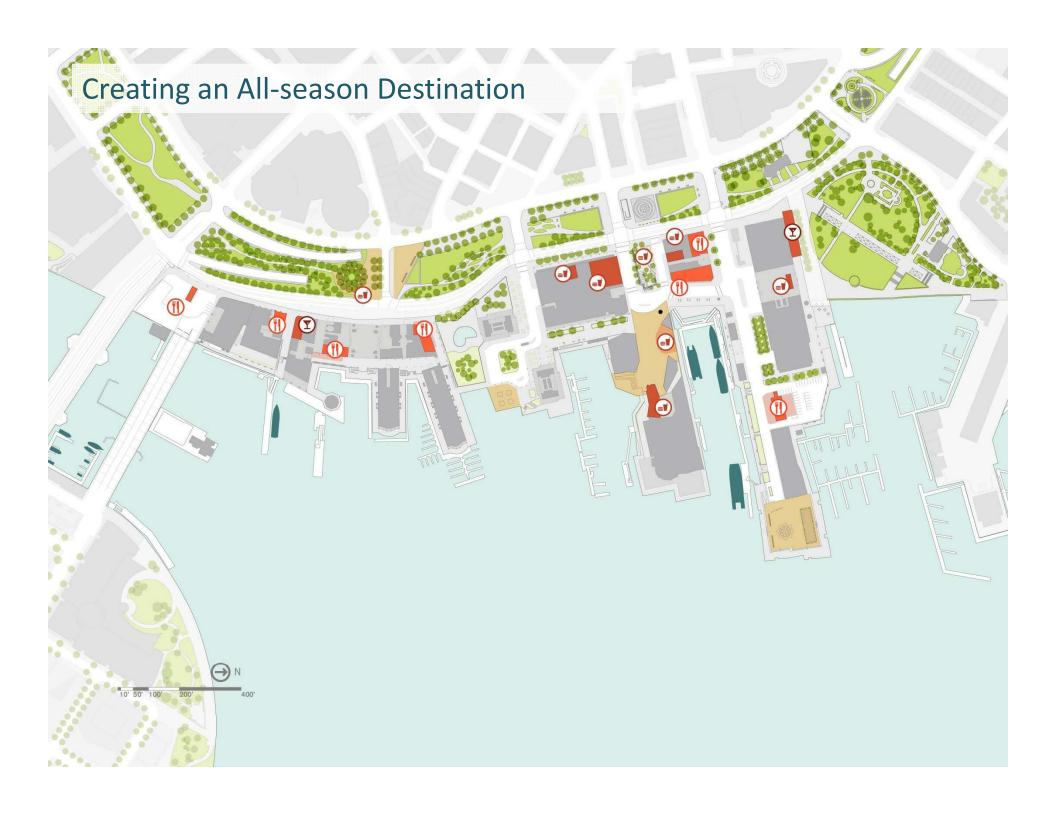







Connecting to the Greenway








































SAVE THE DATES

Downtown Waterfront and Greenway District Zoning Planning Initiative

#boswaterfront | #planbos | @bostonredevelop





"Being close to the sea heightens our sense of possibility. We look out at the ocean, awed, and are reminded that our activity on land must reflect it. We too, must be in a constant state of renewal, wave after wave."

- Thomas M. Menino, Mayor (2011 Chamber of Commerce Speech)

For translation and interpretation services please call no later than March 6, 2013.





The planning effort will build upon the
Boston Redevelopment Authority's 2010
Greenway District planning study and
develop a new Municipal Harbor Plan
for the Downtown Waterfront and zoning
recommendations for the Greenway District.

Please join the Boston Redevelopment Authority and their consultant Utile Inc. to learn more about the initiative and opportunities for participating in the planning process:

PROJECT OVERVIEW

WEDNESDAY, MARCH 13TH

6:30 p.m. - 8:00 p.m.

New England Aquarium IMAX Theater, 1 Central Wharf

PLANNING AREA WALKING TOURS

THURSDAY, MARCH 14TH

10 a.m., 11:30 a.m., and 1:00 p.m.

Starting at Christopher Columbus Park, North End

WATERFRONT ACTIVATION AND PUBLIC REALM VISIONING CHARRETTE

FRIDAY, MARCH 1514

8:00 a.m. to 11 a.m.

Boston Harbor Hotel, the Atlantic Room, 70 Rowes Wharf

FOR MORE INFORMATION PLEASE CONTACT:

Chris Busch, Waterfront Planner

Boston Redevelopment Authority 1 City Hall Plaza, 9th Floor, Boston, MA 02210 617-918-4451, Chris.busch.bra@cityofboston.gov