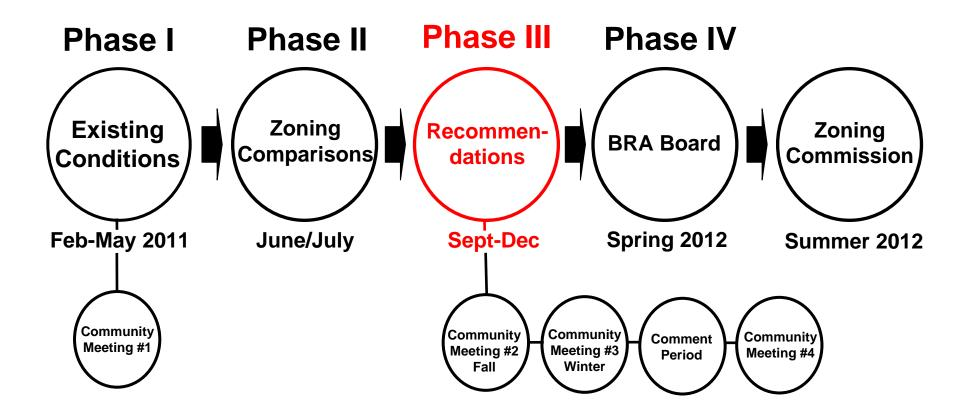
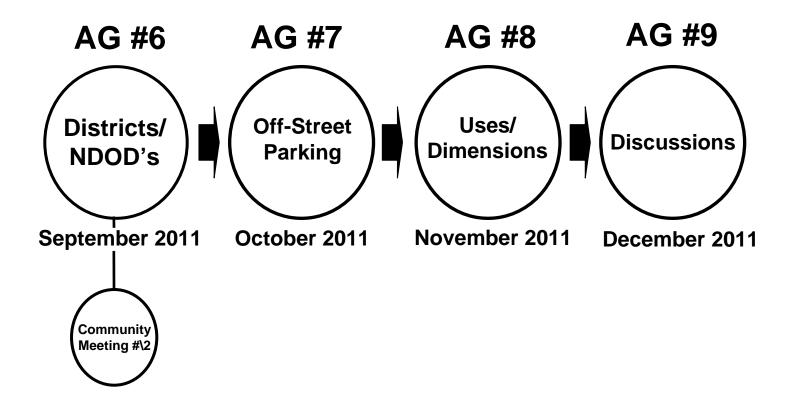


Proposed Process





Proposed AG Meetings





Recommendations Preview

Subdistricts

- Use Dorchester Neighborhood Subdistricts
- Change LI subdistrict in Glover's Corner to NS
- Extend MFR/LS subdistrict south of Fields Corner

NDOD's

- Extend existing NDOD's where applicable
- New NDOD in Fields Corner

Use Regulations

Use Dorchester Neighborhood Use Regulations

Dimensional Regulations

Use Dorchester Neighborhood Dimensional Regulations



Recommendations-Preview

Design Review

Use Dorchester Neighborhood Design Review Regulations

Urban Design Regulations

Use Dorchester Neighborhood Urban Design Regulations

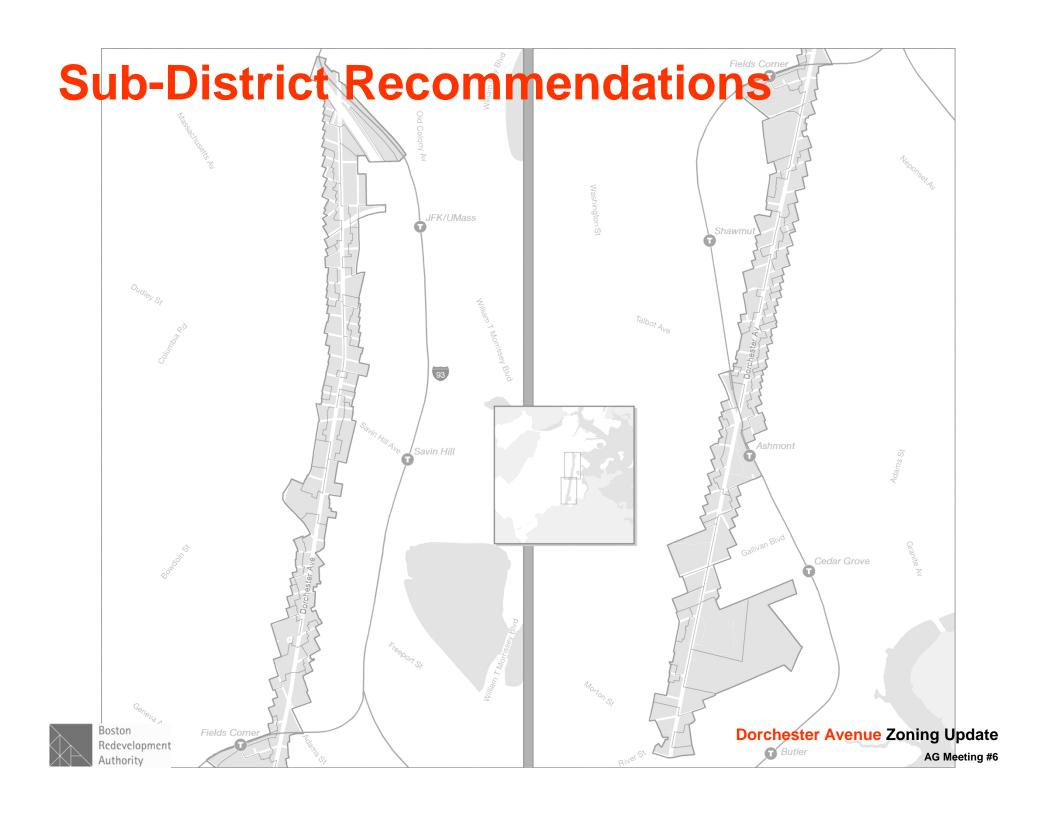
Signage

Use Dorchester Neighborhood Signage Regulations

Off-Street Parking

- ➤ Use Dorchester Neighborhood Off-Street Parking Regulations in Residential Sub-Districts
- Initiate Parking "Maximums" in Dorchester Avenue Business Sub-Districts





Sub-Districts Overview

	Dorchester Ave	Dorchester
One Family	1F-4000	1F-3000
	1F-5000	1F-5000
Two Family	05 4000	25 4000
Two Family	2F-4000	2F-4000
	2F-5000	2F-5000
Three Family	3F-G-2000	3F-5000
	3F-G-3000	3F-6000
	3F-G-4000	3F-D-2000
	3F-G-5000	3F-D-3000
	3F-G-6000	
	3F-D-3000	
	3F-D-4000	
Multi-Family	SAME	
Business & Industrial	SAME	

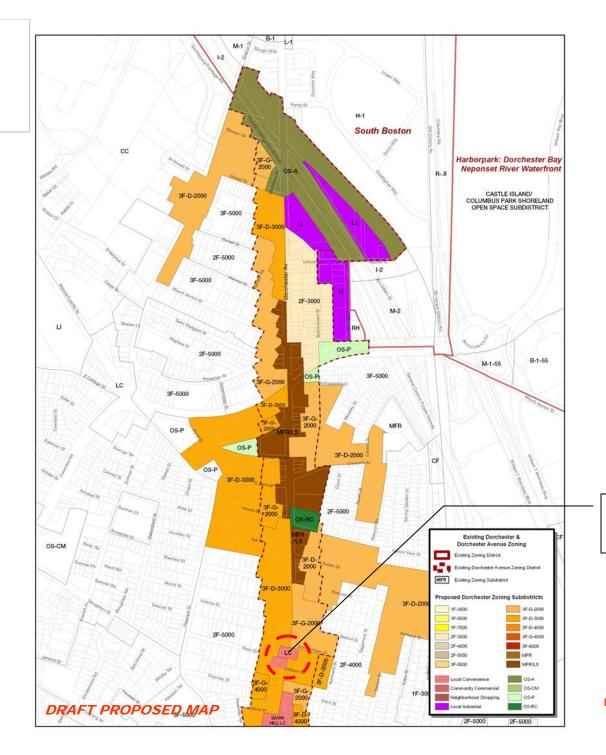
Sub-Districts





I-93 to Savin Hill

Sub-District Change #1

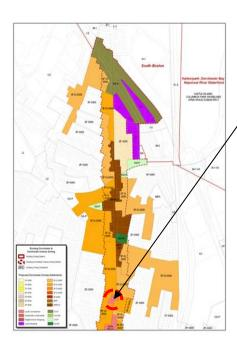


Sub-District Change #1 LC expanded to adjacent two parcels



I-93 to Savin Hill

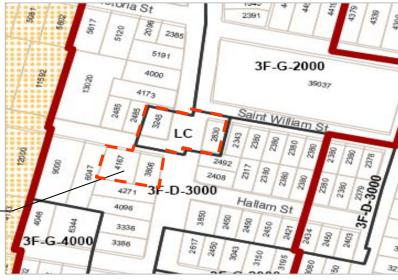
Sub-District Change #1



Sub-District Change #1 LC expanded to two adjacent parcels



Aerial View

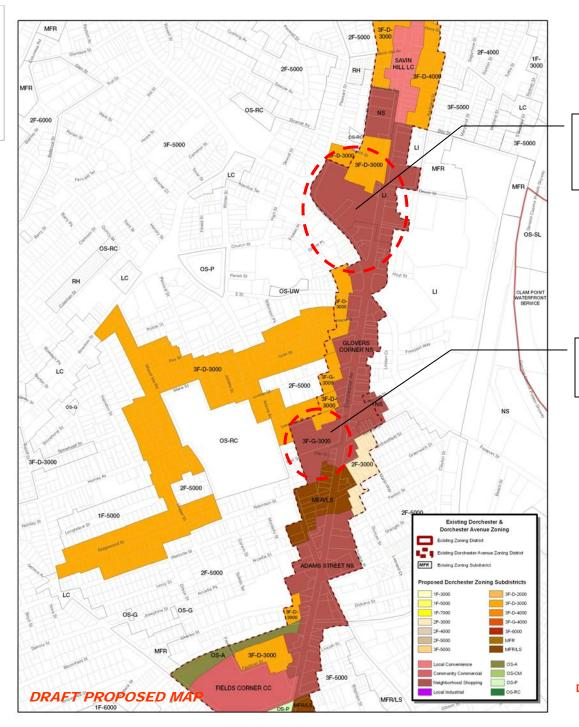


Existing Zoning



Savin Hill to Fields Corner

Sub-District Change #2 & #3



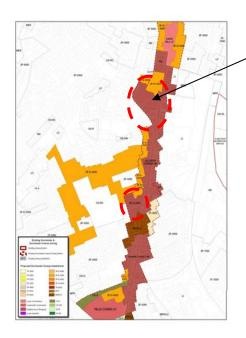
Sub-District Change #2 LI changed to NS, combined with Glovers Corner NS

Sub-District Change #3 3F-3000 to NS, combined with Glovers Corner NS



Savin Hill to Fields Corner

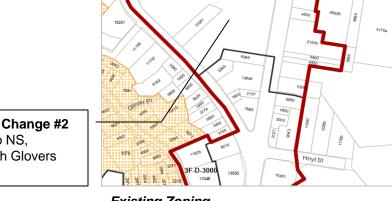
Sub-District Change #2





Aerial View

Sub-District Change #2 LI changed to NS, combined with Glovers Corner NS



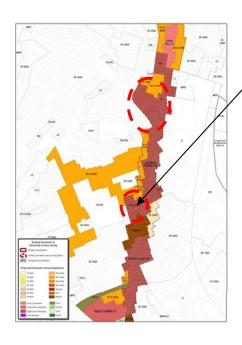
Dorchester Avenue

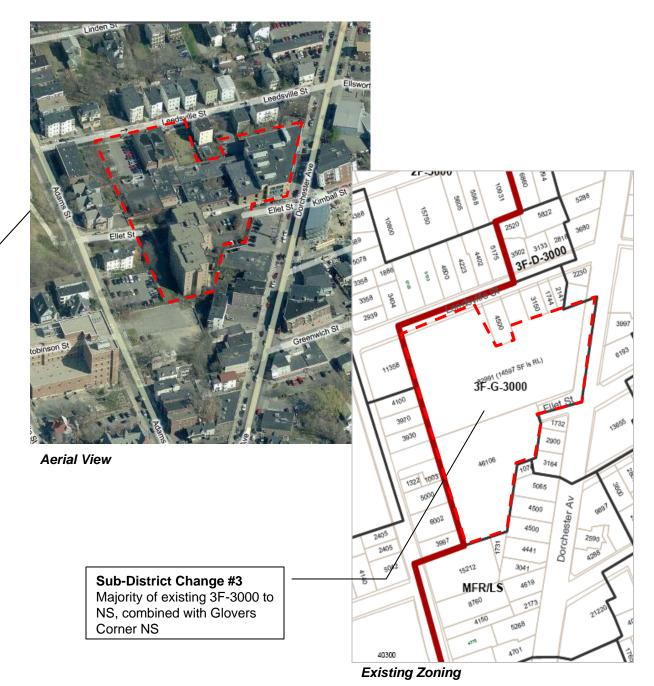
Existing Zoning



Savin Hill to Fields Corner

Sub-District Change #3

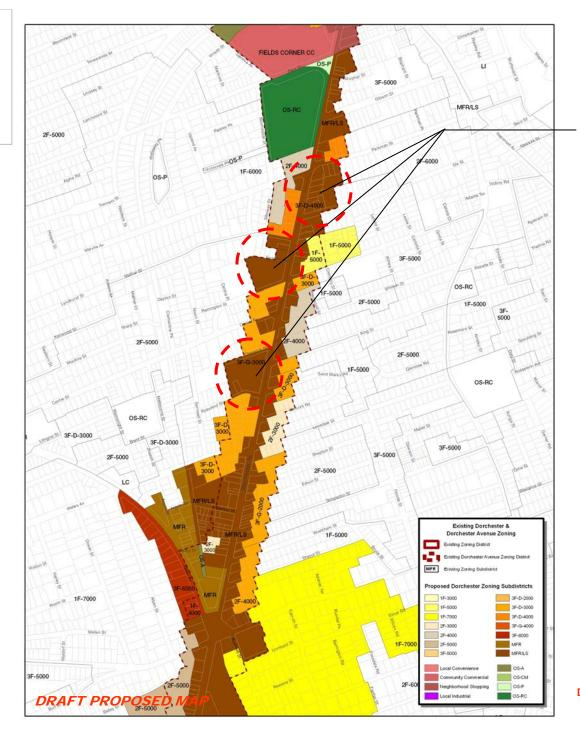






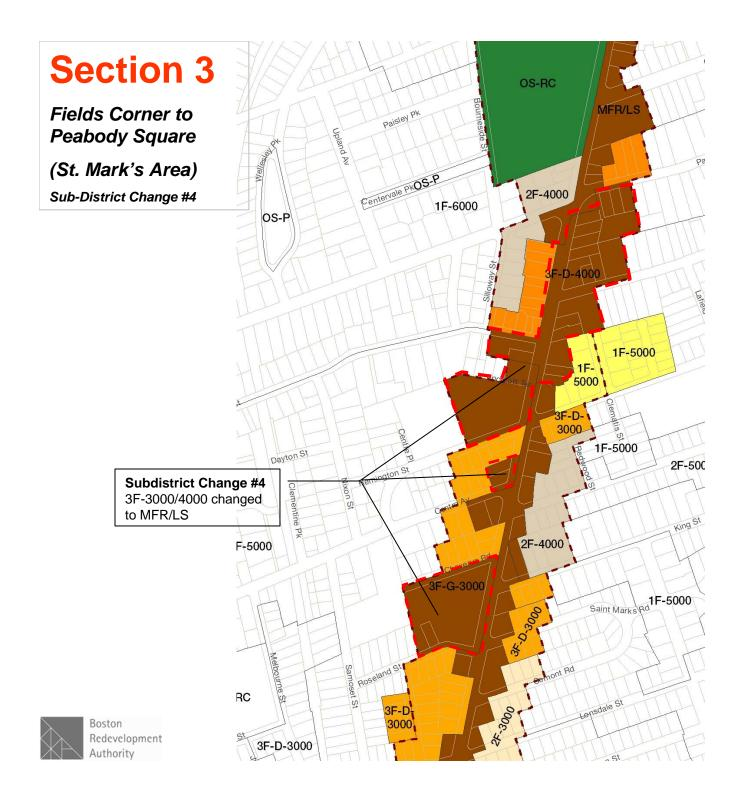
Fields Corner to Peabody Square

Sub-District Change #4



Subdistrict Change #4 3F-3000 changed to MFR/LS

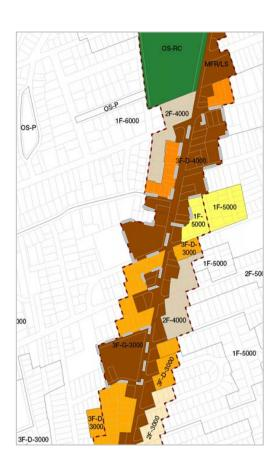




Fields Corner to Peabody Square

(St. Mark's Area)

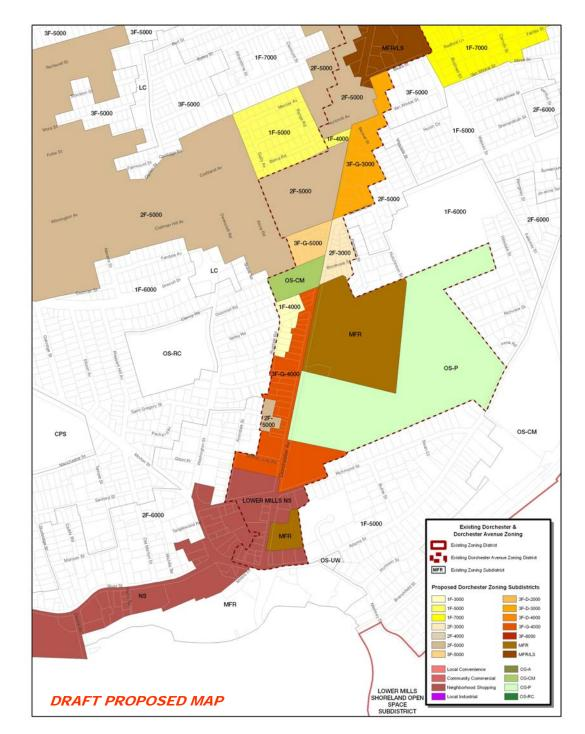
Sub-District Change #4



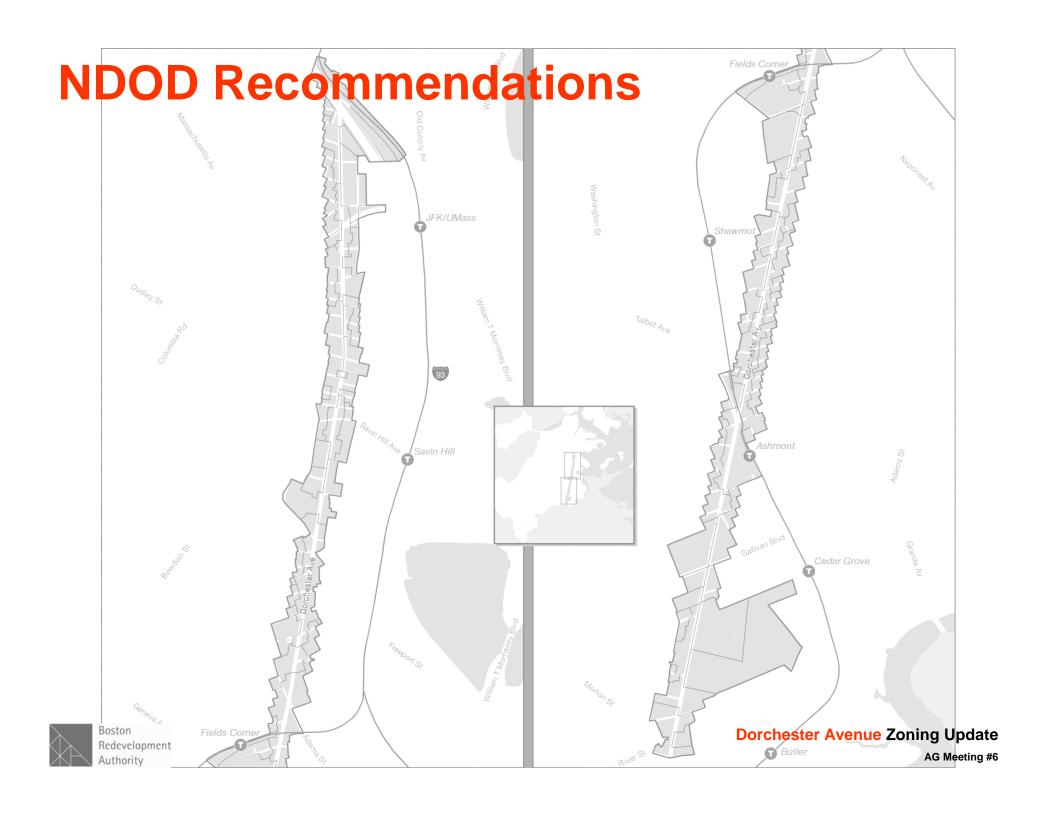


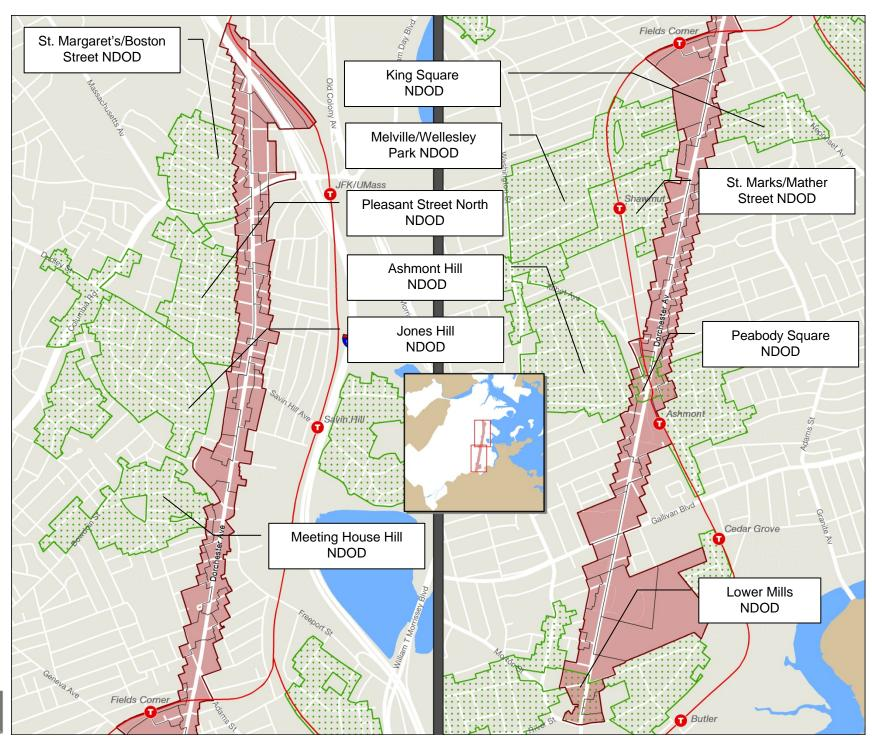


Peabody Square to Lower Mills









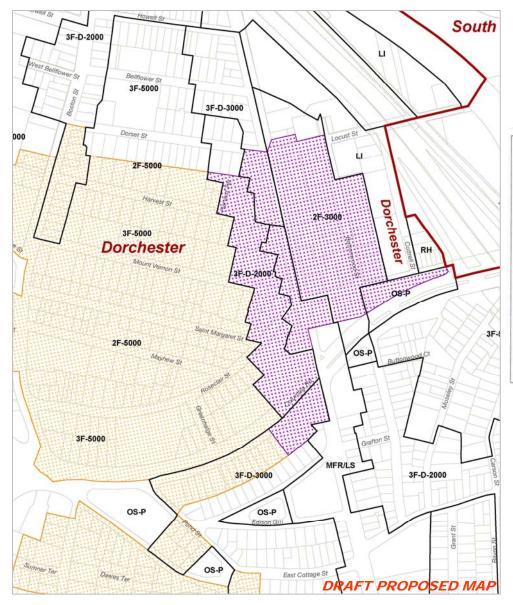


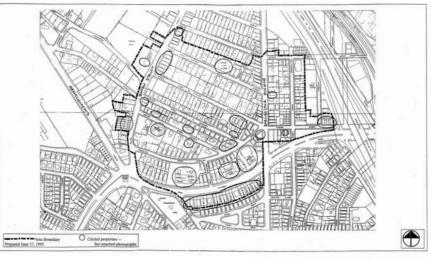
NDODs





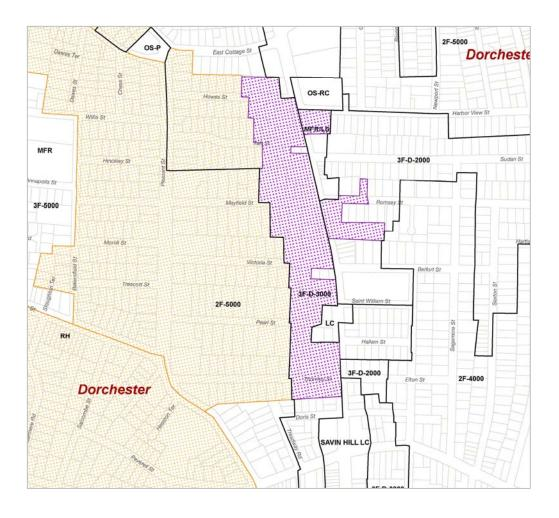
St. Margaret's NDOD

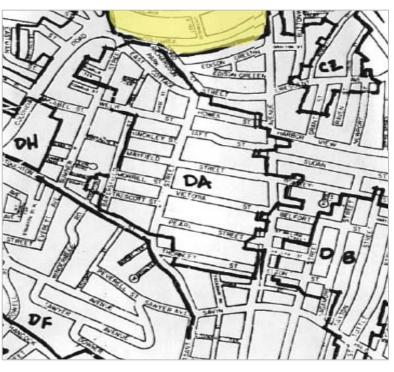






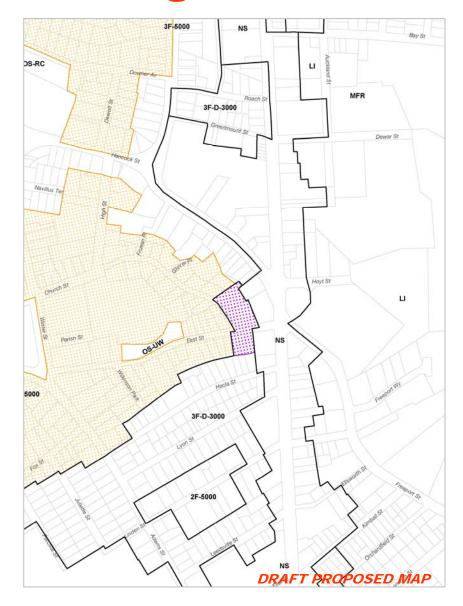
Pleasant Street North NDOD

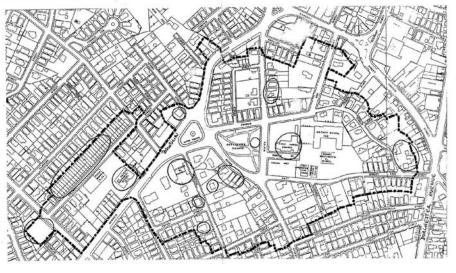






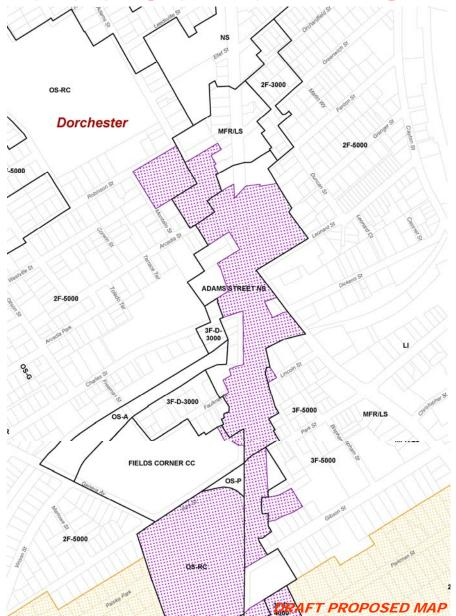
Meetinghouse Hill NDOD

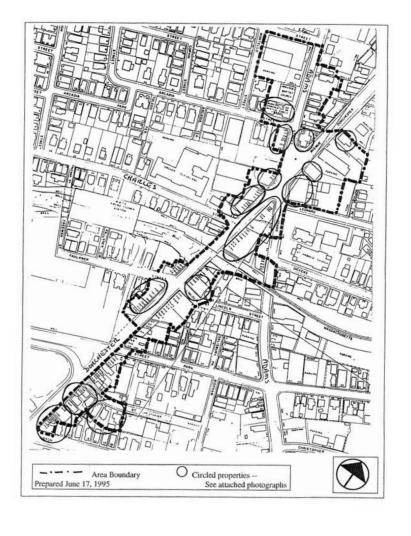






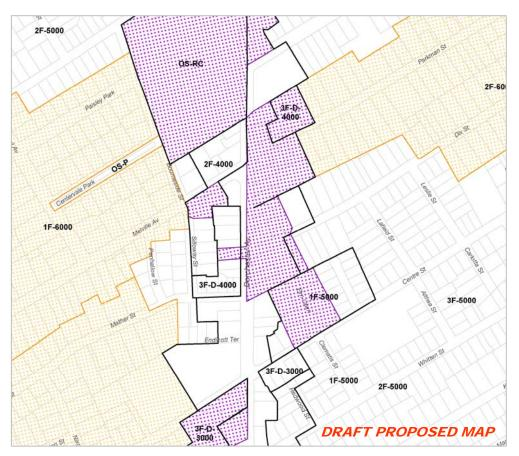
Fields Corner NDOD

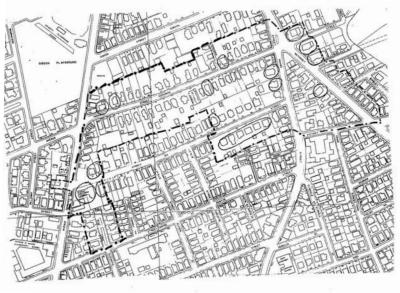






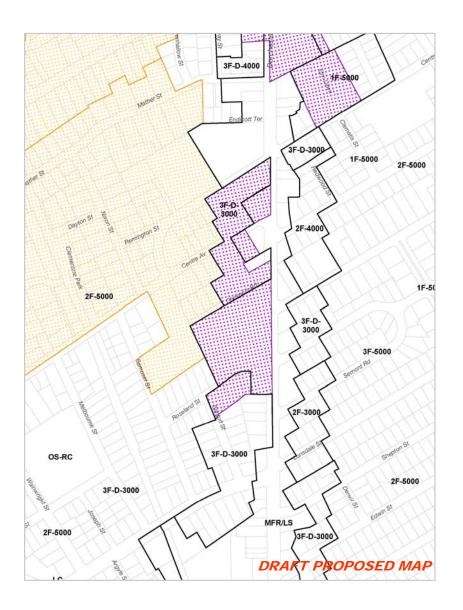
Melville & Kings Square NDOD

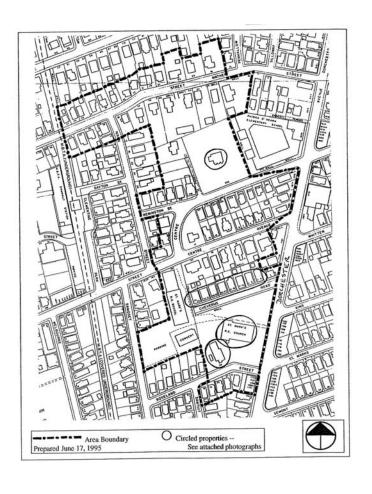






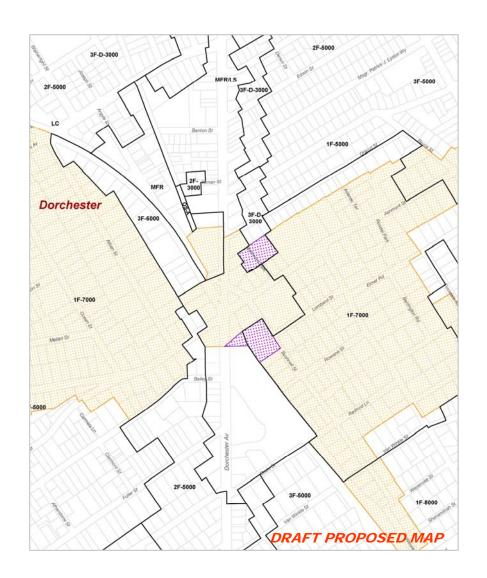
St. Mark's NDOD

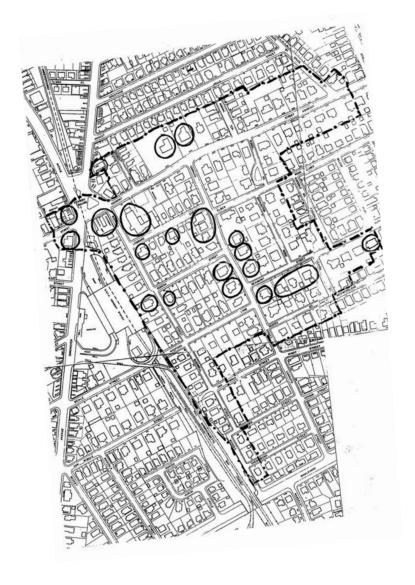






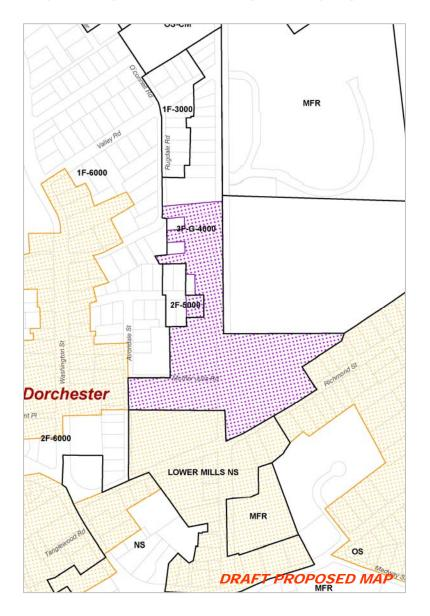
Peabody Sq NDOD

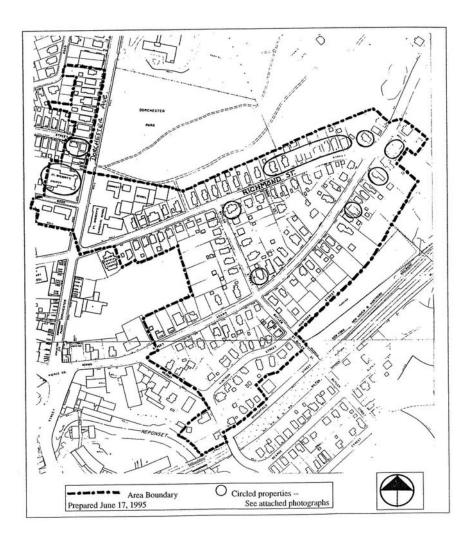






Lower Mills East NDOD







Next Meetings

AG Meeting #7—October 19th

AG Meeting #8—November 16th

AG Meeting #9—December 21st

WEBSITE: www.dotavzoning.org

BRA ALERTS: www.bostonredevelopmentauthority.org

BRA ZONING INFO:

www.bostonredevelopmentauthority.org/zoning/zoning.asp

