# Christian Science Plaza Revitalization Project

**Citizens Advisory Committee** 

## **Potential Development Sites**

May 18, 2009

# **Planning Objectives**

- 1. Enhance Open Space
- 2. Improve Environmental Sustainability
- Identify Opportunities for Underutilized
  Real Estate

## Christian Science Plaza Revitalization Project Summary Points from April 2, 2009

Meet Church needs and

be a more welcoming & healing place for neighbors

Open pathways

Remove "barriers"

More "softness"

Children's Fountain


- Redesigned Reflecting Pool
- Year-round enjoyment
- Lots of open space
- Improved sustainability

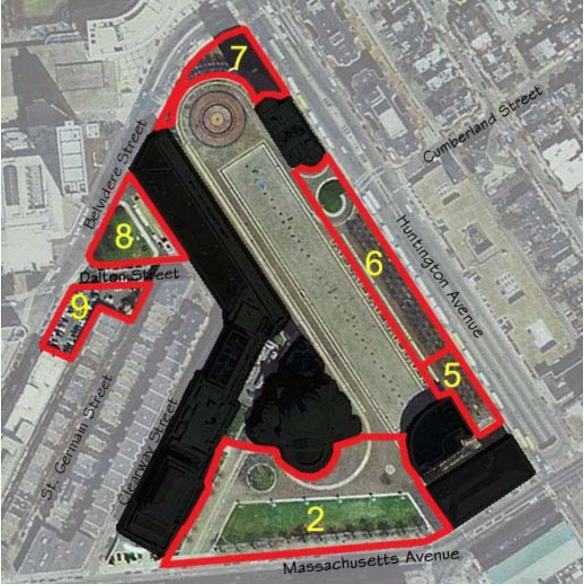
### Christian Science Plaza Revitalization Project April 27, 2009 Summary Points

Identifying Opportunities for Underutilized Real Estate

- Lease existing available buildings
- Retain ownership of land
- Add new development/FAR on Plaza
  - ...current Plaza FAR is below "as of right" FAR
  - ...current Plaza FAR is lower than that of adjacent areas
- Explore additional development/FAR at lower end of range of neighboring areas
- Concentrate additional development/FAR vs. spreading it over Plaza
- Identify potential Plaza locations for new development...
  ...respect historical context of site
  - ...retain lots of open space
- Find right balance of adding new development and meeting the Church's objectives

## Temporary Diverters to catch Reflecting Pool Leaks





## Areas to consider for potential development

2) Mass. Ave Lawn

7)

8)

- 5) Huntington side of Sunday School Building
- 6) Huntington Bosque
  - Belvidere Bosque/Corner
  - "Triangle"/Service Area
- 9) Belvidere/Dalton Parking Lots

Courtesy of The First Church of Christ, Scientist

#### (2) Mass. Ave Lawn

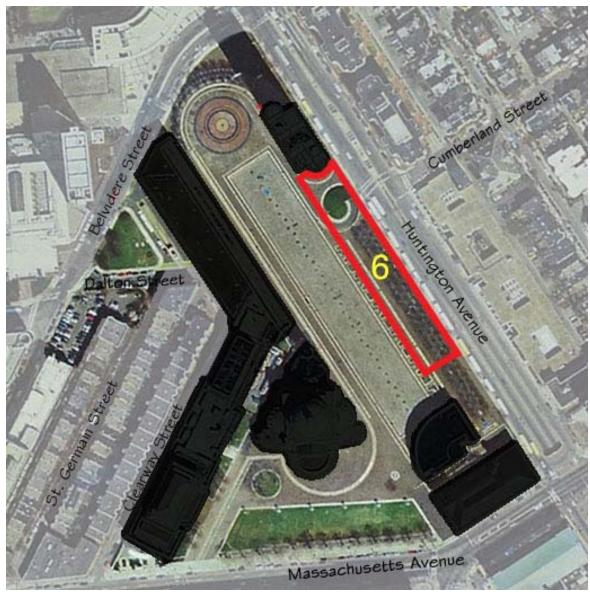








#### (6) Huntington Bosque

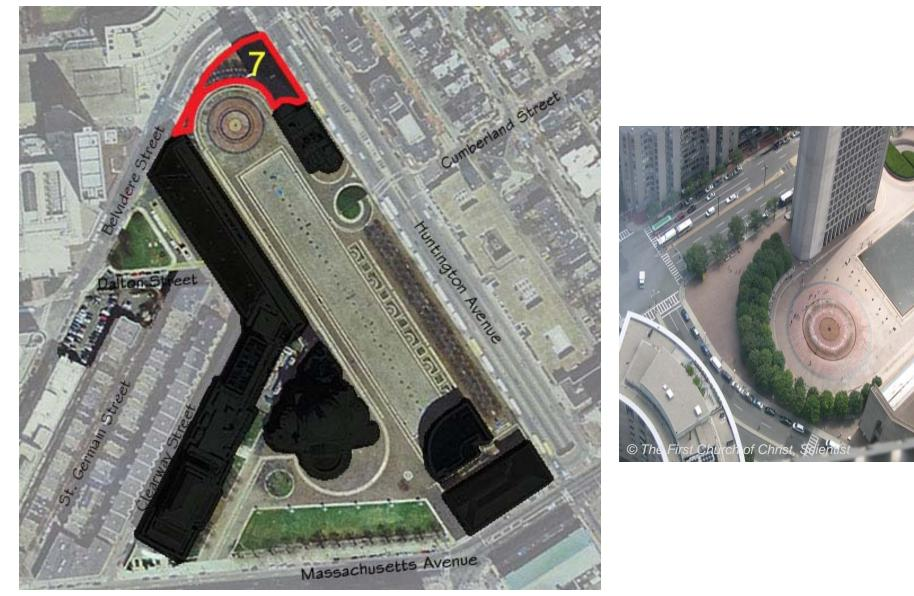









#### (7) Belvidere Bosque/Corner



Courtesy of The First Church of Christ, Scientist


#### (5) Huntington side of Sunday School Building





Courtesy of The First Church of Christ, Scientist

#### (8) "Triangle"/Service Area : (9) Belvidere/Dalton Parking Lots



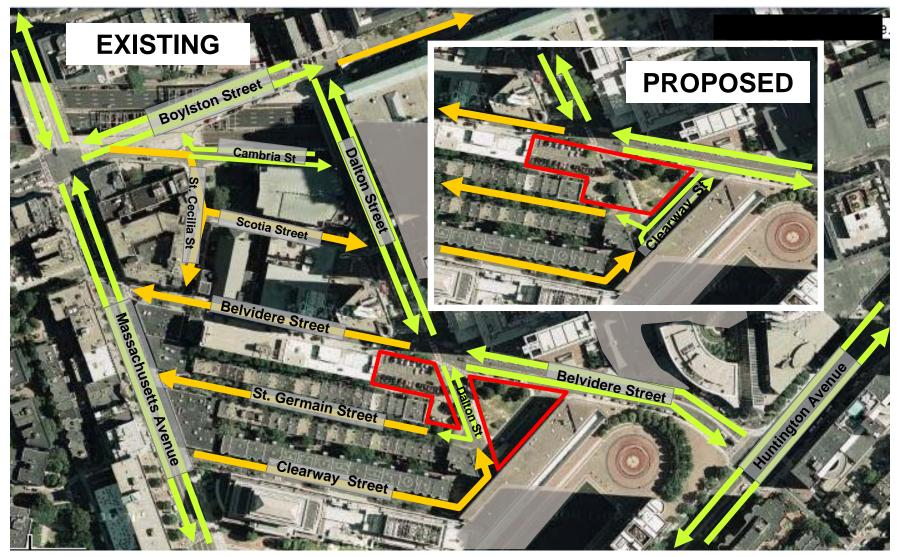
Courtesy of The First Church of Christ, Scientist

#### (8/9 reconfigured concept) "Triangle"/Service Area + Belvidere/Dalton Parking Lots




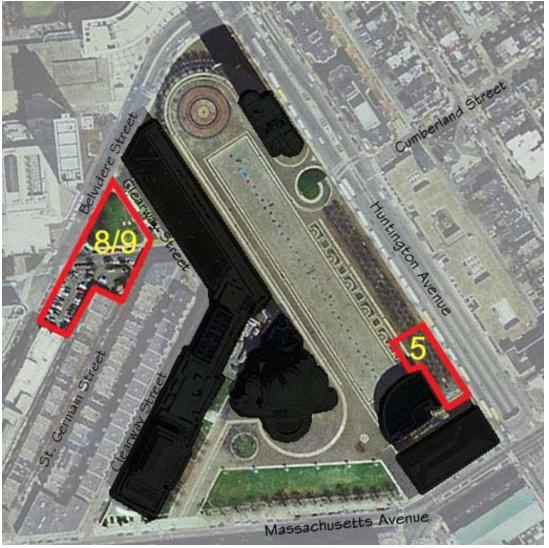
Courtesy of The First Church of Christ, Scientist

### **TRAFFIC CIRCULATION: EXISTING & PROPOSED**



### Respecting the character of the St Germain neighborhood





#### **Primary Development Sites**

# 5 Huntington Side of Sunday School Building

#### # 8/9 reconfigured

Triangle/Service Area/Belvidere/Dalton Parking Lots

Courtesy of The First Church of Christ, Scientist